GLOVER PARK MANAGEMENT PLAN 2005

Absolutely POSITIVELY ME HEKE KI PÖNEKE WELLINGTON CITY COUNCIL

Contents

Preface	3
Public consultation	3 3 3 3
Acknowledgements	3
Definitions	3
Introduction	4
Glover Park – overview	4
Management plan purpose	4
Management plan format	4
Part 1 Background and description	5
1 Statutory requirements	5
1.1 Reserves Act (1977)	5
1.2 Wellington City District Plan (2002)	5
1.3 Local Government Act 2002	6
2 Background and description	6
2.1 Context	6
2.2 Location and legal description	7
2.3 History	8
2.4 Existing use and features/issues	9
Part 2 Objectives and policies	13
3 Recreation and use	13
3.1 Circulation	13
3.2 Short-term events	14
3.3 Commercial operations	14
4 Park redevelopment	15
4.1 Access and facilities	15
4.2 Children's playground	16
4.3 Vegetation	16
5 Infrastructure/facilities	17
Map of Glover Park	19
Appendix 1 Wellington City District Plan	21
Appendix 2 Land status	24
Appendix 3 Assessment criteria and guidelines for applications	36

Cover

Glover Park sculpture: *Everything is for the Best, in this Best of all Possible Worlds*, by Shane McGrath

Preface

Wellington City Council has prepared the Glover Park Management Plan in accordance with the provisions of the Reserves Act 1977.

Public consultation

Wellington City Council publicly notified its intention to prepare a management plan for Glover Park in July 2004. Three submissions were received and considered in the preparation of the draft Management Plan. The draft Management Plan was prepared and notified for public comment in September 2004 and eight submissions were received.

Acknowledgements

Wellington City Council thanks members of the public who provided suggestions and comments through the submission process.

Jane Black Urban Design Wellington City Council

Definitions

For the purposes of this document:

- Glover Park is also referred to as 'the park'.
- Wellington City Council is referred to as 'the Council', 'the City Council' or 'Wellington City Council'.

Introduction

Glover Park – overview

Glover Park is a small public open space in the heart of the busy Cuba Character Area in the Wellington City centre. Glover Park is one of the few public parks in the Te Aro area and serves as a space for passive¹ recreation as well as a pedestrian route between the adjoining streets.

Most of the park is gazetted as Recreation Reserve under the Reserves Act 1977 and as such the Council is required to prepare a management plan to guide the management and development of the park.

Wellington City Council owns and administers the park, and intends to upgrade it with the particular aims of revitalising the park, encouraging more public use, allowing a diverse range of passive recreational uses and improving public safety. The redevelopment and use of the park need to comply with the objectives and policies of the management plan.

Management plan purpose

A management plan is a working document that sets out the objectives and policies for managing an area and how these will be achieved. It is a reference for consistent everyday management and future planning by the administering body. It is also a public statement that explains the governing principles and reasons for decisions to interested parties.

Management plan format

The management plan is in two parts:

Part 1 Background and description

Describes the park, its uses and the issues that need to be addressed by the objectives and policies.

Part 2 Objectives and policies

Sets out the objectives to address the management issues and the policies that identify how the objectives will be achieved.

¹ Passive recreation includes pursuits that do not require specialist facilities or equipment such as sitting, observing, informal games, picnics and walking.

Part 1 Background and description

1.0 Statutory requirements

1.1 Reserves Act (1977)

Three of the five land titles that make up Glover Park are classified as Recreation Reserve under the Reserves Act 1977 (the Act). The remainder of the park is not classified as 'reserve' under the Act (see section 2.2 of this plan).

Section 41 of the Act requires that a management plan be prepared by the administering body for each reserve under its control. A management plan should provide guidance to the Council that ensures the reserve is used managed, maintained and developed for the purpose for which the reserve is classified.

The Act states the general purpose of a Recreation Reserve in Section 17(1) as ... 'for the purpose of providing areas for the recreation and sporting activities and the physical welfare and enjoyment of the public, and for the protection of the natural environment and beauty of the countryside, with emphasis on the retention of open spaces and on outdoor recreational activities, including recreational tracks in the countryside'

1.2 Wellington City District Plan (2002)

The District Plan has been prepared under the Resource Management Act 1991 and is the principal document for managing the effects of land use within Wellington City. The District Plan identifies specific objectives, policies and rules to achieve the purpose of the Act, namely the sustainable management of the city's natural and physical resources.

The following assessment outlines the respective zoning of the park, as well as pertinent conditions, objectives and policies relating to development.

Zoning

Most of the site known and identified as Glover Park, is zoned Open Space A. However, the western portion is zoned Central Area. These two zones have very different functions. Open Space A land provides passive and active recreational opportunities, while Central Area land comprises the main commercial and business heart of Wellington City. Objectives, policies and pertinent rules relating to the zones are summarised in Appendix 1. The entire park is also contained within the Cuba Character Area. This area is identified as having special character, with all new building development in the character area identified as a controlled activity in terms of the design and appearance and siting of buildings (and so requiring resource consent).

Sunlight protection rules in the District Plan states that 'all building and structures must be designed and located to maintain direct sunlight access to important Central Area parks'. Glover Park is listed as one of these in Rule 13.1.2.7.

While there are no identified heritage items on the site itself, there are two on adjoining properties – heritage item No. 130 (the Albemarle Hotel) which is located on the directly adjoining site to the east, and heritage item No.127 (house) which is located to the south on Garrett Street.

Summary

Any development of the park which straddles both the Open Space and Central Area zones, will require assessment against both set of rules, and objectives and policies. While the Central Area allows for a wide range of activities, the Open Space area is directed towards recreational activities.

It is probable resource consent will be required for any development of the park.

1.3 Local Government Act 2002

The Local Government Act empowers local authorities to make bylaws. A bylaw is a rule or regulation made by a local authority that affects the public, which orders something to be done or, in some cases, something not to be done. It provides penalties for not complying, including fines imposed by a district court. Bylaws under the Local Government Act are able to apply to any public place that the local authority controls or manages. The Wellington Consolidated Bylaw 1991 gathers all of the city bylaws into one document. The bylaws will apply to Glover Park under the relevant sections of the document, such as Part 17 Public Places.

2.0 Background and description

2.1 Context

Glover Park is a small public park located in a densely built urban area; a small green space in the middle of a busy modified environment. The park is located on Ghuznee Street, a busy city traffic route, very close to the thriving Cuba Street retail area. The area of Te Aro in which the park lies has been identified as an area of Wellington '*in which there are notable gaps in the distribution of city parks in key area of high pedestrian numbers and increased residential living*'². The trend for residential development, in particular apartment living, continues to increase in the area. This means that the few existing public open spaces will become more important as more people look to these for their open-space needs. Development pressure may also see the spatial quality of the park change over time if the neighbouring buildings were increased in height to the permitted 27m maximum.

There have been several planning reports³ prepared for the area that have suggested changes to Glover Park. The common theme of the reports is that Glover Park is under-used due to the layout, which attracts undesirable and antisocial use.

The design guides of the Wellington District Plan outlines strategies for improving Glover Park as a more attractive and effective public space as part of the Cuba Character Area (see Appendix 1). The Greening Central Wellington report⁴ identifies Glover Park as a green open space and its Ghuznee Street frontage as part of a secondary thoroughfare. Actions suggested in the report include a critical review of the park, its visual, functional and planted aspects, and consideration of the potential recreational uses which would make it an active and popular destination.

2.2 Location and legal description

Glover Park is a small public open space (1953sq m) located between Garrett and Ghuznee streets just west of Cuba Mall (figure 1). The land which makes up the park is owned and administered by Wellington City Council.

The park has a fragmented nature in terms of its legal structure (figure 2). It includes five separate land titles, three of which are gazetted as Recreation Reserve under the Reserves Act (1977) and makes up 77 percent of the total area.

Although some 23 percent of Glover Park is not Recreation Reserve, the Council proposes that the whole area be managed and developed as one entity. Bringing the non-reserve areas within the ambit of the

² Capital Spaces, Open Space Strategy, 1998 Wellington City Council.

³ Cuba Precinct Planning Study, 1989 prepared for Wellington City Council by Athfield Architects Ltd. The relevant sections of this report as they apply to Glover Park have been incorporated into the Wellington City District Plan.

⁴ Greening Central Wellington, 2002, prepared for Wellington City Council by Boffa Miskell Ltd. It provides a vision and guideline for the use of plants, trees and green open spaces in central Wellington.

management plan is practical in terms of the management of the park and allowing for any part or parts of the park to be able to be licensed or leased for use by approved commercial operations. This is discussed further below in part 3 of the plan.

Glover Park legal description						
	Legal status	Area sq m				
Lot 2 DP 35152 CT WN12B/228	Recreation Reserve New Zealand Gazette 1989, p4483	1014				
Pt Section 150 & 152 Town of Wellington CT WN26/16	Recreation Reserve New Zealand Gazette 1989, p4483	253				
Lot 8 and Pt Section 152 Town of Wellington CT WN340/45	Recreation Reserve New Zealand Gazette 1989, p4483	251				
Pt Section 150 Town of Wellington CT WNB4/1470	Service lane	66				
Pt Section 152 Town of Wellington CT WN20D/599	Pleasure ground	369				
	Total	1953sq m				

2.3 History

Glover Park is named for Lewis Glover, a retired trades union secretary, who left a bequest of \$22,500 to the Council for the purpose of 'a park to be established within the vicinity of the city to be used for recreation purposes'. Lewis Glover died in January 1964.

The bequest was used to purchase 61 Ghuznee Street, and the remaining area was purchased with funds from Te Aro Redevelopment Loan No.3. Purchase was finalised in 1967.

The area was initially used as unmetered car park space and its development into a park was delayed due to the development of Cuba Street as a pedestrian mall. It was also delayed by the resolution of the debate as to whether the land set aside for Glover Park would be better used as a car park.

Glover Park was officially opened on Arbor Day, 4 August 1971.

A further bequest of \$18,900 from Glover's estate was paid to the Council in 1979 after the last beneficiary of his estate died.

2.4 Existing use and features/issues

Neighbours

Glover Park is tightly enclosed in its urban setting by streets and buildings. The park is defined by Ghuznee Street to the north, Garrett Street to the south and neighbouring buildings on the east and west sides. Most of the neighbouring buildings are built on or very close to the property boundary. An access lane adjacent to part of the western boundary separates the park from the adjoining building. The neighbouring buildings are predominantly multi-level structures, ranging from about 6–21m (two to seven storeys). The District Plan height limits permits a 27m height limit in the Te Aro area.

The immediately adjoining buildings are generally used for commercial activities, but there are also many residential buildings nearby. A new student accommodation building is proposed on Garrett Street opposite the park. The Te Aro area in which the park is situated is experiencing significant growth in residential development.

Glover Park's small size and the height of the neighbouring buildings provide definition and enclosure to the park. None of the buildings have any direct relationship with the park in respect of openings such as windows and doors.

Environment

Glover Park offers a relatively sheltered and sunny outdoor public space in a windy environment. The neighbouring buildings, together with the trees within the park, moderate the wind flow.

The north end of the park on the Ghuznee Street frontage is more open and sunnier than the southern Garrett Street end which is shaded by the trees within the park.

The buildings on the western boundary, in particular, cast shadow across the length of the park for varying distances depending on the season. Potentially, the shading effect could become greater within the park if the neighbouring buildings were to be built to the 27m height maximum permitted in this area.

Character

Glover Park is an informal and green public space. The design of the park is based on an asymmetrical curved layout articulated by low curved brick walls and kerbs. The gravel and grassed surfaces with their rounded forms are the framework of the park's relatively casual character, which contrasts to the more linear nature of the adjoining streets.

The trees and vegetation create a green structure to the park space and soften its 'box-like' volume. Regular park users value the informal and green character of the park as a welcome respite from the surrounding urban environment.

Facilities

Built facilities in the park provided for passive recreational use include paths, park benches, rubbish bins and lighting. Public toilets are not provided. The facilities in the park are maintained to an adequate standard. Wellington City Council intends to upgrade the park facilities in the near future as part of a redevelopment to improve the park's usability.

Seating is provided by the timber benches built into the low walls and by freestanding park benches. The majority of the seating is concentrated at the sunnier north side of the park.

The existing security lights have recently been upgraded with a brighter more powerful light source in response to growing security concerns.

Recently new rubbish bins have been installed at the northern end of the park where most of the use is concentrated. At times it appears that the capacity of the bins is not adequate to cope with the volume of rubbish, as bottles are sometimes stacked on the ground nearby. Before the installation of the new bins, large brightly coloured wheelie bins were provided for rubbish. The size, location and colour of the wheelie bins detracted from the visual character of the park.

The concrete-block building located in the south-east corner of the park was originally built as a Council Parks Department depot. The Parks Depot relocated to Newtown Park in the mid-1990s. Wellington City Council leased the building to the Māori wardens for a time but it has been vacant since 2002. The building is in good repair and could be leased again to support activities that contribute to the passive recreational purposes of the park.

Trees and vegetation

The vegetation in the park is a mixture of exotic and native trees and medium to small native shrubs and grasses.

Numerous medium height trees within the park add a strong green structure that integrates the park with its tall neighbouring buildings. The trees provide an enhanced sense of enclosure within the park and shaded areas which are considered foreboding by some. The presence of the trees and other vegetation moderates the wind flow through the park and provides shelter.

The evergreen trees, which are concentrated toward the south end, create a dark backdrop to the lighter structure of the predominantly deciduous trees in the northern part.

The trees provide some bird-feeding and roosting habitat; in particular the *Banksia* offer a source of winter feed for some birds and tui are

often observed and heard in the park. The presence of the tui is enjoyed by park users and adds to the special quality of the space.

Security concerns and the demand for high visibility throughout the park have resulted in the removal and pruning of medium-height vegetation and branches, leaving the two tiers of low vegetation and lawn, and higher tree canopy. The resulting exposed trunks create a strong vertical structure for the interior of the park.

Circulation patterns

Glover Park is located on Ghuznee Street; a busy two-lane one-way street which is part of the SH1 route across the city. Ghuznee Street will revert to a two-way street when the inner city by-pass is built. It is intended that traffic speeds along Ghuznee Street will reduce as a result. Garrett Street (to the south) is a no-exit street that services the commercial buildings along its short length.

The streets in the vicinity of Glover Park generally have high foot traffic, particularly Cuba Street and Cuba Mall. The park with its two street frontages is frequently used as a short-cut route between Cuba and Ghuznee streets via Garrett Street.

Generally the park is not well used as a destination with the primary usage as part of the local pedestrian network. The existing paths generally run north-south in the same direction as the predominant flow of pedestrian traffic. However a few well-tracked short-cut routes (desire lines) are evident through some garden beds.

The volume of pedestrian traffic through the park is probably less than it could be, because those who perceive the park to be unattractive and unsafe avoid using it, particularly at night.

Park use

Glover Park is located in the heart of the vibrant Cuba Character Area and as such could be expected to be a lively open space integral to the local recreation and entertainment network. However, it is set off the main use area of Cuba Street and has no special characteristics that attract people to it. The park has no obvious and direct visual link to Cuba Street being obscured from view by buildings.

The 'out-of-the-way' location and the park's design has encouraged its use by groups that exhibit anti-social behaviour at times. The park's potential as an effective public space is compromised by the general perception that it is an unsafe and forbidding place.

The park's appearance is uninviting with a run-down look, which does not invite people to linger there. The gardens appear unkempt with many of the planted areas trampled by pedestrians and park users and some areas of plant bed have no vegetation remaining at all. Because the park is not well used and often devoid of people and activity, others are not encouraged to use it. Typically, urban parks are busy open spaces which provide for people-based activities and attract high usage.

Park upgrade/redevelopment

The Council has recognised the need to revitalise the park and intends to redevelop the space to address the design issues that currently attract anti-social behaviour. A significant objective of the redevelopment plan will be to encourage more activity within the park in order to improve its appeal as a destination and therefore its use and safety.

It is proposed that limited commercial activities will be allowed to trade in the park if the nature of the operation is compatible with the passive recreational use of the park. A controlled number of commercial operations, such as cafés or food and drink outlets, would attract people to visit and linger in the park. This type of commercial activity may include kiosks within the park and /or adjacent properties opening onto the park. Adjacent properties would potentially involve groundfloor uses, as well as upper floor activities, providing eyes on the park through windows that over look the space.

Wellington City Council would like to enable a range of people-related activities to be able to take place in the park, including short-term events such as exhibitions, performances and festivals. Events may require provision for limited commercial activity, such as cafés, food and drink outlets and/or temporary stalls.

Part 2 Objectives and policies

Glover Park is a green and sheltered public open space in a busy urban area and it is an important link in the local pedestrian network. Currently the park's use as a recreational destination is limited by a general lack of security, maintenance and the presence of anti-social elements. Wellington City Council has recognised that the park has potential to be a more comfortable, safe and valued destination, and it intends to develop the space and improve the facilities, security and passive recreational opportunities.

The objective of this management plan is to manage Glover Park as a lively, attractive and safe public open space and to enable a range of passive recreational activities to occur.

3.0 Recreation and use

Glover Park is an urban park that provides important public open space for the primary purpose of passive recreational pursuits. Wellington City Council has recognised the need to increase the use of the park by people, to activate the space and improve its security. This will be achieved through providing and facilitating a range of opportunities and activities within the park, such as:

- providing a safe and attractive public space and pedestrian route
- facilitating short-term events, such as exhibitions and festivals and entertainment
- allowing appropriate commercial operations, which support passive recreation, to apply to the Council for a concession licence or lease to occupy space and operate commercial activities within the park (providing the operation is consistent with the character and passive recreational nature of the park).

Objective

Encourage the use of Glover Park as a recreational destination by enabling a range of activities to take place in the park and by improving public safety.

3.1 Circulation

Glover Park forms an important link in the local pedestrian network between Ghuznee and Garrett streets, free access through the park between the streets needs to be retained.

Policies

(i) Provide unimpeded pedestrian and disabled access through Glover Park between Garrett and Ghuznee streets.

3.2 Short-term events

Glover Park is used annually as an integral part of the Cuba Street Festival for a variety of activities. There is an opportunity to provide additional short-term events, such as festivals, outdoor exhibitions and performances which will attract people to the park and contribute to the vibrant Cuba Street /Mall character. Short-term events may include concessions for some temporary commercial operations, such as stalls and food and drink outlets, which provide goods or services directly relating to the event.

Objective

Enable appropriate short-term events to be held in Glover Park, while ensuring that the park's primary purpose remains as public passive recreational use.

Policies

- (i) Encourage and facilitate a range of events that will contribute to the cultural character of the wider Cuba Street locality and are appropriate to the passive nature of the public park.
- (ii) Require appropriate approval from the Council in the form of a concession licence to use any part of the park for events. Applications will be assessed by Council staff in accordance with the assessment criteria set out in Appendix 3.
- (iii) Ensure that free unrestricted public access is retained through the park.
- (iv) Ensure that the park is not over used, or used inappropriately and remains primarily available for passive recreational use by the public, through monitoring and controlling the number, timing and scale of events.
- All licensees and events shall comply with all relevant Council bylaws and existing regulations regarding public events (such as the provisions of toilets etc).

3.3 Commercial operations

Glover Park is located in the Central Area zone of Wellington City, in which the District Plan permits commercial operations. Allowing appropriate commercial activity, such as food and drink retail/cafés, to apply for a concession licence or lease to use part of the park would create activity within the park and improve security and personal safety. Commercial operations may include appropriate activities on adjoining properties opening out into the park.

Objective

Enable appropriate commercial activities to operate within the park while ensuring the passive open-space character of the park predominates.

Policies

- (i) Permit potential commercial operators to apply to the Council for a concession licence or lease to occupy a specified area within the park. The proposed activity must be consistent with the recreational use and character of the park. Applications will be assessed by Council staff in accordance with the assessment criteria set out in Appendix 3 of this plan.
- Ensure any business operation complies with all other relevant Wellington City Council standards, requirements and bylaws (eg fire, health, noise and liquor controls).

4.0 Park redevelopment

Wellington City Council is committed to upgrade Glover Park to attract more people to use it as a destination and to improve public safety. The park needs to provide a range of spaces, and opportunities for passive recreational activities, such as places to sit and play, shade, sun and shelter, space for events and entertainment, spaces for approved commercial operations, and clear circulation routes into and through the park. Good public security is critical to encouraging use of the park and discouraging anti-social behaviour.

4.1 Access and facilities

Although Glover Park is in close proximity to the busy pedestrian areas of Cuba Street/ Mall it is not easily seen from there. A strong visual connection could be developed between the park and the Cuba Street/ Mall corner that would signal the presence of the park frontage on Ghuznee Street.

Glover Park is an urban park and needs to provide a variety of spaces and recreational opportunities for the people who live and work in the locality.

Objective

Ensure that Glover Park is developed as a safe public open space that provides spaces and facilities to support a range of passive recreational use and events.

Policies

- (i) Ensure there is pedestrian access between Garrett and Ghuznee streets (see policy 3.1 (i))
- (ii) Ensure clear site lines are provided throughout the park to improve visibility and security for all areas of the park.
- (iii) Develop a visual connection between the north end of Glover Park and Cuba Mall to identify the park frontage on Ghuznee Street and encourage more people to visit.
- (iv) Provide a variety of open spaces within the park suitable to use for a variety of small events.
- (v) Provide a variety of spaces, furniture and surfaces for sitting and other passive recreational use.
- (vi) Provide adequate and appropriate site furniture, lighting and rubbish bins to ensure the park is a safe and attractive place (see policies 5.0 (ii) (iii) (iv)).

4.2 Children's playground

The locality surrounding the park is experiencing growth in development of residential accommodation. The addition of children's play equipment would enhance the park as a family destination.

Objective

Provide a children's playground in Glover Park.

Policies

- (i) Develop a play area within the park that is suitable for children.
- (ii) Ensure that the play area is close to the main circulation routes within the park and is clearly visible from surrounding areas.

4.3 Vegetation

Glover Park is valued by the community as a sheltered retreat from the hustle of the busy surrounding area. In particular its green character contrasts with and complements the larger open and 'hard' spaces

provided in Cuba Street and Cuba Mall nearby. Trees provide feed and roosting habitat for birds, which contribute a 'natural' element of the urban park. Species selection and design needs to be appropriate for a high-use urban park.

Objective

Ensure that Glover Park is retained as a 'green' public open space for passive recreational use and public events.

Policies

- (i) Retain the green character of the park, which provides a contrasting public space to the surrounding hard urban environment.
- (ii) Retain a green structure of medium-height trees to provide some shade and shelter and integrate the park's ground plane with the tall surrounding buildings.
- (iii) Select plant and trees species that will provide feed and roosting habitat for native birds, to encourage their presence in the park.
- (iv) Use a limited palette of robust and low-maintenance plant species to provide a definite green structure of vegetation.
- (v) Provide areas of lawn suitable for passive recreation and events.

5.0 Infrastructure/facilities

The infrastructure in the park includes the vegetation, paths, site furniture, seating, lighting recreational space and the existing City Council building. The Council building in the park could be developed as a café or food/drink outlet that would bring activity to the southern end of the park. If left unused the building will attract vandals and detract from the visual amenity of the park, so it should either be used or removed.

The Council is committed to upgrading the existing site furniture and facilities as part of the park redevelopment.

There are no public toilet facilities in Glover Park and the provision of toilets is not planned as part of the park redevelopment. The Council is working with neighbouring parties to provide the necessary facilities as part of the potential development of commercial operations that open onto the park⁵.

⁵ This option is aligned with the Council's development strategy for non-ownership options.

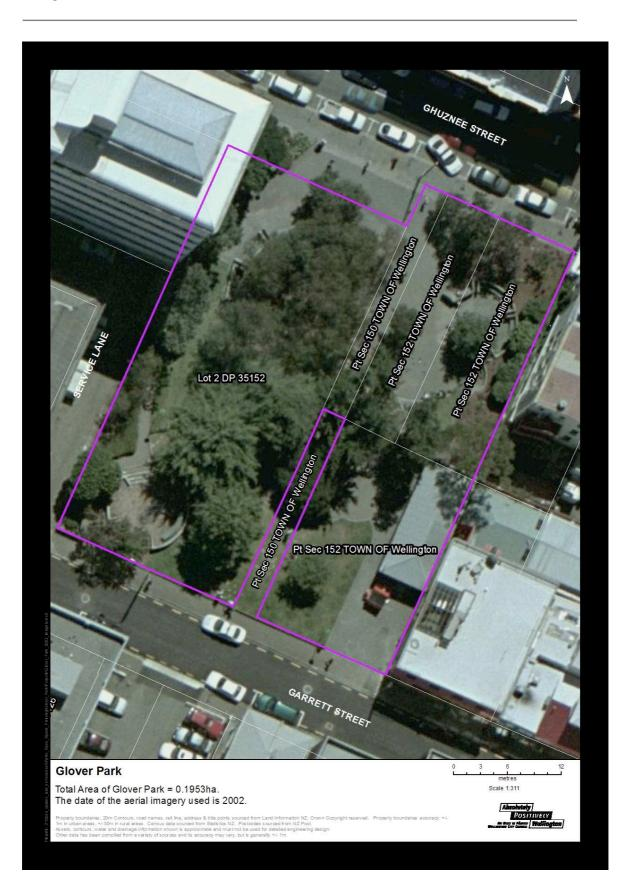
Objective

Maintain the park facilities to a high standard to ensure that the structures are functional, safe and adequate to contribute in a positive way to the recreational use and attractiveness of the park.

Policies

- (i) New buildings and additions to the existing City Council building may only be constructed if it can be demonstrated that they are essential to support activities which are consistent with the public recreation open-space purpose of the park.
- (ii) Facilitate the leasing of the City Council building for the purposes of a café, food/drink outlet or other purpose that is appropriate to the passive recreational use of the park. This may include the need to provide one or two car parks.
- (iii) Remove the Council building if it is considered unsuitable for lease.
- (iv) Site furniture shall be robust, low maintenance and designed and fabricated to be in keeping with the character of the park.
- (v) Provide lighting throughout the park, in particular along the main pedestrian routes which meets the relevant standards for an urban public space.
- (vi) Provide adequate number of rubbish bins, located where they are easily seen and do not detract from the visual amenity of the park.
- (vii) Develop a maintenance programme to ensure the park is regularly monitored and maintained to a high standard appropriate to a high-use urban park.

Map of Glover Park





Appendix 1

Wellington City District Plan – a summary of relevant objectives, policies and rules

Objectives and policies

Central Area objectives and policies – Objectives within the plan make reference to promoting the efficient use and development of resources, maintaining and enhancing amenity values, the physical character, townscape, and streetscape, and to promote the development of a safe and healthy city.

Specific policies make reference to encouraging a wide range of facilities, protecting sunlight to identified Central Area parks and encouraging sunlight access to building and public spaces when new building development occurs, and guiding the design of new buildings.

Open Space Area objectives and policies – The plan places emphasis on the importance of the protection and enhancement of open space within the Wellington region and this is reflected in the objectives and policies of the plan. Objectives make reference to "maintain, protect and enhance the open space of Wellington City". Policy 16.5.1.1 provides *"Identify a range of open spaces and maintain their character, purpose and function, while enhancing their accessibility and usability."*

Pertinent rules

As the site has a dual zoning, any activities which traverse both zones will need to be assessed under the respective rules of both zones.

Central Area rules –The Central Area comprises the main commercial and business heart of Wellington City and the wider region. With regard to land use, there is minimal direct control over the location of activities. Rather, performance standards promote acceptable standards of environmental quality. To ensure development is to a high standard, the Council is guided by an urban design strategy.

Generally any activity is permitted within the Central Area provided it complies with the relevant conditions in relation to noise, discharge of contaminants, dust, lighting, radiation, screening of activities and storage, parking and access, signage, and hazardous substances.

Generally the construction, alteration of and addition to buildings will require consent as a controlled activity at a minimum. Assessment of the proposal would be required against the Cuba Character Area design guide. In addition, any building must meet the standards in relation to height (27m), verandahs and display windows (for a portion of the site), and sunlight protection to Glover Park.

Open Space rules – Open Space within the District Plan is characterised by the fact that it has few buildings. Any buildings or structures are to be predominantly for the purpose of recreation activities.

Recreation activities¹ are permitted subject to compliance with a number of standards, including noise, dust and lighting (generally 8 lux at the windows of residential buildings within any Residential Area). The purpose of these rules is to protect the amenity values of adjoining properties.

The removal or demolition of buildings (other than scheduled heritage items) is a permitted activity.

In terms of new structures or additions to existing structures for recreation purposes, Rule 17.1.10 places a size restriction on any structures which can be put on the site as a permitted activity. As such resource consent would be required for any structure over 30sq m in area and 4m in height, and where the aggregate area of all structures exceeds the total net coverage of 200sq m per hectare.

The erection of new buildings or structures for non-recreational purposes would require consent as a discretionary activity (unrestricted). In considering the application, the Council will have regard to, among other things, whether the site's recreational potential is maintained or enhanced.

Cuba Character Area

The Cuba Character Area design guide provides criteria against which the design, appearance and siting of buildings are assessed. The guide addresses issues of urban form, street environment and image, building design and appearance, heritage character, and pedestrian network and open space.

Glover Park is identified as an 'action area'. While this does not form a statutory part of the District Plan, it provides an aim for the area. The following is from the design guide.

Existing Conditions

A city park running between Garrett and Ghuznee streets west of Cuba Street. The park is designed on a series of levels with paths, seating and curved, brick screen wall. Although well-located and established, its layout and brick screens and the colour and type of foliage used

¹ Recreation activities are defined as any activity whose primary aim is the passive or active enjoyment of leisure, whether competitive or non-competitive, casual or organised (but does not include the use of motor vehicles in Conservation Sites or Open Space Areas).

have produced a rather forbidding and private place, particularly along its western edge, which has compromised its full potential for comfortable and safe public use. Its east and west boundaries are marked by the walls of neighbouring buildings with no park-related activities at ground level.

Strategy

Glover Park is generally well-sited and its current use suggests that many more people would use the park if it were redesigned along more open, visible lines. A revised landscape design should be prepared for the park opening up a central area to make it more visible from neighbouring streets and surroundings buildings. Park lighting should be increased so that it will not appear such a dangerous place. A small children's playground should be provided towards the Garrett Street side of the park. Increasing the park-related activities and uses around the park's edges would support more effective public use of the park. The Council work shed² forms the south-eastern edge of the park. The Council intends to explore the possibility of adding onto or converting the use of this building to provide alternative uses such as a small allday café opening out to the park, associated with a kiosk selling magazines and newspapers. A path should remain across the site to acknowledge the short cut it represents and to link Ghuznee Street with any future development on the Council-owned mid-block site between Vivian and Garrett streets.

While there are no identified heritage items on the site itself, there are two on adjoining properties, being heritage Item No. 130 (the Albermarle Hotel) which is located on the directly adjoining site to the east, and heritage Item No.127 (house) which is located to the south on Garrett Street.

² Formerly administered by the Council's Parks Depot

Appendix 2

Land status



COMPUTER FREEHOLD REGISTER UNDER LAND TRANSFER ACT 1952

Historical Search Copy



Subject to the Reserves Act 1977

Subject to a right (in gross) to electricity over part marked A on DP 78441 in favour of United Networks Limited created by Transfer B425976.1 - 30.3.1995 at 10.51 am

5913145.1 Change of Name of the grantee in Transfer B425976.1 to Vector Limited- 26.2.2004 at 9:00 am 7840727.1 Transfer of the easement created by Transfer B425976.1 to Vector Wellington Electricity Network

Limited - 9.6.2008 at 9:00 am

Transaction Id Client Reference cthomas005 Historical Search Copy Dated 15/02/13 8:21 am, Page 1 of 2

WN1	2B/228
-----	--------

Identifier

References		I	and and Deeds 69	lo
Prior C/T121/113, 324/260,340/40 507/200, 547/202	a de s			~ .
Transfer No.		PC	GISTER	26
N/C. Order No. A038932		n L	distr.	~
CERTIFICATE OF TITLE	UNDER LAND T	RANSFER A	СТ	N
CERTIFICATE OF THEE		÷.		N
This Certificate dated the 24th day of May under the seal of the District Land Registrar of the Land	one thous Registration District of	and nine hundred a ELLINGTON	nd seventy-fo	ω_{nn}
WITNESSETH that THE MAYOR COUNCILLORS			OF WELLINGT	ON
				1
	2			
is seised of an estate in fee-simple (subject to such reserva memorial underwritten or endorsed hereon) in the land he be the several admeasurements a little more or less, that is metres more or less situate in the	tions, restrictions, encum reinafter described, delin s to say: All that parcel e City of Welli	brances, liens, and i eated with bold blac of land containing .ngton <u>being</u>	nterests as are notified lines on the plan he 1014 square Lot 2 on	d by reon,
Deposited Plan 35152-	°.	•		
			AND AL	
		See An	le al	
	-ra fre			
in the first Connette	Assistant La	And Repistin		1.0
B.041011.1 Gazette Notice (NZ Gazette 22.9.1989 No.163 P.4483) declaring the			GTON. H	
within land to be a Recreation Reserve - subject to the Reserves Act 1977 -	rights lin	aross) over th	of Electricity e part herein	
27 10 1989 at 1.32 D.M.	markad "h"	on DP 78441 in	favour or	
Randberg.	Capital Pow 10.51 a.m.	er Limited - 3	0.3.1995 at	
		137	A.L.R.	•
	B761389.1 Tr	ansfer of the	easement in	
	Transfer B42 Limited	5976.1 to Unit	Editection	
GHUZNEE	21,12.1999 4	t 9.00	mation	
ZNER			for RG	с (
S7 80				
2183			*	
8				
I I I				
1014 m2 2				
50 - 22 - 6/14				
00 GARRETT				
57				
on Measurements are Metric				
8 Measurements are Metric				
				l
				6
c				



COMPUTER FREEHOLD REGISTER UNDER LAND TRANSFER ACT 1952

Historical Search Copy



IdentifierWN26/16Land Registration DistrictWellingtonDate Issued28 July 1881

Prior References WN17/56

Interests

5369664.1 Departmental dealing uncancelling the within CT - 10.10.2002 at 11:24 am K11322 The southern side of Ghuznee Street is subject to the Wellington City Building Line By laws Nos 46/1924 and 55/1927 - 23.3.1932 at 2:23 pm Subject to the Reserves Act 1977

Identifier WN26/16 when ignes and when 22 e : : :- : - 25 ZEALAND NEW ICERTIFICATE OF TITLE. Register But. Fot. 26 Rosen 1.C 4 Reference Yor 17 Focust ursuant . Memorandum - Truns Sturberg -- minter 15 41 15 15 aly Teen b - 1. ----15. ulnest. ntyone feel (iRA Bale + LAS IN. þi Seel A ONS C ndredand sty luro . MER aly F the Chief S ety very nim Joga 28 a; Inna 30 ned my name and idred and eightigone a my seal this ghin Hat Juni in aned - Paulary - White day of guery 1881 5 P 1 10 of the Pionich of Well Image Quality due to Condition of Original nlgage ragours 128 TP 5.42 Hortgage 18\$4 Al Gł and I 1.G. and de D.L.R . Monto A. sa A: 300 3 188 W 10.50 Witt G mo & Well Borbilla Williams & Spliggler Don RER Scale, 40 ft to I luch Ra Discharge of Mortgage 8250 + 1889 tres 2 DIS lintyege 11.7.L. 1.12: CONTINUET Mat Sana. EQUIVALENT METRIC AREA 15 253 M • • ' · • ÷... ź.

WN26/16 Identifier وا بنخل . . . 26/16 Kinsan Ele 2692577 to the villington lity the mig 96 Thelie 2.7 A moruthan t as 21133 Catherine Bourke to Trances Boyle and 30 Les Alerty ogu EN DISCHARGED margaret Turky - term sycars for produced 25th June 1917 st. 11. 20 am et 1977 WVPLS Dramapr Bit 125 produna 31+ Catolor 1899 " 12. 25 pm Newly Stollander to Matida Shetlander his wife W/Kilcow the Lease 23 254 Batherine Bourke to Ara Boyle and strangard Surty and computed from Sur Sepanter 19 19+2 . Bridgen and Rate Stephen to Hall and O August 1983 al 11 2 mil Hise.cu Leave 23969 batterine Bourke to Frances nequalishased Jaran 2 gen as failes at A. Tr. State os 17 produces Statelate 1905 al - 376064 Cade , Citiz Zec. 1 19540 Wellington 2.4 pm TR le year COR MECHARCED DISCH fur 7. fin THIS REPRODUCTION ION CERTIFIED TO BE A TALK ORIGINAL RECISTER FOR SECTION 215A + AND TRAI OSES OF f Jane to 1 this BLY 1F ch 1208, Thitgen B.041011.1 Gazette Notice (NZ Gazette 22.9.1989 No.163 P.4483) declaring the within land to be a Recreation Reserve subject to the Reserves Act 1977 -Inflitze 1.744 27.10.1989 at 1.32 p.m. Nanowell 3121 24" October 19 + 2.50 ks me . A 2-20, 20 to of My in the Ine A.L.R. 1.135198 Cantha The Booker intre n Ba the shite with 13121 produced & 2 may 1919 at 10. 15 men wine Brazile to alice Ellen Horson Wall; raffect hoduced is A den les AZU ster 13510 ne lloosnam to affects deares 1312+ produced 14659 22 W. 110 to strong 3 years from 11 22 April 1922. .41A to. 11. 1.12 Lease 16340 produced si Sugast 45 at 2:15 pm. Betherine Bourke to Annie alls Jerme 3 years from 14; Mail 192 ZAMOURS and 4.4. 314 . . 1 · . . * 100

COMPUTER FREEHOLD REGISTER UNDER LAND TRANSFER ACT 1952 Limited as to Parcels

Historical Search Copy



IdentifierWN340/45Land Registration DistrictWellingtonDate Issued01 January 1870

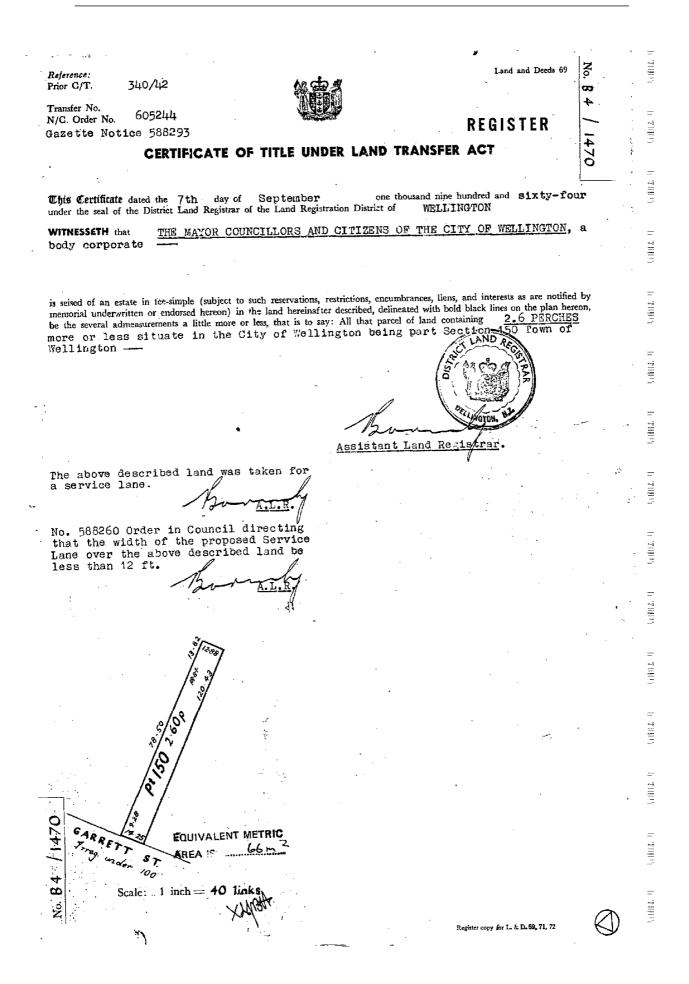
Prior References DI 16/270

Interests

5369664.1 Departmental dealing uncancelling the within CT - 10.10.2002 at 11:24 am 5369664.1 Building Line Restriction - 10.10.2002 at 11:24 am K11322 The southern side of Ghuznee Street is subject to the Wellington City Building Line By laws Nos 46/1924 and 55/1927 - 23.3.1932 at 2:23 pm Subject to the Reserves Act 1977

Identifier WN340/45 THE SAME SAME AND A PARTICIPATION 25 NEW ZEALAND. Land Transfer (C. Registration Act. 1924. 91 Vid 340 , Join 4:5 Drede Index. Vol 16 Folio 270 Application No. C 1959 CERTIFICATE OF TITLE UNDER LAND TRANSFER ACT. LIMITED AS TO ADDID TO THE thenty aiz od nine bandred and This Certificate, dated the day of September_ fourth ander the band and seal of the District Land Registrar of the Land Registration District of usseth that SPINED JOYOS of Wellington Bettle is seised of an estate in ite-timple (subject to such reservations, restrictions, second water, lieux, and interests as are matified by memorial under written or endemed hereon, subject also to any existing right of the Crown to take and hay off made under the provisions of any Act of the General Assembly of New Zesland) in the land hominator described, as the same is delivered by the plan hereon bordered ____ Erean , be the several admeasurements a little more or less, that is to say : All that parcel of land containing UNIT AND INTERIOR DIE FURREDUIS PERSIES more or lags situate in the City of Wellington being Lot 8 of a Syndirizion of Section So. 152 on the Public Map of the love of Jelliogton. Debut teres 10.136097 (250/297) 3rink Ctto DISCHARGE Coutts h Cranford und James Allmank 168 Eo. leceag (219/498) Talter Idrund DISCHARG ŧ Ghu3nee PRODUCED 34/5/9 lijunit all Order in Council No.1192 exempting Gnuznee Section 117 of The Public Forks Act, subjact to conditions as to building. So une D.L.Z. mfor 179998 froduced 1st Hace 1925 at 10 Water Edward. 11.5 eux, 152 Se tion flittes Rowly of Rable 24 noshull a 9.9 178 370 produced 30 the ollay - 1927 5.25 ph Henry - gre Hitho Re Hethe - He ighton filanis EQUIVALENT METRIC aur Ley addiester and Fortescue William 9 Scale SOLinks to an incl y a Public Serveret lists of -Go Sacenters Intered as. Hedichus A 929 at 2.18. p ars. CONTINUED" \$ 2.12

Identifier WN340/45 45 340 141 Mortes 92 28 to Horich Australia and same A 14/2 19+9, at 11-25 AM. 60 K. 11 27.2 -6 int to rea kr 338813 Cia fine by cars win he Somite of well 6 ching [19.24 Houray ssfigz for All es ta yte 4. 22. 4/5 A 10 35 A.m. K. 22048 Evidence 44 e that the compt name red 6th DISCHARGE of Faul Fojert Solah ofers described is Hele Bal Fojuel Salart potest 1510 11952.1 2 229360 Alizabeth tuatild WITHORAWAL 15 the theo age lospo tako 19 DISCHARGERAL nuraid 25 LOBOBUCED + 18/53 1...... " heavy 19.76 al Hund aur for 368 his the registered proprietors to Some of identington garde Proprietor Ca timited as liticale is longer 1:0 Seit. And Istone of Metungen CH n.Klar DISCHARGE Jan alton of Dortopse 229360 Aroduecal -Montgage 327791 Fordau Gray sto NEUSCHARGE of New Zarland Strapsgerauf 1954 21 10. 15 and Strapsgerauf 1954 21 10. 15 and 1 JAC. .78 Transfer 266311 Elizabeth matitica Re OAS to Septray Vernon Hucker of Hillington A.L.R ye 341529 Godon Grey Stor Insurfactures, froduced stat ceas The hate Haff Muniation at 1942 at 3 pm Specimie fanstrola t.l. mortgage 256387 Sy dney Corner Hacks, AIK DISCHARGE bert matied Variation DISCHARGED 341521 troduced 21de oducal 27.7. 1960 1942 ac agine ut 9.10 um Tere Britan Transfer 118983 to The Mayor Councillors and Citizens of the bity of Wellington 22.8.1967 at 10.47 am 12 antes 250337_2 in John Rouly and which the Trine Convin As the sice Zy Inquere 21/s/2018 1 - 30 Hidrond all dell' the 2 12 Wal of Allon Lyings 25 6 287 inch. E THE igneria montyngics to Franci Forteres 0. 4 in Spilline Country as Timenton B.041011.1 Gazette Notice (NZ Gazette ni st. 3/5/46 at 2.55 22.9.1989 No.163 P.4483) declaring the Within land to be a Recreation Reserve entgage 277552 Vier subject-to-the -Reserves-Act-1977 any DISCHARGE ar to its 10 27.10.1989_at_1.32_p.m. Randva is speciely ,to At. Y. My at 12. 13 2hardis A.L.R.





COMPUTER FREEHOLD REGISTER UNDER LAND TRANSFER ACT 1952 Limited as to Parcels

Historical Search Copy



IdentifierWN20D/599Land Registration DistrictWellingtonDate Issued18 November 1980

Prior References GN 416731.1


EstateFee SimpleArea369 square metres more or lessLegal DescriptionPart Section 152 Town of WellingtonPurposePleasure ground

Original Proprietors

Wellington City Council

Interests

Identifier WN20D/599 References Land and Doeds 69 00 Prior C/T REGISTER Transfer No. N/C. Order No. 375821.1 Gazette Notice 416731.1 LIMITED AS TO PARCELS 50 CERTIFICATE OF TITLE UNDER LAND TRANSFER ACT 0 one thousand nine hundred and eighty n District of WELLINGTON This Certificate dated the 18th day of November one thousan under the seal of the District Land Registrar of the Land Registration District of WITNESSETH that WELLINGTON CITY COUNCIL is seised as and for the purposes of a pleasure ground inscises of an estate in fee-simple (subject to such reservations, restrictions, encumbrances, liens, and interests as are notified by memorial underwritten or endorsed hereon) in the land hereinafter described, delineated with bold black lines on the plan hereon, be the several admeasurements a little more or less, that is to say: All that parcel of land containing <u>369 square</u> metres more or less situate in the City of Wellington <u>being part Section 152 Town of Wellington</u> — 1, ۰. A 59.9 GA, PP, 25 20.12 Measurements are Metric 50 25583 4 So. I



Appendix 3

Assessment criteria and guidelines for applications to use Glover Park

Anyone proposing to use any part of Glover Park for any specific purpose such as a short-term events or commercial activity must seek approval from the Council in the form of a licence or lease. Applications will be considered by the Council on the basis of the following criteria and guidelines.

Assessment criteria provide a specific and consistent framework for Council staff to follow when assessing the appropriateness of a proposed activity for Glover Park.

Assessment guidelines supplement the criteria and provide additional direction for decision making.

Assessment criteria

Applications for concession licences or leases to use part of Glover Park for short-term events or commercial activity, as set out in sections 3.2 and 3.3 of this document, shall be assessed by the Council on the following criteria:

- 1. The activity must be appropriate to and consistent with the passive recreational use and character of Glover Park as a public space.
- 2. The proposed activity must seek and comply with all/any appropriate Wellington City Council permissions, bylaws, and consents, such as pavement permission for use of public land, liquor control bylaws, traffic management requirements and noise bylaws etc.
- 3. The open-space and passive character of the park must predominate. The Council must ensure that the park is not 'overused' in terms of the amount of space used for events/concessions at any one time and in terms of timing a frequency of concessions.
 - Applications shall be considered with regard to their proposed nature, effects on the park character, proposed frequency and duration.
 - Applications will be considered with regard to all other proposed and existing applications and activities for Glover Park.
- 4. The proposed purpose, location, specific area, duration and operating times of the event/use must be specified in writing by the applicant for consideration by the Council.

- 5. Installation of any built structures required for the operation of a concession shall be subject to Council approval. If approved, they shall be at a cost to the concession holder. All structures shall be removed and remedial works carried out (if required by the Council) at the concession holder's cost, immediately, on expiry of the licence/lease.
- 6. Trees, vegetation, surfaces and structures within the park shall not be moved or damaged in anyway by a licensee/leaseholder. Any damage shall be repaired to the satisfaction of the Council at the licensee/leaseholder's cost within a reasonable time. The Council retains the right to require a bond from approved licensee/leaseholders.
- 7. The park shall be cleaned and tidied after an event by the licencee/lessee to the satisfaction of the Council.

Assessment guidelines

- (i) Short-term events are considered to be events that last no longer than three days.
- (ii) The regularity of events needs to be limited to ensure the park is predominantly available for public passive recreational use.
- (iii) Access through the park may be restricted during short-term events, for security reasons. Prior approval for this is required from the Council.