Relevant chapters and abbreviations:

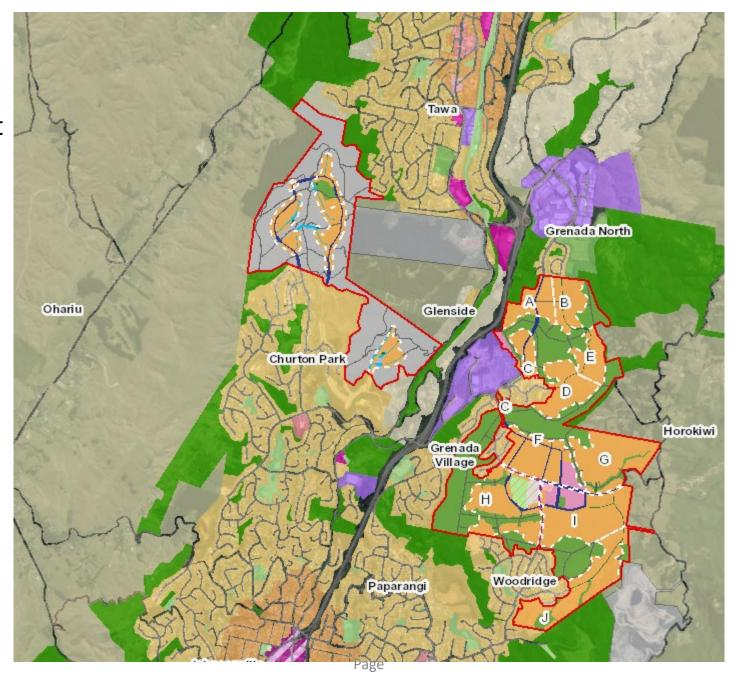
• Future Urban Zone (FUZ) - notified underlying zoning of Development Areas

- Development Area 2 Lincolnshire Farm (DEV2)
 - Appendix 12 (APP12) Lincolnshire Farm Development Area
 - Figure 8 APP12: Concept plan of Local Centre
- Development Area 3 Upper Stebbings and Glenside West (DEV3)
 - Appendix 13 (APP13) Upper Stebbings Glenside West Development Area

Overview of the Future Urban Zone (red outline)



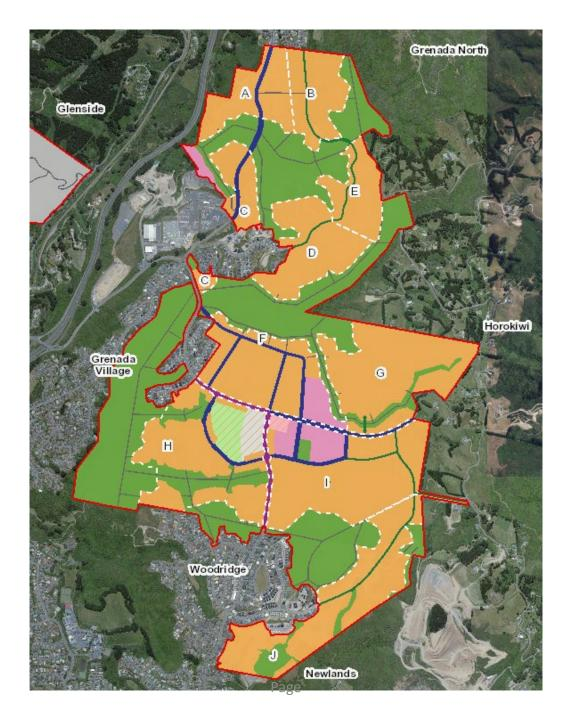
Overview of FUZ with Development Areas shown in red boundary and context of surrounding zones



DEV2 Lincolnshire Farm Development Area

Lincolnshire Farm

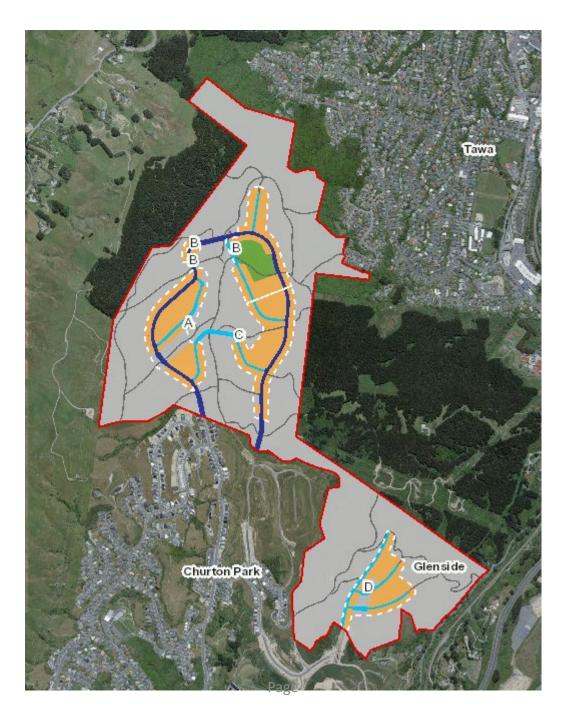
- Development area boundary
 Neighbourhood park catchment
- Potential connection
- Walking track
- Medium density residential
- Clean fill
- Collector road
- Community sports and active recreation
- General industrial
- Key local road
- Natural open space
- Neighbourhood centre
- Neighbourhood park
- Principal road
- School and community hub



DEV3 Upper Stebbings and Glenside West Development Area

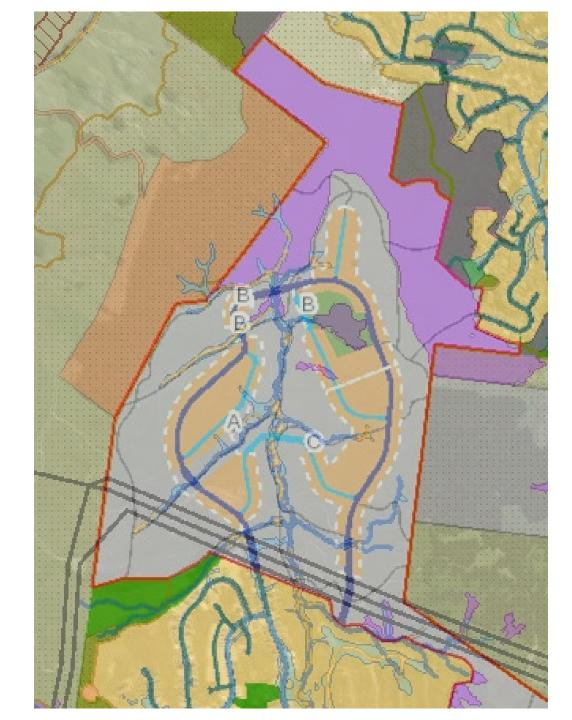
Upper Stebbings & Glenside West

- Development area boundary
 Neighbourhood park catchment
- Walking track
- Medium density residential
- Bus stop
- Collector road
- Indicative local road
- Natural open space
- Neighbourhood park
- Unbuilt areas (open space, cut & fill batters)

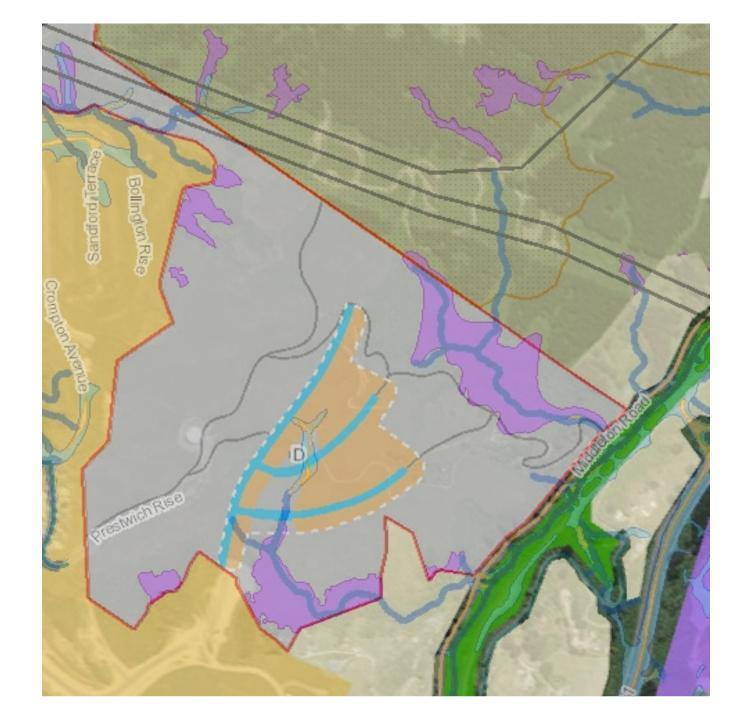


DEV3 overview

Upper Stebbings overlays

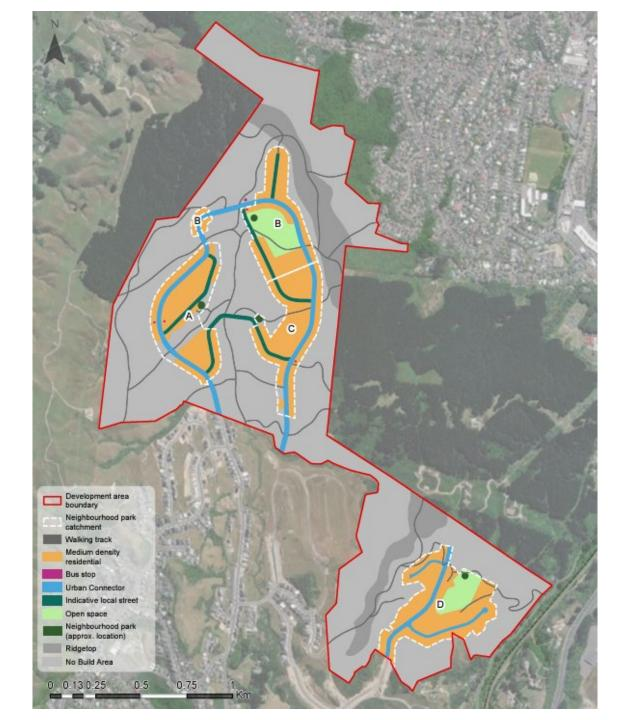


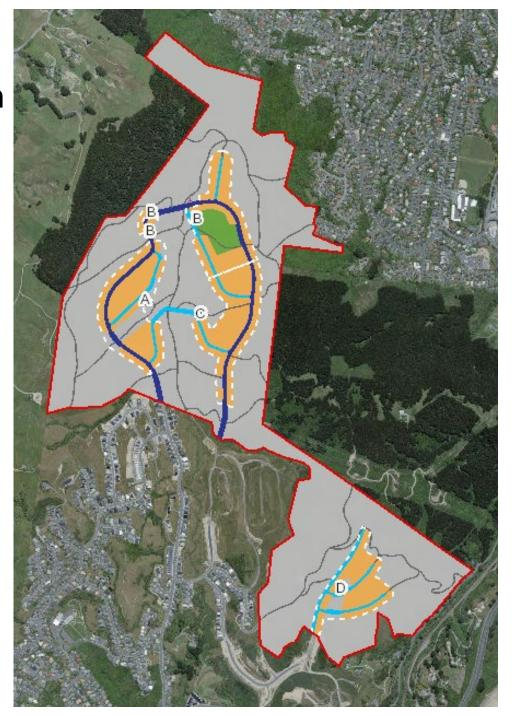
Glenside West overlays

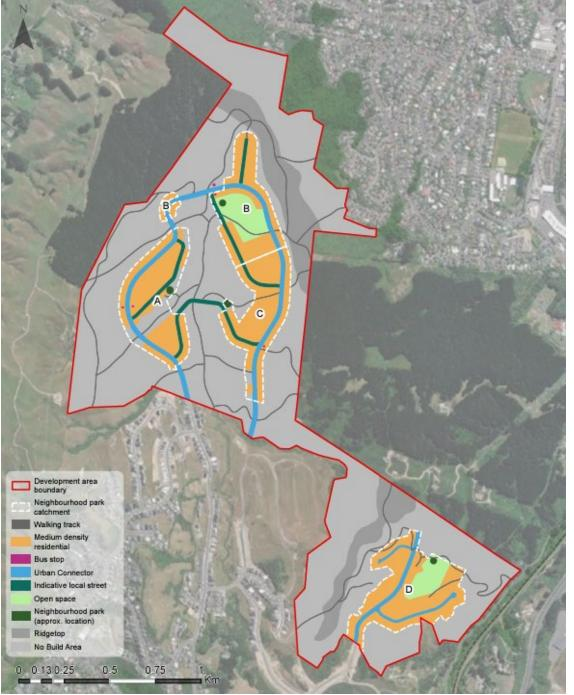


DEV3 mapping amendments

Appendix D Recommended amendments to DEV3

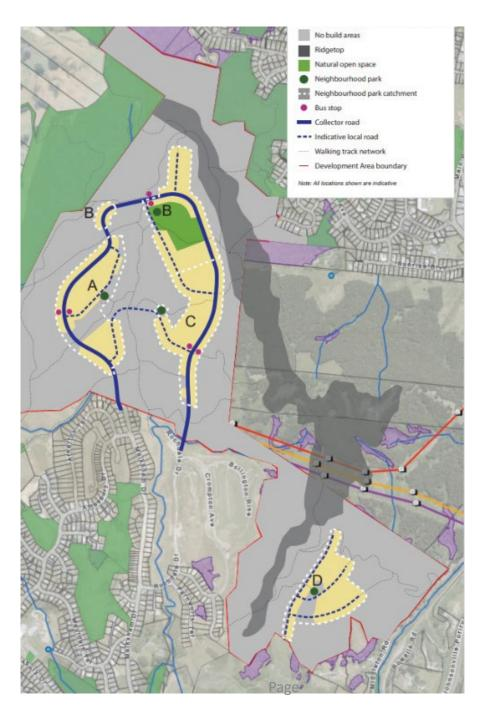


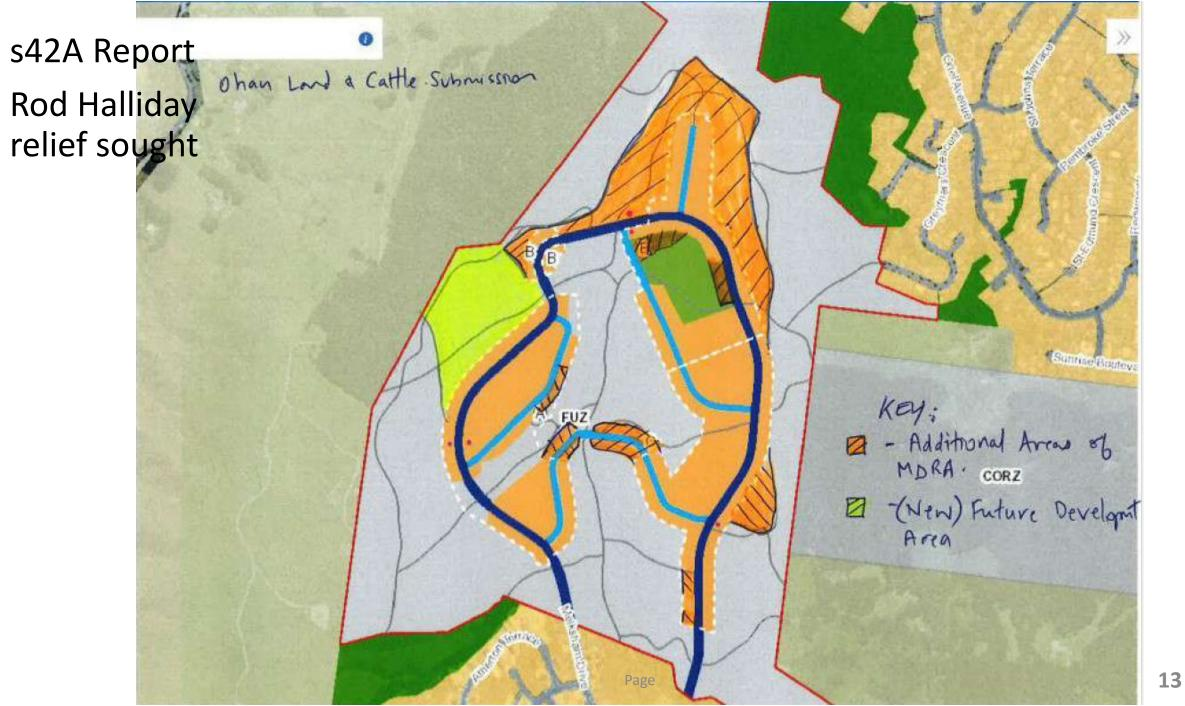




Page 11

s42A Report WCC relief sought

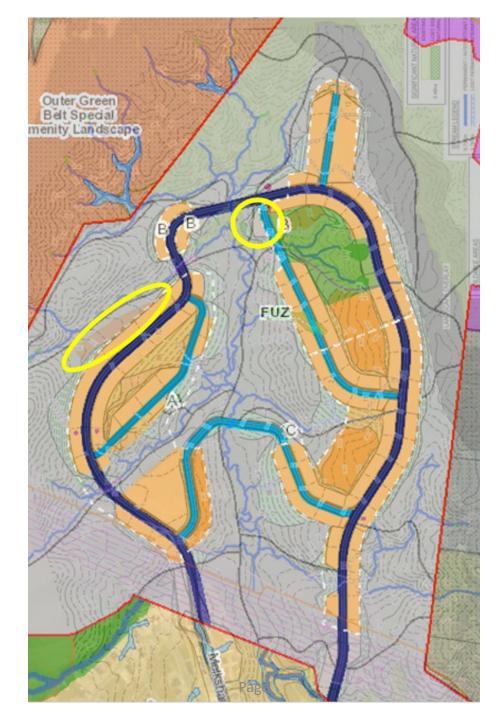




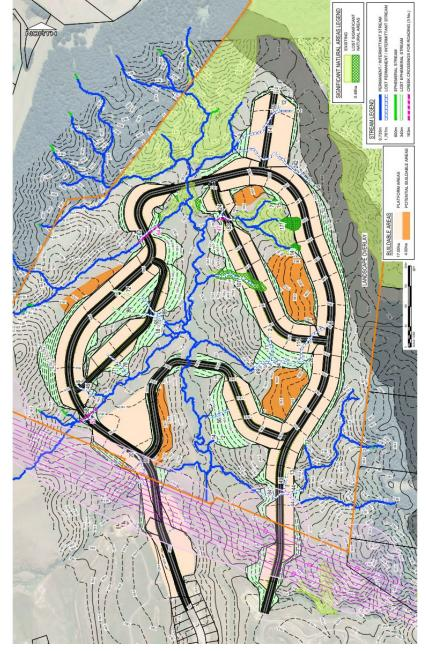
s42A Report My response

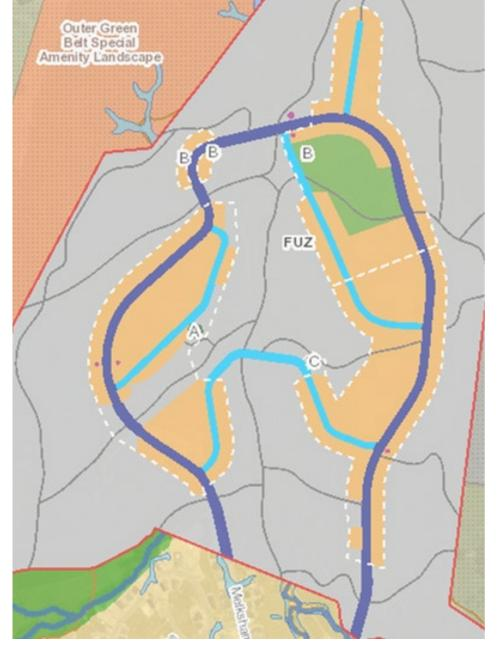


Supplementary evidence



Supplementary evidence



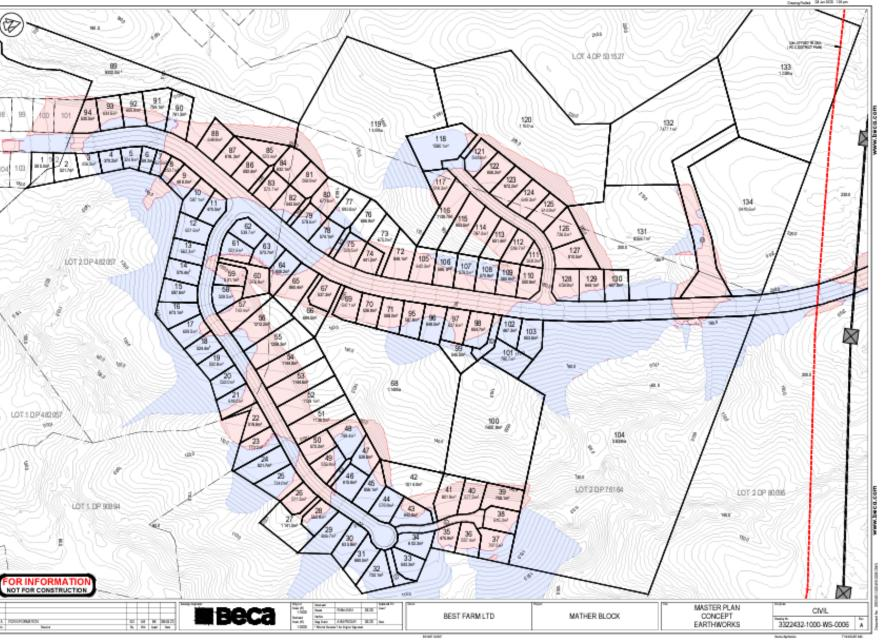


Page 16



s42A Report

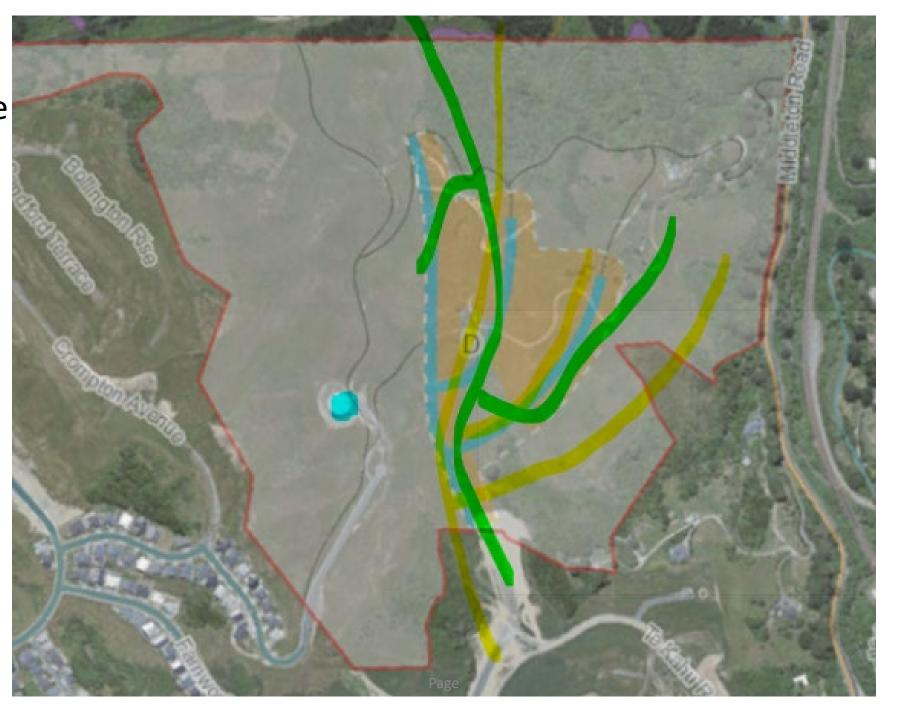
My response



Page 18

s42A Report My response

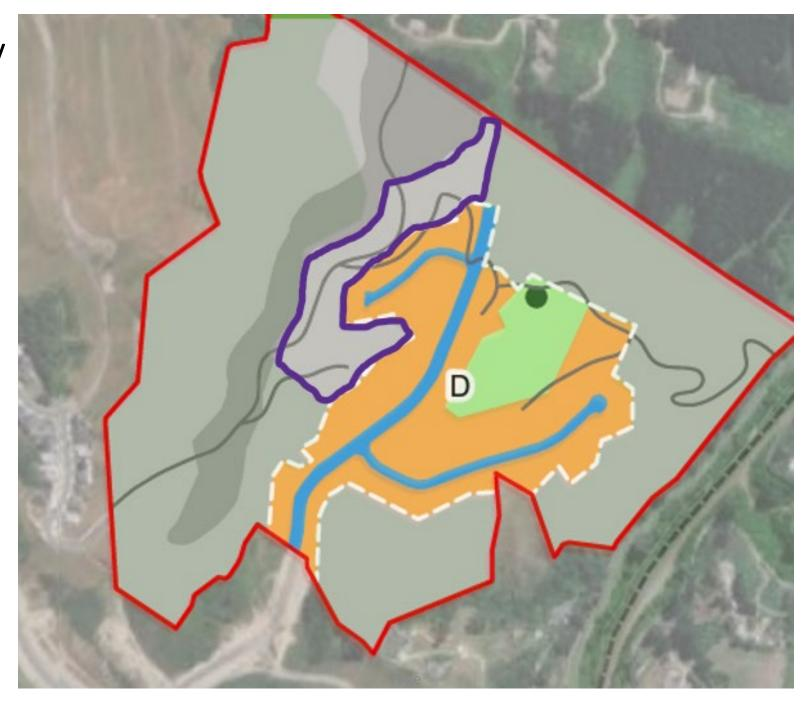
s42A Report My response

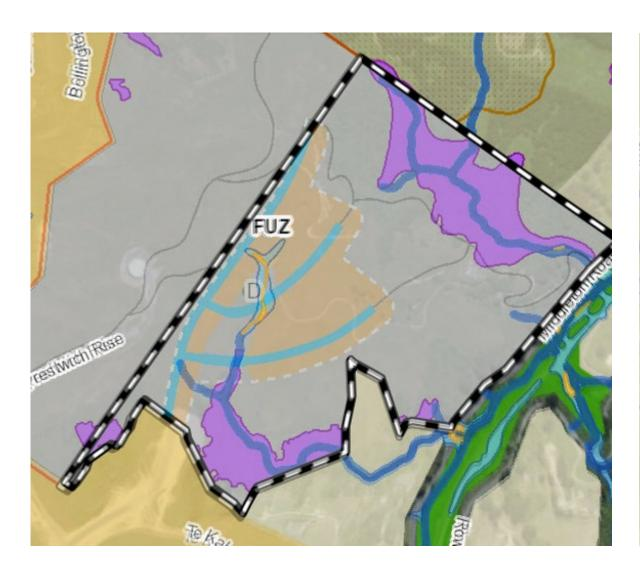


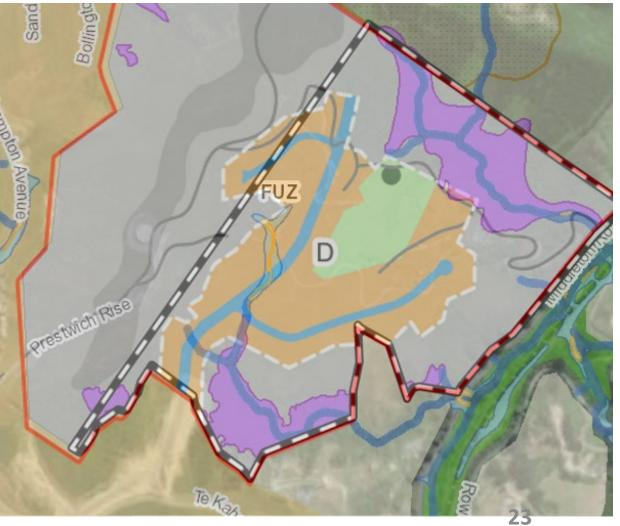
s42A Report My response



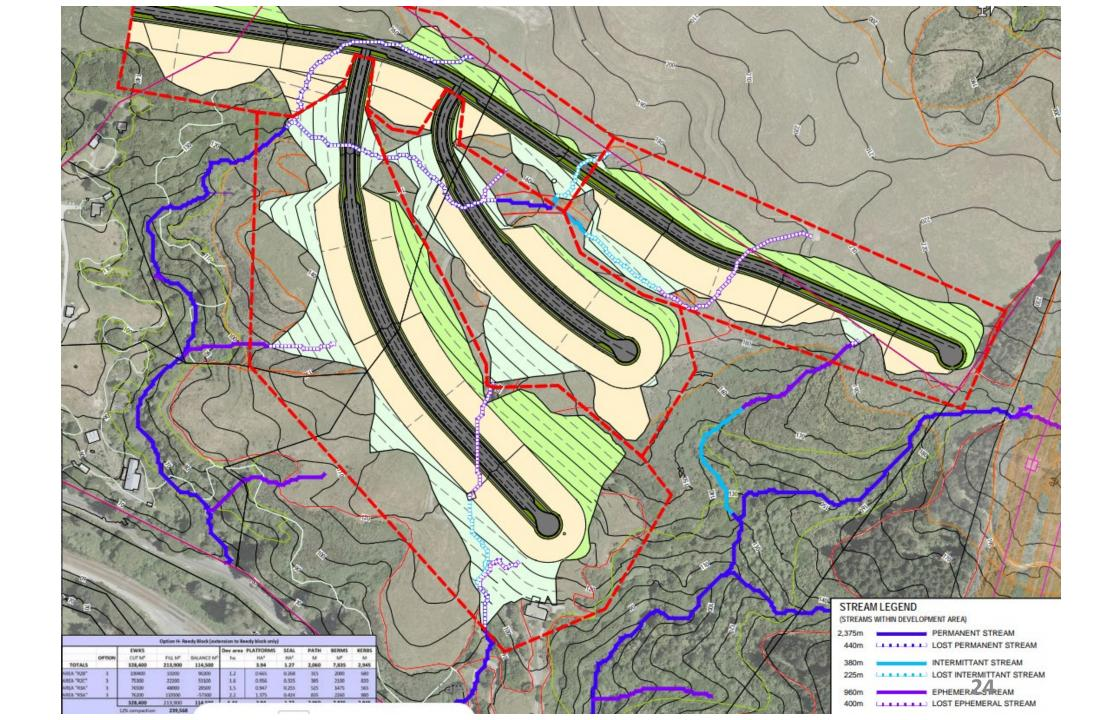
Supplementary evidence response





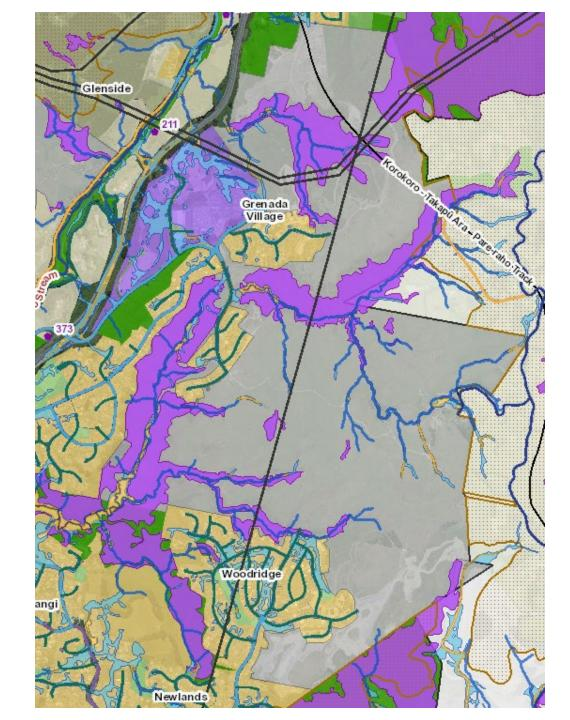


Background



DEV2 overview

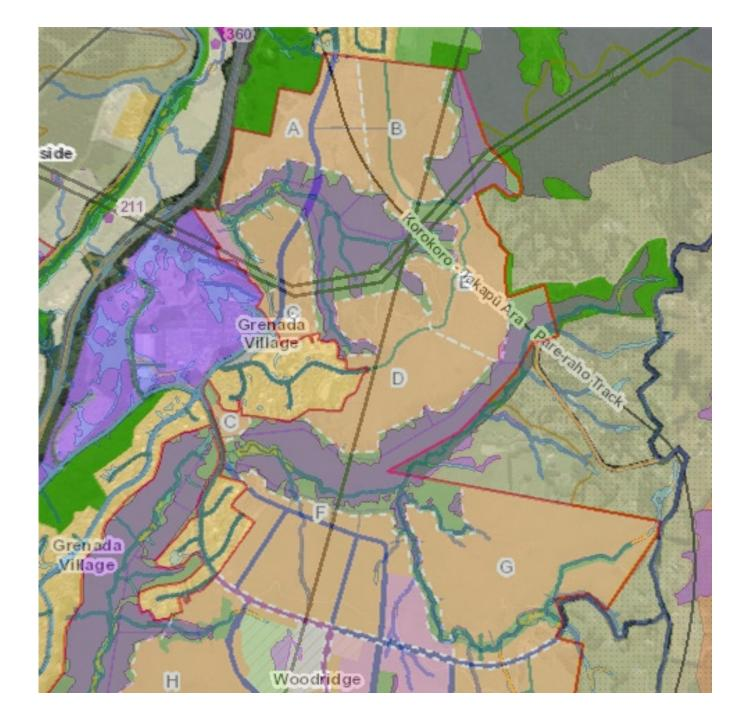
Lincolnshire Farm overlays



Lincolnshire
Farm (south)
Development
Area with
overlays

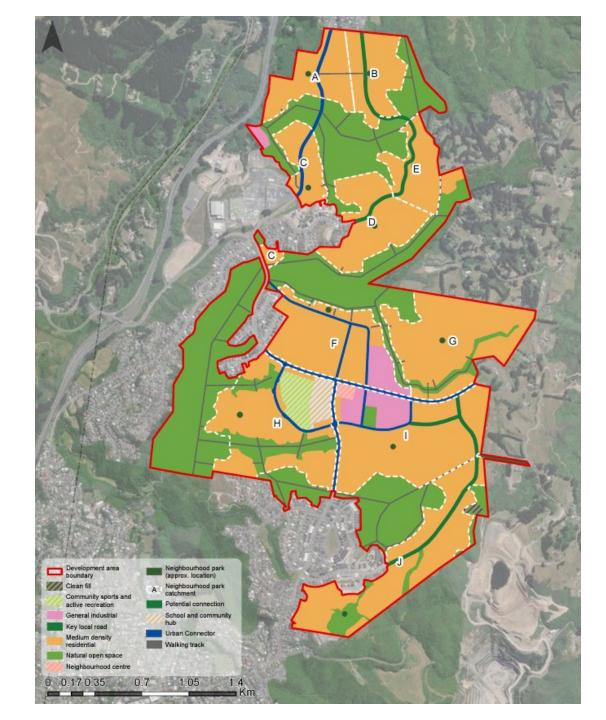


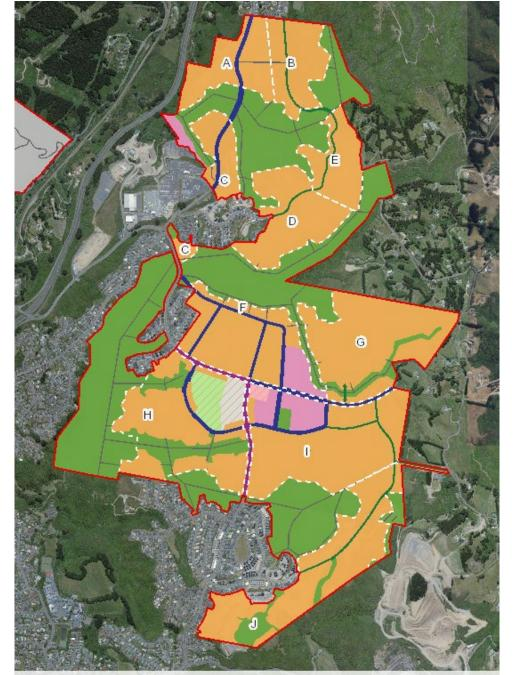
Lincolnshire
Farm (north)
Development
Area with
overlays

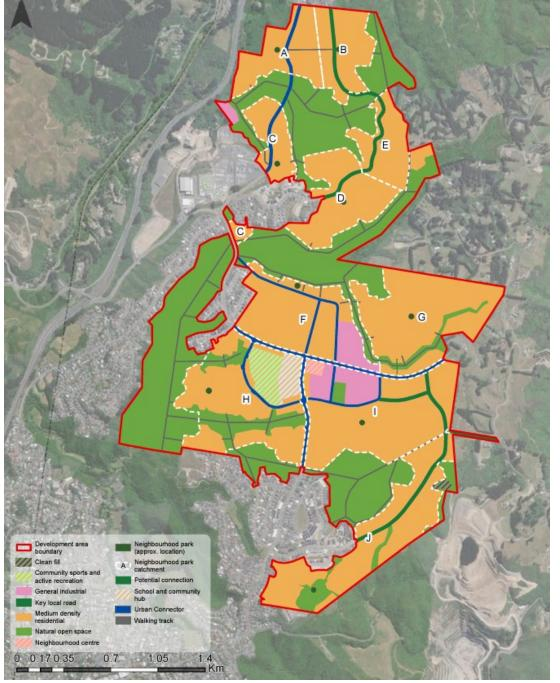


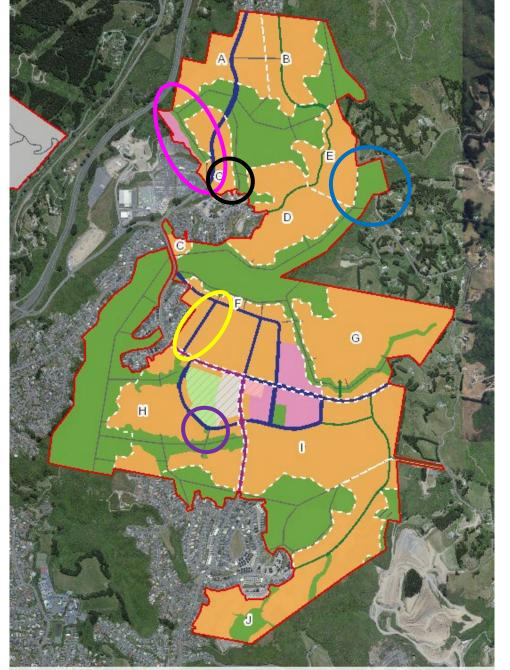
DEV2 mapping amendments

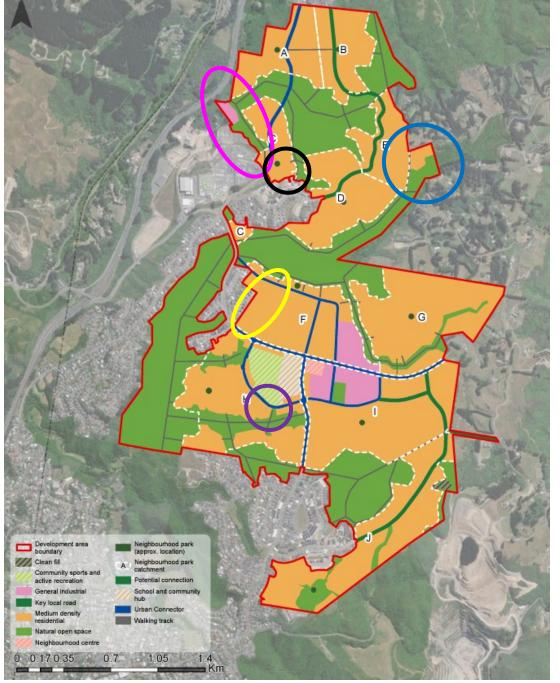
Appendix D Recommended amendments to DEV2



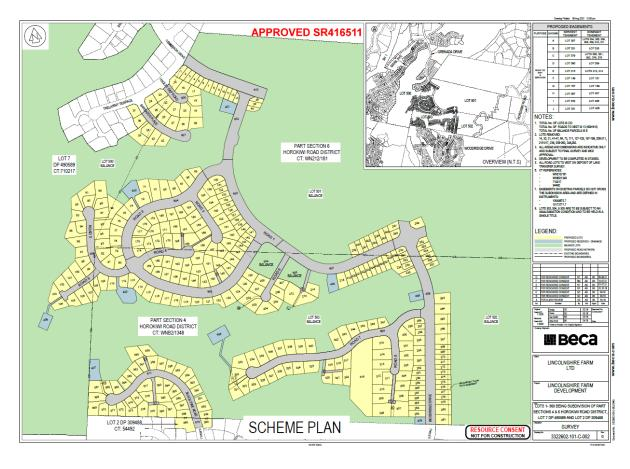








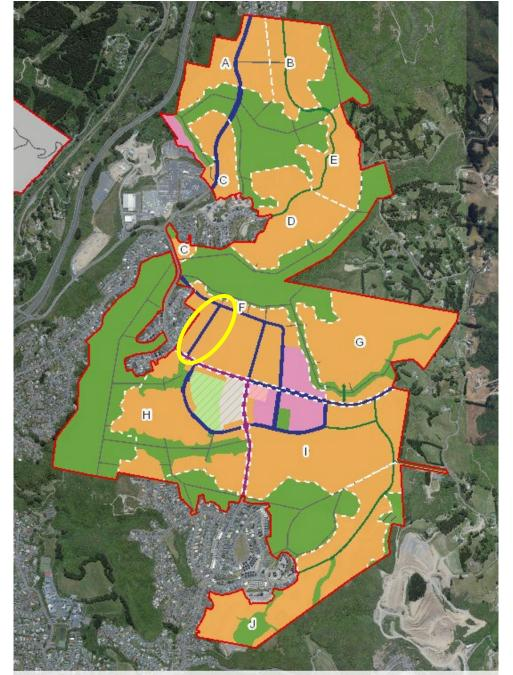
Lincolnshire Farm

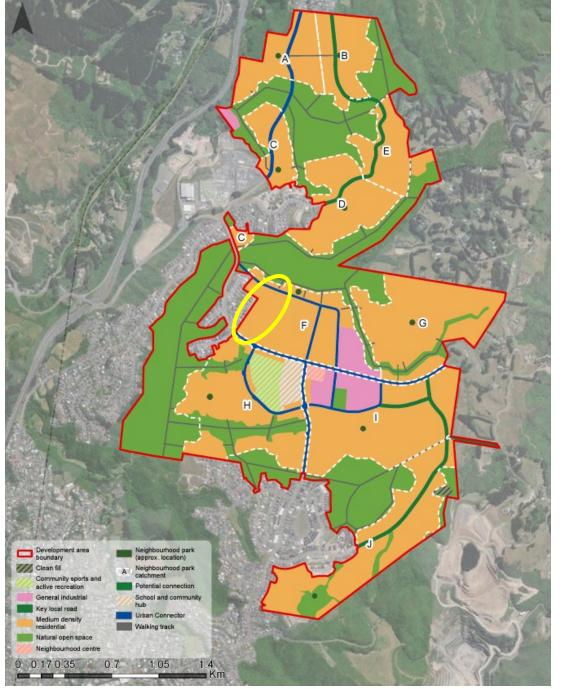




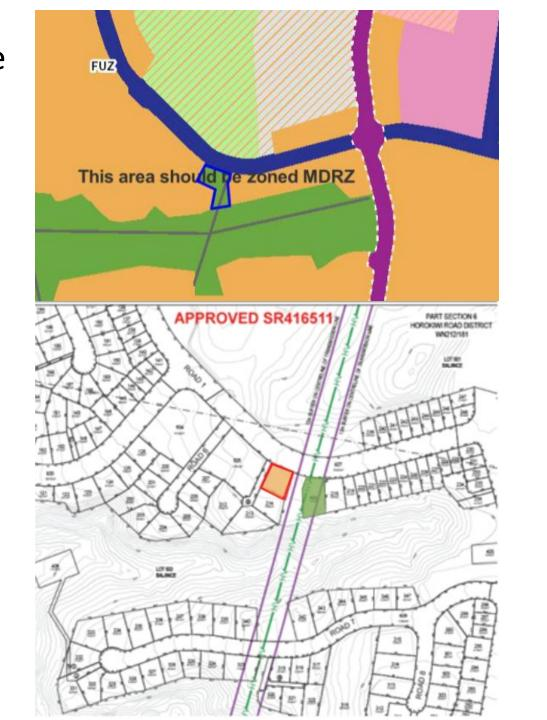
Lincolnshire Farm

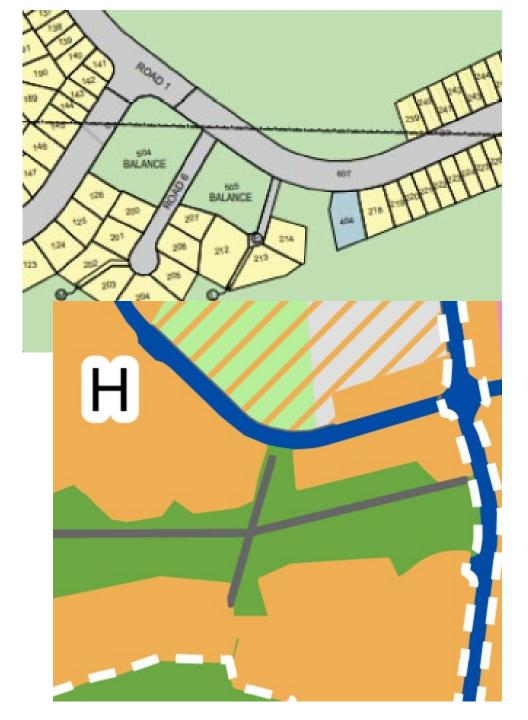


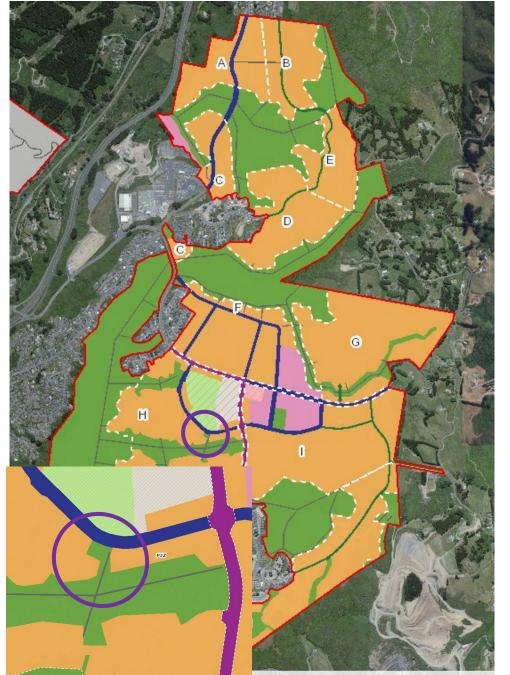


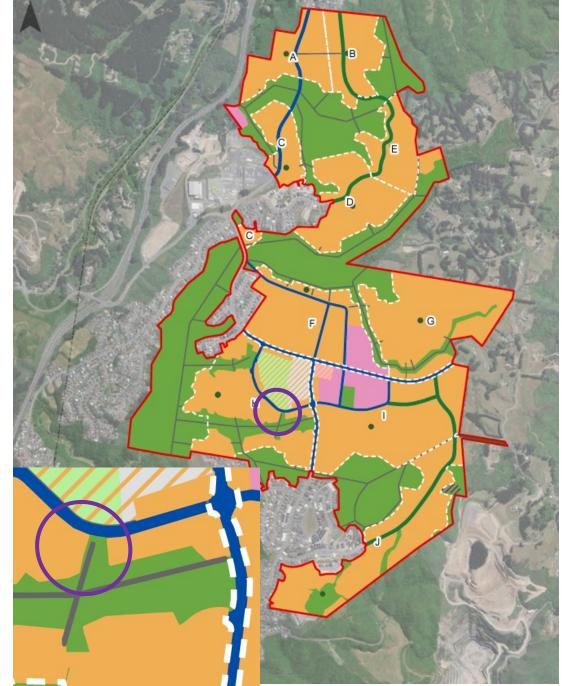


Lincolnshire Farm



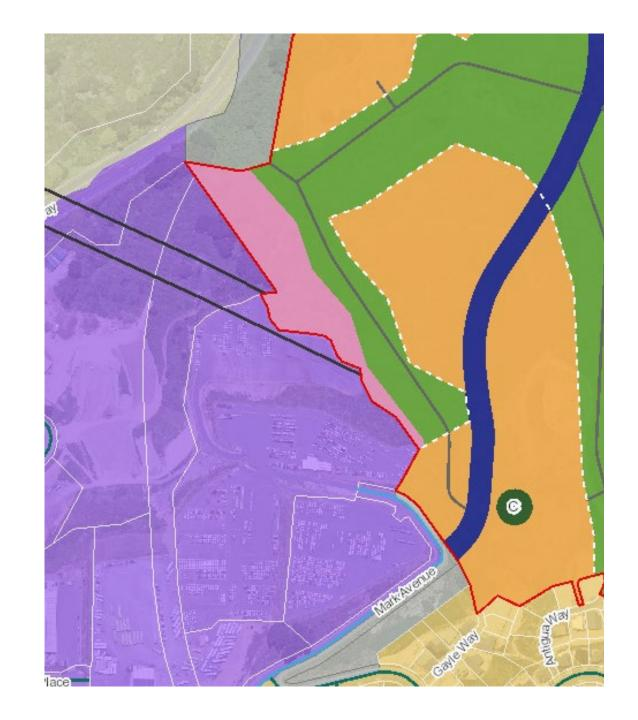


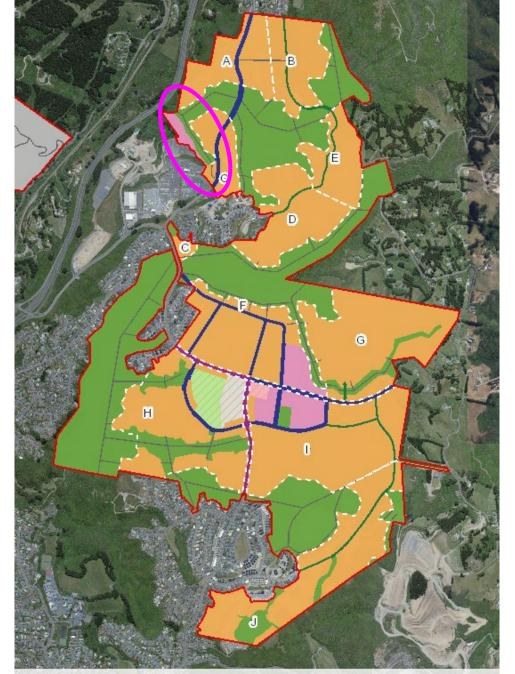


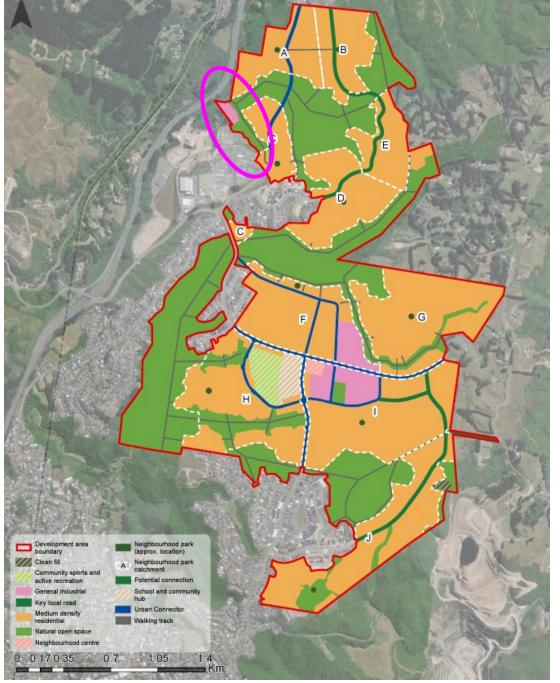


Lincolnshire Farm



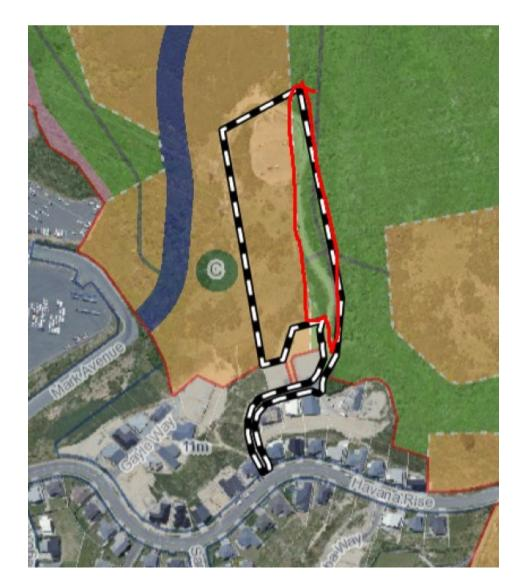


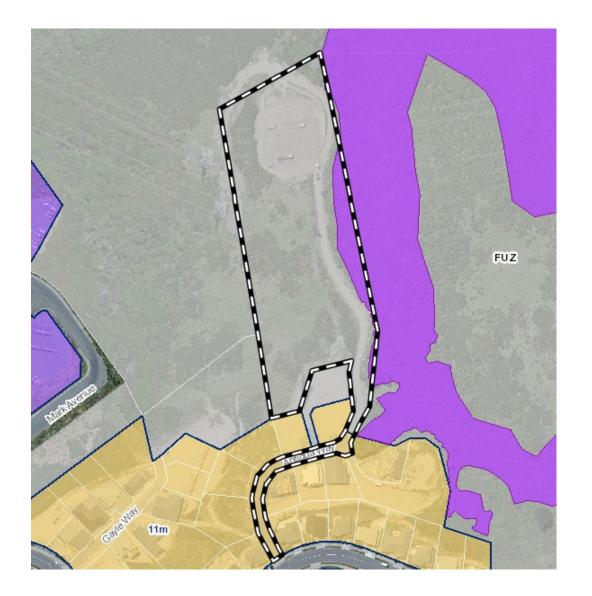


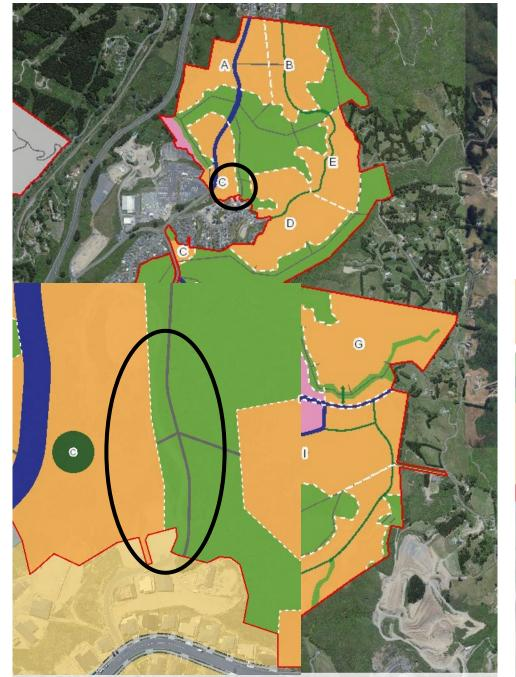


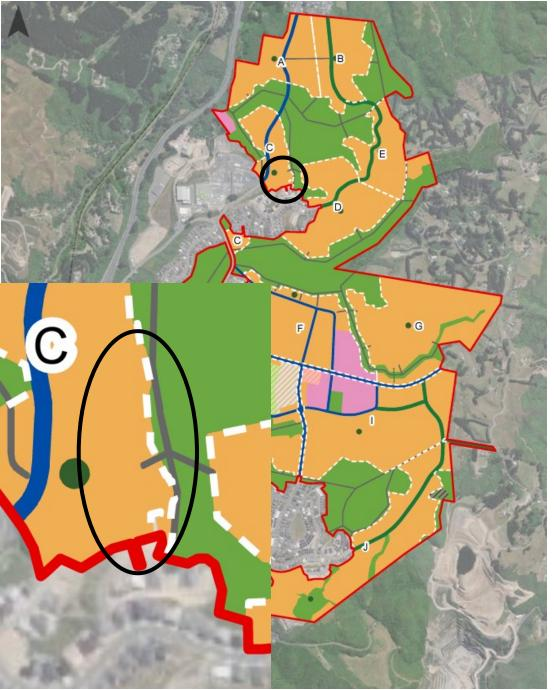
Lincolnshire

Farm









Lincolnshire

Farm



