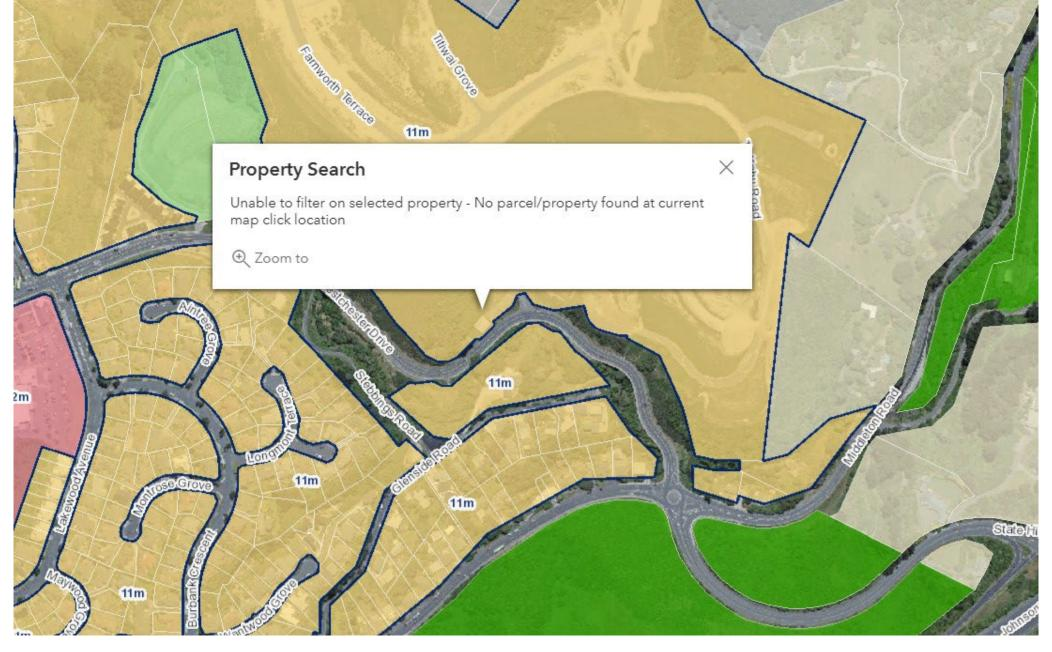
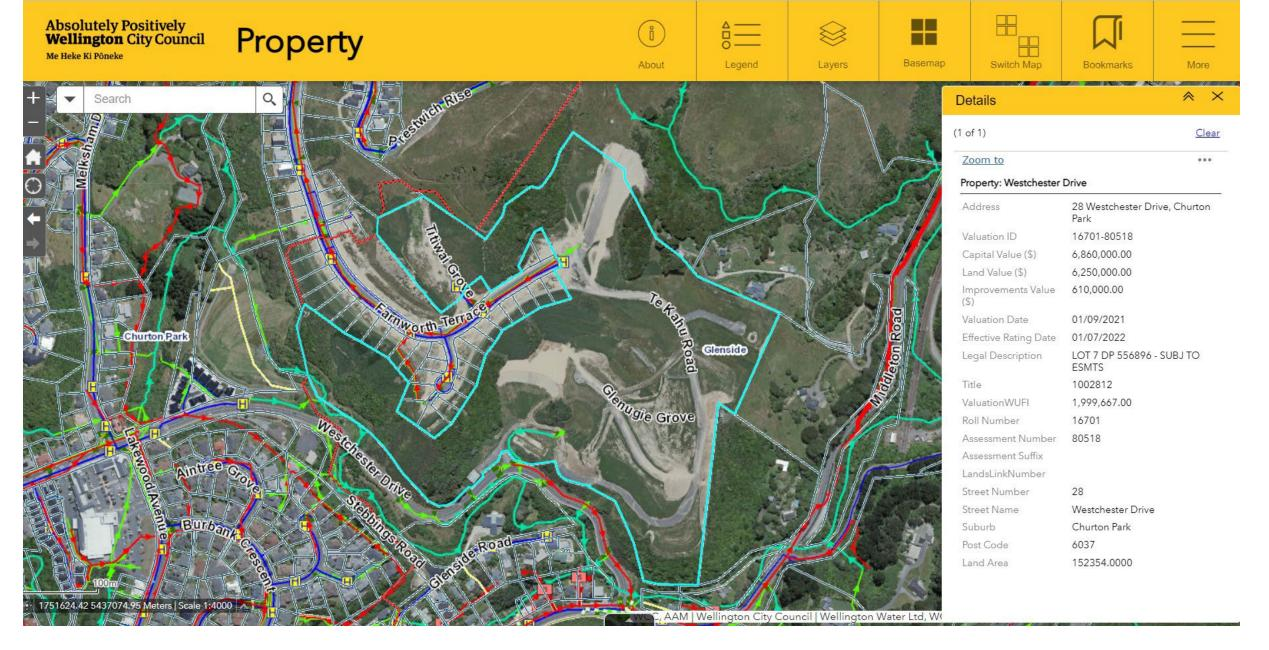
c1841 Burial site 28 Westchester Drive Glenside



The property where the burial site may be, has no record on the District Plan and should have. Every other property does.

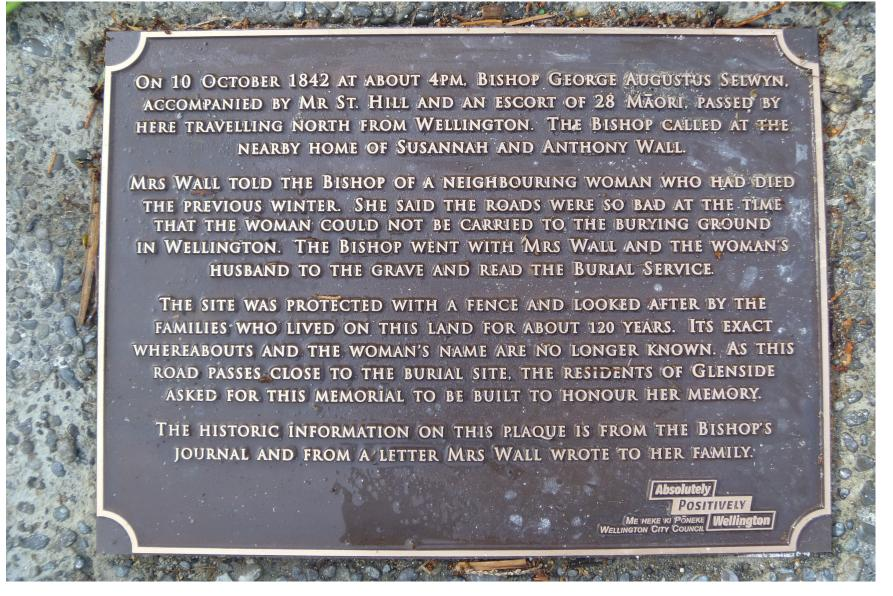


The property exists on Wellington City Council maps as 28 Westchester Drive although in the incorrect suburb.



As stated in the written submissions, Wellington City Council engaged an archaeologist to ensure the burial site was not bulldozed during the construction of Westchester Drive and built a Memorial.





Burial site was blessed by Bishop Selwyn in on 10 October 1842 in the presence of the deceased women's husband. Mrs Wall of the nearby Halfway House, showed him the site. The Bishop was accompanied by an escort of 28 Māori.













Unveiling of Memorial in 2013. Participants included Rev Ben Johnson-Frow, St John Anglican Church, Johnsonville, Sir Tamati Reedy, MP Peter Dunne, Mayor Celia Wade-Brown, Northern Ward City Councillors, local community and City Council officials, showing civic and community respect and recognition of the deceased woman buried nearby.



The property is likely to be developed and the property address should include an alert so that in the future, Wellington City Council and Heritage NZ personnel are aware that there may be a body buried there, to inform decision making and enable legal process for dealing with burial sites to be followed. No technical archaeology investigation has been done under the shed or in the trees or on the hillside.



View looking north from Memorial across to the property.



Previous earthworks on the block have been significant.

If Heritage NZ are unaware of consent applications for the site, the burial site could be destroyed.

The railway survey marker at 395 Middleton Road

Seeking its protection as a heritage site with a view shaft from the marker to the railway portal









