

**REPORT 8** (1215/11/IM)

### Report of the Regulatory Processes Committee Meeting of Friday 15 June 2006

Members: Mayor Prendergast, Councillors Gill (Chair) Armstrong, Cook, Foster, Goulden, Morrison, Pepperell, and Wade-Brown.

#### THE SUBCOMMITTEE RECOMMENDS:

1. ITEM 028/06RP PROPERTY FOR DISPOSAL UNDER PUBLIC WORKS ACT 1981: LEGAL ROAD ADJOINING 50 VICTORIA STREET AND PART OF CHEWS LANE (1215/53/IM) (REPORT 1)

#### THAT Council:

- 1. Pursuant to section 116 of the Public Works Act 1981:
  - (a) Agree that the area of airspace above the unformed legal road adjoining 50 Victoria Street and part of Chews Lane (refer to Appendices 1, 2 and 3 of this report) is not required for a Public Work.
  - (b) Authorise Council officers to request that Land Information New Zealand, by notice in the Gazette, declare the airspace stopped.
- 2. ITEM 029/06RP PROPERTY FOR DISPOSAL UNDER PUBLIC WORKS ACT 1981 AND THE LOCAL GOVERNMENT ACT 1974: LEGAL ROAD ADJOINING 32 NEWPORT TERRACE, SEATOUN (1215/53/IM) (REPORT 2)

#### THAT Council:

- 1. Pursuant to s40 of the Public Works Act 1981 and s342 and s345 of the Local Government Act 1974:
  - (a) Agree that the area of unformed legal road adjoining 32 Newport Terrace, Seatoun is not required for a Public Work (Appendix 4 of this report).
  - (b) Authorise Council officers to commission the s40 report from suitably qualified consultants to identify whether the land must be offered back to its former owner or their successor, or whether an exemption from offer back applies.

Leonie Gill Chair

# APPENDIX 1 AERIAL VIEWS



Accuracy in urban areas: +/-1m Accuracy in rural areas: +/-30m Other information generally +/- 1m

accuracy.

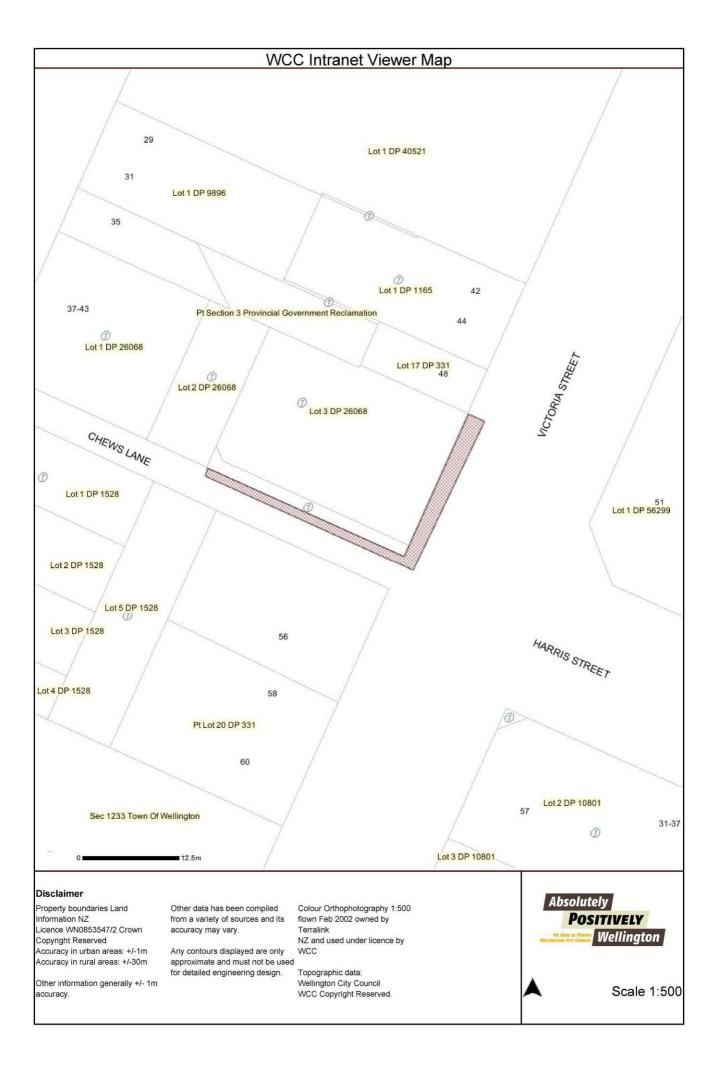
accuracy may vary.

Any contours displayed are only approximate and must not be used for detailed engineering design.

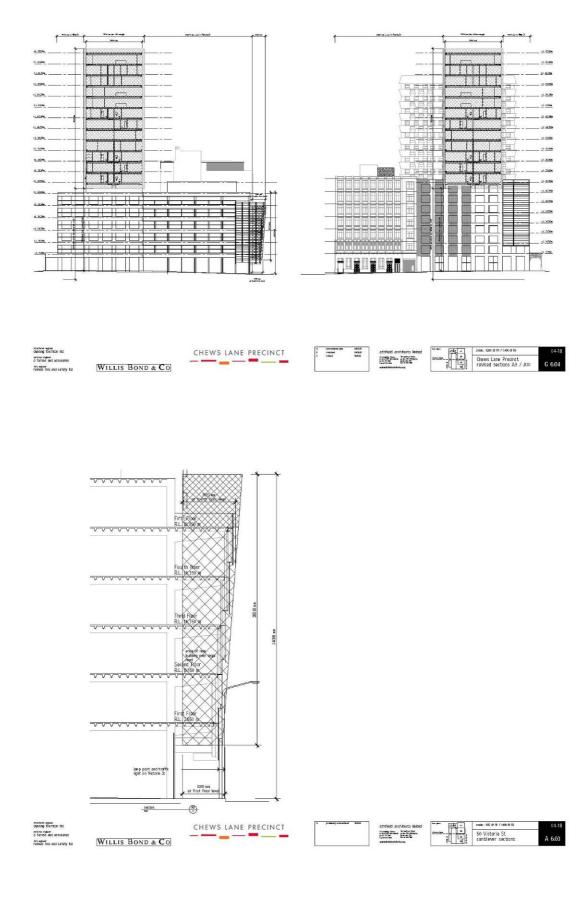
NZ and used under licence by WCC

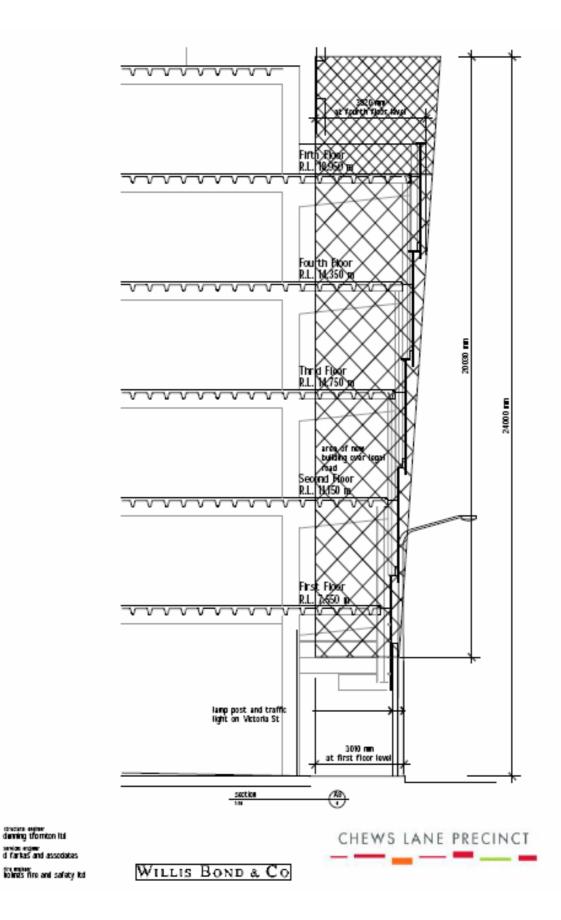
Topographic data: Wellington City Council WCC Copyright Reserved. Wellington

Scale 1:500



# APPENDIX 2 ARCHITECTURAL ELEVATIONS





### APPENDIX 3 SITE PHOTOGRAPHS





### **APPENDIX 4**



Property boundaries Land Information NZ Licence WN0853547/2 Crown Copyright Reserved Accuracy in urban areas: +/-1m Accuracy in rural areas: +/-30m

Other information generally +/- 1m accuracy. from a variety of sources and its accuracy may vary.

Any contours displayed are only approximate and must not be used for detailed engineering design.

Colour Orthophotography 1:500 flown Feb 2002 owned by Terralink NZ and used under licence by WCC

Topographic data: Wellington City Council WCC Copyright Reserved. Absolutely **POSITIVELY** Wellington

Scale 1:500