ORDINARY MEETING

OF

OUTER GREEN BELT MANAGEMENT PLAN HEARING SUBCOMMITTEE

MINUTE ITEM ATTACHMENTS

Time: 1:30pm

Date: Tuesday, 16 April 2019

Venue: Ngake (16.09)


Level 16, Tahiwi 113 The Terrace Wellington

Business Page No.

2.2 Outer Green Belt Management Plan Oral Forum 16 April 2019

Gordon Somerville tabled documents

2. Jon Devine tabled documents 12






From Gorden Somerville

Somerville

From Gooden

16 APRIL 2019






Me Heke Ki Põneke



(ston after) somerville Copyed About


Somerville



Me Heke Ki Põneke




From Chertwell Done





from Godon Somerville from Chertwell Drive

erea. EMB1. area From Gordon Somerville



OUTER GREEN BELT MANAGEMENT PLAN HEARING SUBCOMMITTEE 16 APRIL 2019

Me Heke Ki Pōneke



Outer Green Belt Management Plan 2019

Submission specific to the inclusion of the Mountain Bike Tracks on Johnston Hill.

I would like to make the following points;

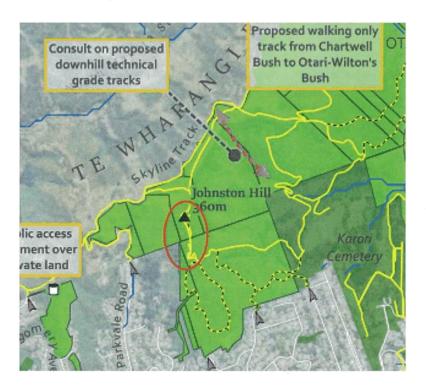
Walking tracks

On Page 140 of the Plan it correctly states; "Tracks in Ōtari Wilton's Bush and on Johnston Hill have been designated walking-only under the Open Space Access Plan 2016 as being unsuitable for biking."

The Sector 4 Map on page 146 incorrectly notes the upper part of the Penlington Track on the ridgeline has been denoted as a "Shared Use Track". This has previously never been the case as Johnston Hill signage has always had a "No Cycling" sign included. The upper part of this track on the ridge is primarily stairs and is unsuited for cycling.

The erosion of walking tracks in Wellington is of significant concern to the community. This track is frequented by the public extensively, and is one of the most used walking tracks in these hills.

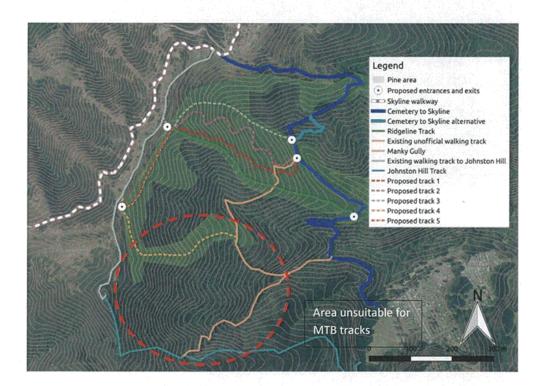
There is a significant safety issue in having dual use tracks, as the most successful mountain bike tracks are specific use tracks.



OUTER GREEN BELT MANAGEMENT PLAN HEARING SUBCOMMITTEE 16 APRIL 2019

As such, I submit that the use of the Johnston Hill track for uphill cycling, and tracks 4 and 5 as located are unsuitable for mountain bike tracks they will affect the ecology and potential for bush regeneration.

Should the consideration for a mountain bike area be included in the Management Plan, I would submit that it should be qualified with an appropriate area rather than a general description open to interpretation.



Jon Devine Karori, Wellington

OUTER GREEN BELT MANAGEMENT PLAN HEARING SUBCOMMITTEE

16 APRIL 2019



Track 4 area



Track 4 area