

O RIG IN AL MAP DIZE: A3 DATE: 23/06/2013 AUTHOR: ayak DC REFERENCE:



Oriental Parade - Freyberg Car Park [Oriental Bay] Proposed Metered Parking TR26-13

Property boundaries, 20m Contours, road names, rail line, address & title points sourced from Land Information NZ. Crown Copyright reserved. Property boundaries accuracy: +/-1m in urban areas, +/-30m in rural areas. Census data sourced from Statistics NZ. Postcodes sourced from NZ Post. Assets, contours, water and drainage information shown is approximate and must not be used for detailed engineering design.

Other data has been compiled from a variety of sources and its accuracy may vary, but is generally +/- 1m.

MAP PRODUCED BY: Wellington City Council 101 Wakefield Street WELLINGTON, NZ

ORIGINAL MAP SIZE: A4 AUTHOR: agate2c DATE: 29/08/2013 REFERENCE:

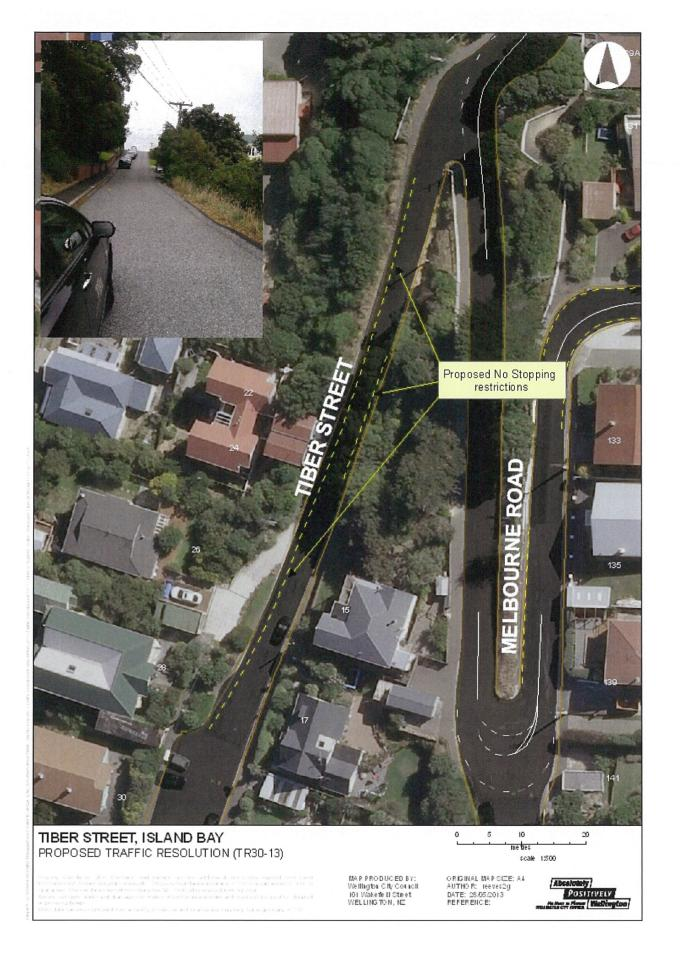
Absolutely POSITIVELY


Scale 1:600



MAP PRODUCED BY: Wellington City Council 101 Wakefield Street WELLING TON, NZ ORIGINAL MAPSIZE: A4 AUTHOR: reeves2g DATE: 28.05/2013 REFERENCE:

Hitchesh Colleged And Traffic Monacoter of

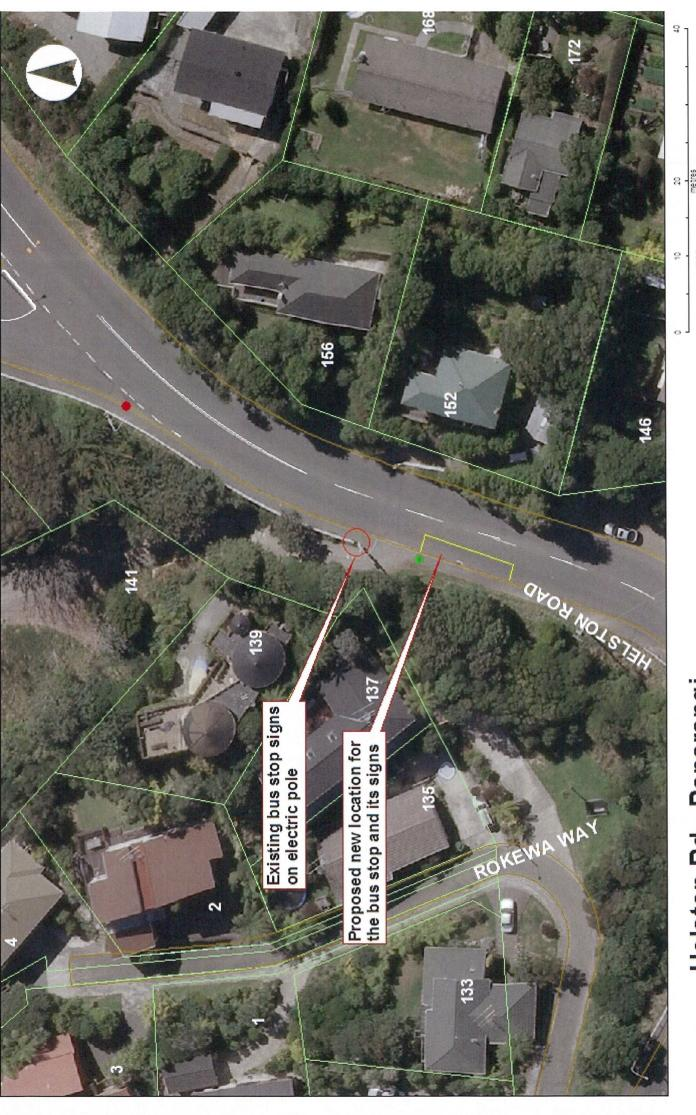




CHECK PLAN			
	Initials	Date	Signed
Drawn			
Checked			
Approved			

MAP PRODUCED BY: Wellington City Council 101 Wakefelti Street WELLING TON, NZ





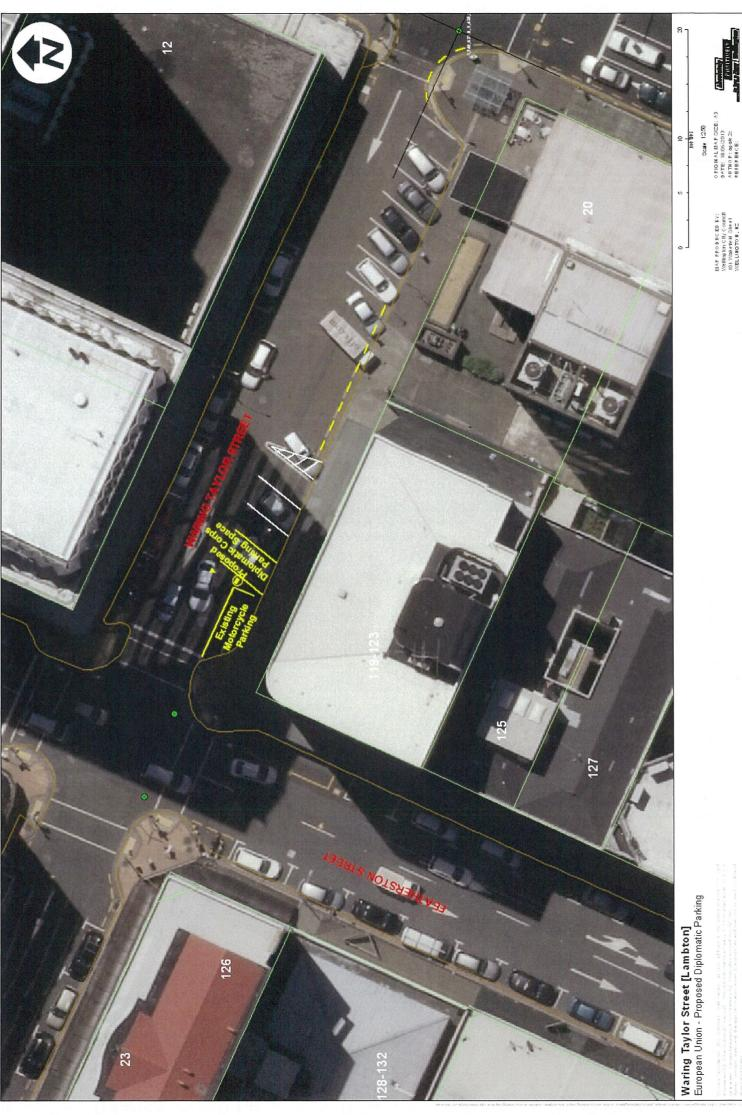
Proposed Bus stop relocation - TR(35 - 13) Helston Rd - Paparangi

ORIGINAL MAP SIZE: A3 DATE: 22/05/2013 AUTHOR about?! REFERENCE:

Absolutely







Waring Taylor Street [Lambton] European Union - Proposed Diplomatic Parking

MAP PRODUCED BY: Welling bnicity claudition Waketell Sireat WELLINGTON, NZ



Popully Coundance. 20th Contours, mad mances, call fine, address & title points scorned mon Lanitomistics NA, Crown Copyright its eryst. Propietly boundaries accuracy (47 mm unum arrais) (4,00m) of a rais. Census data scorned from Statistics NA. Poste day sourced from NA Post. Seeds, contours, water and dismost entimation shown a sourcement, and monitor to used for disafe.

Other data than bright compiled from a variety of sources, and its accuracy may very, but in generally, 47. Tim

MAP PRODUCED BY: Wellington City Council 101 Wakefield Street WELLINGTON, NZ ORIGINAL MAPSIZE: A4 AUTHOR: agate2c DATE: 11.06/2013 REFERENCE:

Posmore Dosmore





WILSON STREET (CAR PARK), NEWTOWN PROPOSED TRAFFIC RESOLUTION TR42-13

in compiled from a variety of yoursels and its accuracy may vary that is generally in tim

MAP PRODUCED BY: Wellington City Connoll 101 Waketle ti Street WELLING TON, NZ

ORIGINAL MAPSIZE: A4 AUTHOR: reeves2g DATE: 20.06/2013 REFERENCE:

scale 1:250