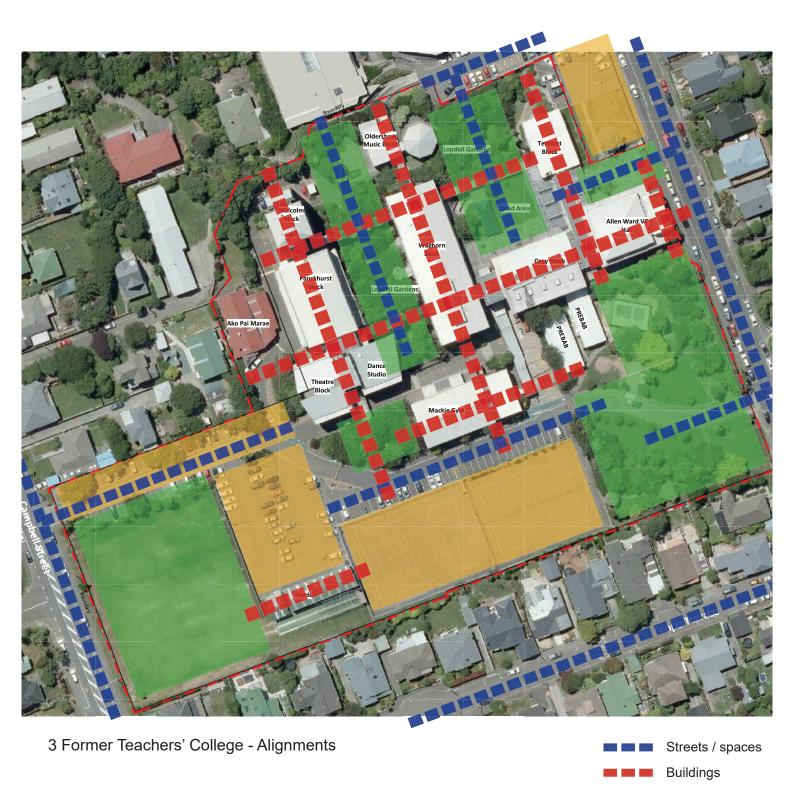
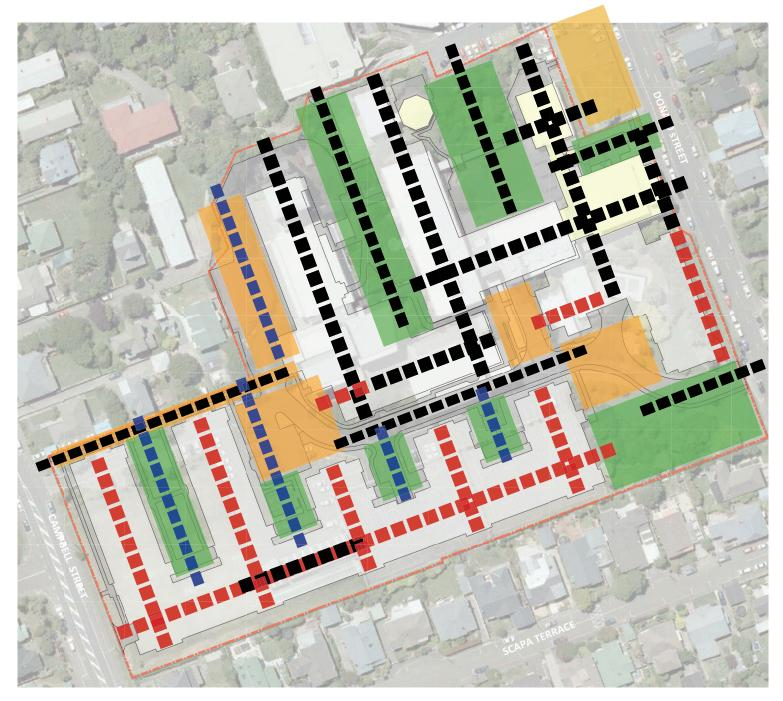


1 Local street grid and former Teachers' College access

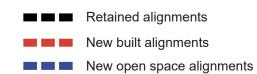


2 Local street grid and Proposed Village access



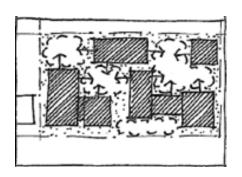


4 Proposed Village - Alignments





5 Proposed Village - Open spaces



RDG G2.2 Positive Open Spaces





6 Proposed Village - Massing and height



Former buildings distribution







8 Existing character







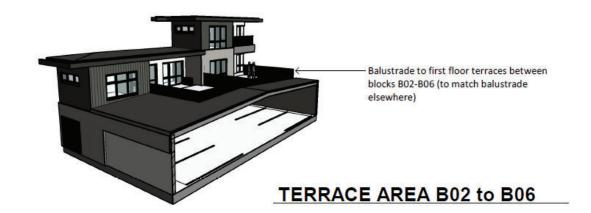






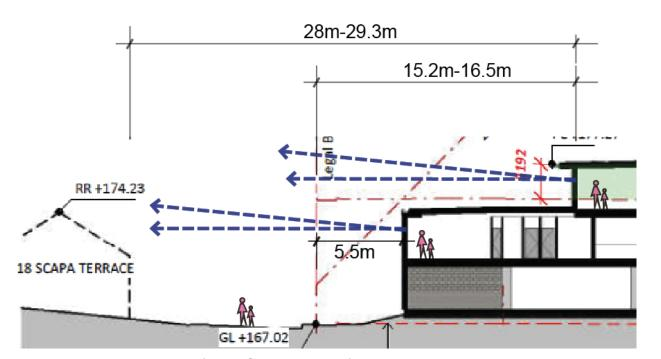


9 Proposed Village interface with the Scapa Terrace boundary

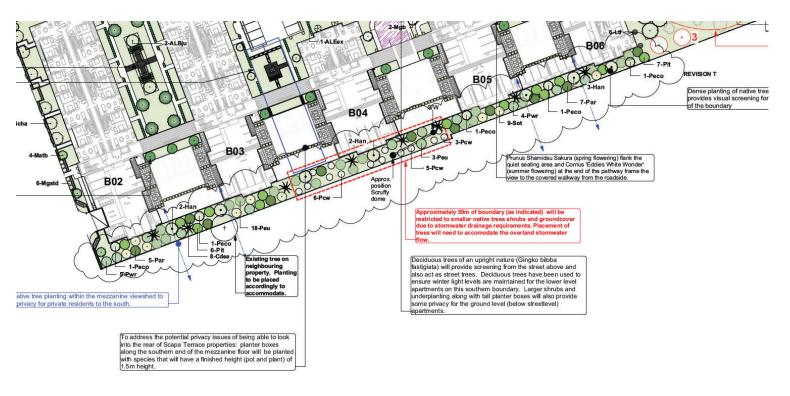




10 Buildings facing the Scapa Terrace boundary



Typical cross section (at 18 Scapa Terrace)



11 Proposed Landscape Plan (Sullivan + Wall)



View from rear of 24 Scapa Tce



View from rear of 20 Scapa Tce



12 Proposed Village - Character and identity



Proposed Village - Former Brutalish style language carried through into new buildings (Area C)





Donald Street frontage



Campbell Street frontage