PROPOSED TRAFFIC RESOLUTION

TR 03 - 16 Reference:

Location: Frankmoore Avenue - Johnsonville

Proposal: No stopping, at all times

Information: Council officers have received requests from the owners of #18A

> and #18B regarding the difficulties in accessing their sharp angled entries to their carports on Frankmoore Ave. The property is located on the corner of Rotoiti Street/Frankmoore Ave intersection. These roads are busy due to being in the centre of the Johnsonville suburb and opposite the Memorial Park, Keith Spry Pool and Community Centre. Vehicles park all day on both sides of the driveway and opposite reducing the width of the road which affects the turning radius when entering or exiting the driveway. Visibility for drivers on Rotoiti Street turning into Frankmoore Ave is reduced due to the parked vehicles as well. Therefore for these reasons, officers propose the removal of the two parking spaces on the sides of the driveway to give the residents more manoeuvring space in accessing their properties. This will also improve the sight line to drivers of vehicles waiting on Rotoiti Street to turn into Frankmoore

Ave therefore improving safety of vehicles using this intersection.

Net parking loss: 2 spaces

Key Dates:

1) Advertisement in the Dominion Post Newspaper

2) Feedback period closes.

If no objections received report sent to Transport 3) & Urban Development Committee for approval. If objections are received, further consultation,

amendment/s, or proceed with explanation as appropriate.

23 February 2016 11 March 2016

14 April 2016

PROPOSED TRAFFIC RESOLUTION

Absolutely Positively Wellington City Council

Me Heke Ki Pôneke

Column Three

Legal Description:

Column One

15/02/16

Date:

Delete from Schedule D (No Stopping Restrictions) of the Traffic Restrictions Schedule

Column One	Column Two	Column Three
Frankmoore Avenue	No stopping, at all times	North side, commencing from its intersection with Rotoiti Street and extending in a westerly direction following the northern kerbline for 10.5 metres.

Add to from Schedule D (No Stopping Restrictions) of the Traffic Restrictions Schedule

Column Two

0014	00		
Frani	kmoore Avenue	No stopping, at all times	North side, commencing from its intersection with Rotoiti Street (Grid coordinates x= 1,751,259.9 m y= 5,435,028.7 m), and extending in a westerly direction following the northern kerbline for 22.5 metres.
Prepared By:	Lubna Abdullal	า	(Northern Area Traffic Engineer)
Approved By:	Steve Spence		(Chief Transport Advisor)


WCC Contact:

Lubna Abdullah Northern Area Traffic Engineer


Transport Team - Network Operations Wellington City Council 101 Wakefield Street / PO Box 2199, Wellington

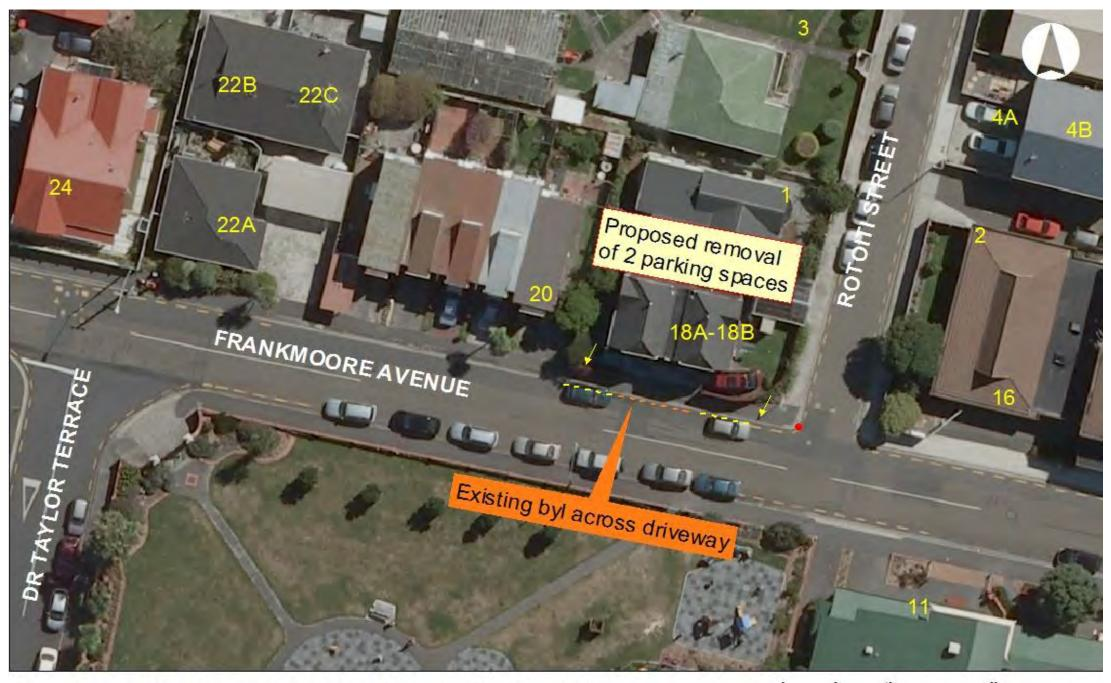
Phone: +64 4 803 8294 Fax: +64 4 801 3009

Email: lubna.abdullah@wcc.govt.nz









Frankmoore Ave - Johnsonville - TR (3 - 16)
Proposed NSAAT - OS #18A & 18B

MAP PRODUCED BY: Wellington City Council 101 Wakefield Street WELLINGTON, NZ DRIGINAL MAP SIZE: A3 DATE: 21/01/2016 AUTHOR: abdul[2] REFERENCE:

1:350

