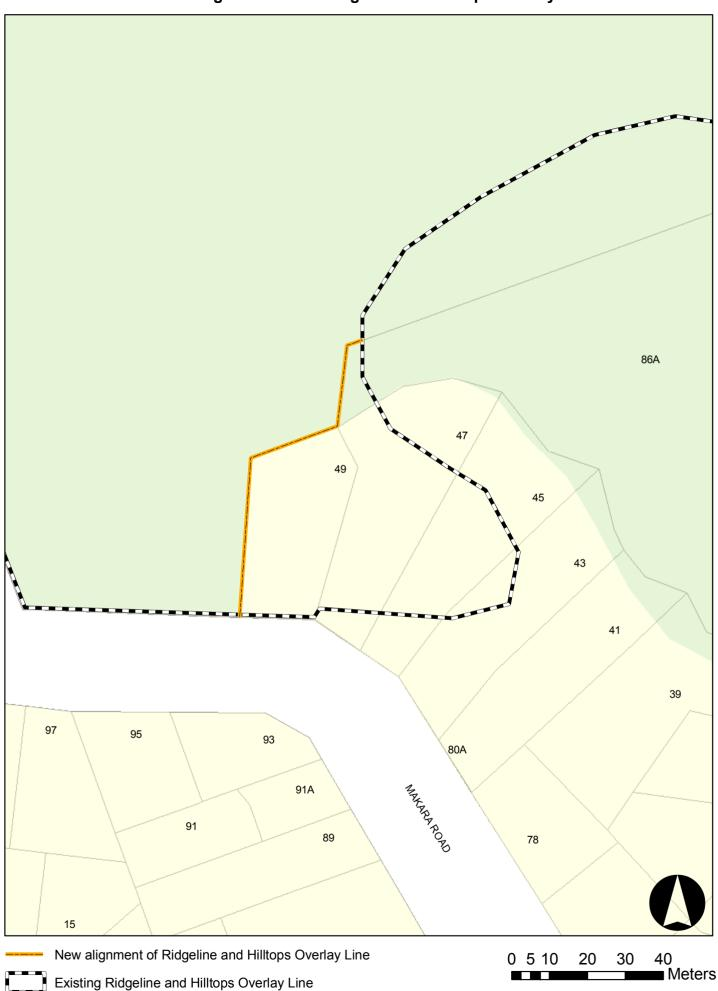
District Plan Change 76 Land at 16 and 16A Monorgan Road to be rezoned Residential (Outer) from Airport and Golf Course Recreation Precinct



Land to be rezoned Outer Residential from Airport and Golf Course Recreation Precinct

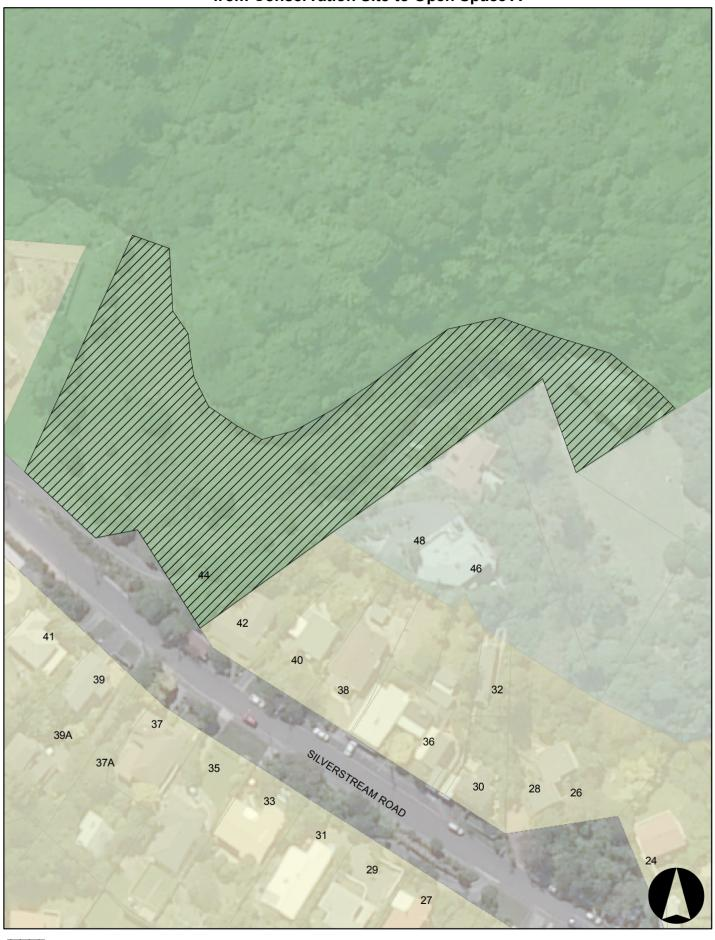
Outer Residential

Institutional Precinct



Outer Residential
Open Space B

District Plan Change 76 Land at Silverstream Road to be rezoned from Conservation Site to Open Space A



0 5 10

20

30

40

Meters

Land to be rezoned Open Space A from Conservation Site

Conservation

Rural

Outer Residential

District Plan Change 76 Land at 11 Vennell Street to be rezoned Residential (Outer) from Open Space A





Land to be rezoned Residential (Outer) Area from Open Space A

Open Space A

Outer Residential

District Plan Change 76 Land at Sunhaven Drive to be rezoned to **Conservation Site from Residential (Outer)**



Outer Residential

Conservation

Land to be rezoned Conservation Site from Residential (Outer) Area

0 5 10 20 30 40 Meters

District Plan Change 76 Land at Salisbury Garden Court to be rezoned Open Space B from Residential (Outer)



Outer Residential
Open Space B
Open Space C

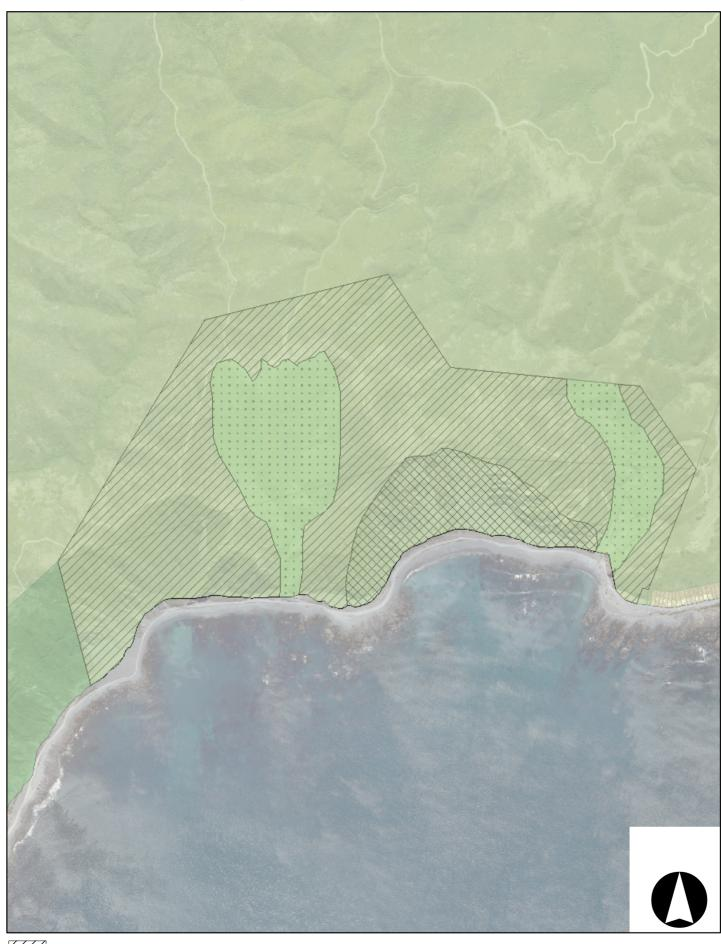
District Plan Change 76 Land at Houghton Bay School to be rezoned Open Space B from Residential (Outer)



Open Space A

Outer Residential

District Plan Change 76 Land at Owhiro Bay to be Zoned Conservation Site from Open Space B



Land to be rezoned Conservation Site from Open Space B

Land to remain Conservation

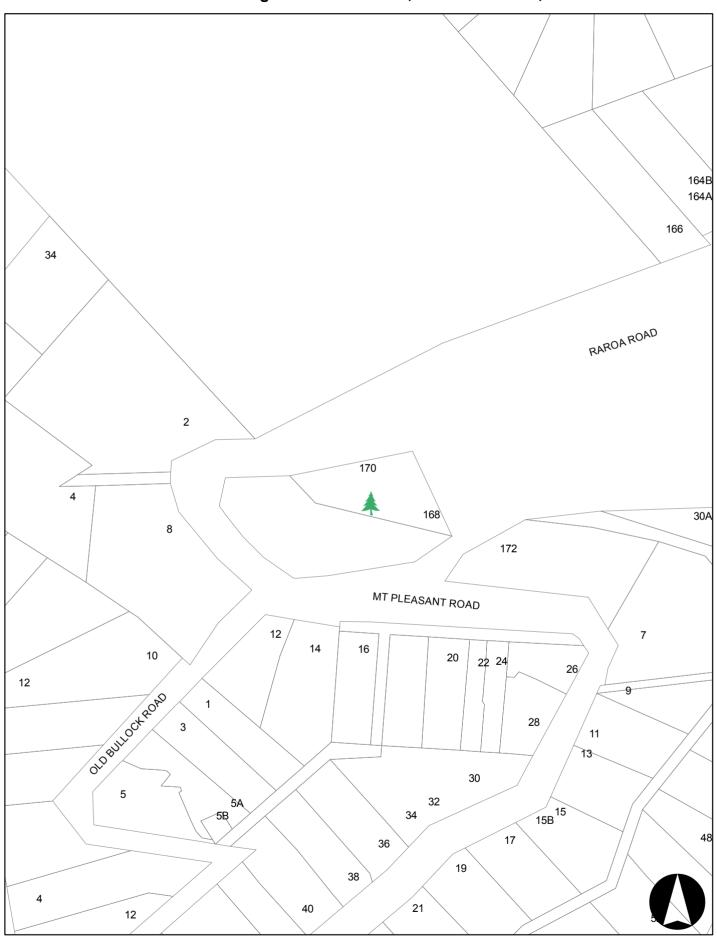
Owhiro Bay Land to remain Open Space B

Open Space B

Conservation

0 95 190 380 570 760 Meters

District Plan Change 76 Removal of Heritage Tree Notation #3, 170 Raroa Road, Kelburn



District Plan Change 76 Removal of Heritage Tree Notation #20, 430 Karori Road, Karori



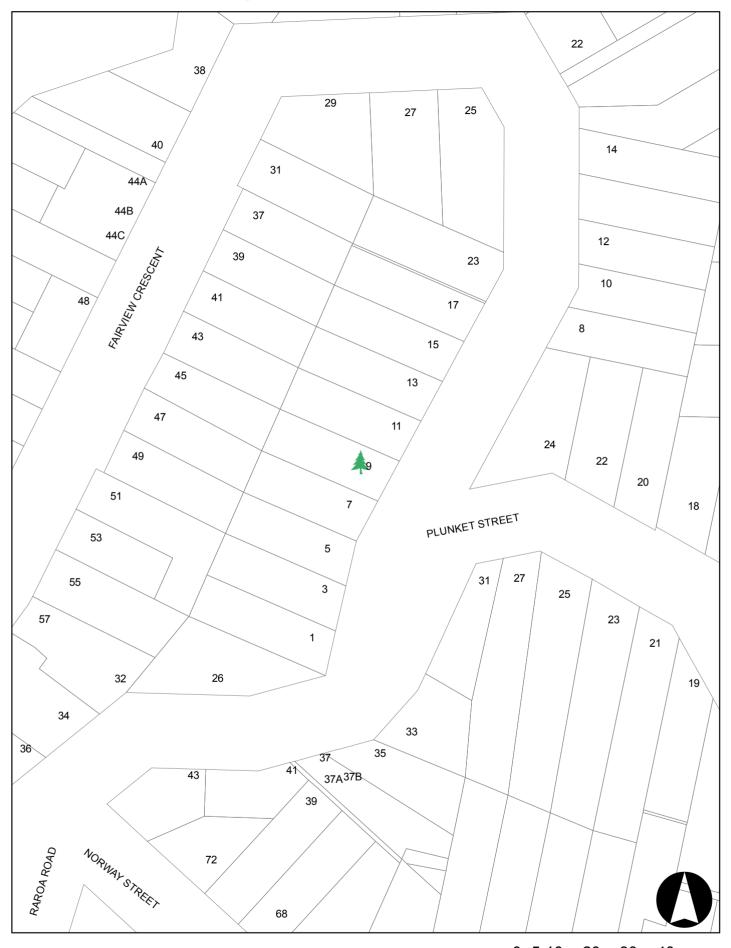
District Plan Change 76 Removal of Heritage Tree Notation #142, 63 Wallace Street, Mt Cook



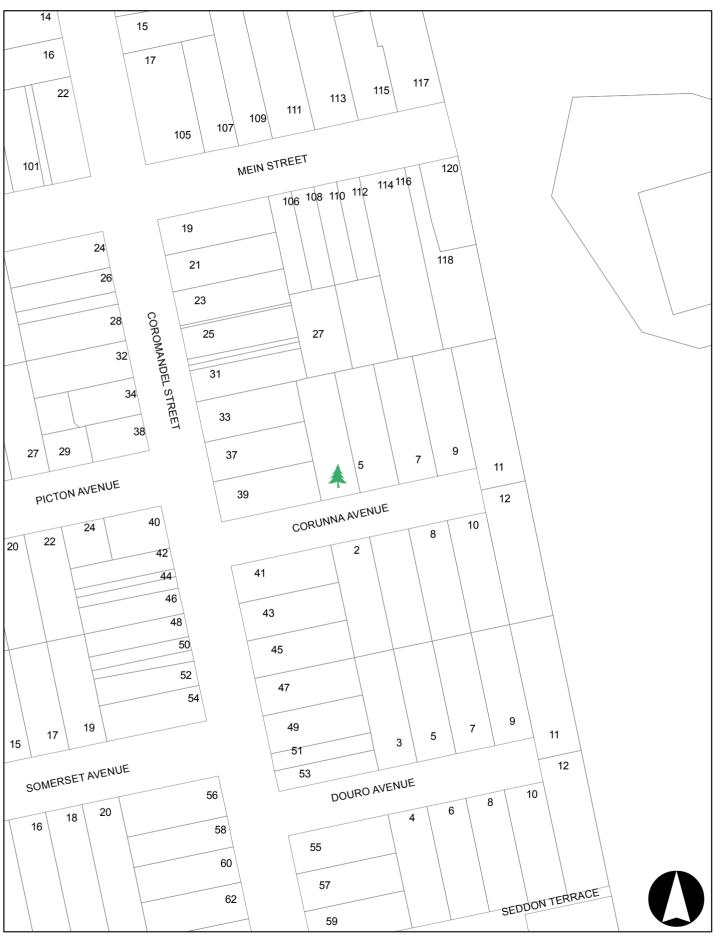
District Plan Change 76 Removal of Heritage Tree Notation #211, 300 Adelaide Road, Newtown



District Plan Change 76 Removal of Heritage Tree Notation #253, 9 Fairview Crescent, Kelburn



District Plan Change 76 Removal of Heritage Tree Notation #283, 5 Corunna Avenue, Newtown



District Plan Change 76 Land at Arthur Carmen Park, Tawa to be Rezoned from Open Space B to Open Space A



Area proposed to be rezoned from Open Space B to Open Space A

0 10 20

40

80 Meters

Open Space B

Outer Residential

Meters

District Plan Change 76 Land at Redwood Park, Tawa to be Rezoned from Open Space B to Open Space A



Open Space B **Outer Residential** Suburban Centre

120

Meters

0 15 30

60

90

District Plan Change 76 Land at Woodman Drive Extension, Tawa to be Rezoned from Outer Residential to Open Space B



Area proposed to be rezoned from Outer Residential to Open Space B

Outer Residential

Open Space B

District Plan Change 76 Land at Takapu Road, Takapu to be Rezoned from Rural to Open Space B



0 15 30

60

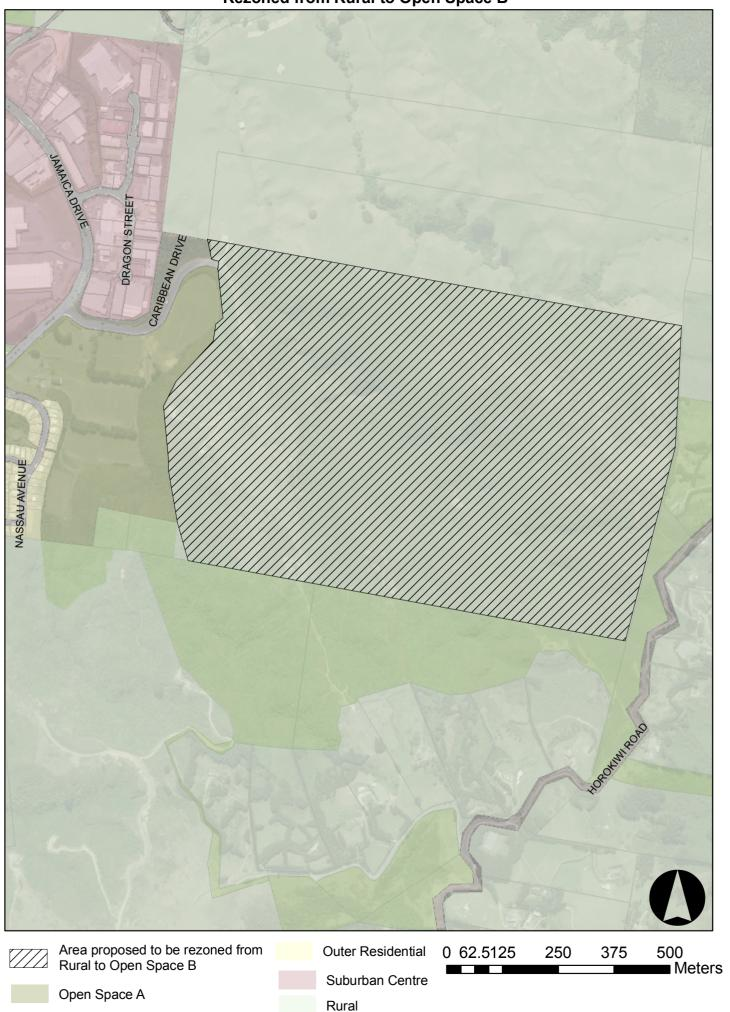
90

120

Meters



District Plan Change 76 Land at Caribbean Avenue Reserve, Grenada North to be Rezoned from Rural to Open Space B



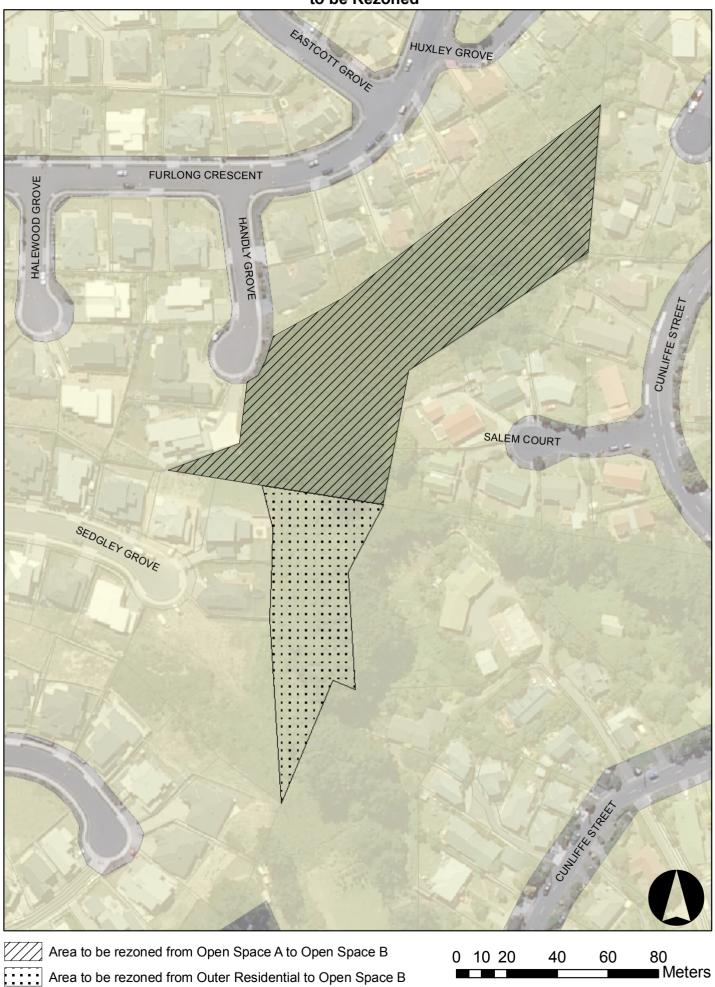
Open Space B

■ Meters



Area to be rezoned from Outer Residential to Open Space B Area to be rezoned from Outer Residential to Open Space A Open Space A **Outer Residential**

District Plan Change 76 Land at Sedgley Grove and Handly Grove, Churton Park to be Rezoned



Open Space A Outer Residential

Area to be rezoned from Outer Residential to Open Space B

District Plan Change 76 Land at Sheridan Terrace, Johnsonville to be rezoned from Outer Residential to Open Space B



Outer Residential

Open Space A

24 ■ Meters

0 3 6

12

18

District Plan Change 76 Land at Cheyne Walk Play Area, Newlands to be rezoned from Outer Residential to Open Space A



Open Space A

Outer Residential

District Plan Change 76 Land at Cromwell Point, Newlands to be rezoned from Outer Residential to Open Space B



Area proposed to be rezoned from Outer Residential to Open Space B

Outer Residential

Conservation

0 10 20

40

60

80

Meters

120

■ Meters

90

60

15 30

District Plan Change 76 Land at White Pine Ave Reserve, Woodridge to be rezoned from Outer Residential to Open Space B



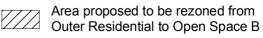
Outer Residential

Outer Residential

Rural

District Plan Change 76 Land at Seton Nossiter Park, Newlands to be rezoned from Outer Residential to Open Space B





Outer Residential

Open Space B

District Plan Change 76 Accessway to Grenada Village Play Area to be rezoned from Outer Residential to Open Space A



0 5 10

20

30

40

■ Meters

Outer Residential Open Space A

District Plan Change 76 Land at Chastudon Place and Ordley Grove, Tawa to be rezoned from Outer Residential to Open Space B



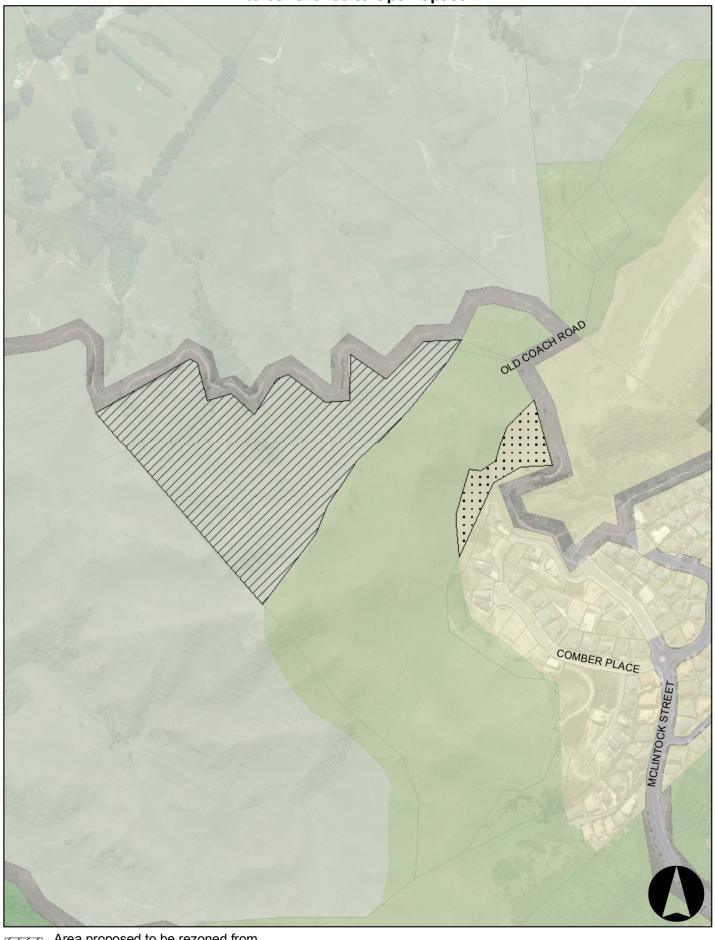
Area proposed to be rezoned from Outer Residential to Open Space B

Outer Residential

Open Space B

0 5 10 20 30 40 Meters

District Plan Change 76 Land at Old Coach Road, Johnsonville to be rezoned to Open Space B



120

180

240 ■ Meters

0 30 60

Area proposed to be rezoned from Rural to Open Space B

Area to be rezoned from Outer Residential to Open Space B

Rural

Open Space B

Outer Residential

District Plan Change 76 Land at Totara, Johnsonville to be rezoned from Outer Residential to Open Space B



Area proposed to be rezoned from Outer Residential to Open Space B

Open Space B

0 5 10 20 30 40 Meters

District Plan Change 76 Land at Khandallah Park, Broadmeadows to be rezoned from Outer Residential to Conservation 5G



Area proposed to be rezoned from Outer Residential to Conservation 5G

Outer Residential

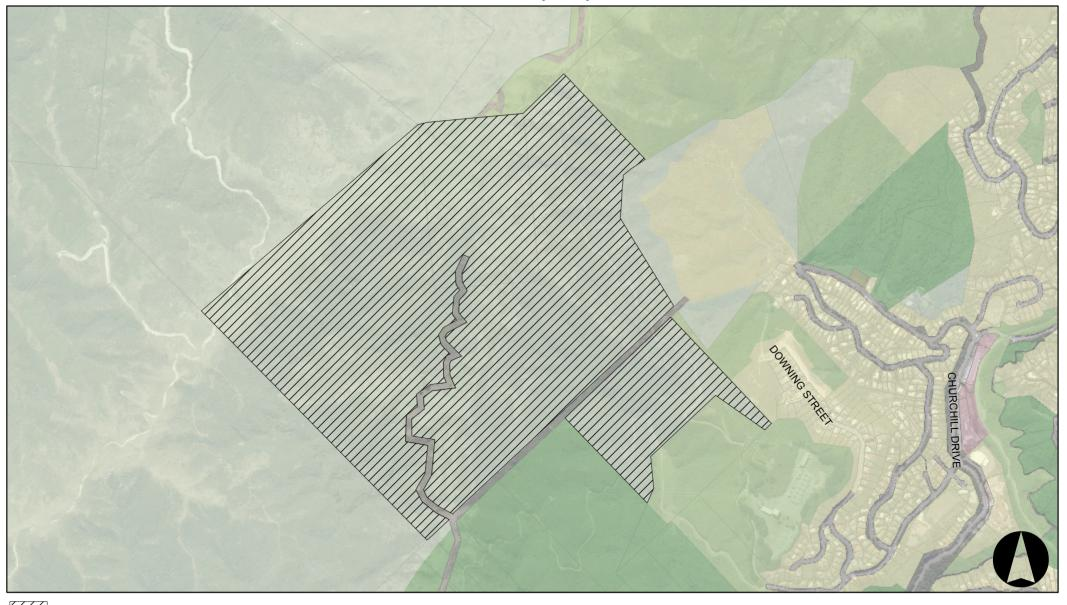
0 10 20 40 60 80 ■ Meters

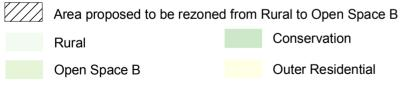
District Plan Change 76 Land at Awarua Street Reserve, Ngaio to be rezoned from Outer Residential to Open Space B



Outer Residential

District Plan Change 76 Land at Kilmister, Crofton Downs to be rezoned from Rural to Open Space B







District Plan Change 76
Land at Montgomery Avenue, Karori to be rezoned



Area to be rezoned from Outer Residential to Open Space A

Open Space B

Rural

Outer Residential

Meters



Area to be rezoned from Outer Residential to Open Space A Open Space B Outer Residential Open Space A

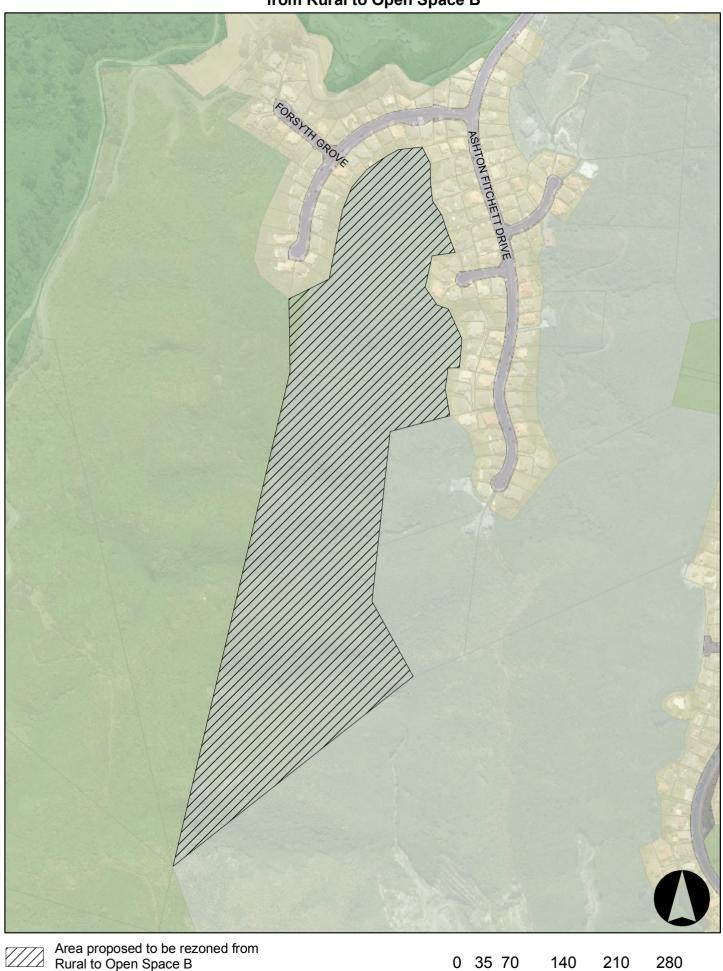
District Plan Change 76 Land at Wright Hill, Karori to be rezoned from Outer Residential to Open Space B



Open Space B
Outer Residential

0 30 60 120 180 240 Meters

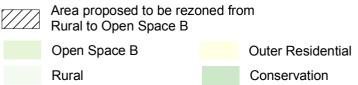
District Plan Change 76 Land at Carey's Gully, Brooklyn to be rezoned from Rural to Open Space B



0 35 70

140

■ Meters



District Plan Change 76 Land at View Road Headland, Houghton Bay to be rezoned from Outer Residential to Open Space B



0 10 20

40

60

80

■ Meters

Open Space A Open Space B **Outer Residential**