

Plan Change Document

Wellington City District Plan

Proposed District Plan Change 70 Earthworks

ALTERATIONS TO THE WELLINGTON CITY DISTRICT PLAN

Detailed below are the alterations to the Wellington City District Plan to incorporate changes to the General Provisions, Area based chapters, city wide chapters, and the District Plan Maps.

Key to Alterations:	Proposed Plan Change Text to be deleted is struck through . Text to be inserted is <u>underlined.</u>
	Commissioners Recommendations (where amended from proposed) Text to be deleted is red, and struck though Text to be inserted red and underlined.

A. ALTERATIONS TO VOLUME ONE, NEW CHAPTER TO BE INSERTED

29 Earthworks

29.1 Introduction

Earthworks are essential to the development of the City. They create the areas of level land used for living, business and recreation, and the even gradients for paths and roads that enable people to get from place to place. They are integral to the construction of foundations and buildings. For all these reasons, and more, earthworks are part of many development projects in the City.

Earthworks can have adverse effects on the environment, which have the potential to extend well beyond the site of the earthworks. These effects may be short-lived or they can last for many years. Poorly engineered excavations or areas of earthworks fill can cause landslips, on the site, on neighbouring properties and on publicly owned legal road.

Sediment from the construction phase of projects, or from later erosion of exposed ground, can cause problems with stormwater infrastructure, and affect water quality and the biological health of streams, wetlands and the sea. Council's focus is on the cumulative effect of many small projects on the sediment levels in natural waters.

Earthworks, landslips and the structures associated with earthworks, can cause changes to the appearance and character of the neighbourhoods in which they are located. In areas along coastal roads, poorly designed and executed earthworks and structures can impact on people's experience of the suburban coastal environment.

Modification of landforms and vegetation, piping of streams and the addition of new structures all have the potential to cause changes to landscapes and natural systems. The loss of sections of stream affects not only the landscape but the stream's ability to support indigenous biodiversity.

Wellington City contains many archaeological sites relating to Maori occupation and use as well as sites from early European settlement. Earthworks have the potential to destroy, damage or modify unidentified archaeological sites within the City. Archaeological sites associated with human activity that occurred before 1900 are protected by the Historic Places Act 1993. Should an archaeological site be discovered as a result of earthworks (either as a permitted activity or requiring a resource consent) an archaeological authority will be required from the New Zealand Historic Places Trust.

The objectives, policies and rules have been developed to achieve the sustainable management of earthworks. They concentrate on both, the type of earthworks that are environmentally acceptable, and the detail of how the adverse effects of earthworks and associated structures can be acceptably avoided, remedied or mitigated.

29. Earthworks Objectives and Policies

OBJECTIVE

29.2.1 To provide for the use, development and protection of land and physical resources while avoiding, remedying or mitigating any adverse effects of earthworks and associated structures on the environment.

POLICIES

29.2.1.1 Ensure that the design and assessment of earthworks and associated structures is coordinated with future land development and subdivision.

METHODS

- Rules
- Design Guide (Subdivision, Residential, Rural Area)
- Section 91 RMA (where appropriate) to require further information on Resource Consent Applications
- Structure Plans

Earthworks are a component of most development of land. They are necessary for the construction of roads, driveways, building foundations, the preparation of land for greenfield subdivisions and the maintenance and upgrading of infrastructure such as the National Grid.

On occasions applications are made for earthworks in advance of infill or greenfield subdivisions. The appropriateness of earthworks needs to be considered in conjunction with and at the same time as the appropriateness of the proposed future use of the land, enabling a co-ordinated and integrated approach to earthworks and the proposed future subdivision and development of land.

The environmental result will be the coordinated design and assessment of earthworks and associated structures, land development and subdivision.

29.2.1.2 Provide for minor earthworks to allow the use and development of land where the risk of instability is minimal.

METHODS

- Rules
- Advocacy

Earthworks are an integral part of the use and development of land. They are associated with the design of subdivisions, the construction of buildings, landscaping, the maintenance and upgrading of utilities, and are necessary and maintenance and construction of farm tracks in the rural environment.

The permitted activity conditions provide for minor earthworks that have a low risk of instability, minimal effect on visual amenity and where adverse effects on the environment such as dust and sediment can be managed effectively.

In addition, the permitted activity conditions do not seek to control stability in cases where the stability is addressed by other legislation. In some cases, retaining and

stabilising structures associated with earthworks will require a building consent under the Building Act 2004. For minor earthworks where a structure to retain the earthworks has been authorised by a Building Consent the District Plan does not seek to address the issue of stability. In these cases stability will be addressed through the Building Consent process for the retaining structure.

The environmental result will be the ability to undertake minor earthworks for the use, development and protection of land.

29.2.1.3 Ensure that earthworks are designed to minimise the risk of instability.

METHODS

- Rules
- Advocacy

<u>Poorly constructed earthworks are a threat to people, property and infrastructure.</u>
<u>Instability may affect both the site of the development work and neighbouring properties. The District Plan controls earthworks to minimise the risk of instability.</u>

When assessing applications that do not comply with the permitted activity conditions the following matters will be taken into consideration:

- Whether the earthworks have been designed by an appropriately qualified and experienced person, for example, a chartered engineer practicing in the field of civil / geotechnical engineering. Whether this person will supervise the work and certify it upon completion.
- Whether the nature of the proposal requires a geotechnical assessment of the geology of the site and the surrounding land.
- Whether a retaining or stabilising structure or building will be used to support or stabilise the earthworks: whether its design can be assessed at a later date under the building consent process. This decision will depend on the nature of the proposal, the site and the surrounding land, and the extent and risk of instability.
- Whether the earthworks are designed in accordance with "NZS 4404:2004 Land Development and Subdivision Engineering" and "NZS 4431: 1989 Code of Practice for Residential Earthworks".

The environmental result will be earthworks that are designed to minimise the risk of instability.

29.2.1.4 Require earthworks to be designed and managed to minimise erosion, and the movement of dust and sediment beyond the area of the work, particularly to streams, rivers, wetlands and the coastal waters-marine area.

METHODS

- Rules
- Design Guides (Subdivision, Residential, Rural Area)
- Technical Guides (Erosion and sediment control guidelines for the Wellington Region 2003, Erosion and sediment control for small sites 2006)

- Code of Practice for Land Development
- Advocacy by disseminating information on best practice e.g
 Erosion Dust and Sediment Control for Small Sites 2006 and
 Mind the Stream A guide to looking after urban streams in the
 Wellington Region 2004 by Greater Wellington Regional Council

Erosion can take place on exposed or excavated soils. Dust and dirt carried by wind or water or vehicles from an area of earthworks can cause a nuisance to neighbouring properties, on roads and footpaths, in drainage channels and sumps, and in the stormwater system. Sediment carried into rivers, streams, wetlands and the harbour and other coastal waters (the coastal marine area) can adversely impact on water quality while multiple earthworks projects can have a cumulative effect on suspended and bedload sediment levels within a river or stream system, the harbour or other coastal waters, the coastal marine area.

The potential effects of dust and sediment can be minimised by requiring those undertaking earthworks for subdivision, construction or other activities, to use the best practical options as recognised by the Council and the Greater Wellington Regional Council. These options include, minimising the area of disturbance preventing water running onto the site, the control of erosion, managing dust, and installing sediment control structures and maintaining these structures to ensure their ongoing effectiveness.

Earthworks are restricted close to rivers and streams, wetlands and the seashore coastal marine area to prevent direct contamination and to protect vegetation cover. Vegetation has an important role in capturing sediment and associated nutrients, which are carried across the ground by rainwater. The effectiveness of streamside vegetated riparian areas is dependent on a range of factors including the width of the riparian strip and type of vegetation beside the river or stream, the slope of surrounding land and amount of pasture or disturbed ground draining to the river or stream.

Erosion, dust and sediment control in relation to rivers, streams, wetlands and coastal waters the coastal marine area is controlled by rules in both the District Plan and the regional plans administered by Greater Wellington Regional Council. The issue is addressed in the District Plan because erosion, dust and sediment are all matters that are a direct effect of earthworks that the District Plan controls.

In situations where resource consents are required from both authorities for activities involving earthworks, the Council will work with the Regional Council to ensure a coordinated approach to consent issues.

When assessing applications that do not comply with the permitted activity standards the following matters will be taken into account:

- The extent that vegetation, natural soil structure and natural drainage patterns are retained, to intercept dust or precipitation, filter sediment and to reduce the volume and speed of runoff from the site. Particular consideration will be given to the protection or restoration of suitable vegetation, soils and drainage patterns, adjacent to rivers, streams, wetlands and the seashore
- The extent that the work will be designed and managed to address the principles and methods in Greater Wellington Regional Council's "Erosion and sediment control guidelines for the Wellington Region" 2003, or it's "Erosion and sediment control for small sites" 2006

- Whether any special measures are necessary to prevent dust and sediment entering and clogging street channels (gutters), drainage sumps or stormwater pipes
- For large scale earthworks, such as greenfield subdivisions, Tthe extent that the work or subsequent erosion will cumulatively add to existing or expected sediment levels in the relevant stream system, the harbour or other coastal waters the coastal marine area.
- The extent that the proposal uses 'soft engineering' practices to control erosion, dust and sediment, to prevent short term and long term effects beyond the area of the work, particularly to rivers and, streams, wetlands and coastal waters.
- The extent that dust or sediment will be a nuisance to residents of other properties or affect the amenities of streets or public places
- The need for an earthworks and construction plan to define acceptable performance standards for environmental and amenity protection and public safety during the construction process.

The environmental result will be earthworks that are designed and managed to minimise the effects of erosion, and the movement of dust and sediment beyond the area of the work, particularly to rivers, streams, wetlands and coastal waters.the coastal marine area.

29.2.1.5 Ensure that earthworks and associated structures do not exacerbate flood events in Flood Hazard Areas.

METHODS

- Rules
- Code of Practice for Land Development

Developments involving earthworks will be controlled to ensure that they do not increase the risk of flooding by blocking flood water flow paths and culverts, and diverting flood water to other sites. Situations such as a structure filling in an existing channel or overflow path must be carefully managed to avoid the risk of flooding. The extent and scale of the earthworks may necessitate the creation of an adequate 'secondary flow path' in the event that a primary flow path/channel is blocked. Any control measures used to address this issue must be effective in avoiding significant impacts.

Matters to consider in assessing applications include:

- Whether the earthworks and any associated structures will change the flow of flood waters
- Whether the earthworks and any associated structures will accelerate, worsen or result in the erosion or inundation of the site, or any other site or buildings
- The extent that the proposed earthworks and associated structures will be designed to use 'soft engineering' practices, which are visually unobtrusive and minimise or enhance the ecology of the stream and the flood-prone area.
- Whether the earthworks will reduce the risk or effects of flooding.

• Whether the potential threat to the health and safety of people, property or the environment from flooding is avoided, remedied or mitigated.

The environmental result will be earthworks and associated structures that are designed to minimise the hazard risks on flood plains or other flood-prone areas.

29.2.1.6 Ensure earthworks and associated structure are designed and managed in a way that protects and enhances the character and amenity of streams and wetlands through measures such as:

- <u>minimising changes to the flow of water in streams or</u> wetlands;
- <u>encouraging appropriate</u> riparian management to ensure that rivers and wetlands stay healthy.

METHODS

- Design Guides (Subdivision, Residential, Rural Area)
- Code of Practice for Land Development
- Advocacy by disseminating Information eg 'Mind the Stream A
 guide to looking after urban streams in the Wellington Region
 2004' by Greater Wellington Regional Council

Many streams that survive in urban areas are in Council parks and reserves. Others, especially smaller streams, flow through private property. While they may not be visible to the general public (or even neighbours) and they are not associated with walking tracks, they are still of value because they are part of a larger stream system and affect the qualities of that system.

Earthworks that change the flow of water in streams can adversely affect the character and amenity of streams. Changes to flows may increase flooding, lower dry-weather flows, change the stream substrate, cause bank erosion (with the release of sediments into the stream) and cause channel widening. These changes can lead to a loss of streamside vegetation and increase the need for engineering structures to protect the banks and to control flooding.

Earthworks proposals can minimise changes to the flow of streams through measures such as conserving natural soils and mature vegetation, increasing soil permeability and minimising hard surfaced areas. 'Soft engineering' practices to capture and slow stormwater runoff from a site, are another approach and they will be viewed as a positive effect mitigation of adverse effects of a development proposal.

Proposals can minimise the effects of earthworks by restoring streams or wetlands to a more natural state using measures such as planting riparian margins or 'day-lighting' previously piped sections of stream. Effective Rriparian management is a solution that works over the long term to reduce bank erosion and maintain and enhance the amenity and character of streams. The District Plan addresses the effects that earthworks can have on streams, wetlands and the coastal marine area. The loss or modification of streams and wetlands and their flow characteristics is regulated by regional plans administered by Greater Wellington Regional Council. In situations where resource consents are required from both authorities for activities involving earthworks, the Council will work with the Regional Council to ensure a coordinated approach to consent issues.

The environmental result will be avoiding the adverse effects of earthworks on the character and amenity of streams and wetlands.

29.2.1.7 Ensure that earthworks and associated structures are designed and landscaped (where appropriate) to reflect natural landforms and to reduce and soften their visual impact having regard to the character and visual amenity of the local area.

METHODS

- Rules
- Design Guides (Residential, Subdivision, Rural Area)

Earthworks and associated structures can be visually prominent and sometimes visually intrusive. Large scale earthworks should be engineered to reflect natural landforms. The Subdivision and Rural Area design guides provide guidelines. On a smaller scale, careful consideration is needed of how visible earthworks and any associated structures will be once a building is constructed on a site. The policy is concerned with measures that can be used to soften and reduce the visual impact, which include the design of retaining and stabilising structures and landscaping. Earthworks are typically associated with or facilitate another activity or use which can provide social and economic wellbeing. The policies of the underlying zone may be relevant and can be used to recognise the potential benefits of earthworks and other activities.

When assessing applications that do not comply with the permitted activity conditions the following matters should be taken into account:

- Where the earthworks are associated with an application for subdivision, the extent that the proposed earthworks and any associated structures meet the relevant guidelines of the Residential, Subdivision or Rural Area design guides
- The extent that the proposed earthworks and any associated structures meet the relevant guidelines of the Residential or Rural Area design guides
- The extent that the earthworks are designed and engineered to reflect natural landforms and natural features such as cliffs, escarpments, streams and wetlands and avoid unnatural scar faces that detract from the amenity of the area. In situations where bare rock is common, untreated cut faces may be favoured over artificial finishes. In more urban settings well designed retaining walls, which reflect existing older structures, may be an appropriate model for design
- The extent that existing vegetation can be retained above, below and at the sides of the earthworks and any associated structures
- The extent that proposed buildings will conceal the view of the earthworks and any associated structures from the street, other public places and other properties
- The extent that the design and finishing of any retaining or stabilising structure reflects the building or buildings it is associated with
- Whether the design of any retaining or stabilising structure reduces its apparent size, by using features that break up the surface area of the structure and create patterns of light and shadow

- Whether the placement of pipes above the surface of the earthworks or structures will visually detract from the appearance of the overall development. Pipes should be buried underground or integrated into the design of a structure as a deliberate and positive part of the design
- Whether the use of sprayed concrete can be avoided by the use of alternative methods, such as anchored netting
- Whether landscaping can be used to hide or soften the earthworks or associated structure taking into consideration purpose and the growing conditions of the site. Proposals for landscaping must be supported with a professionally prepared planting plan and specifications at the time of application.

The environmental result will be earthworks and associated structures that reflect the visual character of the local area.

29.2.1.8 Manage earthworks in Open Space and Conservation Site Areas in accordance with the different purpose and use that these recreation and conservation areas have for the City.

METHODS

- Rules
- Reserve Management Plans

The District Plan identifies a number of different types of Open Space Areas and Conservation Site where each has a different purpose. The areas are managed under the Reserves Act and the District Plan provisions according to that purpose. Active and passive recreation areas have different needs and requirements and therefore different requirements for earthworks. The earthworks provisions that apply have been developed having consideration for the underlying purpose of each of the different types of Open Space Areas and Conservation Sites. When assessing whether earthworks are appropriate within Open Space Areas or Conservation Sites consideration should also be given to the objectives and policies of the different Areas.

29.2.1.9 Control earthworks in the Urban Coastal Edge, areas within the Ridgelines and Hilltops Overlay, Open Space B Areas and Conservation Sites, Heritage Areas and on sites containing listed Heritage Items to protect the character, and visual amenity or heritage value these areas provide to their immediate surrounds and the City.

METHODS

- Rules
- Rural Area Design Guides (for areas within the Ridgelines and Hilltops Overlay)
- Reserve Management Plans (for Open Space B Areas and Conservation Sites)

The earthworks provisions that apply have been developed having consideration for the visually sensitive nature of these different areas.

Suburban coastal roads and the residential and commercial properties and open space areas along suburban coastal roads, are a distinctive component of Wellington City's landscape character. Some of these areas are a "cultural"

landscape"; the character resulting from a combination of natural landforms and patterns of building and development. A strong and defining element is the coastal escarpments and headlands that provide a natural backdrop to the houses and other buildings on the coastal terraces. Earthworks have the potential to visually impact on these steep slopes and have an adverse effect on the character and visual amenity of these areas.

Wellington's Ridgelines and Hilltops are an important and sensitive feature of the landscape. Earthworks will be carefully assessed to ensure they are undertaken in a sensitive manner responsive to the local natural features. The Rural Area Design Guide will assist in the management and assessment of the effects of proposed earthworks within identified Ridgelines and Hilltops.

Open Space B Areas can often be enjoyed and experienced from a distance creating a visual distinction between built and unbuilt areas. Conservation Sites are significant areas of Wellington's natural heritage with high ecological values. Earthworks have the potential to impact on the visual and ecological values these areas provide to the city and therefore the earthworks in these areas will be controlled. However, earthworks are necessary to create tracks for public access within reserve areas and therefore earthworks for the purpose of providing walking and cycling tracks are provided for.

When assessing an application for resource consent, in addition to the matters outlined below it is also necessary to have regard to the objectives and policies of the relevant are or topic based chapter.

<u>Matters to consider within</u> the Urban Coastal Edge: the following matters should be taken into consideration:

- Whether the proposed earthworks and any associated structures will have a negative visual impact on the appearance and character of areas along coastal roads
- The extent to which the natural characteristics of the site will be altered or modified by the earthworks.
- Whether mitigation will be effective in addressing the visual effects of the earthworks and associated structures
- <u>The extent that indigenous or naturalised species are used in landscaping.</u>
- All relevant matters listed for assessment under Policy 29.2.1.7.

Matters to consider within the Ridgeline and Hilltop Overlay:

- Whether the earthworks will detract from the character of the surrounding landscape
- <u>The extent to which the earthworks are sited and designed to avoid being visually obtrusive</u>
- Whether visual continuity of the upper slopes to the apex of the ridgeline or hilltop is maintained
- The extent to which any earthworks can be restored to resemble natural landforms

- Whether the visibility of earthworks can be minimised through design or planting in relation to district wide, community wide and neighbouring views
- Whether the earthworks will detract from the relatively unmodified character of the landscape
- The extent to which the proposal meets the relevant aspects of the Rural Area Design Guide

Matters to consider within Open Space B and Conservation Sites:

- Whether the proposed earthworks will have a negative visual impact on the appearance or character of the area
- Whether the earthworks will detract from the relatively unmodified character of the landscape
- <u>The extent to which any earthworks can be restored to resemble natural landforms</u>
- Whether the visibility of earthworks can be mitigated by appropriate planting and/or screening.

Matters to consider within Heritage Areas or on sites containing Heritage Items:

- The extent to which the earthworks detract from the values for which Heritage Item or Area was listed.
- Whether the earthworks can be achieved without altering the significance of the building, object, item or area.
- The extent to which the earthworks maintain the relationship of the building, object, item or area with its setting.
- Whether the site has or is likely to have significant archaeological values, and whether the effects on those values by the proposal can be adequately avoided, remedied or mitigated.

The environmental result will be the protection of the character and visual amenity along suburban coastal roads, within the Ridgeline and Hilltop Overlay and in Open Space B and Conservation Sites and within Heritage Areas and Sites containing Heritage Items.

29.2.1.10 Ensure the design of structures used to retain or stabilise landslips, reflect the character and visual amenity of the local area.

METHODS

- Rules
- Design Guides (Residential, Subdivision, Rural Area)

<u>Landslips can be unexpected events, generally beyond human control, and cannot be considered as deliberate work or 'earthworks', unless earthworks are required to reshape or clean up the slip.</u>

The future stability of land affected by a landslip and the safety of existing buildings and structures are addressed by remedial and retaining work that is likely to require

a building consent under the Building Act 2004. However, not all remedial work for landslips requires Building Consent. To ensure that the visual effects of any remedial work undertaken are taken into consideration a specific rule addresses this issue.

The environmental result will be that the structures used to retain or stabilise landslips will reflect the character and visual amenity of the local area.

29.2.1.11 Ensure the transport of earth or construction fill material, to and from a site, is undertaken in a way that is safe and minimises adverse effects on surrounding amenity and the roading network.

METHODS

Rules

Larger earthworks projects can cause problems with transport on city streets. Taking material from a site, or bringing it to a site from elsewhere, can adversely effect safety on footpaths and roads and cause congestion. Noise from trucks can also affect the amenity of properties within the vicinity of the work being undertaken and along the route chosen to transport the material.

In some instances material will be removed from one site and transported as fill to another site. In these situations it may be necessary to assess the transport effects for both sites, either together or under separate resource consent applications. In order to minimise the adverse effects of moving material it may be necessary to place conditions which define the route, hours of trucking and any other matters that could mitigate the effects.

When assessing an application for resource consent the following matters should be taken into consideration:

- The extent to which the transport of material to or from the site will affect the amenity of surrounding areas having regard to:
 - the type of truck being used
 - the frequency, timing and duration of truck movements
 - the proposed route. The use of Collector, Principal and Arterial Roads and the Motorway, over local roads is preferred
 - the width, sightlines and other characteristics of the streets along the route
 - the presence of sensitive land uses along the route e.g. schools
 - whether the proposal requires the closure of any streets
- Whether the location of the access to the site under consideration can be sited safely. Measures may be necessary to allow traffic, cyclists and pedestrians to move safely past the site
- The need for a traffic management plan (as part of a wider earthworks and construction plan) detailing the above matters and how they will be managed, including any procedures for receiving and responding to complaints.

The environmental result will be that earthwork material is transported in a way that is safe and does not detract significantly from the amenity of an area.

29.2.1.12 Protect koiwi (human remains), taonga, Maori and Non-Maori material and archaeological sites dated from before 1900, by advising applicants of their obligations under legislation and using enforcement powers where necessary.

METHODS

- Archaeological Authority process under the Historic Places Act
 1993, administered by the New Zealand Historic Places Trust
- Chapter 20: Heritage Objectives and Policies
- Section 17 of the Resource Management Act 1991 Abatement Notices, Enforcement Orders
- Advocacy advising applicants of their obligations under legislation and using enforcement powers where appropriate

Earthworks have the potential to expose koiwi (human remains), taonga or Maori or Non-Maori archaeological material. Maori and non-Maori Archaeological sites associated with human activity that occurred from before 1900 are protected by the Historic Places Act 1993. An archaeological authority maywill be required from the New Zealand Historic Places Trust to disturb destroy, damage or modify these sites. In the event that a site is discovered when undertaking earthworks owners, applicants or contractors should contact the New Zealand Historic Places Trust as they will be required to apply for an Archaeological Authority from the New Zealand Historic Places Trust.

<u>The Council will work with the New Zealand Historic Places Trust, Wellington</u> <u>Tenth's Trust and Ngati Toa Rangatira, to make information available to ensure that</u> property owners / applicants are aware of their statutory and cultural obligations.

Chapter 20, the Heritage Objectives and Policies, identifies the importance of archaeological values and sites and the requirement under the Resource Management Act to protect them from inappropriate subdivision, use and development. At this stage the District Plan does not identify particular archaeological sites to enable the implementation of rules to control the effects on such sites (similar to the heritage rules for buildings, objects and areas). This work will be undertaken in the future.

This does not mean that there is no RMA controls on the effects of earthworks on archaeological values. Every person undertaking earthworks has a general duty under Section 17 of the Resource Management Act 1991 to avoid, remedy or mitigate any adverse effects of activities. Where significant archaeological sites are known or discovered during earthworks Council can use its enforcement powers to protect them.

The environmental result will be greater protection of Maori and non-Maori archaeological values from inappropriate subdivision, use or development.

30.1 Permitted Activities

The rules in this chapter apply in conjunction with the relevant area based rules in other chapters except the rules do not apply to:

- Appendix 9 of the Suburban Centres Chapter (Churton Park Village Concept Plan)
- Earthworks associated with Wind Energy facilities (refer to Chapter 26).
- Activities that are permitted by Rule 32.1.2 (the removal of underground petroleum storage systems Chapter 32 Contaminated Land Rules)
- Earthworks activities in the Airport and Golf Course Precinct (which must comply with the provisions in Chapter 11A).
- Earthworks associated with Network Utilities except for compliance with the following permitted activity conditions:

Erosion Dust and Sediment	30.1.1.1(a)(iv)
Control	30.1.1.1(b)(iv)
	<u>30.1.1.4</u>
	30.1.2.1 (a)(iv)
	30.1.2.1(b)(iii)
	<u>30.1.2.4</u>
Flooding Hazard	<u>30.1.1.3</u>
	<u>30.1.2.3</u>
Effects on Streams, Wetlands and	30.1.1.2
the Coastal Marine Area	30.1.2.2

30.1.1 Earthworks in the:

- (i) Residential Area (except the Urban Coastal Edge shown on Map 62 and Map 63);
- (ii) Suburban Centre Area (except the Churton
 Park Concept Area as shown in Appendix 1 to
 this chapter);
- (iii) <u>Institutional Precincts;</u>
- (iv) Central Area;
- (v) Airport and Golf Course Precinct;
- (ivii) Rural Area (excluding the Ridgelines and Hilltops Overlay); and
- (viii) Open Space A and C Areas;

are Permitted Activities provided that they comply with the following conditions:

Earthworks may expose koiwi (human remains), taonga or Maori or Non-Maori archaeological material. Archaeological sites are protected by the Historic Places Act 1993 and an Archaeological Authority will be required from the New Zealand Historic Places Trust to destroy, damage or modify these sites. Owners / applicants should contact the Historic Places Trust, Wellington Tenth's Trust and Ngati Toa Rangatira, about the location of archaeological sites, or in the event that a site is discovered.

- 30.1.1.1 (a) (i) The cut height or fill depth does not exceed 1.5m measured vertically; and
 - (ii) The cut or fill is not on an existing slope angle exceeding 34 degrees; and
 - (iii) The distance between any site boundary; building or structure (above or below ground); and the nearest cut or fill must be at least the same distance as the height of the cut or depth of the fill (measured on a horizontal plane); and The cut height or fill depth does not exceed the distance from the nearest site boundary, building or structure (above or below ground) measured on a horizontal plane; and
 - (iv) The area to be cut or filled does not exceed 250m².

Refer to Definitions for

Existing Slope Angle, Cut

Height and Fill Depth

Refer to Diagram 1 for explanation of (iii)

OR

- (b) (i) The cut height or fill depth does not exceed 2.5m measured vertically; and
 - (ii) The cut or fill is retained by a building or structure authorised by a building consent (which must be obtained prior to any earthworks commencing); and
 - (iii) The area to be cut and/or filled does not exceed 250m².

<u>OR</u>

- (c) For the construction and maintenance of tracks associated with permitted rural activities in the Rural Area:
 - (i) The cut height and or fill depth does not exceed 2.5m; and
 - (ii) The distance between any site boundary; building or structure (above or below ground); and the nearest cut or fill must be at least the same distance as the height of the cut or

A resource consent may also
be required from Greater
Wellington for earthworks on
erosion prone land; for work
in the bed of streams; the
maintenance, upgrading or
construction of access roads
and farm tracks; the
construction of small dams or
where sediment will be

discharged into streams

depth of the fill (measured on a horizontal plane).

The cut height or fill depth does not exceed the distance from the nearest site boundary, building or structure (above or below ground) measured on a horizontal plane); and

OR

(d) The earthworks are for the construction or maintenance of walking or cycling tracks in Open Space A and C Areas and the track surface does not exceed 1.5m wide (Conditions 30.1.1.2 to 30.1.1.4 do not apply).

AND

30.1.1.2 The cut or fill is no closer than the following (measured on a horizontal plane) to a stream, a wetland or the coastal marine area:

Rural Area	<u>20m</u>
Suburban Centre Area adjoining the Porirua	<u>10m</u>
Stream	
All other areas	<u>5m</u>

AND

30 1.1.3 The cut or fill is not in a Hazard (Flooding) Area;

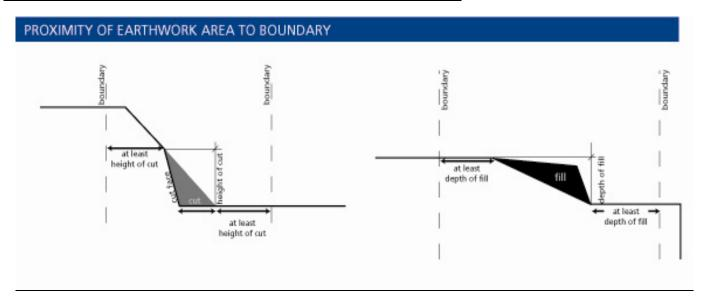
AND

30.1.1.4 There is no visible evidence of settled dust beyond the boundaries of the site.

<u>AND</u>

- 30.1.1.5 (i) The cut or fill is no closer than 12m to the closest visible edge of the foundation of a high voltage transmission line support structure; and
 - (ii) earthworks do not reduce the clearance distance from conductor to ground to less than 10m within 12m of the centreline of an electricity transmission line (as shown on the Planning Maps).

Diagram 1: Proximity of Earthwork Area to Boundary, buildings and structures



30.1.2 Earthworks in the:

- (i) <u>Urban Coastal Edge (as shown on Map 62 and</u>
 Map 63);
- (ii) Open Space B Areas;
- (iii) Conservation Sites; and
- (iv) Ridgelines and Hilltops Overlay (Rural Area);
 and
- (v) <u>in Heritage Areas and on sites containing listed</u> Heritage Items

are Permitted Activities provided that they comply with the following conditions:

Earthworks may expose koiwi (human remains), taonga or Maori or Non-Maori archaeological material. Archaeological sites are protected by the Historic Places Act 1993 and an Archaeological Authority will be required from the New Zealand Historic Places Trust to destroy, damage or modify these sites. Owners / applicants should contact the Historic Places Trust, Wellington Tenth's Trust and Ngati Toa Rangatira, about the location of archaeological sites, or in the event that a site is discovered.

30.1.2.1 (a) (i) The cut height or fill depth does not exceed 1.5m measured vertically; and

(ii) The distance between any site boundary; building or structure (above or below ground); and the nearest cut or fill must be at least the same distance as the height of the cut or depth of the fill (measured on a horizontal plane); and The cut height or fill depth does not exceed the distance from the nearest site boundary, building or structure (above or below ground) measured on a horizontal plane); and

(iii) The cut or fill is not on an existing slope angle exceeding 34 degrees; and

(iv) The area to be cut or filled does not exceed 100m².

<u>OR</u>

(b) (i) The cut height or fill depth does not exceed 1.5m; and

(ii) The cut or fill is retained by a building or structure authorised by a building consent (which must be obtained prior to any earthworks commencing); and

(iii) The area to be cut and/or filled does not exceed 100m².

<u>OR</u>

(c) For the construction and maintenance of tracks associated with permitted rural activities in the Rural Area:

(i) The cut height and fill depth does not exceed 1.5m; and

Refer to Definitions for
Existing Slope Angle, Cut
Height and Fill Depth

Refer to Diagram 1
explanation of (ii)

A resource consents may
also be required from
Greater Wellington for
earthworks on erosion prone
land; for work in the bed of
streams; the maintenance,
upgrading or construction of
access roads and farm
tracks; the construction of

(ii) The distance between any site boundary; building or structure (above or below ground); and the nearest cut or fill must be at least the same distance as the height of the cut or depth of the fill (measured on a horizontal plane).

The cut height or fill depth does not exceed the distance from the nearest site boundary, building or structure (above or below ground) measured on a horizontal plane); and

small dams; or where
sediment will be discharged
into streams

OR

In Heritage Areas and
Heritage Items Rule 21B.1.3
also applies

(d) The earthworks are for the construction or maintenance of walking or cycling tracks in Open Space B Areas and Conservation Sites and the track surface does not exceed 1.5m wide (Conditions 30.1.2.2 to 30.1.2.4 do not apply).

AND

<u>The cut or fill is no closer than the following (measured on a horizontal plane) to a stream, a wetland or the coastal marine area:</u>

Ridgelines and Hilltops (Rural Area) Conservation Sites	<u>20m</u>
Open Space B	
Stream from the intersection of Main Rd (Tawa) and Middleton Rd and extending north	<u>10m</u>
	_
All other areas	<u>5m</u>

AND

30.1.2.3 The cut or fill must not be in a Hazard (Flooding) Area;

AND

<u>30.1.2.4</u> There must be no visible evidence of settled dust beyond the boundaries of the site.

AND

- 30.1.2.5 (i) The cut or fill is no closer than 12m to the closest visible edge of the foundation of a high voltage transmission line support structure; and
 - (ii) Earthworks do not reduce the clearance distance from conductor to ground to less than 10m within 12m of the centreline of an electricity transmission line (as shown on the Planning Maps).

30.1.3 Earthworks in the:

(i) Central Area (excluding in Heritage Areas and sites containing listed Heritage Items)

are Permitted Activities provided that they comply with the following conditions:

Earthworks may expose koiwi (human remains), taonga or archaeological material. Archaeological sites are protected by the Historic Places Act 1993 and an Archaeological Authority may be required from the New Zealand Historic Places Trust to destroy, damage or modify these sites. Owners / applicants should contact the Historic Places Trust, Wellington Tenth's Trust and Ngati Toa Rangatira, about the location of archaeological sites, or in the event that a site is discovered.

30.1.3.1 (i) The cut height or fill depth does not exceed 1.5m measured vertically; and

(ii) The distance between any site boundary; building or structure (above or below ground); and the nearest cu or fill must be at least the same distance as the height of the cut or deoth of the fill (measured on a horizontal plane); and

The cut height or fill depth does not exceed the distance from the nearest site boundary, building or structure (above or below ground) measured on a horizontal plane); and

- (iii) The cut or fill is not on an existing slope angle exceeding 34 degrees.

 OR
- (iv) The cut or fill is to be retained by a structure or building authorised by a building consent (which is obtained prior to any earthworks commencing).
- 30.1.3.2 The area to be cut and filled does not exceed 250m2

AND

30.1.3.3 The cut or fill is no closer than 5m to the coastal marine area (except for the maintenance of reclamation facings and the maintenance of foundations which support existing equipment and structures in the Operational Port Area and the Port Redevelopment Precinct).

AND

30.1.3.4 There is no visible evidence of settled dust beyond the boundaries of the site.

30.1.3.4 Earthworks in the Churton Park Village Concept Area (as shown in Appendix 1 to this Chapter) are a permitted activity provided they comply with the following conditions:

Earthworks may expose koiwi (human remains), taonga or archaeological material. Archaeological sites are protected by the Historic Places **Act 1993 and an** Archaeological Authority may be required from the New **Zealand Historic Places Trust** to destroy, demage or modify these sites. Owners / applicants should contact the Historic Places Trust, Wellington **Tenth's Trust and Ngati Toa** Rangatira, about the location of archaeological sites, or in the event that a site is discovered.

30.1.4.1 The earthworks are in accordance with the provisions of Appendix
1.

30.1.3.5 In all Areas (when rules 30.1.1 and 30.1.2 do not apply),
structures or materials to retain or stabilise landslips, are
Permitted Activities provided that they comply with the
following condition:

Landslips that are not caused by excavation or other human activities are not 'earthworks'

However, work to clean up or reshape ground after a landslip are 'earthworks' and Rule

301.1 or Rule 30.1.2 apply. This rule applies where no earthworks are needed to retain or stabilise a landslip

30.1.3.4.1 The retaining or stabilising structure must be no higher than 2.5 metres measured vertically.

This rule has been included in the plan to permit certain smaller scale structures designed to retain or stabilise landslips.

30.2 Discretionary Activities (Restricted)

30.2.1 Earthworks that do not comply with the permitted activity conditions under Rule 30.1.1, and 30.1.2 except;

- (i) Earthworks that do not comply with the permitted activity conditions in the Ridgelines and Hilltops Overlay (Rural Area); and
- (ii) Earthworks in the:
 - (a) Suburban Centre Tawa Hazard

 (Flooding) Area closer than 5m to the

 Porirua Stream; and
 - (b) <u>Suburban Centre Takapu Hazard</u>
 (Flooding) Area closer than 5m to the
 Takapu Stream;

are a Discretionary Activity (Restricted).

All applications for resource
consent within Maori
Precincts, or sites of
significance to tangata
whenua or other Maori, must
include a cultural impact
report with input from tangata
whenua and other Maori

Some of the chapter
appendices for
Residential, Rural and Open
Space have separate or
additional rules for
earthworks

30.2.1.1 For non compliance with the permitted activity conditions in Rule 30.1.1 the Council has restricted its discretion to:

- (i) earthworks stability (except for cuts and fills for tracks associated with permitted rural activities);
- (ii) erosion, dust and sediment control;

- (iii) visual amenity where the cut height or fill depth exceeds 2.5m and the area exceeds 250m²;
- (iv) the flooding hazard (if located in a Hazard (Flooding) Area);
- (v) Earthworks and structures associated with streams and the coastal marine area where the cut or fill is closer than the following (measured on a horizontal plane) to a stream, wetland or the coastal marine area:

Rural Area	<u>20m</u>
All other areas	5m

And

(vi) the transport of material where the following limits are exceeded:

Suburban Centres:

- where the Centre adjoins 2000m³ the motorway, and arterial or a Principal Road (shown on Map 33)
- all other Suburban 200m³ Centres areas

Airport and Golf Course Precinct 2000m³

 $200m^{3}$

Residential Area Institutional Precincts Open Space Areas Conservation Sites Rural Area Central Area

Central Area

<u>AND</u>

(vii) (a) any effects on the integrity of the transmission line

- (b) volume, area and location of the works, including temporary activities such as stockpiles
- (c) timing of the works
- (d) site remediation
- (e) the use of mobile machinery
- (f) compliance with NZECP 34:2001
- (g) outcome of consultation with Transpower New Zealand Ltd

where the earthworks are within 12m of the closest visible edge of a high voltage transmission line support structure or are within 12m of the centreline of high voltage transmission lines and reduce the clearance distance between conductor and ground to less than 10m.

30.2.1.2 For non compliance with the permitted activity conditions in Rule 30.1.2 the Council has restricted its discretion to;

- (i) earthworks stability;
- (ii) erosion, dust and sediment control;
- (iii) visual amenity where the cut height or fill depth exceeds 1.5m and the area exceeds 100m²;
- (iv) the flooding hazard (if located in a Hazard (flooding) Area;
- (v) earthworks and structures associated with streams
 and the coastal marine area where the cut or fill is
 closer than the following (measured on a horizontal
 plane) to a stream or the coastal marine area:

Rural Area	<u>20m</u>
All other areas	<u>5m</u>

(vi) <u>Heritage values (where the site is in a Heritage Area</u> or on a site containing a Heritage Item);

<u>AND</u>

(vii) the transport of material where the following limits are exceeded:

Suburban Centres:

- where the Centre adjoins 2000m³ the motorway, and arterial or a Principal Road (shown on Map 33)
- all other Suburban 200m³ Centres areas

Airport and Golf Course Precinct 2000m³

Residential Area Institutional Precincts Open Space Areas Rural Area

Rural Area 200m³ Central Area

<u>AND</u>

(viii) (a) any effects on the integrity of the transmission line

- (b) volume, area and location of the works, including temporary activities such as stockpiles
- (c) timing of the works
- (d) site remediation
- (e) the use of mobile machinery
- (f) compliance with NZECP 34:2001

Rule 17.2.5 also applies to the
Chest Hospital Heritage Area
(Lot DP 316137).

(g) outcome of consultation with Transpower New Zealand Ltd

where the earthworks are within 12m of the closest visible edge of a high voltage transmission line support structure or are within 12m of the centreline of high voltage transmission lines and reduce the clearance distance between conductor and ground to less than 10m.

30.2.2 Earthworks that do not comply with the permitted activity conditions under Rule 30.1.3 (Central Area)

are a Discretionary Activity (Restricted)

All applications for resource
consent within Maori
Precincts, or sites of
significance to tangata
whenua or other Maori, must
include a cultural impact
report with input from tangata
whenua and other Maori.

For non compliance with permitted activity conditions in Rule 30.1.3

Council has restricted its discretion to;

30.2.2.1 (i) earthworks stability (where no building consent for a structure or building is obtained).

(ii) erosion, dust and sediment control

(iii) the transport of material where the following limits are

exceeded:

Central Area 200m³

(except the Pipitea Precinct and Port Redevelopment Precinct where the limit shall be 2000m³)

Non- notification/service

Applications do not need to be publicly notified and do not need to be served on affected persons.

30.2.3 Structures or materials to retain or stabilise landslips that exceed 2.5m in height;

are a Discretionary Activity (Restricted)

All applications for resource
consent within Maori
Precincts, or sites of
significance to tangata
whenua or other Maori, must
include a cultural impact
report with input from tangata

whenua and other Maori

Some of the chapter
appendices for
Residential, Rural and Open
Space have separate or
additional rules for
earthworks

For non compliance with the permitted activity condition in Rule 30.1.3

Council has restricted its discretion to:

28.2.3.1 **Visual Amenity:**

Non- notification/service

Applications do not need to be publicly notified and do not need to be served on affected persons.

30.3 Discretionary Activities (Unrestricted)

30.3.1 Earthworks that do not comply with the conditions for Discretionary Activity (restricted) activities in the:

- (i) Tawa (Flooding) Hazard Area; and
- (ii) Takapu (Flooding) Hazard Area.

are a Discretionary (Unrestricted) Activity.

All applications for resource
consent within Maori
Precincts, or sites of
significance to tangata
whenua or other Maori, must
include a cultural impact
report with input from tangata
whenua and other Maori

30.3.2 Earthworks that do not comply with the permitted activity conditions for earthworks in the Ridgelines and Hilltops Overlay (Rural Area):

are a Discretionary (Unrestricted) Activity.

All applications for resource
consent within Maori
Precincts, or sites of
significance to tangata
whenua or other Maori, must
include a cultural impact
report with input from tangata
whenua and other Maori

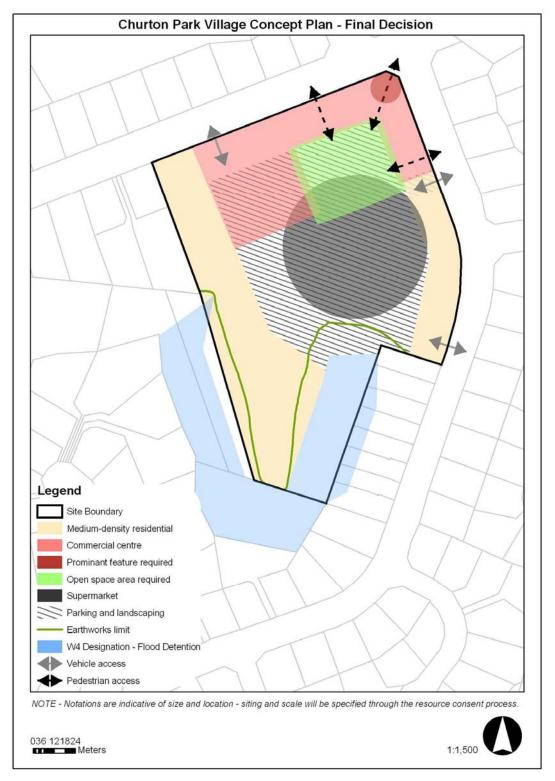
30.3.3 Earthworks In the Churton Park Village Concept Area (as shown in Appendix 1 to this Chapter) that do not comply with the conditions in Rule 30.1.4:

are a Discretionary (Unrestricted) Activity.

All applications for resource consent within Maori Precincts, or sites of significance to tangata whenua or other Maori, must include a cultural impact report with input from tangata whenua and other Maori

APPENDIX 1

Churton Park Village Concept Area and Guidelines



Guidelines

1.0 Requirements

Earthworks for any purpose shall not be undertaken beyond the earthworks limit shown on the Churton Park Village Concept Plan. Any application for earthworks shall be accompanied by a plan showing proposed earthworks overlaid with the concept plan to confirm compliance with this requirement. Earthworks to meet requirement 16 (3m wide access track) or for utility services (such as stormwater pipes and discharge points) beyond the earthworks limit shall not be subject to this requirement.'

2.0 Guiding Principles

2.1 Earthworks

Any earthworks of 1m or more in depth (cut or fill) measured vertically, or greater than 250m² in area, shall provide the following information

- An earthworks plan showing proposed cut and fill areas
- Any erosion and sediment control measures consistent with the principles and measures in Greater Wellington Regional Councils 'Erosion and Sediment Control guidelines for the Wellington Region (2003)' or 'Erosion and Sediment Control for small sites (2006)'
- Details of how cut faces or constructed slope faces will be treated e.g. retaining structures, including materials and/or landscaping details. No cut face should be visible above any building roofline. Constructed slopes should be planted or grassed.
- Identification of any relevant geotechnical issues associated with erosion, falling debris, subsidence, slippage or inundation from any earthworks and related structures or building platforms. A full geotechnical report may be required from an appropriately qualified and experienced person.
- An accompanying assessment of effects detailing the full effects of the works including visual effects, erosion and sedimentation effects, effects on adjacent watercourse (if and where relevant), related geotechnical effects (if and where relevant) and mitigation measures to address the effects.
- For any earthworks adjacent to the W4 flood detention designation, consideration on whether or not GWRC might be an affected party should be provided.

*Trenching for services need not be assessed except when below the 100m contour level as specifically mentioned.

B.	ALTERATIONS TO VOLUME ONE, AMENDMENT OR DELETION
	OF PROVISIONS

3.2 Information to be Submitted with an Application for a Resource Consent

...

3.2.2 Land Use Consents

An application for a Land Use Consent shall include:

- 3.2.2.1 A description of the activity for which consent is sought, and its location.
- 3.2.2.2 An assessment of any actual or potential effects that the activity may have on the environment, and the ways in which any adverse effects may be mitigated.

Note: Section 88(6) of the Act requires assessments to be in such detail as corresponds with the scale and significance of the actual and potential effects that the activity may have on the environment, and shall be prepared in accordance with the Fourth Schedule to the Act.

- 3.2.2.3 For activities within a Maori Precinct, a description of the type and extent of consultation with tangata whenua and other Maori and any outcomes of the consultation.
- 3.2.2.4 Any information required to be included in the application by the District Plan or the Act's regulations. This could include noise assessment, a traffic impact report or an Urban Design Statement.
- 3.2.2.4a For the stability of earthworks; drawings, calculations and a written report by an appropriately qualified and experienced person, for example, a chartered engineer practicing in the field of civil / geotechnical engineering.
- 3.2.2.5 A statement specifying all other resource consents that the applicant may require from any consent authority in respect of the activity to which the application relates, and whether or not the applicant has applied for such consents.
- 3.2.2.6 **Site information**. The following information must be supplied:
 - · the correct street address
 - the legal description(s) of the site
 - current copies of all certificates of title.
- 3.2.2.7 **Site plans**. Site plans must be drawn at a 1:100 or 1:200 metric scale where possible, or to such a scale to show sufficient detail of the proposal to enable Council to determine its effects. If the plans are larger than A3 size copies reduced to A3 must also be provided. The site plans must show:

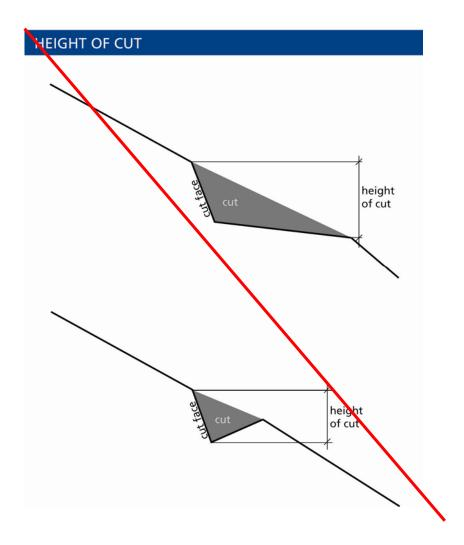
- · a north point accurately orientated
- a unique plan number and title describing the proposal and the site.
- 3.2.2.7.1 The applicant must provide a site plan detailing where relevant the **existing situation** including:
 - details of hazardous areas (for example uncompacted filling or flood prone areas)
 - <u>levels and contours of the</u> topography (noting significant landforms and natural features)
 - gradients of existing slopes (angle)
 - banks, walls or steep slopes on the site, or on adjoining sites, that may be relevant to an assessment of earthworks stability
 - · drainage and underground services
 - vegetation (including that located on adjacent road reserve or surrounding properties) and/or habitats of indigenous fauna
 - all certificate of title boundaries
 - · road frontages
 - existing buildings (indicating those to be retained)
 - buildings on adjacent sites
 - all the features and information must be shown in relation to the boundaries of the site, and the boundaries of other sites where it is relevant to understanding the proposal.
 - the location of any high voltage transmission lines
 - streams, wetland and waterbodies located within the site and/or streams, wetlands and waterbodies located outside the site where these are within 20 horizontal metres of the proposed development in the Rural Area or 5 horizontal metres in all other Areas
 - The location of any NZHPT Registered items or recorded archaeological sites and/or Wellington City Council listed heritage items or sites of significance to Maori
 - Streams, wetland and waterbodies located within the site.
 - Streams, wetlands and waterbodies located outside the site where these are within 20 horizontal metres of the proposed development in the Rural Area or 5 horizontal metres in all other areas.
- 3.2.2.7.2 The applicant must provide a site plan detailing where relevant the **proposed development** including:
 - · design of earthworks and final levels and contours of the site
 - gradients of earthwork slopes
 - drainage and underground services
 - layout and location of proposed structures and buildings or alterations to existing structures and buildings
 - location of proposed activities, vehicle parking, servicing, circulation and manoeuvring, pedestrian and vehicular access

- · floor plans
- · calculation of site coverage
- all landscape design, site planting and fencing
- all the features and information must be shown in relation to the boundaries of the site, and the boundaries of other sites where it is relevant to understanding the proposal.
- 3.2.2.8 The applicant must provide, where relevant, elevation drawings <u>and cross-sections</u>, numbered and drawn to a metric scale of generally 1:100 or such as to clearly show the:
 - gradients of existing and proposed slopes and the location of any associated structures
 - <u>drainage and underground services relevant to earthworks and associated structures</u>
 - extent of compliance with relevant plan rules including solar access and maximum building height
 - elevations from the street showing the relationship of proposed structures to structures on adjacent sites, including the location of existing private outdoor spaces and main living area windows (where these have outlook over the development)
 - all the features and information must be shown in relation to the boundaries of the site, and the boundaries of other sites where it is relevant to understanding the proposal.

• •

3.10 Definitions

CUT HEIGHT: means the maximum height of the earthworks cut at any time, measured vertically from the top of the cut to the lowest point of the cut face, and includes any working cut height during the course of the earthworks.



EARTHWORKS: means the removal, relocation or deposit of earth (which includes any substance constituting the land such as soil, clay and rock) from a natural or constructed land formation and <u>excludes</u> topsoil <u>stripping mining</u>, turf farming, ground cultivation, <u>gardening</u>, <u>grave digging</u>, <u>maintenance of sports fields</u>, <u>cleanfills</u>, <u>landfills</u> <u>and</u> quarrying, <u>archaeological excavations</u>, <u>piling and trenching</u>. <u>are excluded from the definition of earthworks</u>.

EXISTING SLOPE ANGLE [for the purpose of Chapters 29 and 30 (Earthworks)]:

means the maximum slope segment angle of all slope segments.

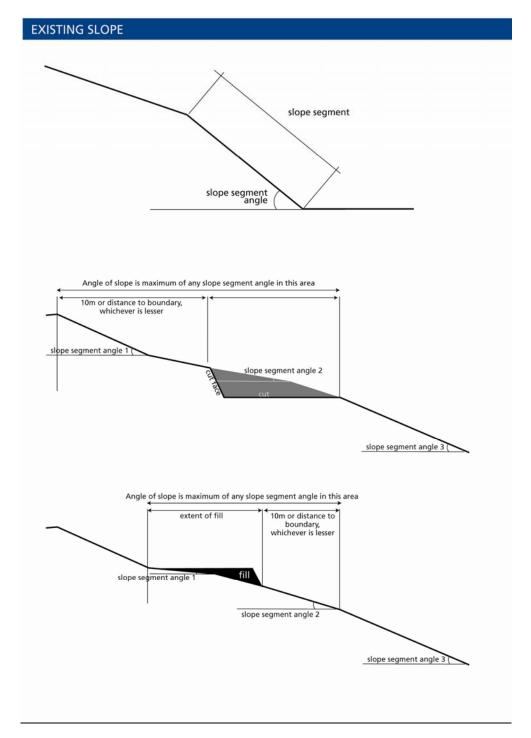
For a Cut - slope segments are measured (on a horizontal plane);

- within the extent of the cut; and
- uphill of the cut, the distance to the boundary or 10m which ever is the lesser.

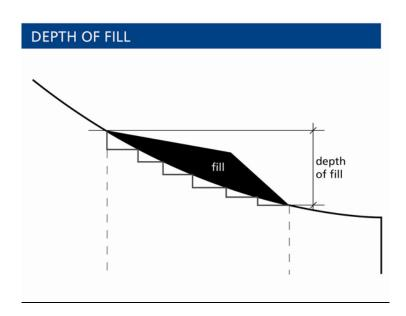
For a Fill – slope segments are measured (on a horizontal plane);

- within the extent of the fill; and
- down hill of the fill, the distance to the boundary or 10m which ever is the lesser.

A slope segment is a segment of sloping ground that falls generally at the same angle to the horizontal (slope segment angle).



FILL DEPTH: means the maximum depth of the fill at the completion of the earthworks, measured vertically from the highest point on the top of the fill to the bottom of the fill placement.



STREAM RIVER: means a continually or intermittently flowing body of fresh water and includes a stream and modified watercourse; but does not include any artificial watercourse (including an irrigation canal, water supply race, canal for the supply of water for electricity power generation and farm drainage canal. For the purposes of the District Plan a stream's area is defined as the area which its water covers at its fullest flow or highest level, without overtopping its banks or margins.

TRENCH and TRENCHING means in relation to the earthworks rules, a long narrow excavation for the purpose of installing, or replacing drainage, irrigation or service connections, electricity and telecommunications cables or on-site utilities such as lighting systems.

Where the trench is excavated across an existing slope that is steeper than 2 horizontal to 1 vertical (approximately 26°), it is recommended that the trench is excavated, the pipe or line laid, and the trench is backfilled, in one sequence, to minimise the risk of instability.

WATERBODY: has the meaning contained within the Act. For the purposes of this District Plan a waterbody's area is defined as the area which its water covers at its fullest flow or highest level, without overtopping its banks or margins.

WETLAND: includes permanently or intermittently wet areas, shallow water, and land water margins that support a natural ecosystem of plants and animals that are adapted to wet conditions.

4.2 Residential Objectives and Policies

...

4.2.2.5 Manage any adverse effects of earthworks.

METHODS

- Rules
- Other mechanisms (WCC Bylaws)

Earthworks associated with land development and building is an essential activity throughout the Residential Area. The Plan therefore allows most forms of earthworks but retains controls to prevent unnecessary visual scarring of the landscape. Issues concerning the safety of earthworks are dealt with by the City Bylaws.

...

4.2.5.3 Ensure that any approved earthworks are designed and engineered to reflect natural landforms.

METHODS

- Rules
- Design Guide (Subdivision)
- Other mechanisms (WCC Bylaw Part 8) (Earthworks)

Because excavations or earth fills can leave unnatural forms or unsightly scars which detract from the amenities of an area, Council considers that controls on such activities are necessary. The city bylaws control earthworks to ensure that they are properly engineered, whereas the District Plan provisions enable amenity considerations to be assessed.

The environmental result will be to ensure that earthworks, when completed, will not eause a visual detraction.

4.2.7.4 Ensure that earthworks and structures in Residential Areas do not exacerbate natural hazards, particularly flood events.

METHOD

Rules

Earthworks and large structures have the potential to increase the degree of risk associated with flooding. Where they are proposed for flood-prone areas they will be controlled to ensure that they do not increase the flood hazard.

<u>Matters to consider in assessing applications for earthworks and associated structures include:</u>

- Whether earthworks in a Hazard (Flooding) Area increase the risk of flooding, by such effects as blocking flood water flow paths and culverts, and diverting flood waters to other properties
- Whether the earthworks in a Hazard (Flooding) Area reduce the risk or effects of flooding
- The extent that the proposed earthworks and associated structures will be designed to use 'soft engineering' practices, which are visually unobtrusive and minimise or enhance the ecology of the stream and flood-prone area.

The environmental result will be the minimisation of hazard risks on flood plains or flood-prone areas.

5.1 Residential Permitted Activities

5.1.9	Earthworks are Permitted Activities provided that they comply with the following conditions:	F. D K
5.1.9.1	That existing ground level is not to be altered by more than 2.5 metres measured vertically.	al H N
5.1.9.2	That total area of ground surface disturbance is less than 250m ² .	17
5.1.9.3	That earthworks do not take place in Hazard (Flooding) Areas.	F.
5.1.9.4	That earthworks are not undertaken on slopes of more than 45°.	re
5.1.9.5	That no earthworks are carried out within 5 metres of a waterbody or the coastal marine area.	
5.1.9.6	That no contamination, including siltation, of any waterbody or coastal water occurs.	
5.1.9.7	Nothing in rules 5.1.9.1 to 5.1.9.5 shall apply to utilities which are a Permitted Activity.	
5.1.11	Except for company lease, cross lease and unit title subdivision, any subdivision around an existing lawfully established residential building which does not result in the creation of any new undeveloped allotment that contains no residential building is a Permitted Activity provided that it complies with the following conditions:	

For subdivision of Lot 1 DP 25046 and Pt Sec 10 Kaiwharawhara District above Patna Street and Huntleigh Park Way, Ngaio refer to Appendix 17

For Ridvan Gardens, off Downing Street, Ngaio refer to Appendix 16

5.1.11.5 Any earthworks <u>and any associated structures</u> are authorised by rule $\frac{5.1.9}{30.1.1}$

. . .

5.2 Controlled Activities

5.2.5	Any subdivision that is not a Permitted Activity and;
	(a) creates five or less allotments, except those that

- create more than 10 linear metres of legal road; or
- · are on a ridgeline or a hilltop; or
- involves a requirement to set aside esplanade land;

is a Controlled Activity in respect of:

5.2.5.1 site design, frontage and area

5.2.5.2 standard, construction and location of vehicular access

5.2.5.3 road design and construction

5.2.5.4 earthworks

5.2.5.5 landscaping

5.2.5.6 utility and/or services provision

5.2.5.7 protection of any special amenity feature.

(b) is a company lease, cross lease or unit title subdivision is a Controlled Activity in respect of:

5.2.5.8 stormwater, sewerage and water services

5.2.5.9 the allocation of accessory units to principal units and the allocation of covenant areas to leased areas to ensure compliance with rule 5.1.1.2 (vehicle parking) and to ensure practical physical access to every household unit.

Non-notification

The written approval of affected persons will not be necessary in respect of items 5.2.5.1 to 5.2.5.9. [Notice of applications need not be served on affected persons]¹ and applications need not be notified.

Standards and Terms

[All activities, buildings and structures (existing and proposed) must meet the conditions for vehicle parking (5.1.1.2), site access (5.1.1.3) and building (5.1.3) in relation to all existing and proposed fee simple allotments **or** meet the terms of any relevant resource consent **or** have existing use rights under section 10 of the Act]^{PC11}, [or in the case of unit title subdivision, concurrently seek and obtain landuse consent for the building or buildings to be subdivided.] ^{PC56}

For subdivision of Lot 1 DP 25046 and Pt Sec 10 Kaiwharawhara District above Patna Street and Huntleigh Park Way, Ngaio refer to Appendix 17

For Subdivision of Lot 1 DP 29604 off the end of Silverstream Road, Ngaio refer to Appendix 12

For subdivision of Lot 3 DP 71465 and Lot 33 DP 1022 off Allanbrooke Place refer to Appendix 13

For subdivision of Lot

29, DP 1747 off Freeling Street, Island Bay refer to Appendix 20

Assessment Criteria

In determining the conditions to be imposed, if any, Council will have regard to the following criteria:

- 5.2.5.10 The requirements of Section 106 of the Act.
- 5.2.5.11 Whether proposed allotments are capable of accommodating Permitted Activities in compliance with the Residential Area rules (except for rule 30.1.1.1 and 30.1.2.1 earthworks stability)
- 5.2.5.12 The extent of compliance with the relevant parts of the Subdivision Design Guide, City Bylaws and if applicable the Council's Code of Practice for Land Development.
- 5.2.5.13 In respect of cross lease or unit title subdivisions:
 - the need for permanent site access and access to and around buildings
 - the current and future allocation for use of land area, accessory buildings and amenities
 - the need to service and use land and buildings efficiently.

5.3 Discretionary Activities (Restricted)

5.3.9 Earthworks that do not comply with the conditions for Permitted Activities are a Discretionary Activity (Restricted) in respect of:

5.3.9.1 the alteration or disturbance of the ground

5.3.9.2 the degree of slope

5.3.9.3 the undertaking of earthworks in a Hazard (Flooding) Area

5.3.9.4 the undertaking of earthworks within 5 metres of a waterbody or the coastal marine area.

[Provided that, if the proposed earthworks are within Appendix 17, the assessment criteria listed under 5.3.9.7 will not apply if criteria addressing the same issue are included in the Appendix.]**C33

Standards and Terms

[There are no standards and terms.]¹

Assessment Criteria

In determining whether to grant consent and what conditions, if any, to impose, Council will have regard to the following criteria:

- 5.3.9.5 The extent to which any earth cut or fill will remove existing vegetation, alter existing landforms, affect water quality, cause or contribute to soil erosion or affect existing natural features, such as waterbodies.
- 5.3.9.6 The extent to which any cut or fill can be restored or treated to resemble natural landforms. Council will seek to avoid the creation of unnatural scar faces.
- 5.3.9.7 The extent to which any earthworks may impact on prominent or visually sensitive situations, including the coastal marine area, [identified ridgelines and hilltops] PC33, cliffs, escarpments and waterbodies. [Where located within identified ridgelines and hilltops, the extent that earthworks are sited and designed in ways that avoid being visually obtrusive by:
 - minimising the visibility of earthworks in relation to district wide, community wide and neighbouring views

For earthworks on Lot 1
DP 29604 off the end of
Silverstream Road, Ngaio
refer to Appendix
12

- mitigating the visibility of earthworks
 by appropriate planting and/or screening] PC33
- 5.3.9.8 The necessity for carrying out the works.
- 5.3.9.9 Whether the earthworks proposed increase or decrease flood hazards.
- 5.3.9.10 Where the activity is within a Maori precinct, the outcome of consultation with tangata whenua and other Maori.
- 5.3.9.11 The effects on any water body or the coastal marine area arising from the contaminants associated with earthworks.
- 5.3.9.12 Rule 5.3.9 shall not apply to a subdivision where earthworks is controlled or subject to a discretion in the grant or refusal of a subdivision consent.

Council's Earthworks Bylaw (Part 8) is designed to ensure that any earthworks are properly engineered and will be safe. Council is also concerned that earthworks should not adversely affect existing landforms or detract from the amenities of an area. Discretionary control has therefore been imposed so that any proposal may be evaluated.

5.4 Discretionary Activities (Unrestricted)

• • •

5.4.9 Within the land shown in Appendix 24 (16-50 Rhine Street, Island Bay):

In areas denoted (A) any subdivision, use or activity, including the construction, alteration of, and addition to buildings or structures, that is not a permitted activity, is a Discretionary Activity (Unrestricted). The exception to this rule is that Rule 5.1.9-30.1.1 relating to earthworks shall not apply and all earthworks will be assessed as a Discretionary Activity (Unrestricted).

In areas denoted (B) and (C) any subdivision, use or activity including any earthworks is a Discretionary Activity (Unrestricted).

Standards and Terms

For areas denoted (B) in Appendix 24 a geotechnical report and engineering design report shall be provided in respect of any proposed subdivision, building or infrastructure development.

In areas denoted (B) and (C) Rule 5.1.3.4.2 shall apply unless Discretionary Activity (Unrestricted) consent is concurrently sought and granted.

•••

Appendix 12. Particular provisions for the land described as Lot 1 DP 29604, CT 49D/212 (Wellington Registry) off the end of Silverstream Road, Ngaio

The following provisions were the result of settling the District Plan reference filed by Pavan Lands Limited (RMA 586/96) by Environment Court Consent Order dated 20/08/98.

- 1. Rule 5.2.5 of the Plan (relating to controlled subdivision) shall not apply and the following rule will apply:

 All subdivision on the land which is not a Permitted Activity shall be a Discretionary (Unrestricted
 - All subdivision on the land which is not a Permitted Activity shall be a Discretionary (Unrestricted) Activity.
- 2. Rule 5.3.9 30.1.1 of the Plan (relating to earthworks) shall not apply and the following rule will apply:

All earthworks which are not a Permitted Activity will be a Discretionary Activity (Restricted) in respect of:

- 1. The alteration or disturbance of the ground
- 2. The degree of the slope
- 3. The undertaking of earthworks in a Hazard (Flooding) Area
- 4. The undertaking of earthworks within 5m of a water body or the coastal marine area
- 5. The effects on any water body or coastal water arising from contaminants associated with earthworks
- 6. Erosion, falling debris, subsidence, slippage, or inundation from any source.

Non-notification

There will be no express provision to enable applications to be considered without the need to obtain the written approval of affected persons.

Standards and terms

The conditions for earthworks in rule $5.1.9 \times 30.1.1$ may be waived totally.

Assessment Criteria

In deciding whether to grant consent and what conditions, if any, to impose, in relation to the land Council will have regard to the following criteria:

- 7. The extent to which any earth cut or fill will remove existing vegetation, alter existing landforms, affect water quality, cause or contribute to soil erosion or affect existing natural features, such as waterbodies.
- 8. The extent to which any cut or fill can be restored or treated to resemble natural landforms. Council will seek to avoid the creation of unnatural scar faces.
- 9. The extent to which any earthworks may impact on prominent or visually sensitive situations, including the coastal marine area, ridgelines, cliffs, escarpments and waterbodies.
- 10. The necessity for carrying out the works.
- 11. Whether the earthworks proposed increase or decrease flood hazards.
- 12. This rule shall not apply to a subdivision where earthworks is controlled or subject to a discretion in the grant or refusal of a subdivision consent.
- 7. The extent to which the earthworks and any associated structures will meet Policies 29.2.1.1 to 29.2.1.6, and 29.2.1.9 to 29.2.1.11

- 13. Where the activity is within a Maori precinct, the outcome of consultation with tangata whenua and other Maori.
- 14. The extent to which any earthworks will cause adverse effects in terms of erosion, falling debris, subsidence, slippage or inundation from any source.

Council's earthworks bylaw (Part 8) Policy 29.2.1.3 is designed to ensure that any earthworks are properly engineered and will be safe. Council is also concerned that earthworks should not adversely affect existing land forms or detract from the amenities of an area. Discretionary control has therefore been imposed so that any proposal may be evaluated.

With regard to the land situated in Silverstream Road, and more particularly described as Lot 1 on Deposited Plan 29604, CT 49D/212 (Wellington Registry), earthworks must be carefully considered through the resource consent process to ensure that any adverse environmental effects, in particular land stability issues, are avoided, remedied or mitigated.

Appendix 17. Subdivision of Lot 1 DP 25046 & Pt Sec 10 Kaiwharawhara District above Patna Street and Huntleigh Park Way, Ngaio

The following provisions were the result of settling the District Plan Reference filed by Kilmarston Properties Limited and Stately Pleasure Dome Limited (RMA 482/96) by Environment Court Consent Order dated 10/08/98.

Subdivision

Rule 5.2.5 of the District Plan relating to subdivision as a Controlled Activity does not apply to Lot 1 DP 25046 and Pt Sec 10 Kaiwharawhara District and all subdivision which is not a Permitted Activity is a Discretionary Activity (Unrestricted).

Rule 5.4.5 of the District Plan relating to subdivision as a Discretionary Activity (Unrestricted) includes the following additional standards and terms in respect of Lot 1 DP 25046 and Pt Sec 10 Kaiwharawhara District:

- On Pt Sec 10 Kaiwharawhara District the maximum number of allotments shall be 30
- On Lot 1 DP 25046 the maximum number of allotments shall be 11.

Subdivisions exceeding the maximum number of allotments will be a Non-Complying Activity.

Residential Buildings

Rule 5.1.3 of the District Plan relating to the construction of residential buildings including accessory buildings does not apply to the areas identified by shading on Map 1 attached to this appendix. Building within the identified areas will be a Non-Complying Activity.

Rule 5.1.3.1 of the District Plan relating to the number of household units on a site includes the following additional conditions in respect of Lot 1 DP 25046 and Pt Sec 10 Kaiwharawhara District:

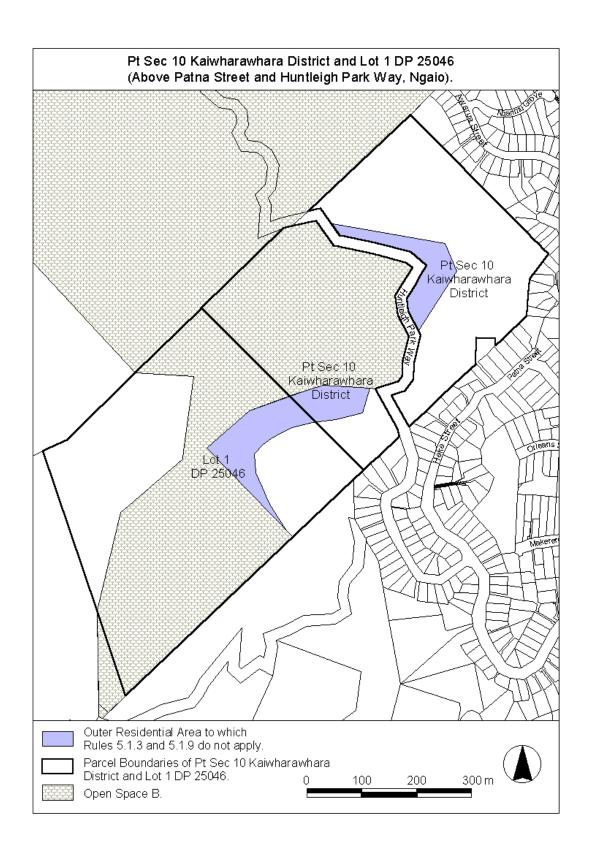
- On Pt Sec 10 Kaiwharawhara District no more than one household unit shall be permitted on any allotment and rule 5.3.4 does not apply.
- On Lot 1 DP 25046 no more than one household unit shall be permitted on any allotment and rule 5.3.4 does not apply.

Additional household units on a site will be a Non-Complying Activity.

Earthworks

Rule 5.1.9 30.1.1 of the District Plan does not apply to the areas identified by shading on the map attached to this appendix and all earthworks in these areas are a Discretionary Activity (Restricted) under rule 5.3.9 30.2.1

. . .



7. Suburban Centres

7.1 Suburban Centres Permitted Activities

7.1.5 Any activity relating to the upgrade and maintenance of existing formed roads and public accessways including associated earthworks, except the construction of new legal road, is a Permitted Activity.

Archaeological sites
associated with human
activity that occurred
before 1900 are protected
by the Historic Places Act
1993. An archaeological
authority will be required
from the new Zealand
Historic Places Trust to
destroy damage or modify
these sites.

7.2 Controlled Activities

7.2.5 In the Tawa Hazard (Flooding) Area

- earthworks; or
- the construction, alteration of, and addition to buildings, including accessory buildings;

which are more than 5 metres from the Porirua Stream and have a floor level above the 1 in 100 year flood event are Controlled Activities in respect of:

- 7.2.5.1 the level, extent and gradient of earthworks
- 7.2.5.2.1 building location within the site
- 7.2.5.3.2 building floor area
- 7.2.5.4.3 the displacement of flood waters from the site.

"For the purposes of clarification, this rule does not apply to network utility infrastructure, as they are provided for in 'Section 23. Utility Rules' of the District Plan."

Non-notification

The written approval of affected persons will not be necessary in respect of items 7.2.5.1, 7.2.5.2, 7.2.5.3 and 7.2.5.4. [Notice of applications need not be served on affected persons]² and applications need not be notified.

Standards and Terms

This activity must comply with the conditions specified for activities in rules 7.1.1 and 7.1.2 unless consents are concurrently sought and granted under rules 7.3.1, 7.3.2, 7.3.5 and 7.3.6 for those conditions not met.

All earthworks must meet the conditions under rule 30.1.1 unless consent is concurrently sought and granted for the condition(s) not met.

Assessment Criteria

In determining the conditions to be imposed, if any, Council will have regard to the following criteria:

- 7.2.5.5 Whether the undertaking of earthworks, or the size or siting of the building will impede the flow of flood waters.
- 7.2.5.6 Whether the earthworks, building or associated works will accelerate, worsen or result in the erosion or inundation of the site, or any other site or building.

Flooding problems exist in the Porirua Stream catchment. To protect the safety of building occupants, the Council will generally require that building floor levels are above the predicted flood levels for the 1 in 100 year flood event. The detail of flood depths for land within the Tawa Hazard (Flooding) Area is held by Wellington City Council. These depths are based on the best information available to the Council and vary with the topography of the area. New building development has been included as a Controlled Activity to ensure that earthworks and the location or size of any building on a site does not impede the flow of flood waters and the flooding risk is not increased for other properties or sites.

7.3 Discretionary Activities (Restricted)

7.3.7 In the Tawa Hazard (Flooding) Area

- earthworks; or
- the construction, alteration of, and addition to buildings, including accessory buildings;

which are more than 5 metres from the Porirua Stream, that are not Controlled Activities, are Discretionary Activities (Restricted) in respect of:

- 7.3.7.1 the level, extent and gradient of earthworks
- 7.3.7.2.1 building floor levels
- 7.3.7.3.2 building location within the site
- 7.3.7.4.3 the displacement of flood waters from the site.

"For the purposes of clarification, this rule does not apply to network utility infrastructure, as they are provided for in 'Section 23. Utility Rules' of the District Plan."

Non-notification

The written approval of affected persons will not be necessary in respect of items 7.3.7.1, 7.3.7.2 and 7.3.7.3 and 7.3.7.4. [Notice of applications need not be served on affected persons]¹ and applications need not be notified.

Standards and Terms

This activity must comply with the conditions specified for activities in rules 7.1.1 and 7.1.2 unless consents are concurrently sought and granted under rules 7.3.1, 7.3.2, 7.3.5 and 7.3.6 for those conditions not met.

All earthworks must meet the conditions under rule 30.1.1 or 30.1.2 unless consent is concurrently sought.

Assessment Criteria

In determining whether to grant consent and what conditions, if any, to impose, Council will have regard to the following criteria:

- 7.3.7.5 Whether the undertaking of earthworks, or the size or siting of the building will impede the flow of flood waters.
- 7.3.7.6 Whether the earthworks, building or associated works will accelerate, worsen or result in the erosion or inundation of the site, or any other site or building.
- 7.3.7.7 Whether the potential threat to the health and safety of people, property or the environment from flooding is avoided, remedied or mitigated.
- 7.3.7.8 Flooding problems exist in the Porirua Stream catchment. To protect the safety of building occupants, the Council will generally require that building floor levels are above the predicted flood levels for the 1 in 100 year flood event. The detail of flood depths for land within the Tawa Hazard (Flooding) Area is held by Wellington City Council. These depths are based on the best information available to the Council and vary with the topography of the area. Buildings with floor levels below the predicted flood levels have been made a Discretionary Activity (Restricted) to ensure that the implications of such development is fully considered. Earthworks below the predicted flood levels have similarly been made a Discretionary Activity (Restricted) to ensure a full assessment of the works. The Council will also require that earthworks and the location or size of any building on a site does not impede the flow of flood waters and the flooding risk is not increased for other properties or sites.

7.3.8 In the Takapu Hazard (Flooding) Area

- earthworks; or
- the construction, alteration of, and addition to buildings, including accessory buildings;

which are more than 5 metres from the Takapu Stream, are Discretionary Activities (Restricted) in respect of:

- 7.3.8.1 the level, extent and gradient of earthworks
- 7.3.8.2.1 building floor levels
- 7.3.8.3.2 building location within the site
- 7.3.8.4.3 the displacement of flood waters from the site.

"For the purposes of clarification, this rule does not apply to network utility infrastructure, as they are provided for in 'Section 23. Utility Rules' of the District Plan."

Non-notification

The written approval of affected persons will not be necessary in respect of items 7.3.8.1, 7.3.8.2, 7.3.8.3 and 7.3.8.4. [Notice of applications need not be served on affected persons]¹ and applications need not be notified.

Standards and Terms

This activity must comply with the conditions specified for activities in rules 7.1.1 and 7.1.2 unless consents are concurrently sought and granted under rules 7.3.1, 7.3.2, 7.3.5 and 7.3.6 for those conditions not met.

All earthworks must meet the conditions under rule 30.1.1 or 30.1.2 unless consent is concurrently sought.

Assessment Criteria

In determining whether to grant consent and what conditions, if any, to impose, Council will have regard to the following criteria:

- 7.3.8.5 The effect of the earthworks, building or associated works on the flood hazard.
- 7.3.8.6 Whether the earthworks, building or associated works will accelerate, worsen or result in the erosion or inundation of the site, or any other site or building.
- 7.3.8.7 Whether the potential threat to the health and safety of people, property or the environment from flooding is avoided, remedied or mitigated.
- 7.3.8.8 Whether any additional flood detention area can be provided on site to mitigate any reduction in the total detention volume for flood waters from the building, earthworks, or associated works.

The land adjacent to the Takapu Stream, and identified on the District Plan Maps as the Takapu Hazard (Flooding) Area, is prone to inundation during periods of high rainfall. To protect the safety of building occupants, the Council will generally require that floor levels are above the predicted flood levels. Earthworks, Buildings or structures must ensure that the flood hazard is not worsened and that works do not cause or increase erosion or inundation of buildings or sites.

Flood water detention volumes should not be reduced by future development and Council will consider whether any new development should provide on site compensatory flood water storage capacity.

7.4 Discretionary Activities (Unrestricted)

7.4.7 Earthworks, and tThe construction, alteration of, and addition to, buildings, including accessory buildings, less than 5 metres from the Porirua Stream within the Tawa Hazard (Flooding) Area, and the Takapu Stream within the Takapu Hazard (Flooding) Area, are Discretionary Activities (Unrestricted).

"For the purposes of clarification, this rule does not apply to network utility infrastructure, as they are provided for in 'Section 23. Utility Rules' of the District Plan."

Assessment Criteria

In determining whether to grant consent and what conditions, if any, to impose, Council will have regard to the following criteria:

- 7.4.7.1 The effect of the earthworks, building or associated works on the flood hazard.
- 7.4.7.2 The extent to which the earthworks will affect water quality, or cause or contribute to soil erosion.
- 7.4.7.3.2 Whether the potential threat to the health and safety of people, property or the environment from flooding is avoided, remedied or mitigated.
- 7.4.7.4.3 Whether any additional flood detention area can be provided on site to mitigate any reduction in the total detention volume for flood waters from the earthworks, building or associated works.

Council is concerned that earthworks and buildings within 5 metres of the Porirua and Takapu Streams could impede the flow of flood waters and increase the risk of flooding to other properties in the respective catchments. In addition, contaminants could affect the water quality and erosion could be increased. Earthworks and buildings in this situation have therefore been made a Discretionary Activity (Unrestricted) to ensure that the effects of such development are fully considered.

Flood water detention volumes should not be reduced by future development and Council will consider whether any new development should provide on site compensatory flood water storage capacity.

9.1 Institutional Precincts

9.1.4 Any activity relating to the upgrade and maintenance of existing formed roads and <u>public</u> accessways <u>including associated</u> earthworks, except the construction of new legal road, is a Permitted Activity.

Archaeological sites
associated with human
activity that occurred
before 1900 are protected
by the Historic Places Act
1993. An archaeological
authority will be required
from the new Zealand
Historic Places Trust to
destroy damage or modify
these sites.

11A Airport Area Permitted Activities

11.1.4 Any activity relating to the upgrade and maintenance of existing formed roads and <u>public</u> accessways <u>including associated</u> <u>earthworks</u>, except the construction of new legal road, is a Permitted Activity.

Archaeological sites
associated with human
activity that occurred
before 1900 are protected
by the Historic Places Act
1993. An archaeological
authority will be required
from the new Zealand
Historic Places Trust to
destroy damage or modify
these sites.

11B Golf Course Recreation Area Permitted Activities

- 11.5.2 Any use, construction, removal, demolition, repair, alteration of or addition to buildings and structures together with any excavation or other disturbance of land are is Permitted Activities provided that they comply with the following conditions:
- 11.5.3 Any activity relating to the upgrade and maintenance of existing formed roads and <u>public</u> accessways <u>including associated</u> <u>earthworks</u>, except the construction of new legal road, is a Permitted Activity.

Archaeological sites
associated with human
activity that occurred
before 1900 are protected
by the Historic Places Act
1993. An archaeological
authority will be required
from the new Zealand
Historic Places Trust to
destroy damage or modify
these sites.

13.1 Central Area Permitted Activities

13.1.6 Any activity relating to the upgrade and maintenance of existing formed roads, paved areas within the Operational Port Area and public accessways including associated earthworks, except the construction of new legal road, is a Permitted Activity.

Archaeological sites
associated with human
activity that occurred
before 1900 are protected
by the Historic Places Act
1993. An archaeological
authority will be required
from the new Zealand
Historic Places Trust to
destroy damage or modify
these sites.

13B Te Ara Haukawakawa Precinct Rules

13.14.4 Any activity relating to the upgrade and maintenance of existing formed roads, paved areas within the Operational Port Area and public accessways including associated earthworks, except the construction of new legal road, is a Permitted Activity.

Archaeological sites
associated with human
activity that occurred
before 1900 are protected
by the Historic Places Act
1993. An archaeological
authority will be required
from the new Zealand
Historic Places Trust to
destroy damage or modify
these sites.

13C Te Ara Haukawakawa Precinct Rules – Stadium Site Rules

Any activity relating to the upgrade and maintenance of existing formed roads and public accessways including associated earthworks, except the construction of new legal road, is a Permitted Activity.

Archaeological sites
associated with human
activity that occurred
before 1900 are protected
by the Historic Places Act
1993. An archaeological
authority will be required
from the new Zealand
Historic Places Trust to
destroy damage or modify
these sites.

14.2 Rural Area Objectives and Policies

14.2.5.2 Ensure that any approved earthworks are designed and engineered to reflect natural landforms.

METHODS

- Rules
- Design Guides (Rural Area and Subdivision)
- Other mechanisms (WCC Bylaws No.15)

Excavations or earthfills can leave unnatural forms or unsightly scars which detract from the amenities of an area. The city bylaws control earthworks to ensure that they are properly engineered, but the District Plan enables amenity considerations to be assessed. The Council aims to ensure that approved earthworks, when completed, are not unsightly.

The environmental result will be to ensure that earthworks, when completed, reflect natural landforms in the area.

•••

14.2.7.4 Ensure that earthworks and structures in the Rural Area do not exacerbate natural hazards, particularly flood events.

METHOD

· Rules

<u>Earthworks and large sS</u>tructures have the potential to increase the degree of risk associated with flooding. Where they are proposed for flood plains or flood-prone areas they will be controlled to ensure that they do not increase the flood hazard.

The environmental result will be the minimisation of hazard risks on flood plains or flood-prone areas.

15.1 Rural Area Permitted Activities

15.1.7 Any activity relating to the upgrade and maintenance of existing formed roads and <u>public</u> accessways <u>including associated</u> earthworks, except the construction of new legal road, is a Permitted Activity.

Archaeological sites
associated with human
activity that occurred
before 1900 are protected
by the Historic Places Act
1993. An archaeological
authority will be required
from the new Zealand
Historic Places Trust to
destroy damage or modify
these sites.

...

15.1.10 Earthworks involving the relocation of earth within the site are

Permitted Activities provided that they comply with the following conditions:

For Woodridge Estate, Newlands refer to Appendix 3

- 15.1.10.1 That the existing ground level is not altered by more than 2.5 metres measured vertically, except within the identified ridgelines and hilltops where the existing ground level shall not be altered by more than 1.5 metres, measured vertically.
- 15.1.10.2 That earthworks do not take place in Hazard (Flooding) Area.
- 15.1.10.3 That earthworks are not undertaken on slopes of more than 45 degrees.
- 15.1.10.4 That no earthworks are undertaken within 5 metres of a waterbody or the coastal marine area.
- 15.1.10.5 That no contamination, including siltation, of any waterbody or the coastal marine area occurs.

15.3 Discretionary Activities (Restricted)

...

15.3.5	Earthworks (except for earthworks on within identified ridgelines and hilltops) that do not comply with the conditions for Permitted Activities are Discretionary Activities (Restricted) in respect of:
15.3.5.1	the alteration or disturbance of the ground
15.3.5.2	the degree of slope
15.3.5.3	the undertaking of earthworks in a Hazard (Flooding) Area
15.3.5.4	the undertaking of earthworks within 5 metres of a waterbody or the coastal marine area.

Non-notification

The written approval of affected persons will not be necessary in respect of items 15.3.5.1 to 15.3.5.4. Notice of applications need not be served on affected persons and applications need not be notified.

Standards and Terms

[There are no standards and terms] PC33

Assessment Criteria

In determining whether to grant consent and what conditions, if any, to impose, Council will have regard to the following criteria:

- 15.3.5.5 The extent to which any earth cut or fill will remove existing vegetation, alter existing landforms, affect water quality, or affect existing natural features, such as waterbodies. [(Council may require a soil rehabilitation plan to be provided)]^{PC33}
- 15.3.5.6 The extent to which any cut or fill can be restored or treated to resemble natural landforms. Council will seek to avoid the creation of unnatural scar faces.
- 15.3.5.7 The extent to which any earthworks may impact on prominent or visually sensitive situations, including the coastal marine area, ridgelines, cliffs, escarpments and waterbodies.
- 15.3.5.8 The necessity for carrying out the works.
- 15.3.5.9 Whether the earthworks proposed increase or decrease flood hazards.
- 15.3.5.10 Where the activity is within a Maori precinct, the outcome of consultation with tangata whenua and other Maori.
- 15.3.5.11 The effects on any water body or the coastal marine area arising from the contaminants associated with earthworks.

Council's Earthworks Bylaw (Part 8) is designed to ensure that any earthworks are properly engineered and will be safe. Council is concerned that earthworks should not adversely affect existing landforms or detract from the amenities of an area. Discretionary control has been imposed so that any proposal may be evaluated.

15.4 Discretionary Activities (Unrestricted)

15.4.2 The construction or, alteration of, or addition to buildings or

siting of any structures or undertaking earthworks (except minor rural structures and earthworks that are Permitted Activities) within identified ridgelines and hilltops are Discretionary Activities (Unrestricted).

Assessment Criteria

In determining whether to grant consent and what conditions, if any, to impose, Council will have regard to the following criteria:

- 15.4.2.1 Whether the site is located in a remote area where the construction of any buildings or structures, or associated road and earthworks, would detract from the character of the surrounding landscape.
- 15.4.2.2 The extent that future earthworks, buildings and structures are sited and designed in ways that avoid being visually obtrusive by:
 - ensuring visual continuity is achieved on the upper slopes up to the apex of the ridgeline or hilltop
 - minimising skyline effects and visibility of buildings <u>and</u> structures and <u>earthworks</u> by construction design, in relation to district wide, community wide and neighbouring views
 - using local topography, and/or allowing earthworks, to create a
 backdrop to development with which any cut or fill can be restored or
 treated to resemble natural landforms without increasing the potential
 for soil instability.
- 15.4.2.3 The extent to which the siting of any earthworks, buildings or structures will remove existing vegetation where existing vegetation mitigates the visibility of earthworks, buildings or structures.
- 15.4.2.4 The extent to which new planting mitigates the visibility of the earthworks, buildings or structures.
- 15.4.2.5 The extent to which the proposal meets the relevant aspects of the Rural Design Guide.
- 15.4.2.6 Where the activity is within a Maori precinct, the outcome of consultation with tangata whenua and other Maori.
- 15.4.2.7 The extent to which effects on any other natural, recreational or heritage values can be avoided, remedied or mitigated.

Wellington's ridgelines and hilltops are an important and sensitive feature of the landscape. The rural area to the west is characterised by rugged and broken hill country while Horokiwi and other areas to the east of the Outer Green Belt have a more rolling character. The management of built form and earthworks on identified ridgelines and hilltops is a key resource management issue for Wellington. Therefore activities will be carefully assessed to ensure that where development is proposed in these areas, it is done in a comprehensive and sensitive manner responsive to the local natural features. The Rural Design Area Guide will assist Council's control in this regard. Opportunity for design solutions is possible through the assessment criteria. Careful consideration will be given to proposals which might result in the modification of skylines when viewed from any place outside the subject property.] PCSS

In addition to the above assessment criteria, Council's Earthworks Bylaw (Part 8) is Chapter 29 and 30 address the issue of earthworks. Ensuring that the are designed to reflect natural landforms designed to ensure that any earthworks are and are properly engineered and will to be safe. Council is concerned that earthworks should not adversely affect existing landforms or detract from the amenities of an area.

The environmental result will be integration of development on identified ridgelines and hilltops, retaining an overall un-built character of the more prominent ridgelines and hilltops in the District.

15.4.2a The construction, alteration of, or addition to buildings or structures or undertaking earthworks (except minor rural structures and earthworks that are Permitted Activities) within identified ridgeline and hilltop areas in Appendix 4, 5, 6 and 7 to this rule are Discretionary Activities (Unrestricted).

Assessment Criteria

In determining whether to grant consent and what conditions, if any, to impose, Council will have regard to the following assessment criteria:

- 15.4.2a.1 The extent that earthworks, buildings and structures are sited and designed in ways that are sensitive to landform and other natural features in locations that are highly visible to district wide, community wide and adjoining residential areas.
- 15.4.2a.2 The extent to which local topography, and/or earthworks create a backdrop to earthworks, buildings and structures, with which any cut or fill can be restored or treated to resemble natural landforms without increasing the potential for soil instability.
- 15.4.2a.3 The extent to which the siting of any earthworks, buildings or structures will remove existing vegetation where existing vegetation mitigates the visibility of earthworks, buildings or structures.
- 15.4.2a.4 The extent to which new planting mitigates the visibility of the earthworks, buildings or structures.
- 15.4.2a.5 The extent to which the proposal meets the relevant aspects of the Rural Area Design Guide.

There are some rural areas that lie within the identified ridgelines and hilltops that are also located within or close to existing urban areas to the east of the Outer Green Belt. Council accepts that rural residential development can be accommodated within these areas because of their urban context and access to existing services. However, is it expected that in view of the visual values of these areas and the topographical constraints development will be low density. Careful planning will be required given the visibility of these ridgelines and hilltop areas from neighbouring residential areas. Specific assessment criteria for these areas reflect Council's desire for well integrated development that will retain a non-urban character.

Appendix 3: Woodridge Estate, Newlands Development of Area Subject to Consent Order as per the attached map

The following provisions were the result of settling the District Plan reference filed by Woodridge Estates Limited (RMA 595/96) by Environment Court Consent Order dated 18/10/99.

Subdivision

Subdivision must be assessed in accordance with rule 15.4.5 15.4.7 except that the additional standards and terms, and assessment criterion will apply as set out below.

Standards and terms

The residential allotment number and size must not exceed the following:

Map area	Maximum number of residential allotments	Minimum allotment size
Area A	13	3,900m ²
Area B	11	6,400m ²
Area C	5	8,000m ²
Total:	29	-

[Note: The dotted area on the attached map can be used for the calculation of minimum allotment size. For the avoidance of doubt the 50ha minimum allotment size applies to the cross hatched area on the attached map.]

Building sites must be identified and secured at the time of subdivision by covenant or consent notice.

Restrictions by way of covenant or consent notice must be placed on the new allotments so that they will not be further subdivided, and that there will be no more than one household unit per allotment.

Assessment criteria

That building sites are located to avoid, remedy or mitigate adverse effects of buildings on the ridgeline, rural/residential character, and the visual effect of the proposed buildings when viewed from the dwelling at 277 Horokiwi Road.

Buildings, Accessory Buildings and Earthworks

Rules 15.1.4 and 15.4.2 do not apply to buildings and accessory buildings that are located in the dotted area. Buildings and accessory buildings in these areas will be assessed as a Non-Complying Activity.

Rule 15.1.10 30.1.1 and 30.1.2 does not apply to earthworks in the dotted area. Earthworks in this area is are to be assessed under rule 15.4.2 30.2.1

All buildings, accessory buildings and earthworks in the remainder of Areas A, B and C must be assessed as appropriate in accordance with rules 15.4.1 and 15.4.2 and 30.2.1, except that the additional assessment criteria will apply as set out below.

Assessment Criteria

The extent to which design and siting of dwellings avoid, remedy or mitigate adverse effects of buildings on the ridgelines, rural/residential character and the visual effect of the proposed buildings or **earthworks** when viewed from the dwelling at 277 Horokiwi Road.

Explanation to Appendix 3

This appendix was agreed as a result of settling the District Plan reference from Woodridge Estates Limited by consent (Environment Court Consent Order dated 18/10/99).

The resolution of this appeal has recognised that part of the Woodridge Estates land (shown as A, B and C on the attached map) is suitable for rural/residential development provided that the effects of subdivision are managed. Successful development of this site will require a mixture of reserve development, minimum allotment size, restrictions on the number of household units or on further subdivision, and the siting and design of buildings.

The cross-hatched and dotted area identifies the predominant ridgeline. The cross-hatched area is subject to the Rural Area rules. Development on the areas marked A, B and C is mitigated by requiring buildings to be located off the ridgeline. Some of the area sought to be protected has been recognised as being able to be included in the rural/residential lots. There is an expectation that this land (i.e. the dotted area) will be subject to covenants to protect it from development. Accordingly, the dotted area is subject to more stringent rules affecting buildings, accessory buildings and earthworks than the rest of areas A, B and C to first discourage development, and second to ensure that any proposals to develop the area takes into account the visual and rural character features of the covenanted area itself, and the balance of the land in Appendix 3. Adequate long term protection of the cross hatched area will be discussed with Council at the time of subdivision and will be a key to mitigating the effects of developing areas A, B and C.

A lower minimum lot size has been allowed in area A because it is contiguous with the existing Newlands residential area to the south. The topography of the land in Appendix 3 is such that the provision of the predominant ridgeline has provided a natural buffer between the more residential type development to the south, and the rural/residential areas of Horokiwi to the north.

Issues relating to the appropriate transition between residential and rural/residential areas bordering the existing rural/residential Horokiwi area will need to be addressed in the future.

Notwithstanding these controls, and because of the prominent visual features of the land, it is still important that proposals are assessed through the consent process to more particularly assess the effects of development. This appendix has been agreed on following a long process of discussions and an Environment Court mediation.

In addition to being considered under the subdivision rules consent, consent will be required under either rule 15.4.1 or 15.4.2. However as visual issues have been largely addressed through the resolution of RMA 595/96 (and the location of building sites through the subdivision process), the focus of the assessment under these rules is the detailed design of buildings within the areas marked A, B and C. Further, as any development will take place on allotments that contravene the conditions of rule 15.1.3 (in particular the first bullet point) consent will also be required under rule 15.3.1.

Other land owned by Woodridge Estates, in particular the land to the north west, remains subject to the 50ha minimum lot size requirement. The explanation to rule 15.4.5 (in particular the part relating to Greenfield Subdivision in the Rural Area) applies to this land.



17.1 Open Space Permitted Activities

17.1.6	Earthworks involving the relocation of earth within the site are Permitted Activities provided that they comply with the following conditions:	Ohar of Co John
17.1.6.1	That the existing ground level is not altered by more than 1.5 metres	Appe

For Section 105 Ohariu District, West of Cortina Avenue, Johnsonville refer to Appendix 2

measured vertically.

[This rule does not apply to the Chest Hospital Heritage Area (Lot 4 DP 316137). Rule 17.2.5

applies.]1

- 17.1.6.2 That the ground surface disturbance is less than 100m².
- 17.1.6.3 That earthworks do not take place in Hazard (Flooding) Areas.
- 17.1.6.4 That earthworks are not undertaken on slopes of more than 45°.
- 17.1.6.5 That no earthworks are carried out within 5 metres of a waterbody or the coastal marine area.
- 17.1.6.6 That no contamination, including siltation, of any waterbody or coastal water occurs
- 17.1.6.7 The construction and maintenance of tracks for pedestrian access is excluded from these conditions.

17.1.14 Any activity relating to the upgrade and maintenance of existing formed roads and <u>public</u> accessways <u>including associated</u> earthworks, except the construction of new legal road, is a Permitted Activity.

Archaeological sites
associated with human
activity that occurred
before 1900 are protected
by the Historic Places Act
1993. An archaeological
authority will be required
from the new Zealand
Historic Places Trust to
destroy damage or modify
these sites.

17.3 Discretionary Activities (Unrestricted)

- 17.3.3 The removal, relocation or deposit of earth which is not a Permitted Activity is a Discretionary Activity (Unrestricted).
 - Assessment Criteria
- In determining whether to grant consent and what conditions, if any, to impose Council will have regard to the following criteria:
- 17.3.3.1 The extent to which any earth cut or fill will remove existing vegetation, alter existing landforms, affect water quality, or affect existing natural features, such as waterbodies.
- 17.3.3.2 The extent to which any cut or fill can be restored or treated to resemble natural landforms. Council seeks to avoid the creation of unnatural scar faces.
- 17.3.3.3 The extent to which any earthworks may impact on prominent or visually sensitive situations, including the coastal marine area, ridgelines, cliffs, escarpments and waterbodies.
- 17.3.3.4 The necessity for carrying out the works.
- 17.3.3.5 Whether the earthworks proposed increase or decrease flood hazards.
- 17.3.3.6 Where the activity is within a Maori precinct, the outcome of consultation with tangata whenua and other Maori.

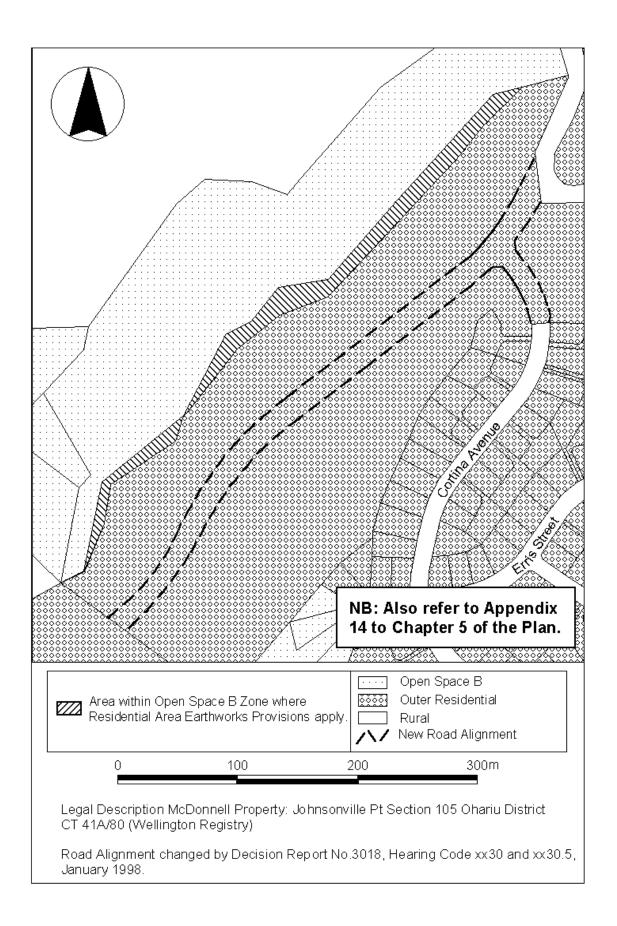
Council's Earthworks Bylaw (Part 8) is designed to ensure that any earthworks are properly engineered and will be safe. Council is concerned that earthworks should not adversely affect existing landforms or detract from the amenities of an area. Discretionary control is imposed so that any proposal may be evaluated.

Appendix 2. Section 105, Ohariu Distict Ct 4A/80 (Wellington Registry), West of Cortina Avenue, Johnsonville

The following provisions were the result of settling the District Plan reference filed by James McDonnell Limited by Environment Court Consent Order No RMA 485/96 dated 19/10/1998.

Specific rules relating to the Open Space B area identified by hatching on the map attached to this appendix being part of section 105, Ohariu District, CT 4A/80 (Wellington Registry) ("the area").

- 1. The area will be mapped Open Space B.
- 2. The provision of Chapters 16 and 17 (Open Space objectives, policies and rules) of the Plan will apply to the area except that earthworks and associated structures in the area will be subject to the relevant provisions for a Residential Area in of Chapters 4 and 5 (residential provisions) Chapters 29 and 30: Earthworks) of the Plan.



19.1 Conservation Site Permitted Activities

19.1.4 Any activity relating to the upgrade and maintenance of existing formed roads and <u>public</u> accessways <u>including associated</u> earthworks, except the construction of new legal road, is a Permitted Activity.

Archaeological sites
associated with human
activity that occurred
before 1900 are protected
by the Historic Places Act
1993. An archaeological
authority will be required
from the new Zealand
Historic Places Trust to
destroy damage or modify
these sites.

- 19.1.5 Earthworks involving the relocation of earth within the site are Permitted Activities, provided they comply with the conditions listed below however the construction and maintenance of tracks for pedestrian access, where such track has a width of 1.5 metres or less need not comply with these conditions:
- 19.1.5.1 The existing ground level is not altered by more than 1.5 metres measured vertically.
- 19.1.5.2 The ground surface disturbance is less than 100m².
- 19.1.5.3 Earthworks do not take place in Hazard (Flooding) Areas.
- 19.1.5.4 Earthworks are not undertaken on slopes of more than 45^o.
- 19.1.5.5 No earthworks are carried out within 5 metres of a waterbody or the coastal marine area.
- 19.1.5.6 No contamination, including siltation, of any waterbody or coastal water occurs.

19.4 Discretionary Activities (Unrestricted)

19.4.2 The removal, relocation or deposit of earth which is not a Permitted Activity is a Discretionary Activity (Unrestricted).

Assessment Criteria

In determining whether to grant consent and what conditions, if any, to impose Council will have regard to the following criteria:

- 19.4.2.1 The necessity for carrying out the works.
- 19.4.2.2 The extent to which any earth cut or fill will remove existing vegetation, alter existing landforms, affect water quality, or affect existing natural features, such as waterbodies.
- 19.4.2.3 The extent to which any cut or fill can be restored or treated to resemble natural landforms. Council seeks to avoid the creation of unnatural scar faces.
- 19.4.2.4 The extent to which any earthworks would impact on prominent or visually sensitive situations, including the coastal marine area, ridgelines, cliffs, escarpments and waterbodies.
- 19.4.2.5 Whether the earthworks proposed increase or decrease flood hazards.

Council's Earthworks Bylaw (Part 8) is designed to ensure that any earthworks are properly engineered and will be safe. Council is concerned that earthworks should not adversely affect existing landforms or detract from the amenities of an area. Discretionary control is imposed so that any proposal may be evaluated.

23. UTILITY RULES

These provisions apply to utility network infrastructure dealt with in this chapter throughout all parts of the city. The area based objectives, policies and rules shall not apply to utility network infrastructure dealt with in this chapter except that the conditions that apply to Permitted Activities in respect of noise, dust, lighting, electromagnetic radiation and hazardous substances apply to all activities in this chapter and the following permitted activity conditions for Earthworks (Rules 30.1.1 and 30.1.2)

Erosion Dust and Sediment Control	30.1.1.1(a)(iv) 30.1.1.1(b) (iv) (iii) 30.1.1.4 30.1.2.1 (a)(iv) 30.1.2.1(b)(iii) 30.1.2.4
Flooding Hazard	30.1.2.3 30.1.2.3
Effects on Streams, Wetlands and the Coastal Marine Area	<u>30.1.1.2</u> <u>30.1.2.2</u>

For the avoidance of doubt, references to the "Central Area" in this chapter include the Te Ara Haukawakawa Precinct.

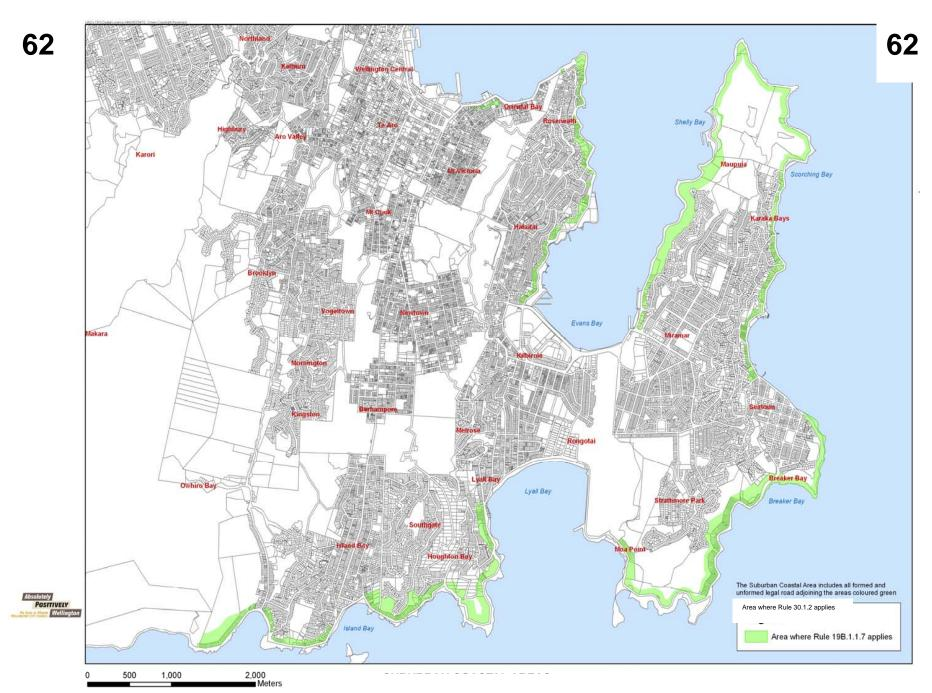
For the avoidance of doubt, where utilities will be located on a site with a Hazard Area notation, the utility rules in this chapter applying to the underlying Area (e.g. Central Area, Residential Area etc.) will apply and the Hazard Area notation will only be relevant if the proposal is a utility structure and is to be dealt with under rules 23.2.1 or 23.4.1.

23. CONTROLLED ACTIVITIES

23.2.3	Subdivision to create an allotment for utility network purposes is a Controlled Activity in respect of:
23.2.3.1	site design, frontage and area
23.2.3.2	vehicular access
23.2.3.3	earthworks
23.2.3.4	landscaping
23.2.3.5	protection of any special amenity feature.

. . .

a.	ALTERATIONS TO VOLUME THREE, INSERT NEW MAPS 62 and 63



(Refer to Rule 30.1.2)



