Proposed District Plan Change Submission form

Submission of Proposed District Plan Change 83 Kiwi Point Quarry

Form 5, Clause 6 of First Schedule, Resource Management Act 1991

Office use only
Submission No: 36
Date received: 27/09/18

Absolutely Positively Wellington City Council

Me Heke Ki Pôneke

To: Wellington City Council

Submissions can be:

Posted to:

Emailed to: district.plan@wcc.govt.nz

District Plan Team

Wellington City Council

PO Box 2199

Wellington 6011

Delivered to: Ground Floor Reception

Civic Square/101 Wakefield Street

Wellington

We need your submission by 5pm Wednesday, 3 October 2018

PRIVACY STATEMENT - WHAT WE DO WITH YOUR INFORMATION

All information included in submissions (including name and contact details) are provided in their entirety to elected members. Your personal information will be used for administration purposes only, including informing you about this proposed Plan Change.

Your name and address for service will be made available to the public, per the requirements of the Resource Managament Act, 1991 (RMA). For more information about these requirements please see <u>Clauses 6-8a of the RMA</u>.

All information collected will be held by Wellington City Council, with submitters having the right to access and correct personal information. For more information about privacy at Wellington City Council see our privacy statement.

Personal Information - contact details will not be made available to the public			
Full name:			
Postal address:	•		
Phone:	Email:		

Please note that the information provided below (name and address for service), will be made available to the public, per the requirements of the Resource Management Act, 1991(RMA)

For more information about these requirements please see Clauses 6-8a of the RMA

Office use only
Submission No: 36
Date received: 27/09/18

Your name and address for service - will be made available to the public Progela Kathleen Garty Full name of submitter (required): Email or postal address axgarty@gmail.com for service of submitter (required): Trade Competition - please complete the following declaration No (please tick one) I could gain an advantage in trade competition through this submission. ☐ Yes If you ticked yes to the trade competition question above, please complete the following step: ☐ I am / ☐ am not directly affected by an effect of Proposed District Plan Change 83 that: (a) Adversely effects the environment, and (b) Does not relate to the trade competition or the effects of trade competitions. Note: If you are a person who could gain an advantage in trade competition through the submission, your right to make a submission may be limited by clause 6(4) of Part 1 of Schedule 1 of the Resource Management Act 1991. Please indicate by ticking the relevant box whether you wish to be heard in support of your submission I wish to speak at the hearing in support of my submission I do not wish to speak at the hearing in support of my submission

If others make a similar submission, please tick this box if you will consider presenting a joint case with them at the hearing.

Joint submissions

Office use only

Submission No: 36

Date received: 27/09/18

Details of Submission:

		Date received; 27700710
The specific provisions of proposed District Plan Change to are as follows (Give details below - please continue on sepa	83 that my submission relates rate sheet(s) if necessary)	
The proposed plan change -proposed rezoning of Jost Open Space B & Briness 2 -Introduction of a rew ob rule	hen side of granden	y site from
- new standards relating to	10000	-
My submission is that (You should include whether you support or oppose the specific propose should also state the reasons for your views. Please continue	ovisions or wish to have them amended. on separate sheet(s) if necessary.)	
Please see attached		
	140	_
	•	
I seek the following decision from Council (please give pred	ise details.)	
That Council decline Propins	prod Plan Change	83 in
If you have used extra sheets for this submission, please	attach them to this form and indicat	te this below:
Yes, I have attached extra sheets.	☐ No, I have not attached extra shee	ts.
ignature of Submitter (or person authorised to sign on behalf of s	ubmitter):	
PV (Get) Date 27	09,18	

Position: Oppose Proposed Plan Change 83 in its entirety.

My submission is that:

Proposed Plan Change 83 will have significant environmental effects that will adversely affect my property, the surrounding properties (which include schools and a retirement village) and also the Wellington "gateway" experience for residents and visitors along State Highway 1 into Wellington City.

The proposed mitigation measures, to control noise, dust and the long term visual impact of the proposed quarrying activities are not sufficient in managing the overall and irreversible impact the Proposed Plan Change and resulting quarrying activity will have.

My property, along with other properties on Homebush Road enjoy views across the valley to the green vegetation and ridgeline of the Proposed Plan Change site. My family purchased this property 2 years ago, to enjoy the tranquil outlook and peace that the valley and surrounding land uses currently provide.

My key concerns with the Proposed Plan Change are:

Amenity values

At our request, Isthmus (via Lindsay Daysh) provided 3D modelling information of the proposed landform changes that would result if Proposed Plan Change 83 was approved. I have attached this information to this submission — Option 4 in the document being the relevant visual.

The cut into the existing ridgeline as a result of this Proposed Plan Change is extremely significant. This attached Isthmus 3D modelling gives a much clearer picture of the impact of the proposed quarrying operations than that provided in the Isthmus photomontages which are on the Wellington City Council website to explain the proposed impacts.

The proposed quarrying activities would not only irreversibly modify the ridgeline but open up our views into the existing quarrying operations which in turn brings further adverse effects of dust, noise and wind.

- Dust and noise

Although I understand that the quarrying operations would have dust and noise control measures in place, I believe that dust and noise from the quarrying operations, particularly in wild Wellington weather, will still adversely affect my property.


Wind

I believe the removal of the ridgeline will remove some of the current shelter that this hill provides from northerly and westerly winds. My property is already in a Very High Wind Zone with strong and gusty winds that often shake the house. This will be exacerbated by the proposal, due to further exposure.


- Biodiversity

The current Open Space B zoning of the Proposed Plan Change site is the most appropriate zoning in promoting biodiversity in the area. We enjoy excellent native birdlife across the valley, which will be significantly impacted by the loss of vegetation and habitat by the Proposed Plan Change.









NEW ZEALAND TRANSVERSE MERCATOR DATUM: NZGD 2000

Existing Landform from near 146 Mandalay Terrace



Existing ridgeline

DISCLAIMER: This product is for informational purposes and may not have been prepared for, or be suitable for legal, engineering, or surveying purposes. Users of this information should review or consult the primary data and information sources to ascertain the usability of the information. Isthmus cannot accept any responsibility for any errors, omissions, or positional accuracy of the data.

Copyright ®. This copyright data is licensed under the Creative Commons Attribution 3.0 New Zealand licence. Courtesy: Land Information New Zealand Courtesy: Auckland Council

By AE Isthmus. Check AKL 09 309 9442 | WTN 04 499 9832 www.isthmus.co.nz

Client WCC

Mandalay Tce Scale


Date

GL

19/09/2018

Job No. 3706

Kiwi Point Quarry



NEW ZEALAND TRANSVERSE MERCATOR DATUM: NZGD 2000

Option 2 landform from near 146 Mandalay Terrace



DISCLAIMER: This product is for informational purposes and may not have been prepared for, or be suitable for legal, engineering, or surveying purposes. Users of this information should review or consult the primary data and information sources to ascertain the usability of the information. Isthmus cannot accept any responsibility for any errors, omissions, or positional accuracy of the data.

Copyright ®. This copyright data is licensed under the Creative Commons Attribution 3.0 New Zealand licence. Courtesy: Land Information New Zealand Courtesy: Auckland Council



Existing ridgeline

By AE Check GL

Isthmus. AKL 09 309 9442 | WTN 04 499 9832 www.isthmus.co.nz Client WCC

Mandalay Tce Scale

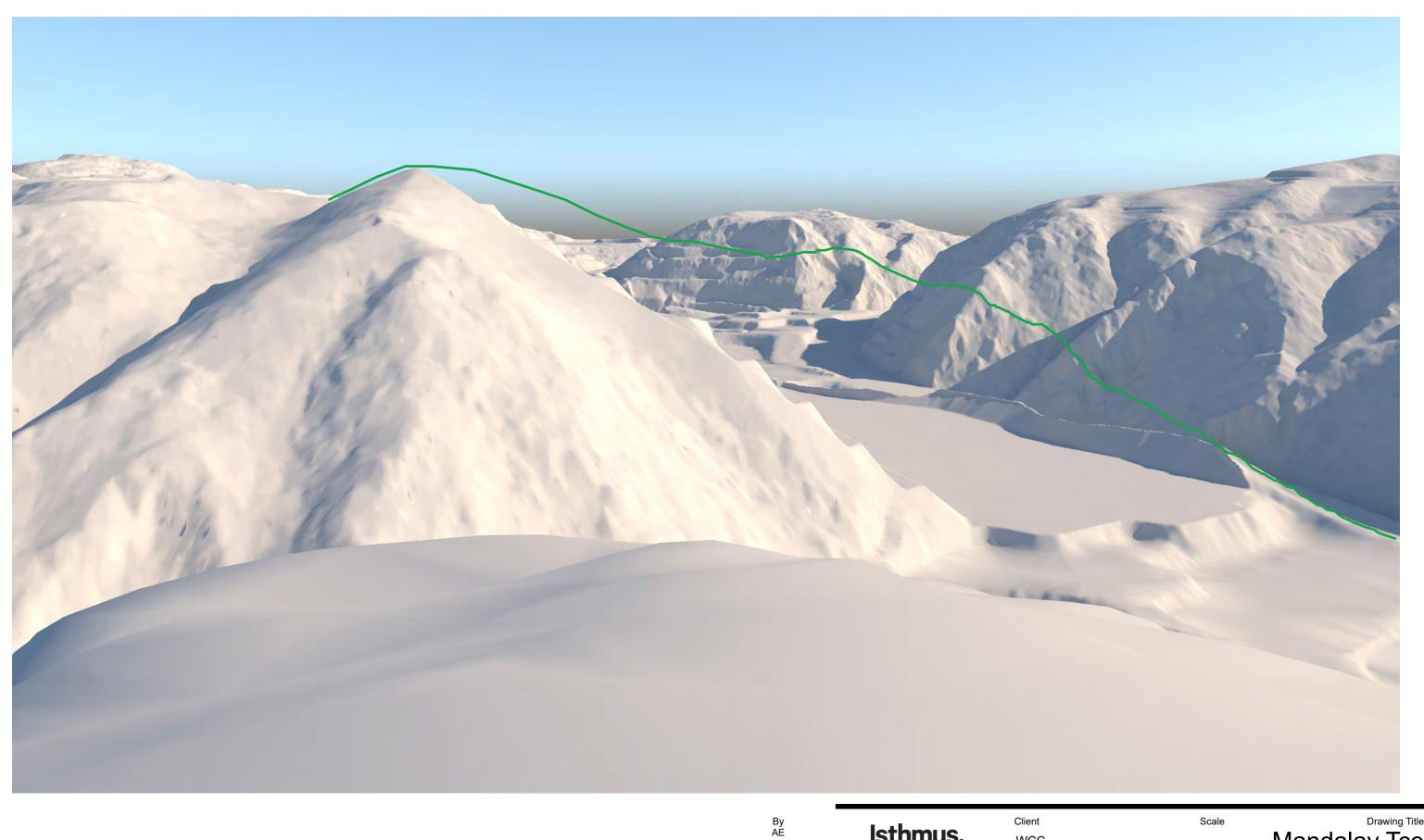
Date

19/09/2018

3706

Job No.

Kiwi Point Quarry



NEW ZEALAND TRANSVERSE MERCATOR DATUM: NZGD 2000

Option 3 landform from near 146 Mandalay Terrace

Existing ridgeline



DISCLAIMER: This product is for informational purposes and may not have been prepared for, or be suitable for legal, engineering, or surveying purposes. Users of this information should review or consult the primary data and information sources to ascertain the usability of the information. Isthmus cannot accept any responsibility for any errors, omissions, or positional accuracy of the data.

Copyright ®. This copyright data is licensed under the Creative Commons Attribution 3.0 New Zealand licence. Courtesy: Land Information New Zealand Courtesy: Auckland Council



Date

Check

GL

19/09/2018

Client WCC


AKL 09 309 9442 | WTN 04 499 9832 www.isthmus.co.nz

Mandalay Tce Scale

Job No. 3706

Kiwi Point Quarry

Isthmus.



NEW ZEALAND TRANSVERSE MERCATOR DATUM: NZGD 2000

Option 4 landform from near 146 Mandalay Terrace



DISCLAIMER: This product is for informational purposes and may not have been prepared for, or be suitable for legal, engineering, or surveying purposes. Users of this information should review or consult the primary data and information sources to ascertain the usability of the information. Isthmus cannot accept any responsibility for any errors, omissions, or positional accuracy of the data.

Copyright ®. This copyright data is licensed under the Creative Commons Attribution 3.0 New Zealand licence. Courtesy: Land Information New Zealand Courtesy: Auckland Council

Existing ridgeline

By AE Check GL

Isthmus.

Client WCC Scale

Mandalay Tce

AKL 09 309 9442 | WTN 04 499 9832 www.isthmus.co.nz

Date

19/09/2018

Job No. 3706

Kiwi Point Quarry