# **ORDINARY MEETING**

# OF

# MAKARA/OHARIU COMMUNITY BOARD

# MINUTE ITEM ATTACHMENTS

Time:	7.30pm
Date:	Thursday, 30 July 2015
Venue:	Makara Hall
	366 Makara Road
	Makara
	Wellington

Bus	ines	S	Page No.
2.1	<b>Tab</b> 1.	<b>bled Item A - Graphics</b> Tabled Item A - Graphics	2
2.2		oled Items – Survey Analysis from Christine Grace and rgie Scotts	
	1.	Tabled Item - Survey Analysis – Christine Grace	8
	2	Tabled Item – Survey Analysis – Margie Scotts	13

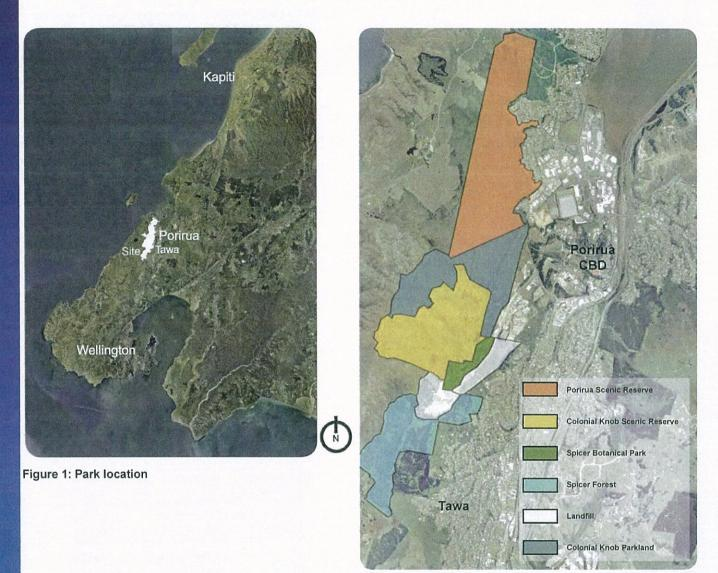


Figure 2: Areas that make up the park

#### Introduction 1.

The activity park is a joint project between Porirua and Wellington City Councils. It is located between Titahi Bay to the north and Ohariu Valley to the south and overlooks Porirua Central Business District and Tawa (Figure 1). The activity park proposal was initiated by discussion on future management of Spicer Forest where pine harvesting was no longer a viable economic option, and the Porirua City Council purchase and retirement of farmland on Colonial Knob.

The location is ideal for an activity park. It is close to developing urban areas with a diverse and growing population and major transport links. It connects to local, regional and national walking trails and visually and ecologically to Wellington City's Outer Green Belt and Porirua City's western hills, city backdrop and coastline (see Figures 2 & 3)


The working name for the park is Western Hills Activity Park, but discussions are underway with Ngāti Toa for a name that reflects the significance of the setting.

#### What is being proposed

The proposal is a broad framework for leisure and informal recreational activities. Decisions on types of activities are based on the ability of the landscape to absorb activities and aspects such as gradient, vulnerability to erosion, visual prominence, vegetative cover, ecology, and streams. Activities are proposed for five reserve areas and a hierarchy of entrances and trails:

Spicer Botanical Park - the main park entrance or gateway with increased carparking capacity, park information and trails leading to other activity areas. It is a setting for events and a destination in its own right with walks, specimen tree planting, interpretation, viewpoints, picnic areas, toilets, shelters and facilities such as a mountain bike washing station within the established arboretum.<sup>1</sup> is a trail that leads to Spicer Forest from Spicer Botanical Park (see page 8 for details).

Spicer Forest - multi-use active recreation area within a managed forest as a pleasant setting for activities such as mountain biking, walking, jogging, orienteering, horse trekking. It is accessed via Broken Hill Link (a trail from Spicer Botanical Park), Tawa, Ohariu Valley Road and Colonial Knob (see Page 9/10 for details).



Porirua City Council, Wellington City Council

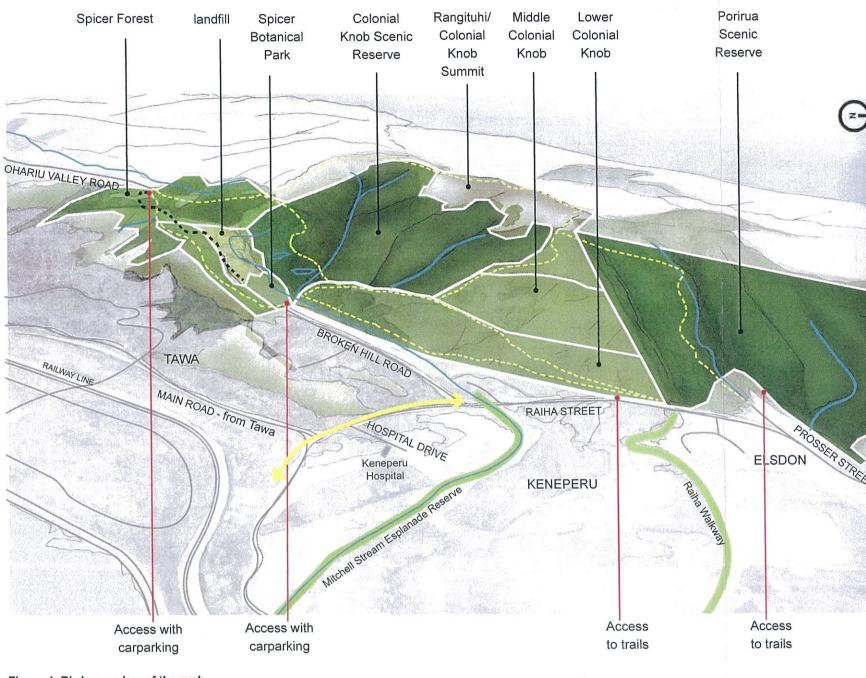
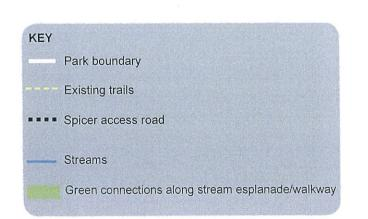


Figure 4: Birds eye view of the park



Colonial Knob Parkland - made up of lower, middle and Rangituhi / Colonial Knob Summit:

- A whanau/family orientated recreation area on lower Colonial Knob with mountain bike trails for mixed abilities and BMX track within managed exotic and native trees and carparking off Raiha Street (see page 11)
- A highly visible, steep area with mixed exotic and native planting to reduce erosion and visually and ecologically connect Colonial Knob and Porirua Scenic Reserves. Walking, mountain bike and horse trekking trails to the summit and controlled 4-wheel drive access for shuttles, sightseeing and access to communication towers for maintenance (see page 12)
- At the summit an undulating landscape of peaks and troughs, highpoints and expansive 360° views. Activities are sightseeing, picnicking, walking, mountain biking and horse trekking with controlled 4-wheel drive access in selected areas that are not viewed from the valley floor or urban areas. Native planting in gullies and wet areas and a managed open landscape on ridges and viewpoints (see page 13).

Porirua Scenic Reserve - Protection of significant lowland native forest that is now rare in the region. Access for walking, mountain biking and running: a new route that ascends from Raiha Street, a new north/south route to Stuart Park, Titahi Bay and Whitireia Park, and formalisation of the route used by runners during the annual Porirua Grand Traverse from Rangituhi Crescent to the Raiha Street entrance (see page 14).

Colonial Knob Scenic Reserve - The main entrance from Spicer Botanical Park to the remnants of the two historical reservoirs improved to cater for all abilities. Remedial work on the remaining reservoir. Continued maintenance of the track through the scenic reserve to the top of Spicer Forest and Te Araroa National Walkway (see page 14).

Hierarchy of entrances and connections - carparking at the main entrance and two secondary entrances, and a range of cycle and walkway connections to key transport routes, public transport, local, regional and national walkways and cycleways, the wider reserve network and neighbouring suburban areas see page 15).

Hierarchy of trails – development of trails for different users, use and difficulty, designed to avoid conflict between users with loop trails of varying distances, shared trails in places and the easiest trails closest to park entrances (see page 16).



View of western edge of Spicer Forest from Rangituhi/Colonial Knob.



Spicer access road in Spicer Forest.



Location for parking at entrance to Spicer access road from Ohariu Road

# 3.2. Activity Area 2: Spicer Forest


Spicer Forest is a pine forest on relatively steep slopes with pockets of native broadleaf forest and groups of exotic tree species. The slopes that face Tawa are the backdrop to the valley floor and are highly visible. Spicer Forest is less visible from Ohariu Valley Road with only the high slopes at the head of the valley visible.

The character of Spicer Forest has changed with construction of a road from the landfill to Spicer Forest. Pine trees have been cleared to make way for the road along what was previously the Te Araroa National Walkway. Earthworks associated with road construction have created battered slopes and some flat areas alongside the road. The national walkway has been moved westward and now follows Ohariu Stream.

A ridgeline parallel to Broken Hill Road on the eastern side links Spicer Forest with Spicer Botanical Park. A shared trail along the ridgeline (Broken Hill Link, constructed during 2015) provides access at a mostly easy grade between these two areas. The ridge has regenerating native scrub and pine trees, and is highly visible from Tawa.

#### **OPPORTUNITIES**

Spicer Forest has potential to be developed as a recreational area within a managed forest with mountain biking, walking trails, orienteering and horse trekking. The forest area east of Ohariu Stream has the most potential for development. The road through Spicer Forest will remain closed to public vehicles but provides access. Flat areas created when the road was constructed can be utilised. The point where the road meets Ohariu Valley Road has space for visitor parking.



#### ISSUES

- Access to Spicer Forest from Wellington suburbs is along Ohariu Valley land
- Protection of Ohariu Stream and its tributaries from sediment
- The western side at the top of Ohariu Valley is steep with many small area unsuitable for public access and track development
- Ohariu Valley Road entrance carpark security
- Potential conflict between recreational users, especially mountain bikers and horses
- Recreational access needs to be balanced with landfill safety and security
- Smell and plastic blowing from the landfill creates a negative perception of the landfill and possibly the Broken Hill Link.

#### PROPOSALS

- 1. Improved connections with Northern Wellington suburban areas, especially from Upper Stebbings Valley and Redwood Bush.
- 2. Management of Spicer Forest to allow recreational activities within a forest setting in the area east of Ohariu Stream.
- 3. Riparian planting along Ohariu Stream and trails located away from the
- 4. Management of the western side at the top of Ohariu Valley (west of pines and windthrow open up areas.
- 5. Utilisation of the road in Spicer Forest for access and recreation.

Road from Johnsonville and from Chastudon Place in Tawa. Access from Kiwi Crescent and Redwood Bush is only possible across private

Long term forest management in conjunction with recreational use

streams running into Ohariu Stream. Wind damaged trees make this

stream and its tributaries to avoid sediment getting into the stream.

Ohariu Stream) for native understorey regeneration as wind damaged

#### (continued on the following page)

PAOS, Western Hills Activity Park, Consultation, 22 July 2015



View up Broken Hill Road to Broken Hill Link, the landfill and the northern edge of Spicer Forest (looking south).



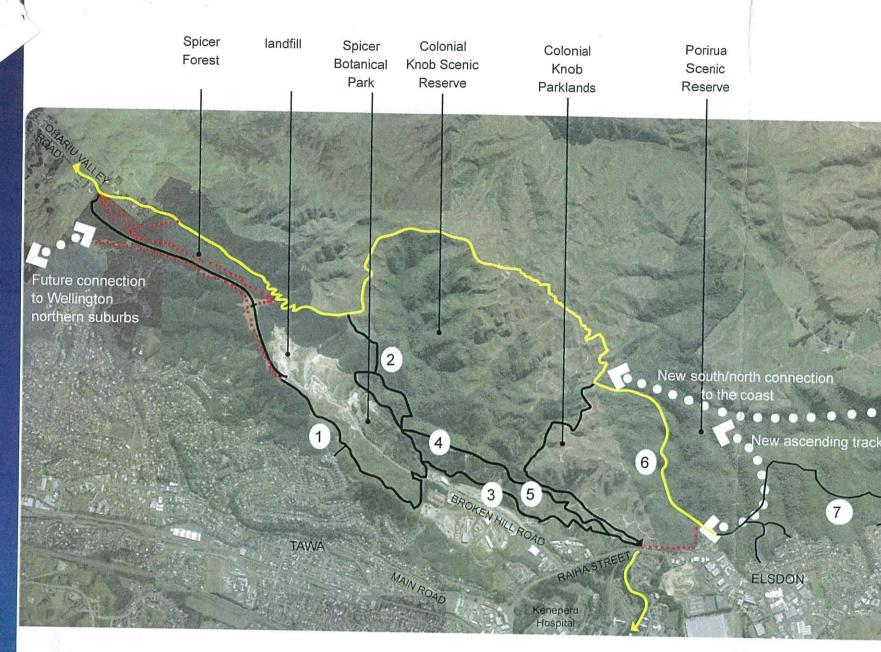
Start of the Broken Hill Link on the eastern side of the landfill (looking south)

- Trails separate from Te Araroa walkway for recreation utilising the topography and avoiding conflict between recreational users walking, orienteering and horse trekking trails, some for shared use and some for separate use.
- 7. Horse trekking as a park activity.
- Partnership with landfill management on access, security, trail development and management of landfill smell and rubbish (particularly plastic bags) blowing onto the area the trail runs through.
- Dense planting between trails and the landfill with gaps for views of landfill activities and interpretation of landfill operations and waste minimisation.
- 10. As landfill areas are retired treat them in an appropriate manner that allows for integration into the park over time e.g. surface contouring and treatment that would allow recreational use and planting.
- Once the landfill is retired, alternative access may be develped through the landfill area to the foot of the Spicer access road.

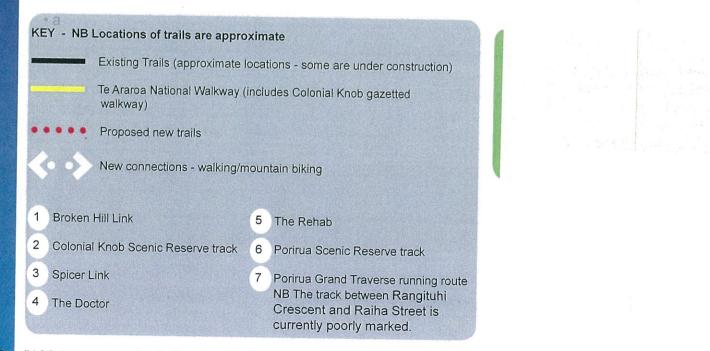


Broken Hill Link meets Spicer access road (looking south with the landfill out of the picture to the right)

Porirua City Council, Wellington City Council



#### Figure 7: Locations of Trails



Some existing trails within the park need upgrading. New trails will be developed in activity areas with varying grades and for different uses. It is important to have loop trails of varying length with the shorter loop trails near entrances. Trails near entrances and those with high use need to be maintained to a high standard. Tracks closest to entrances will generally be the easiest grades with more difficult grades of tracks further away. (See Figure 7)

Trails will be designed to avoid potential conflict between users with clear sightlines. In some places shared trails are appropriate and in other places different users will be separated. Some trails will be wide enough to accommodate multiple users - walkers, mountain bikers and horse trekking. From time to time trails may be booked for an event and temporarily closed to other users. (See Figure 8)

#### PROPOSALS

- 1. Trails in Colonial Knob Parkland and Spicer Forest for walkers, mountain bikes and horse trekking following established design principles to ensure quality tracks with a long life.
- 2. Loop walk and mountain bike trails of varying lengths in Spicer Forest and Colonial Knob parkland. Trails are to be suitable for varying ages and abilities with grades ranging from easy, intermediate and expert.
- 3. Easy walks and beginner cycle trails centred around the main and further away.
- 4. A shuttle concession to take sightseers and mountain bikers up to Rangituhi / Colonial Knob summit.
- 5. A new walking /mountain bike route that ascends through Porirua Scenic Reserve from Raiha Street. The route to be developed is finalised and track built.
- 6. A north/south walking/mountain bike route through Porirua Scenic that buffers Porirua Water Treatment Plant.
- 7. Formalisation of the track from Rangituhi Crescent in Takapuwa to the Raiha Street entrance to Poriua Scenic Reserve used by runners during the Porirua Grand Traverse.

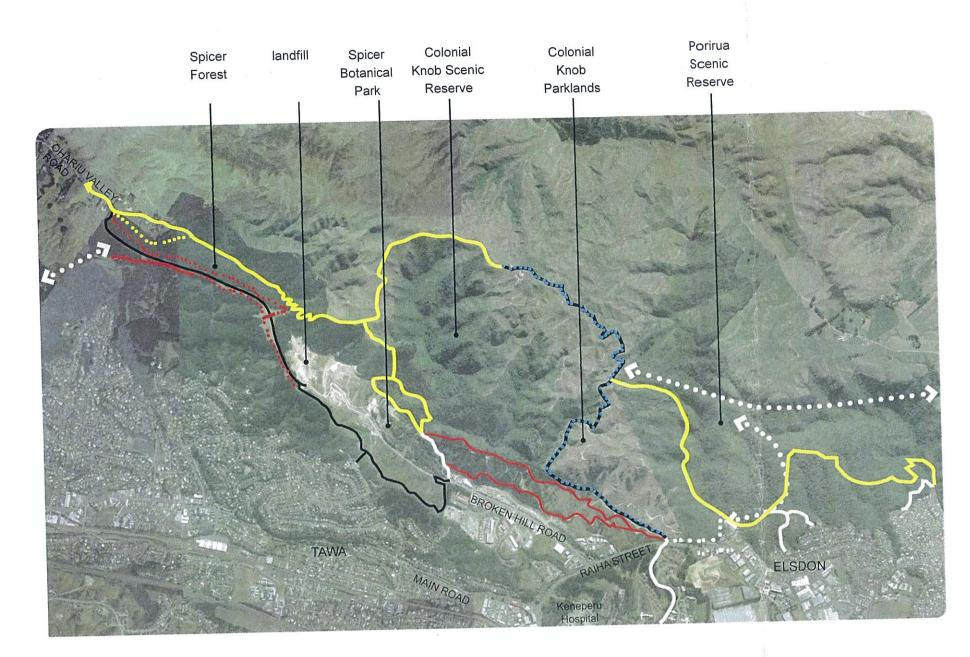
PAOS, Western Hills Activity Park, Consultation, 22 July 2015

# 3.6. Locations of trails and trail use

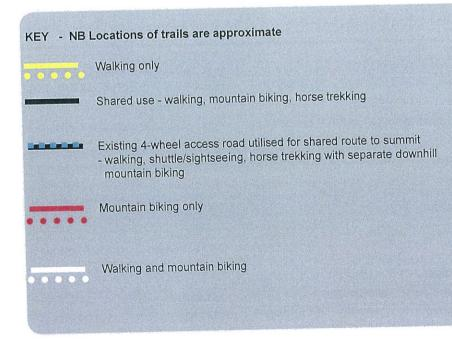
secondary entrances, with more challenging experiences located

between Porirua City Council and Mana Cycle Group with a rigorous track approval process and ecological assessment before the route

reserve from Colonial Knob Parkland to Stuart Park via public land



# Figure 8: Trail use



Porirua City Council, Wellington City Council

PAOS, Western Hills Activity Park, Consultation, 22 July 2015 17

#### Makara/Ohariu Community Plan

The Community Plan draft has emerged from a survey of residents in Ohariu and Makara in 2014, designed to obtain community views regarding the Makara and Ohariu area, identifying points of difference and determining what opportunities there might be to ensure that it remains an attractive and desirable place in which to live, work and play.

This Draft Plan proposes a number of key recommendations taken from the survey that will assist in the ongoing development of a sustainable community. While the Plan has no legal status, it does provide an insight on the direction both communities would like to move.

Process

٩.

Survey (Completed) Identified areas of importance (Done) Draft Plan – Available for community comment Resident meeting (s) – Discussion on Draft Plan Changes made to Plan Community Sign Off Implementation

Table of Contents

Map of Area

Vision

Community Profile

Discussion points

What is important to the communities of Makara and Ohariu?

#### Vision

STATISTICS.

#### We Value

4

-

Our Environment

Its distinction from Wellington The hills, valleys and beaches

#### Our History

Our farming history Our buildings and relics from the past

#### Our Economy

A place which enables people to work in Wellington or from home, and still have access to a full range of business services

#### Our Community

A community spirit
 Peace and quiet where a relaxed lifestyle can be enjoyed
 A safe community where people know each other
 A strong connection to the land
 The local population be maintained or increased in numbers
 Recreation
 Access to recreational opportunities in the area and in the wider
 Wellington area with ease

#### **Community Profile**

Support Support

Location

•

4

Makara and Ohariu lie to the west of Wellington with a range of hills separating them from Wellington. Access is via the Makara Hill Road from Karori, and the Ohariu Valley Road from Johnsonville. The roads are winding and narrow, with farms and lifestyle blocks alongside the road, and also some groupings of housing, hall and horse recreation buildings near the crossroad of Ohariu Road and Takarau Gorge Road, and the School, Churches and Hall at the intersection of Makara Road and South Makara Road. Takarau Gorge Road meets the Makara Road, and the Makara Road then connects to the Makara Beach where there is another small grouping of housing.

History

To complete

#### **Discussion Points**

æ

4

The results of the survey pointed to ten main concerns and interests

Road Safety Transport Subdivision Character Natural Environment Pest/Weed Control Cellphone/Internet Coverage Utilities Windfarms Communication

#### ROAD SAFETY

Road safety appeared to be the main concern for residents of both Makara and Ohariu. Cars, heavy vehicles, cyclists, horse riders and walkers all compete on narrow winding roads. Many road maintenance suggestions were made, (Board to look at list, identify and request Council to make specific changes)

#### TRANSPORT

Road improvement and maintenance, large vehicles issues, signage, passing/stopping bays, edges, corner straightening, speed restrictions, alternative options (Board to identify and speak to WCC)

#### **SUBDIVISION**

Allow a managed growth which is enforced by subdivision rules which are agreed to by residents and Council

### CHARACTER/ENVIRONMENT/PEST AND WEED CONTROL

Retain and preserve the rural character, keeping it rural for the whole of Wellington. Protecting waterways, native habitats, coast and beach, pest and weed control, (Discussion to identify long term plan by residents and Council)

#### INTERNET/CELLPHONE COVERAGE

Parts of Makara (unsure if all Ohariu is acceptable) require improvement of cellphone and broadband coverage. Reliable power and telephone lines required. Identify with Board and set target date.

#### UTILITIES

١À

et.

Identify water quality issues. Improve rubbish collection. Request Council to clear road edges of rubbish/slips on a regular timetable.

#### WINDFARMS

No further windfarm development.

#### COMMUNICATION

Maintain and support both Ohariu Hall and Makara Hall, both valuable to residents for functions and get-togethers.

functions and get-togethers. Improve community email access, and local information of events. Joint functions for Ohariu and Makara residents.

To maintain and enhance Makara- Ohariu's role as Wellington's only rural space, and largest open space recreational area, by protecting rural and coastal land use and values.
<ul> <li>Protects the open space rural character of the area</li> <li>Builds community identity and spirit</li> <li>Manages land development in a way that supports community values and vision</li> <li>Protect and restore the physical environment.</li> <li>Provide reliable, fit-for-purpose infrastructure (roads, tele-communciations, power supply, street lighting, flood control)</li> <li>Acknowledges its history and heritage.</li> <li>Safe, well maintained roads</li> </ul>
<b>Community Snapshot</b> The Makara-Ohariu Community Board represents the 783 (2013) residents of Makara and Ohariu, and covers a land area of 15,193 ha (152 sq km). The area is a mix of rural and semi-rural activities, small settlements, and industrial development. There were 336 dwellings (March 2103). Of these, 48 dwellings were rented, 51 were unoccupied and the remainder were owner-occupied.
<ul> <li>Trends since 2003 Makara and Ohariu Community Plans (just a few ideas)</li> <li>The population has increased from xxx to 783</li> <li>The number of dwellings has increased from xxx to 336.</li> <li>There are 52 new building sites</li> <li>Land use and development: pastoral farming has declined. Heavy industrial development has increased, as has lifestyle and small residential propertydevelopment. There are more hospitality and leisure businesses, and more day visitors. There is increased heavy traffic, motor vehicle and cycle traffic, and the road quality has improved. Waterway quality has declined on most measures.</li> </ul>

Makara/Ohariu Community Board Plan 2015 – 2018

i

Ч

Project	Lead Board	Year 1	Year 2	Year 3
	member			
COMMUNITY				
Promote Makara School				
Protect the viability of Makara School			-	
Attract families with school age children to				
the area through incentives.				
Increased local recreational opportunities				
Develop new facilities				
Develop ridge line walks, cycle and horse				
tracks; walks etc through Spicers Forest			ß	
Apply for Council grants to upkeep hall				
Establish a horse riding and trekking park				
(similar to mountain bike park)				
Organise social activities for young		l) l		
people[teenagers?]	A STATE OF STATE OF STATE			
Promote community identify and spirit				
Increase the number of community events				
Develop Community Awards				
Promote community events:				
Community opinion days				
Social events, quizzes and dinners				
Working bees				
Promote joint Makara-Ohariu Country Fair				
Mark historical sites and develop plan for				
preservation, public access and				
interpretative display boards, preserve				
local stories and photographs.				
Implement Gateway project update [from				
previous Community Plan]				
Promote Makara-Oharui through an				
information brochure				

ENVIRONMENT	
Protect, restore and sustain the coastal environment	nent
Maintain facilities at Makara Beach and revegetate Whareh	ate Wharehou Bay
Reforest Wharehou (Fishermans) Bay	
Upgrade boat ramp at Makara Beach and	
maintain river mouth opening.	
Protect and restore fresh waterways	
Rivers and streams	
Improve fresh water quality:	
<ul> <li>install more waterway monitoring</li> </ul>	
stations	
<ul> <li>remove noxious weeds from streams</li> </ul>	
<ul> <li>fence streams, plant natives on banks</li> </ul>	
<ul> <li>remove gravel, foliage from stream</li> </ul>	
lmprove flood protection	
Re-introduce indigenous bird species	
Plant a bird flight corrider to join up with	
Makara Bush and Zealandia.	
Control possums, stoats, wild cats, ducks	
Control noxious weeds and pests	
Control gorse and Darwin's Barberry on	
farmland	

ŝ

.

ĸ

• • • •	
Provide reliable infrastructure	
Upgrade telecommunications infrastructure	
Reliable telecoms infrastructure with	
fewer outages, faults, and better coverage.	
- Phone	
- Broadband Internet	
- Juan and Vouaprible Coverage	
Move nower noles inside fence lines and	
remove power poles on blind corners.	
Reliable power lines [and supply]	
DEVELOPMENT	
Manage land development to support the community's val	ity's values and vision
Maintain appropriate rural activities	
Restrict commercial activities	
Impose fines for inappropriate activities	
[not of] a rural nature	
Oppose development that is out of	
character with existing land use, or	
impacts it.	
Subdivision	
Restrict subdivision and further	
development	
Reduce land development for value gains	
Enforce [existing] subdivision rules	
Tighten subdivision rules, with more	
restrictions and conditions	
Retain current green area	

Improve maintenance of road reserve           Native perint go roadies and reserves           Hurdwelken and Ohativ valleys           Regular readiaties and reserves           Hurdwelken and Ohativ valleys           Regular readiaties and reserves           Innowing factory, sight lines)           Regular removal of rubbishs in reading           Regular removal of rubbishs in rederigning           Regular curves sifety           Improve sifety           Impr	Roading	
Notice planting on cradicles and reserves     Inclusive planting on cradicles and reserves       Regular removing flant valieps     Regular removal       Regular removes     Regular removal       Regular removes     Regular removes       Restrip of regular removes     Regular removes <td>Improve maintenance of road reserve</td> <td>T</td>	Improve maintenance of road reserve	T
Retroller and Obariu valleys         Introduction values           Regular reaction of roublish on road         Interturbut values           Tree trimming (affety, sight lines)         Inter trimming (affety, sight lines)           Regular removal of rubbish on road         Regular removal           Regular removal         Interturbut polyter)           Read safety         Correlation           Improve safety for cyclists and motorists         Interturbut polyter           Improve safety for cyclists and faster         Elestion           Improve road sufface         Elesting cyclis lines           Improver road sufface         Elesting cyclis lines	Native planting on roadsides and reserves	
Regular roadside moving, fax removal         Facular termoning (areity) sight lines)           Regular termining (areity) sight lines)         Regular termoning (areity) sight lines)           Regular termining (areity) sight lines)         Regular termoning (areity) sight lines)           Regular termining (areity) on coad         Exerves (7 number per year)           Image: a sight for cyclists and motorists meeting oncoming traffic for vedesigning and repairing cutofer cuthing for ad shoulders         Exerves (7 number per year)           Better maintenance of drains and faster clearing of silps         Improve road shoulders         Exerves (7 number per year)           Dispose road studies         Exerves (7 number per per per per per per per per per p	through Makara and Ohariu valleys	
tree trimming (safety, sight lines)         tree trimming (safety, sight lines)           Regular removal of rubbish on road         Regular removal of rubbish on road           Regular removal of rubbish on road         Resultar removal of rubbish on road           Read safety         Resultar removal of rubbish on road           Read safety         Resultar redesigning           Improve safety for cyclists and motorists         Read shoulders           Repairing curbs, ruts, drainage, under         Repairing curbs, ruts, drainage, under           Repairing curbs, ruts, drainage, under         Repairing curbs, ruts, drainage, under           Repairing curbs, ruts, drainage, under         Repairing curbs, ruts, drainage, under           Returbing road shoulders         Returbing road shoulders           Better maintenance of drains and faster         Returbing road shoulders           Improve road surface         Returenan	Regular roadside mowing, flax removal	
Regular removal of rubbish on road     Regular removal of rubbish on road       reserves (? number per yeor)     Read affety       Runder affety     Read affety       Improve safety for cyclists and motorists     Improve safety for cyclists       Improve safety for cyclists and motorists     Improve safety for cyclists       Improve safety for cyclists     Improve safety for cyclists       Read affety     Improve safety for cyclists       Improve safety for cyclists, horse riders, increases factor for cyclists, horse riders       • creasing a cycle hand     • creasing a cycle hand       • arching and factor     • creasing a cycle hand       • arching a cycle hand     • creasing a cycle hand       • arching a cycle hand     • creasing a cycle hand       • arching a cycle hand     • creasing a cycle hand       • arc	tree trimming (safety, sight lines)	
reserves (? number per year) Road safety Improve safety for cyclists mething on comits mething curbs, ruts, drainage, under cutting of road, crumbling road shoulders mething road shoulders Better maintaners of drains and faster clearing of silps Improve road surface Improve road surface introving ports and widen partuality narrow spots and bilnd corners e stablishing proper passing bays widen partuality and shara and improving por sightlines e restricting cyclists horse riders introving por sightlines e restricting cyclists horse riders introving por sightlines e stablishing proper passing bays e restricting cyclists horse riders introving por sightlines e restricting cyclists horse riders introving por sightlines e stablishing proper passing bays introving prove proses and bilnd corners e restricting cyclists horse riders introving por sightlines e stablishing proper passing bays introving prove passing bays e restricting cyclists to one abreast e restricting cyclists horse riders introving prove passing bays introving prove passing bays intro	Regular removal of rubbish on road	 
Read safety           Improve safety for cyclists and motorists improve safety for cyclists and motorists and repairing curbs, ruts, drainage, under cutting of road, crumbling road shoulders           Better maintenance of trains and faster cutting of road, crumbling road shoulders           Better maintenance of trains and faster cutting of road, crumbling road shoulders           Better maintenance of trains and faster cutting of road, crumbling road shoulders           Better maintenance of trains and faster cutting of road, crumbling road shoulders           Better maintenance of trains and faster clearing of silps           Improve road surface           Improve road surface           Interase safety for cyclists, horse riders, uneres and motorists by           Improve road surface           Improve road surface           Improve road surface           Improve road surface           Interase safety for cyclists, horse riders, widen particularly narrow spots and improve road surface           Improve road surface           Interase safety for cyclists, horse riders           Improve road surface	reserves [ ? number per year]	T
Improve safety for cyclists and motorists         Improve safety for cyclists and motorists           meeting oncoming traffic by redesigning         Improve class in the cyclist and meeting coad shoulder           cutting of ready for cyclists runs         Etter maintenance of drains and faster           cutting of ready for cyclists, horse riders, trunners and taster         Improve road surface           Improve road surface         Increase safety for cyclists, horse riders, trunners and motorists by           Improve road surface         Increase safety for cyclists, horse riders, trunners and motorists by           Improve road surface         Increase safety for cyclists, horse riders, trunners and motorists by           Improve road surface         Increase safety for cyclists, horse riders, trunners and motorists by           Improve road surface         Increase safety for cyclists, horse riders, trunners and motorists by           Improve road surface         Increase safety for cyclists, horse riders, trunners and motorists by           Improve road surface         Increase safety for cyclists, horse riders, trunners and motorists by           Improving poor sightlines         Improving poor sightlines           Improving poor sightlines         I	Road safety	- 1
meeting oncoming traffic by redesigning and repairing curbs, ruts, drainage, under cutting of read, crumbling road shoulders     Image: Constant of the curbs, ruts, drainage, under cutting of silps       Better maintenance of drains and faster clearing of silps     Image: Constant of the curbs, ruts, drainage, under clearing of silps       Improve road surface     Improve road surface       Improve road surface     Improve road surface       Increase safety for cyclits, horse riders, rutuners and motorists by     Improve road surface       Increase safety for cyclits, horse riders, rutuners and motorists by     Improve road surface       Increase safety for cyclits, horse riders, rutuners and motorists by     Improve road surface       Increase safety for cyclits, horse riders     Improve road surface       Increase safety for cyclits, horse riders     Improve road surface       Increase safety for cyclits, horse riders     Improve road surface       Ind corners     Improve road surface       Install speed burners and non-structures     Improve road surface       Install speed burners and non-structures     Improve road surface       Install speed burners and entiterers     Improve road surface       Install speed burners at entrance to Makara     Improve road surface </td <td>Improve safety for cyclists and motorists</td> <td> </td>	Improve safety for cyclists and motorists	 
and repairing curbs, ruts, drainage, under cutting of road, crumbling road shoulders cutting of road, crumbling road shoulders clearing of gips Improve road surface Increase safety for cyclists, horse riders, runners and motorists by creating a cycle lane - creating a cycle lane - creating a cycle lane - creating a cycle lane - establishty narrow spots and blind corners - estricting proper passing bays - improving poor sightines - estricting cyclists to one abreast - restricting cyclists to one abreast - restricting cyclists, horse riders - safe berms for cyclists, horse riders - safe berms of corners - safe berms of corners - safe berms of corners - safe berms of corners - safe berms of corne	meeting oncoming traffic by redesigning	
cutting of read, crumbling road shoulders        Better maintenance of drains and faster        Clearing of slips        Improve road surface        Increase astery for cyclists, horse riders, runners astery for cyclists, horse riders, runners and motorists by and blind corners       • creating a cycle lane        • establishing proper passing bays       • unden particularly narrow spots and blind corners       • interval sorter       • establishing proper passing bays       • creating a cycle lane       • establishing proper passing bays       • creating a cycle lane       • establishing proper passing bays       • creating a cycle lane       • establishing proper passing bays       • creating a cycle lane       • establishing proper passing bays       • establishing proper passing bays       • restricture       • establishing proper passing bays       • establishing proper passing ba	and repairing curbs, ruts, drainage, under	
Better maintenance of drains and faster       Eclearing of slips       Eclearing of slips         Improve road surface       Improve road surface       Eclearing of slips         Improve road surface       Increase safety for cyclists, horse riders, trunners and motiotists by       Eclearing of slips         Increase safety for cyclists, horse riders, trunners and motiotists by       Eclearing of slips       Eclearing of slips         Increase safety for cyclists, horse riders       Eclearing of slips       Eclearing of slips         Increase safety for cyclists, horse riders       Eclearing of slips       Eclearing of slips         Increase safety for cyclists, horse riders       Eclearing a riding lane in Makara and Takarua Gorge       Eclearing a riding lane in Makara and Takarua Gorge         Install speed bumps at entrance to Makara       Bearts for cyclists, horse riders       Eclearing a riding lane in to strees;         Install speed bumps at entrance to Makara       Evence for the strees;       Evence for the strees;	cutting of road, crumbling road shoulders	
clearing of Slips     clearing of Slips       Improve road surface     motorists       Improve road surface     motorists       Increase safety for cyclists, horse riders, runners and motorists by     motorists by       - creating a cycle lane     establishing proper passing bays       - widen particularly narrow spots and blind cormers     motorists by       - widen particularly narrow spots and blind cormers     motorists by       - stablishing proper passing bays     establishing roper passing bays       - widen particularly narrow spots and blind cormers     motorists by       - widen particularly narrow spots and blind cormers     establishing roper passing bays       - stablishing proper passing bays     establishing roper passing bays       - stablishing corners     establishing corners       - staft and corners     establishing corners       - safe berms for cyclists, horse riders     establishing corners       - safe berms for cyclists, horse riders     established burnpa are thrance to Makara       Beach settlement and on Estuary Street; renove judder bars on Sth Karori Rd     established burnpa are thrance to Makara	Better maintenance of drains and faster	 
Improve road surface         Improve road surface           Increase safety for cyclists, horse riders, runners and motorists by         Improve road surface           - creating a cycle lane         =           - establishing proper passing bays         =           - widen particularly narrow spots and blind corners         =           - improving proor sightlines         =           - establishing proper passing bays         =           - establishing proper passing bays         =           - establishing proper passing bays         =           - improving proor sightlines         =           - improving poor sightlines         =           - improving poor sightlines         =           - estating a riding lane in Makara and Takarua Gorge         =           - safe unders on bilind corners         =           - safe bumps at entrance to Makara         =           - for settlement and on Estuary Street;         =           - endowe judder bars on Sth Karori Rd         =	clearing of slips	T
Increase safety for cyclists, horse riders, runners and motorists by <ul> <li>creating a cycle lane</li> <li>establishing proper passing bays</li> <li>widen particularly narrow spots and bilnd corners</li> <li>improving poor sightlines</li> <li>improving poor sightlines</li> <li>restricting cyclists to one abreast</li> <li>creating a riding lane in Makara and Takarua Gorge</li> <li>safe dumps at entrance to Makara</li> <li>Install speed bumps at entrance to Makara</li> <li>Beach settlement and on Estuary Street;</li> <li>temove judder bars on Sth Karori Rd</li> </ul>	Improve road surface	
runners and motorists by         - creating a cycle lane         - establishing proper passing bays         - widen particularly narrow spots and blind corners         - widen particularly narrow spots and blind corners         - improving poor sightlines         - restricting cyclists to one abreast         - creating a riding lane in Makara and Takarua Gorge         - safe berms for cyclists, horse riders         and runners on blind corners         Install speed bumps at entrance to Makara         Beach settlement and on Estuary Street;         remove judder bars on Sth Karori Rd	Increase safety for cyclists, horse riders,	 
<ul> <li>creating a cycle lane</li> <li>establishing proper passing bays</li> <li>widen particularly narrow spots and blind corners</li> <li>widen particularly narrow spots and blind corners</li> <li>improving poor sightlines</li> <li>improving poor sightlines</li> <li>improving poor sightlines</li> <li>restricting cyclists to one abreast</li> <li>creating a riding lane in Makara and Takarua Gorge</li> <li>safe berms for cyclists, horse riders and runners on blind corners</li> <li>Install speed bumps at entrance to Makara</li> <li>Beach settlement and on Estuary Street;</li> <li>remove judder bars on Sth Karori Rd</li> </ul>	runners and motorists by	
<ul> <li>establishing proper passing bays</li> <li>widen particularly narrow spots and blind corners</li> <li>widen particularly narrow spots and blind corners</li> <li>improving poor sightlines</li> <li>improving poor sightlines</li> <li>restricting cyclists to one abreast</li> <li>restricting cyclists, horse riders</li> <li>and runners on blind corners</li> <li>Install speed bumps at entrance to Makara</li> <li>Beach settlement and on Estuary Street;</li> <li>remove judder bars on Sth Karori Rd</li> </ul>	- creating a cycle lane	 
<ul> <li>widen particularly narrow spots and blind corners</li> <li>improving poor sightlines</li> <li>improving poor sightlines</li> <li>restricting cyclists to one abreast</li> <li>creating a riding lane in Makara and Takarua Gorge</li> <li>safe berms for cyclists, horse riders and runners on blind corners</li> <li>Install speed bumps at entrance to Makara</li> <li>Beach settlement and on Estuary Street;</li> <li>remove judder bars on Sth Karori Rd</li> </ul>	- establishing proper passing bays	
blind corners         - improving poor sightlines         - restricting cyclists to one abreast         - restricting cyclists to one abreast         - creating a riding lane in Makara and Takarua Gorge         - safe berms for cyclists, horse riders and runners on blind corners         Install speed bumps at entrance to Makara Beach settlement and on Estuary Street; remove judder bars on Sth Karori Rd	<ul> <li>widen particularly narrow spots and</li> </ul>	
<ul> <li>improving poor sightlines</li> <li>restricting cyclists to one abreast</li> <li>restricting cyclists to one abreast</li> <li>creating a riding lane in Makara and Takarua Gorge</li> <li>safe berms for cyclists, horse riders and runners on blind corners</li> <li>Install speed bumps at entrance to Makara</li> <li>Beach settlement and on Estuary Street;</li> <li>remove judder bars on Sth Karori Rd</li> </ul>	blind corners	
<ul> <li>restricting cyclists to one abreast</li> <li>creating a riding lane in Makara and Takarua Gorge</li> <li>safe berms for cyclists, horse riders and runners on blind corners</li> <li>Install speed bumps at entrance to Makara Beach settlement and on Estuary Street;</li> <li>remove judder bars on Sth Karori Rd</li> </ul>		 
<ul> <li>creating a riding lane in Makara and Takarua Gorge</li> <li>safe berms for cyclists, horse riders and runners on blind corners</li> <li>Install speed bumps at entrance to Makara Beach settlement and on Estuary Street; remove judder bars on Sth Karori Rd</li> </ul>	<ul> <li>restricting cyclists to one abreast</li> </ul>	
Takarua Gorge       Takarua Gorge         - safe berms for cyclists, horse riders       -         and runners on blind corners       -         Install speed bumps at entrance to Makara       -         Beach settlement and on Estuary Street;       -         remove judder bars on Sth Karori Rd       -	- creating a riding lane in Makara and	 
<ul> <li>safe berms for cyclists, horse riders and runners on blind corners</li> <li>Install speed bumps at entrance to Makara Beach settlement and on Estuary Street; remove judder bars on Sth Karori Rd</li> </ul>	Takarua Gorge	 
and runners on blind corners     and runners on blind corners       Install speed bumps at entrance to Makara     Beach settlement and on Estuary Street;       Reach settlement and on Stuary Street;     Emove judder bars on Sth Karori Rd		 
Install speed bumps at entrance to Makara Beach settlement and on Estuary Street; remove judder bars on Sth Karori Rd	and runners on blind corners	
Beach settlement and on Estuary Street; remove judder bars on Sth Karori Rd	Install speed bumps at entrance to Makara	 
remove judder bars on Sth Karori Rd	Beach settlement and on Estuary Street;	 
	remove judder bars on Sth Karori Rd	

S

,

ч

	*
Increase road safety by reducing speed	
limits:	 
<ul> <li>30 km around school, riding schools</li> </ul>	
and Playcentre	
- Ohariu Valley crossroad	
- South Karori Road	
<ul> <li>speed restrictions on large vehicles,</li> </ul>	
buses, trucks	
Install traffic warning signs:	
<ul> <li>Road are shared by cars, horses,</li> </ul>	
cyclists, runners and walkers	
<ul> <li>Keep left – cyclists and cars</li> </ul>	
<ul> <li>Warning roads not suitable for runners</li> </ul>	
<ul> <li>Slow drivers and cyclists pullover and</li> </ul>	
allow other traffic to pass	
Increase safety of all road users by	 
introducing some restrictions:	
<ul> <li>no long-axle vehicles</li> </ul>	
<ul> <li>no trucks over 10 tonne</li> </ul>	
- no runners	
<ul> <li>reduced speeds</li> </ul>	

ø

REPRESENTATION	
Engage with community on Board activities and	Engage with community on Board activities and keep them informed about relevant local government issues
Improve Board's transparency and	
communication to the community.	
Circulate a newsletter reporting on Board	
activities, highlighting upcoming issues and	
reporting progress on plans, projects and	
issues ( every 2 months -3/ 4 x year may	
more practical)? Hold regular public	
meetings to canvas community views	
Effectively represent the community's	
wish to retain local representation through	
a Community Board by making	
submissions in all available forums	
Have a local Councillor on Community	
Board	

~