

# **Island Bay Seawall** Copies of Submisions Received

Submissions closed 10 November 2014

Volume Two - Submissions 222 to 436

Absolutely Positively Wellington City Council Me Heke Ki Pöneke

No.	Name	Organisation	Submission Source	Page Number
1	Debbie Friel		Online	1
2	Cheree Ridder		Online	4
3	Jo Bailey		Online	7
4	Frannie Aston		Online	10
5	Elaine Rush		Email	13
6	Mark Tanner		Email	14
7	Christine Stephen		Online	15
8	lan Mccallum		Online	18
9	Daniel OConnell		Online	21
10	Amanda Berkahn		Online	24
11	Michael Stagg		Online	27
12	Ritchie Stephen		Online	30
13	Tanya Ashken		Email	33
14	Lisa Mansor		Email	34
15	Mark Ormsby		Email	35
16	Jeff Halmshaw		Email	36
17	Amelia Smith		Online	37
18	ryan tunstall		Online	40
19	Elizabeth McGill		Post	44
20	Jillian Kennemore		Post	48
21	Martin Robertson		Email	52
22	lan Apperley		Online	53
23	Andrew Cameron		Online	56
24	Susan Smith		Online	60
25	carrie carey		Online	63
26	amy Brown		Online	67
27	Phillipa Gaines		Online	70
28	Karen Skews		Email	74
29	Neil Curtis		Email	75
30	Simon Coffey		Online	77
31	Ivan Kocich		Post	81
32	Sara Hall		Post	85
33	Rene La Grange		Post	89
34	Ellen Woods Imlach		Post	93
35	Christine Swift		Post	97
36	Phil Humphries		Online	101
37	Frances Hudson		Online	105
38	Rosalia Amitrano		Post	109
39	Francesca de Gregorio		Post	113
40	Angelo Moreno		Post	117
41	Camillo Amitrano		Post	121
42	Nunzio de Gregorio		Post	125
43	Jane Byrne		Post	129
44	Doreen Hooper		Post	133
45	Joseph Cuccurullo		Post	137
46	Tony Muollo		Post	141

No.	Name	Organisation	Submission Source	Page Number
47	Imma Moreno		Post	145
48	Anna Maria Muollo		Post	149
49	Raymond Graham Thomson		Post	153
50	Peter Gordon		Post	157
51	John Robinson		Post	161
52	Sue Boyde		Post	165
53	Lori Coles		Post	169
54	Rebecca Speirs		Online	173
55	Jonathan Bhana-Thomson	NZ Heavy Haulage Associaton	Online	177
56	Keith Johnson		Email	181
57	Raj Jeram		Email	194
58	Helen Mulholland		Email	195
59	gavin mouldey	dittybox gallery	Online	196
60	Alan Tennyson		Email	199
61	Greg Spencer		Email	200
62	Beryl Skipper		Post	201
63	Maureen Gibson		Post	205
64	Malcolm McNaught		Post	209
65	Winifred (Annette) Moffat		Post	213
66	Sheila Natusch		Post	217
67	Tim Gordon		Online	218
68	Catherine Graham		Online	222
69	Kathryn Giesbers		Email	225
70	Philip O'Brien		Online	226
71	Guy MacGibbon		Online	229
72	Mark Jones		Email	232
73	Brian Cope		Post	233
74	Yvonne Curtis		Post	237
75	Mark Clapham		Post	241
76	Matt Taylor		Email	245
77	Peter Harris		Post	249
78	Francois Cuccurullo		Post	253
79	Jim Norling		Post	257
80	John Williamson		Post	261
81	Kieron Horide- Hobley		Post	265
82	tim brown		Online	269
83	Gerard Hoskins		Email	272
84	Hugh Stewart		Post	279
85	Helen HIndmarsh		Post	283
86	Sandra Kiel		Post	287
87	Gregory Jan Kiel		Post	291
88	Richard Hamilton-Williams		Post	295
89	Margot Boock		Post	299
90	Megan Teusse		Post	303
91	Jocelyn Chalmers		Post	307
92	helen dobson		Online	311

No.	Name	Organisation	Submission Source	Page Number
93	Mike Loughran		Post	314
94	Fulvio Dapas		Post	318
95	Patrick & Rosemary O'Neill		Post	322
96	Anthony Dapas		Post	326
97	Vera Dapas		Post	330
98	Simone Brooker		Post	334
99	Charlotte Dapas		Post	338
100	Sarah Millington		Online	342
101	Hannah smith		Online	346
102	Brian smith		Online	350
103	julia king		Online	353
104	Max Beauchamp		Online	356
105	Andrea Bosshard		Online	360
106	Shirley Hampton		Online	364
107	Karen Shuker		Online	367
108	Stephen Hill		Online	371
109	Marion Findlay		Online	375
110	Geoffrey Sweet		Email	379
111	Elaine Edwards		Email	380
112	Paul Elenio		Email	381
113	Gerardine Robinson		Post	383
114	Helen Orr		Post	387
115	Norman Willis		Post	391
116	Irene Fagan		Post	395
117	Robert Fagan		Post	399
118	Cristina van Dam		Post	403
119	Jeanette Fiona Wolfman		Post	407
120	Alison Shorland		Post	411
121	Teresa Clark		Online	415
122	Alistair Gray		Online	418
123	Kevin Jenkins		Online	422
124	William Giesbers		Online	425
125	Katherine Silvester		Online	429
126	John Wierenga		Email	432
127	Tony and Stephanie Coulman		Email	434
128	John Holden		Email	435
129	Claudine .		Email	436
130	Joan Kelk		Post	437
131	Angela Loughran		Post	441
132	Melissa Amitrano		Post	443
133	Salve Volpicelli		Post	447
134	Cataldo Mollo		Post	451
135	Mary Carr		Post	455
136	Antonio Luigi Volpicelli		Post	459
137	Mary Lewis		Post	463
137	Maria Volpicelli		Post	403

No.	Name	Organisation	Submission Source	Page Number
139	Paul Hooper		Post	471
140	Gennaro Amitrano		Post	475
141	Josephine Volpicelli		Post	479
142	Emma Amitrano		Post	483
143	Belinda Falconer		Post	487
144	Ron Craig		Post	491
145	Janet Craig		Post	495
146	Mike Fee		Post	499
147	David & Gill Ryrie		Post	503
148	Stephanie Wenman		Online	507
149	Karen Parr		Online	510
150	Paul Dalley		Online	514
151	Margaret Cook		Online	518
152	Selwyn Feary		Email	521
153	Mark Edwards		Email	522
154	Mike Arnerich		Email	523
155	David Burton		Post	524
156	Cliff Law		Post	528
157	Irene Halakas		Post	532
158	Kathleen McBride		Post	538
159	Lynne Ridout		Post	542
160	Teresa Mollo		Post	546
161	Alessandra unsworth		Post	550
162	Marina Greco		Post	554
163	Janet McDonald		Post	558
164	Angela Gregory		Post	562
165	Loredana Unsworth		Post	566
166	Tamanda Chinula		Post	570
167	Liberto Mollo		Post	574
168	Raphael Mollo		Post	578
169	Mary Logan		Post	582
170	Stephen Coppard		Online	583
171	Pippa Wisheart		Online	586
172	Paul Holmes		Online	590
173	david Mulholland		Online	593
174	Michael Stempa		Online	596
175	Louise Alliston		Online	599
176	Helen Nelson		Online	602
177	Amy Watson		Online	606
178	Bronwyn Holloway-Smith		Online	610
179	John Cortes		Email	613
180	Cav. Ginette Toscano Page		Email	614
181	Robin Page		Email	615
182	Ron Waters		Email	616
183	Trisha Aitken		Email	617
184	Cristin Jamieson		Email	618

No.	Name	Organisation	Submission Source	Page Number
185	Grant Hanan		Post	619
186	Stella Ramage		Post	623
187	Sue Haberfield		Post	627
188	Lindsay Davis		Post	631
189	Olive Stempa		Post	635
190	Brian Pugh		Post	639
191	Josephine van der donk		Post	643
192	Carolina Esposito		Post	647
193	Rachel Roberts		Post	651
194	Raffaele Esposito		Post	655
195	Lucia Esposito		Post	659
196	Vivienne Morrell		Post	663
197	James Bruce		Post	667
198	Nino Amitrano		Post	671
199	Martin Van der donk		Post	675
200	Joshua Mundell		Post	679
201	Cherie Gerrard		Post	683
202	richard medlicott		Online	687
203	Patrick Power		Online	690
204	alex hills		Online	693
205	David Mitchell		Online	699
206	Michael Hudson-Doyle		Online	703
207	Raphael Hawke		Online	709
208	Susan Jones		Online	710
209	Barrie Hutton	Private Island bay resident	Online	713
210	Lara Tolich		Online	717
211	Peter Russell		Online	721
212	Elaine Langton		Online	724
213	Benedict Taylor		Online	728
214	Kris Ericksen		Online	731
215	Denyse Cortes		Email	735
216	Josephine Muollo		Email	736
217	Geoff Procter	Wellington Free Ambulance	Email	740
218	Karen Hofman-Body		Email	741
219	Maria Elenio		Email	743
220	Matt Perkins		Email	744
221	Laura McKim	Greater Wellington Regional Council	Email	745
222	Rachael Findlay		Email	753
223	Rob Meredith		Email	754
224	Phil Reed		Email	755
225	Stan Wheatley		Email	756
226	Theresa Elenio		Email	757
227	Catharine Underwood		Email	758
228	Jeff Dilks		Post	759
229	Pauline Dear		Post	763
230	Dion Basile		Post	767

No.	Name	Organisation	Submission Source	Page Number
231	Louis Scoble Donna Yule		Email	771
232	Jared Mullen		Post	775
233	Graeme Williamson		Post	779
234	Maureen Cope		Post	783
235	Lynette Jamieson		Post	787
236	Brett McKay		Post	791
237	Alison Boyd		Post	796
238	Lester Litchfield		Online	800
239	Maria Poynter		Online	804
240	Louise Greco		Online	808
241	Maria van der Meel	The City is Ours	Online	813
242	Nic Gibbens		Online	817
243	Michael Reddell		Online	821
244	Eva Mengwasser		Online	825
245	Russell Kelly		Online	829
246	Bernhardt Schiftner		Online	833
247	Caitlin Cherry		Online	836
248	Jo Guard		Online	839
249	Michelle Pawson		Online	843
250	Timon Wilkinson		Online	847
251	Caroline Easting		Online	850
252	Cameron Smith		Online	853
253	Sienna Kelly		Online	856
254	Mike Frew		Online	860
255	Kate Hanan		Online	864
256	steve unwin		Online	868
257	Jenny Visser		Online	871
258	Ned Hardie-Boys		Online	875
259	Christine Stockum		Online	879
260	Shirley Tarrant		Online	883
261	Marama Findlay		Online	887
262	Mark Lindsay		Online	891
263	Matt Paterson		Online	895
264	Alice Domett Doyle		Online	899
265	Sam Donald		Online	902
266	Richard Walker		Online	905
267	Perry Davy		Online	909
268	Lorinda Kelly		Online	913
269	Tessa Coppard		Online	917
270	Sarb Johal		Online	921
271	Marnie Woodd		Online	924
272	Michelle McGillivray		Online	928
273	Ben White		Online	931
274	Ralph Wilkinson		Online	934
275	Dianne Hendey		Online	938
276	Amy Bowan		Online	942

No.	Name	Organisation	Submission Source	Page Number
277	Fiona Cockerill-Ghanem		Online	945
278	Ritch Wood		Online	949
279	Rachael Bell		Online	953
280	Steffen Sorensen		Online	957
281	Lars Mathiasen		Online	961
282	Matt Sharpe		Online	969
283	Guy Short		Online	973
284	Juliet Sorensen		Online	977
285	Robyn Green		Online	981
286	Brian Peters		Post	985
287	Alison Stewart		Online	989
288	Anton Natoli		Post	993
289	Cam Leslie		Online	997
290	Sam Rye		Online	1001
291	Brighid Jamieson		Online	1005
292	Jay Anderson		Online	1009
293	Liz Springford		Online	1012
294			Online	1012
295	Adrian Glen		Online	1020
296	jane clink		Online	1024
297	Tina Hakaraia		Post	1028
298	Antonio De Gregorio		Post	1032
299	Giuseppe Greco		Post	1036
300	Alistair Hogg		Post	1040
301	Jonathan Basile		Post	1044
302	Maria-Rosa Basile		Post	1048
303	Guisseppe Natoli		Post	1052
304	James McBride		Post	1056
305	Steve Scott		Post	1060
306	Peter Dear		Post	1064
307	Lisa De Gregorio		Post	1068
308	Jocelyn Wilson		Post	1072
309	, Ravji Sukhi		Post	1072
310	Terryn Natoli-Rogers		Post	1078
311	Barbara Fill		Online	1070
312	Darlene Natoli		Post	1086
313	Dan Wilkinson		Online	1090
314	Reina Solomon	Te Runanga o Toa Rangatira Inc	Online	1090
315	yanos fill-dryden	5 5 5 5 5	Online	1095
316	Marie Barnao Loughnan		Email	1100
317	Gavin Peacock		Post	1100
318	Tony Corlett		Email	1102
319	Lesley Bailey		Post	1100
320	Murray Shearer		Post	1107
323	Graeme Crawley		Email	1112
322	Robert Nawalowalo		Post	1117

No.	Name	Organisation	Submission Source	Page Number
323	Mike Frew		Email	1121
324	Chris Gray		Email	1125
325	Helen Scobie		Email	1126
326	Peta Hird		Email	1128
327	John Wilson		Post	1130
328	Sarah Bicknell		Email	1134
329	Rose Nawalowalo		Post	1135
330	John Green		Post	1137
331	Frith Williams		Email	1141
332	Ann Smith		Email	1142
333	Lisa Haywood		Post	1143
334	Shayne Storey		Email	1147
335	Therese Bartlett		Post	1148
336	Ngahoro Nuku		Post	1152
337	Frances DeGregorio		Email	1156
338	John McArthur		Post	1159
339	Rosemary David		Post	1163
340	Marcel Thomson		Post	1166
341	Josephine Beavis		Email	1170
342	Terry Collins		Post	1171
343	Keith Robinson		Email	1175
344	Raffaele Muollo		Post	1179
345	Gordon Mehlhopt		Post	1183
346	Antoinette Muollo-Aharoni		Post	1187
347	Keryn Marie Johnston-Dixon		Post	1191
348	Raffaele De Gregorio		Post	1195
349	Giovanni Basile		Post	1199
350	Margaret Basile		Post	1203
351	Alastair Smith	Great Harbour Way/ Te Aranul o Poneke	Email	1207
352	Jean Betts		Email	1208
353	Dion Russell		Post	1209
354	Phil McGregor		Post	1213
355	Lisa Falleni		Post	1217
356	Stan Szalkowski		Post	1221
357	Douglas Van Boheemen		Post	1225
358	Jill O'Brien		Post	1229
359	Ray Tuffin		Post	1233
360	Geoff Tomlin		Post	1237
361	Demetra De Gregorio		Post	1241
362	Demetra De Gregorio		Post	1241
363	Sara Filoche		Post	1245
364	Grant Shearer		Post	1249
365	Luisa Ruocco		Post	1253
366	Daniel Neely		Post	1257
367	Kristina Muollo		Post	1261
368	Cynthia Coomber		Post	1265

No.	Name	Organisation	Submission Source	Page Number
369	Lewis Robinson		Post	1269
370	Maureen Gordon		Post	1273
371	Michael McCormack		Email	1277
372	Lynda Griggs		Email	1278
373	Teresa Cuccurullo		Post	1279
374	Carolina Petagua		Post	1283
375	Mike Fleming		Email	1287
376	Michaela Morrison		Post	1288
377	Sebastian Klinkum	Wellington City Youth Council	Email	1292
378	Sarena Syphers		Email	1294
379	Joe Bleakley		Email	1295
380	Andrew Potter		Post	1299
381	Christine Potter		Post	1303
382	Rosalind Moore		Post	1307
383	Paula Muollo		Post	1311
384	Anthonio Muollo		Post	1315
385	Josephine Muollo		Post	1319
386	Lina Volpicelli		Post	1323
387	Justine Muollo		Post	1327
388	Fina Weight		Post	1331
389	Glen Wong		Email	1335
390	Maree Green		Post	1339
391	Malcolm Moore		Email	1343
392	Hanne Jostensen		Email	1346
393	Heather & Graham Campbell		Post	1347
394	Francesca De Gregorio		Email	1351
395	Margaret Charles		Post	1352
396	Barry Charles		Post	1356
397	Tanya Drawbridge		Post	1358
398	Marus Weight		Post	1362
399	Allison Greco		Post	1366
400	Ferdinanda Petagua		Post	1370
401	David Graham		Post	1374
402	Kirsten Porteous		Post	1376
403	Room 8 Island Bay School		Post	1380
404	Matthew Aitken		Post	1394
405	Aimee Hayton		Post	1398
406	Ferruccio Baldas		Post	1402
407	Melanie Baldas		Post	1406
408	John Harrison		Post	1410
409	Annette McCann		Post	1414
410	John McCann		Post	1418
411	Carmela Morrison		Post	1410
412	Elisa Morrison		Post	1426
413	Heather Campbell		Post	1420
414	Anne-Maree Michael		Post	1430

No.	Name	Organisation	Submission Source	Page Number
415	Gaetanina Cuccurullo		Post	1436
416	Clare McLaughlin		Post	1440
417	Mariano Greco		Post	1444
418	Rona Aitken		Post	1448
419	Alyson McRae		Post	1452
420	Elizabeth Nelson		Post	1456
421	Steven Ho		Post	1460
422	Gemma Crouch-Gatehouse		Post	1466
423	Sue Allan		Post	1470
424	Ifor Owen		Post	1474
425	Keith Allan		Post	1478
426	John James		Post	1482
427	Aaron Davison		Post	1486
428	Joan Clark		Post	1490
429	Bruce Packer		Post	1494
430	Moray Bevan		Post	1498
431	Bruce & Edith Diggle		Post	1502
432	Jeff Halmshaw		Post	1506
433	Malcolm Watson		Post	1507
434	Gerard Bellam		Post	1511
435	Clare O'Brien		Post	1515
436	Sonya Cameron		Online	1519

From:	Rachael.Findlay <rachael.findlay@tekura.school.nz></rachael.findlay@tekura.school.nz>
Sent:	Wednesday, 5 November 2014 1:28 p.m.
То:	BUS: Policy Submission
Subject:	Re Island Bay Seawall Submission

Hi there WCC people

As a lifelong resident of Island Bay, I'd like to vote for option 4 – close The Esplanade between Shorland Park and the beach. Here is an opportunity to do something innovative and exciting for future generations and a chance to show that people are more important than traffic movement. It would also give a chance to fix up the mess at the Derwent/Parade intersection (where vehicles frequently park across the footpath) and the appalling Derwent/Beach/Esplanade intersection, currently a confusing mess of concrete islands with poor visability.

Keeping the status quo or tinkering with the road alignment are cop out, short term solutions - go for Option 4 and the chance for doing something new and different.

Regards

### Rachael Findlay

Te Kura Library Te Aho o Te Kura Pounamu The Correspondence School 0800 659 988 x8502

Warning: This email contains information which is CONFIDENTIAL and may also be LEGALLY PRIVILEGED. If you are not the intended recipient you must not peruse, use, disseminate, distribute or copy this email or attachments. If you have received this in error, please notify us immediately by return email and delete this email. Thank you.

Scanned by MailMarshal - M86 Security's comprehensive email content security solution.

# 223

# **Sharon Bennett**

From: Sent: To: rm <quercusdream@gmail.com> Wednesday, 5 November 2014 2:48 p.m. BUS: Policy Submission

Sea levels rising Don't do a chch build dunes to protect naturally Rob meredith



From:	<b>BUS: Policy Submission</b>
Subject:	RE: Option 4 or 5 please

Hello, my personal opinion is guided by the experience of being a father to my son who loves the Island Bay Park more than any other park in Wellington.

My five year-old son loves Island Bay and we often can catch the bus from Brooklyn (#29 or connect to #1) to visit. A visit to Shorland Park and its big slide is always a thrill for him and it's always felt a shame that the wonderful playground isn't intimately connected to the sea, so he can run around and work up some heat then skip across to the beach for a cooling dip.

There isn't really another place in Wellington that can have a great, well-developed open grassy playground directly connected to a sandy, sheltered (for the most part) beach within easy reach of public transport. It could be Wellington's little version of the North Shore's Long Bay.

Connecting the park to the beach will provide a wonderful asset to the area, and to the city as a whole. I also suggest that, in my opinion, have such an attractive asset in the location will encourage more people to visit and boost the local economy with cafes and light retail (beach wear, crafts etc). To me, the equation doesn't stack up: providing hours of safe enjoyment for families with a beach-park paradise, or saving a few seconds of journey time for those who are zooming through.

I humbly submit my preference for Option 4 as top preference, option 5 second.

Many thanks, Phil

From: Sent: To: Stan Wheatley <stanleyjw@xtra.co.nz> Thursday, 6 November 2014 4:37 p.m. BUS: Policy Submission

Please return the wall to it's original condition.

S J Wheatley 67 Eden St. Island Bay

From:	Teresa Elenio <teresaliberata@gmail.com></teresaliberata@gmail.com>
Sent:	Friday, 7 November 2014 8:42 a.m.
То:	BUS: Policy Submission
Subject:	Submission on the beach wall

My name is Teresa Elenio and I have lived in Island Bay for 27/ years, all of my life. I care deeply about preserving the best things of Island Bay and one of those is our beach wall. An 80-metre section of the wall was demolished by the sea and wind during a southerly storm last year and so far nothing has been done to replace it. Now the council is considering replacing the wall with sand dunes and possibly cutting off the road, The Esplanade at Reef Street or at Brighton Street. I am totally opposed to these options for the following reasons:

1. Heritage. The beach wall has been part of our suburb's landscape for more than 70 years and has remained standing through many storms and despite the council's lack of maintenance on the wall. We have leaned on it, sat on it and used as a vantage point for looking over our bay, the fishing boats and beyond. My grandparents did that in the 1950s and my parents have done so since. It is a gathering place for locals and is used to its maximum effect during events such as the blessing of the Island Bay fishing fleet and the Big Dig. The road is also part of our Wellington heritage - it is part of a coastal road that skirts the sea and the city from Oriental Bay to Owhiro Bay. This would be lost by cutting the road.

2. It won't work. The sand dunes will take more than five years to develop, we are told, and yet we know that, just as has occurred in other localities, the prevailing winds in both directions and the rising sea and natural erosion will eat away at the dunes to the point they will be a waste of money. You can expect people living in Reef Street, the Esplanade, Brighton Street and other nearby streets to be complaining of the kilos of sand in their front or back yards as occurs at Lyall Bay.

3. Traffic/parking. Cutting the Esplanade to allow the sand dunes to "meet" Shorland Park will force traffic to use the narrow nearby residential streets - Trent, Brighton and lower Derwent Streets and, in particular, heavy vehicles heading for the Happy Valley tip will have to wend their way through those same streets or, worse, use the other access, Severn Street, a steep and dangerous road.

Please accept this as a submission in favour of retaining and replacing the beach wall - we do not want it to be removed for sand dunes and we do not want the Esplanade cut off.

Teresa Elenio 021 02546918

From:	Katie Underwood <kt@danzat.co.nz></kt@danzat.co.nz>
Sent:	Saturday, 8 November 2014 11:57 a.m.
То:	BUS: Policy Submission
Subject:	Island Bay seawall

Greetings

In the past I have been to Shoreland Park to play with the kids. I love eating fish and ships on the sea wall – that must still be available whatever option is chosen.

I don't have any really strong views one way or another but for the following comments:

Option 1: I have no problem with restoring it the way it was but this is an opportunity. As long as the seawall is replaced with like, then this is fine.

Option 2: Not sure what this will provide that is much different. Won't the sand just be washed away in the next storm?

Option 3: this is my preferred option. It makes the beach bigger (so the beach can be more natural i.e. seaweed and other storm detritus). While leaving the ability to cycle around. Yes, it makes shorland park smaller and takes some of the dog exercise area but there must be other spaces available or areas there for the doggies.

Option 4: This is not acceptable to me. There are a lot of cyclists that use the south coast as a fantastic circuit for pleasure and training. To block off the road, just leaves cyclists open to more intersections having to cycle around. Having a cycle route mingled in with walkers and dogs and children is also not a good idea. It also reduces the viewing options for the South Coast drive i.e. from Evans bay via shelly bay and right around the coast.

Thanks for the opportunity to comment.

Regards

**Catharine Underwood** 027 248 2061 04 894 3717 <u>kt@danzat.co.nz</u>

# Island Bay Seawall: SUBMISSION FORM

228

ŝ

Section one – your details				
We are keen to get your views on the options for the Island Bay sea	wall.			
You can have your say by:				
<ul> <li>submitting online at Wellington.govt.nz</li> </ul>	• phoning us on 499 4444.			
<ul> <li>emailing a submission to islandbayseawall@wcc.govt.nz</li> </ul>	Submissions close at 5pm, Monday 10 November 2014.			
<ul> <li>completing this form and posting it using the FreePost form at the back of this booklet</li> </ul>				
• Enter your name and contact details	<i>,</i>			
Mr Mrs Ms Miss Dr				
First name*	Last name			
Jeff	Dilks			
Street address*				
62 Southgate Rd.	`			
Phone/mobile Email				
0210766720				
• Mandatory fields				
l am making a submission 🛛 📝 As an individual 📄 On beha	lf of an organisation			
Name of organisation				
Number of people whose views are represented by this submission:				
How have you gathered these people's views?				
Please let us know if you would like to make an oral submission. Dates and time for this to be confirmed. 🗌 Yes 🗹 No				
Disclaimer: all submissions [including name and contact details] are publicised and made available to elected members and the public. Personal information will be used for the administration of the consultation process. All information will be held by Wellington City Council, Wakefield Street and submitters have the right to				
access and correct personal information.				
Section two - questions				
The Council has identified five options to resolve the damage to the option below:	Island Bay Seawall. Please indicate how you feel about each			
	Strongly Strongly agree disagree			
Option 1	$\begin{pmatrix} 2 \\ 2 \\ 3 \\ 4 \\ 5 \\ \end{pmatrix}$			
Option 2				
Option 3				
Option 4				
Option 5	1 2 3 4 (5)			
	······································			

Do you have any feedback or comments on the five options that have been identified?

(\*please indicate which option you are referring to)

.

.

Do you have a preferred option and can you tell us more about why you chose your preferred option?

What are the things that are important to you in making your decision?

Do you have any alternative ideas about how to manage long-term coastal hazards in the area of the Island Bay Esplanade between Brighton Street and the southern end of Shorland Park?

.

=

Do you hav	e any other	comments you	would like	to make?
------------	-------------	--------------	------------	----------

1st fold here - fasten here once folded

¢

.

# Thank you for your comments. Please return this submission form by 10 November 2014.

2nd fold here

FreePost Authority Number 2199

Absolutely Positively Wellington City Council Me Heke Ki Pôneke

> FreePost Island Bay Seawall (COPO01) Wellington City Council PO Box 2199 Wellington 6140



# Island Bay Seawall: SUBMISSION FORM

Section one - your details	
We are keen to get your views on the options for the Island Bay seawall.	
<ul> <li>You can have your say by:</li> <li>submitting online at Wellington.govt.nz</li> <li>emailing a submission to islandbayseawall@wcc.govt.nz</li> <li>completing this form and posting it using the FreePost form at the back of this booklet</li> <li>Submission to islandbayseawall@wcc.govt.nz</li> </ul>	
Enter your name and contact details	
Mr Mrs Ms Miss Dr   First name*   Last name   Pauline Colly)   Street address*   4 30 Auon St, Falad Bay, We   Phone/mobile   Email   021 105   * Mandatory fields   I am making a submission   As an individual   On behalf of an organisation   Name of organisation   How have you gathered these people's views?	211-gron gstot. co. nz
Please let us know if you would like to make an oral submission. Dates and time for this to be confi Disclaimer: all submissions [including name and contact details] are publicised and made available to elected members used for the administration of the consultation process. All information will be held by Wellington City Council, Wakefie access and correct personal information. Section two – questions The Council has identified five options to resolve the damage to the Island Bay Seawall. Please indi option below: Strongly agree	and the public. Personal information will be eld Street and submitters have the right to
Option 1 (, 1) 2	2 3 4 5
Option 2 1 2	2 3 4 5
Option 3 1 2	2 3 4 5
Option 4 1 2	2 3 4 5
Option 5 1 2	2 3 4 (5)

229

Do you have any feedback or comments on the five options that have been identified?

(\*please indicate which option you are referring to)

Ophon: 1 = The seawall has been there for Tsyears + one storm has taken a slice out of it. You could replace the wall as it is I will todays engineering Shills the next wall would last for everever who knows! I walk around that area a lot + its a place I love to be, the wall adds protection from the wind, sea + 1 justhink some things should be left the Way they are, when do we always have to change something that works well a an over reaction to one storm! Option 4 + 5 = his a rate poper l'abject to these two options as the cost Would be inlimited or the rate pagers who live in these streets would be adversing affected, the value of their homes etc & why they brought there is he first place would be taken away from them. These two options should not be options.

Do you have a preferred option and can you tell us more about why you chose your preferred option?

What are the things that are important to you in making your decision?

see Section two. Option one is m preffered option.

Do you have any alternative ideas about how to manage long-term coastal hazards in the area of the Island Bay Esplanade between Brighton Street and the southern end of Shorland Park?

No alterative idea, we wont be here in Kyears etc so that's for the next gesteration to decide, we should sub foor ahead to the next 30-50 years who knows what me weather tworld will be like.

Do you have any other comments you would like to make?

No Except he Concil needs to realise Rate Pagers pag rates for them to take cere of basics, lets not start Empire Building

1st fold here - fasten here once folded

# Thank you for your comments. Please return this submission form by 10 November 2014.

2nd fold here

FreePost Authority Number 2199

Absolutely Positively Wellington City Council Me Heke Ki Põneke Free 🕑

FreePost Island Bay Seawall (COP001) Wellington City Council PO Box 2199 Wellington 6140

# 

# Island Bay Seawall: SUBMISSION FORM

Section one – your details We are keen to get your views on the options for the Island Bay seawall.				
You can have your say by: <ul> <li>submitting online at Wellington.govt.nz</li> <li>phoning us or</li> </ul>	1 499 4444			
<ul> <li>submitting online at Wellington.govt.nz</li> <li>emailing a submission to islandbayseawall@wcc.govt.nz</li> <li>Submissions close</li> </ul>		iday 10 Nove	mher 2014.	
<ul> <li>completing this form and posting it using the FreePost form at</li> </ul>	e at opin, mor			
the back of this booklet				
Enter your name and contact details			가는 것 것 것 같 것 것 것 것	
Mr Mrs Ms Miss Dr				
First name* Last name				
Dion Basile	"»			
Street address*				
335 The Parade Island Bay				
Phone/mobile Email ->				
* Mandatory fields				
l am making a submission 🛛 As an individual 🗌 On behalf of an organisatio	Π			
Name of organisation				
Number of people whose views are represented by this submission:				
How have you gathered these people's views?				
Please let us know if you would like to make an oral submission. Dates and time for thi	s to be confirm	ned. 🗌 Y	es 🗌 N	10
Disclaimer: all submissions [including name and contact details] are publicised and made available to ele used for the administration of the consultation process. All information will be held by Wellington City Co	tted members and	d the public. Per Street and subm	sonal informat	ion will be
used for the administration of the consultation process. All information will be need by wellington city Co access and correct personal information.	JUIICIL, WAREHEID			inght to
Section two - questions				
The Council has identified five options to resolve the damage to the Island Bay Seawall	Please indica	te how you fe	el ahout es	ch
option below:		to non you re		
Stro	ngly ee			Strongly disagree
dyi				
Option 1	) 2	3	4	5
	<u>~</u>	3 3	4	5 5
Option 1	٢			_
Option 1 (1) Option 2 1	2	3	4	5

Do you have any feedback or comments on the five options that have been identified?

(\*please indicate which option you are referring to)

Closing that part of the Esplanade means all the traffic has be go through the south end of the Parade and through Reel St. That intersection is already dangerous as it is narrow and the trees and bushes from the parts make it blind. The track the If you are joining the Parade from Reef SI you have to stop halfway across the road to see if any cars are coming from the left. So with more cars and trucks coming from that way an accident is validing happen. łs

Do you have any Brighton Street	alternative ideas and the southern (	about how to mana and of Shorland Par	ige long-term co k?	oastal hazards in th	e area of the Island B	ay Esplanade between
		Stionger		valls.		
	4 A · · ·	а	· · · · ».			
· 		· · · · ·				

230

Section two - questions (continued)

Do you have a preferred option and can you tell us more about why you chose your preferred option?

What are the things that are important to you in making your decision?

Do you have any other comments you would like to make? you want to make it safer and easier for people to from the park to the beach you could always build ľ 90 Some sort of pedestrian bridge going from the park to the beach. Obviously you will have to have some sort of caver over the bridge so kids don't drop things on cars going underni Obvioush underneal. The

230

#### 1st fold here - fasten here once folded

# Thank you for your comments. Please return this submission form by 10 November 2014.

2nd fold here CARRIED BY NEW ZEALAND POST 610-13 FreePost Authority Number 21 99 >>> GOT A QUESTION? VE Absolutely Positively Wellington City Council Me Heke Ki Põneke FreePost Island Bay Seawall (COP001) Wellington City Council PO Box 21 99 Wellington 6140

# We select option 1:status quo

# Section two

Do You have any feedback or comments on the five options that have been identified

- We can see no advantages in moving the seawall only disadvantages including loss of history, access, traffic, high cost and higher ongoing maintenance costs for other the options. Nearly all of the options except for Option 1 state there will be increased sand problems onto the park, footpath, road and could also affect The Marine Reserve.
- The seawall has stood for over 70 years with little or no maintenance. It with stood the Wahine storm when many other more substantial structures failed.
- In The Council's Report "Dune Restoration plan 2009", which refers to The South Coast Management plan it states **"The heritage seawall will be maintained and protected**". The ongoing management of Island Bay must be in accordance with the South Coast Management Plan (2002). Yet little has been done to the seawall to maintain and protect it.
- All ages like and use the seawall as it is, and the way the generations use it has not changed since it was built nor is it likely too. Very young like to walk on top hand held by parent, a bit older like to jump off it. Teenagers and others like to sit on it. Next age group leans on it. Some put their lunch and drinks on it, you can't do this on a pile of sand. Others park beside it to admire the view with vehicles slightly protected from southerlies by the seawall. Those on the beach can sit up close to the seawall and are protected from the northerlies.
- Various statements in Tonkin & Taylor's (T &T') report state "the beach is relatively stable in its present form with no long term erosion. It has not changed much over the years and is protected by Taputeranga Island. The road and seawall are constructed near the back of the active beach and so are not frequently exposed to coastal processes". Also stated is "the wall generally limits overtopping until a section failed. The damage done to the footpath and road was due to the collapse of a section of the wall in a severe storm in June 2013". If the wall had been maintained it is extremely unlikely it would have collapsed as other sections did not.
- It is a seawall and that is its purpose to protect the road and nearby houses from sea and sand, but for the community it also has many other uses above.

#### **PROPOSAL TO BLOCK OFF ROADS (TRAFFIC PROBLEMS)**

Any option (4 & 5) that involves blocking The Esplanade and diverting traffic down either Reef St or Trent St has no advantages only disadvantages. It will cause major traffic build up and residential streets not use to much traffic will all of a sudden have a tremendous increase this includes numerous heavy vehicles. The seaward end of The Parade where it meets The Esplanade is much too narrow to have heavy vehicles passing side by side. There is a steep bank on one side of this section of The Parade and on the other side houses built practically to the footpath, it is not possible to widen it. There is also the concern if the bank comes down a major exit out of Island Bay will be blocked. It is highly likely a large increase in vehicle accidents will occur if any of the options to close The Esplanade and re-route traffic down Reef or Trent Streets is selected.



1) Reef St - having all traffic diverted up here will see:(option 4)

- All buses at terminus trying to do U turns in front of constant stream of traffic.
- Angle parks by Shorland Park- vehicles trying to reverse into traffic.
- All heavy/wide vehicles previously kept away from built up residential areas by travelling on The Esplanade would instead travel up Reef St before joining The Parade. This street already has the buses but the additional heavy vehicles would travel directly pass the whole length of the park on its longest boundary; and for those vehicles wanting to head to Owhiro Bay and the landfills would mean passing beside another park boundary as they turn left, and as mentioned above, down the extremely narrow section of The Parade before they meet The Esplanade.

2) Trent St having all traffic diverted up here will see: (option 5

- This street is much narrower than Reef St or The Parade with cars parked either side it is doubtful it could handle numerous heavy and wide vehicle every day.
- Using Trent St for all traffic will mean the intersection with The Parade will become a major bottleneck. All traffic coming out of Trent St will have to give way to the increased through traffic travelling up and down The Parade especially from the seaward end of The Parade where it meets up with The Esplanade.
- There are numerous utility wires stretching across Trent St many are quite low, these would all have to be raised to accommodate the high sided vehicles that would have to use this street.

#### **ROAD CLOSURES IN EMERGENCIES**

Closing any roads has major implications for any disasters or emergencies. The more roads into and out of a suburb the better.

If the bank (as mentioned in above) at the narrow section of The Parade comes down that is the exit gone for a large section of the community and will significantly slow down response time by emergency vehicles. The only way in and out for houses on The Esplanade after this section will be via Owhiro Bay. Other alternatives to get to this section of The Esplanade would mean travel by foot from Reef St or Trent St where it meets The Esplanade and then by foot along the beach. This includes any rescues in the sea surrounding this part of the bay.

### Feedback on individual options

#### Option 2 Fix Wall and add sand to the beach.

T & T states, while additional sand is only required along 80-100m section in middle of the beach, the curved alignment of the whole beach will require the entire beach to be extended, thus making it a relatively high costly option. If replenishment not done (frequency not stated), by 2065 it will look as it does now. Storm water outfalls may have to be extended. Increases the incidence of wind-blown sand and sand level against the seawall. Extra sand may have adverse effects on ecology within the Taputeranga Marine Reserve.

With this option the imported sand will either be washed or blown away and have to be continuously replaced at unstated costs and frequency. If the sand is not replenished apart from reverting back to what it is now there is extra costs stated for raising the crest of the wall if the replenishment does not work. There is also the costs of extending the storm water pipes, and possible ecological damage to the marine reserve from excess imported sand.

This is option is a waste of money that will require continuing upkeep and costs

## Option 3 Increase the size of the beach (Relocate wall to stable beach platform)

T & T base some of their assumptions on the height of what they think is naturally occurring dunes and tussock, these were mostly man made during the Dune restoration. Anything based on this observation cannot really be used as it was not naturally created.

Moving the Seawall and Road inland involves taking some of Shorland Park and the reserve park opposite (2200m<sup>3</sup>), and some of the angled parks in Reef St also go. This would be to the 2065 alignment, but if it was moved back to the 2115 alignment and full road and footpath width maintained then there would be impact on private properties.

T & T also state the "Increased dry beach width may increase incidence of wind-blown sand and sand level against seawall, and sand on road reserve.

For this option basically wall and road moved back, we lose some of the park and have more sand blowing across road, not very advantageous.

# Option 4 Close part of The Esplanade and connect Shorland Park to the beach. (Partially Relocate and Restore Wall and Restore Sand Dunes

The Esplanade is blocked off to traffic just after Reef Street all traffic will be diverted up Reef St. Large section of seawall (adjacent to park) is removed, replaced with dunes.

- Cause traffic problems (see above pg 1)
- Sand will blow over Reef St, the footpath, and Shorland Park due to the high level of new sand and vegetated dunes (no wall for protection)
- Manhole covers in road will be covered in sand. Any utility works in this area will be extremely difficult, e.g., broken pipes (sewage, storm water, mains water, upgrades, gas, telecom).
- Wind fencing though temporary (not stated how long this could be) will block access to a large section of the beach from park.
- No allowance for cost of re-diversion of roadway and utilities

This option is totally unsuitable we have a blocked road causing traffic problems, only partial protection from windblown sand in one area and increased susceptibility to sand encroachment in another, and lose part of the park and reserve.

### Option :5 Close part of The Esplanade and the intersection between Reef St and The Esplanade and connect the beach to Shorland Park (Remove Wall & Restore Coastal Dunes)

T & T state Sand inundation may become problematic as the dune system attempts to 'roll back' over backing land. Again they refer to the height of the manmade dunes at the south end as naturally occurring.

- The Esplanade will be blocked off to traffic just past the Surf life club, all traffic will be diverted up Trent St, this will create problems for Trent St residents including traffic problems, see above (Proposal to block off roads-traffic problems).
- Same problems as above option 4 plus:
- No sea wall for peoples enjoyment
- No protection from strong cold wind for people on the pedestrian walkway/cycleway.
- As no wall the pedestrian walkway/cycleway will be subject to windblown sand from the raised dunes.
- Sand blown on both Shorland Park and the other reserve area
- Significant areas of Shorland Park (including part of the play area) and Reserve lost as will be turned into dunes.
- Temporary wind fencing will block access to beach while the dunes are being established, and sand will still blow off the dunes even when they are established.

This option is totally unsuitable there are blocked roads causing traffic problems and with no wall there is no protection from cold winds or windblown sand and increased susceptibility to sand encroachment along the whole area behind the beach. We also lose part of the park and reserve land. The way the wall has been used for generations of people will also be lost, no leaning, sitting or even walking on, no place to gather and talk.

# Conclusion

- The South Coast is rugged, sometimes it can be wild with strong winds and bracing temperatures, this is part of its appeal, people love it for what it is. It is rocks, sea spray, sand, wind, and sometimes, it is calm and warm. It is not some Mediterranean beach in a warm climate, nor should it be turned into Oriental Bay.
- The Esplanade is part of the South coast it is a major road connecting Eastern and Southern suburbs. It is the main route for majority of large vehicles from the Eastern and Southern suburbs to two landfills in Happy Valley (C & D landfill and WCC tip)
- Renowned scenic drive around whole South coast.
   Not everyone can walk or cycle to enjoy the coast if the road is closed to vehicles. Less able or very young would then miss out. In bad weather even those physically able will only want to be inside their vehicles to watch the wild seas.
- Repair the heritage seawall and leave the bay as it is.

# Submitters:

Donna Yule 5 Avon Street Island Bay email donna.y@xtra.co.nz Louis Scoble 5 Avon Street Island Bay email louis.s@xtra.co.nz



# **Island Bay Seawall: SUBMISSION FORM**

.

· · · •

Section one – your details					
We are keen to get your views on the options for the island Bay seav	vall.				
You can have your say by:					
<ul> <li>submitting online at Wellington.govt.nz</li> </ul>	phoning us on 499 4444.				
<ul> <li>emailing a submission to islandbayseawall@wcc.govt.nz</li> </ul>	Submissions close at Spm, Monday 10 November 2014.				
<ul> <li>completing this form and posting it using the FreePost form at</li> </ul>					
the back of this booklet					
Enter your name and contact details					
Mr Mrs Ms Miss Dr					
	ast name				
JARED	MULLEN				
Street address*					
368, THE PARADE, ISLAND BAD	, WELLINGTON				
Phone/mobile Email					
027 4906627 apollo_j	ay 20 hotmail.com				
* Mandatory fields					
I am making a submission Y As an individual On behal	f of an organisation				
Name of organisation					
Number of people whose views are represented by this submission:					
How have you gathered these people's views?					
Please let us know if you would like to make an oral submission. Date	s and time for this to be confirmed. 🗌 Yes 🛄 No				
Disclaimer: all submissions (including name and contact details) are publicised and r used for the administration of the consultation process. All information will be held					
access and correct personal information.	by weatington city councit, wakened street and submitters have the right to				
Section two - questions					
The Council has identified five options to resolve the damage to the Is	land Ray Seawall, Bloace indicate how you feel about each				
option below:	sand bay seawalt. Please indicate now you reet about each				
	Strongly Strongly				
	agree disagree				
Option 1					
Option 2 1 2 3 4 5					
Option 3	1 (2) 3 4 5				
Option 4	1 2 3 4 5				
Option 5	1 2 3 4 5				
	······································				

Do you have any feedback or comments on the five options that have been identified?

(\*please indicate which option you are referring to)

OPTION 1 - IS THE SIMPLEST AND CHEAPEST OPTION. IT TO LOCAL RESIDENTS IS ALSO THE LEAST DISRUPTIVE AND VISITORS WHO WISH TO USE THE PARK AND THE REACH. IT IS ALSO LIKELY TO BE COST-EFFECTIVE. ALTHOUGH REPAIR - OR EVENTUAL WALL MAY REQUIRE THE REPCACEMENT - THIS IS NOT LIKELY FOR SOME DECADES. COMBINED WITH THE LOW UP-FRONT COST, IT MEANS OPTION IS THE BEST OVERALL. THIS

- OPTION 3 IS RELATIVELY EXPENSIVE COMPARED WITH OTHER OPTIONS. HOWEVER, IT IS THE ONLY OPTION THAT: (1) PRESERVES ALL CURRENT USES OF THE AREA (PARK, ROADWAY AND BEACH); WHILE (11) PROMINE FOR THE LONNER TERM WITH A SUSTAINABLE
  - " PROVIDING FOR THE LONGER TERM WITH A SUSTAINABLE BEACH AREA <u>AND</u> THE ESSENTIAL SECURITY OF A SEA WALL.

OPTIONS 4 AND 5 COMPLETELY REMOVE AN ESSENTIAL ROADWAY ALONG THE SOUTH GAST - DIVERTING HEAVY FLOWS OF TRAFFIC THROUGH RESIDENTIAL THE EXISTING THESE OPTIONS LENGTHEN AREAS. ROLTE BETWEEN THE AIRPORT AND CITY, AND HAPPY VALLY LANDFILL - THEREBY INCREASING CARBON EMISSIONS . BOTH OF THESE OPTIONS ARE SIGNIFICANTLY MORE EXPENSIVE THAN OPTION I, BUT DO NOT HAVE ALL BENEFITS OF OPTION 3 AS OUTLINED IN OF THE (i) AND (ii) ABOVE. OPTION 5 IS NOT SUSTAINABLE IN THE CONG TERM. TONKIN AND TATLOR REPORT NOTES OUGOING WITH WIND-BLOWN SAND, DUNE ROLL-OVER AND CH RECESSION. MAINTENANCE LOSTS SEEM LIKE TOBE THE ISSUES WITH WIND-BLOWN BEACH

Do you have a preferred option and can you tell us more about why you chose your preferred option?

What are the things that are important to you in making your decision?

1 - IS MY PREFERRED OPTION. OPTION FOR A LOW UP-FRANT COST, AND MINIMAL DISRUPTION, RESIDENTS AND UISITORS CAN CONTINUE TO ENJOY THE PARK, THE BEACH ROADS FOR DECADES TO COME, THE AND Do you have any alternative ideas about how to manage long-term coastal hazards in the area of the Island Bay Esplanade between Brighton Street and the southern end of Shorland Park? OPTION 3 - SEEMS TO EFFECTIVELY MANAGE ALL LONGER TERM ISSUES WHILE PRESERVING THE AMENITY OF THE AREA, OPTION 3 PROVIDES A SUSTAINABLE BEACH AREA, LATERS FOR CURRENT AND FUTURE TRAFFIC NEEDS, PRESERVES THE PARK AND RETAINS THE SECURITY OF THE SEA WALL.

Do you have any other comments you would like to make?		
		 ]

# Thank you for your comments. Please return this submission form by 10 November 2014.

2nd fold here

FreePost Authority Number 2199

Absolutely Positively Wellington City Council Me Heke Ki Pôneke Free 🖾

FreePost Island Bay Seawall (COP001) Wellington City Council PO Box 2199 Wellington 6140

41.0

# **Island Bay Seawall: SUBMISSION FORM**

トててて

Section one - your details		1			
We are keen to get your views on the options for the Island Bay sea	awall.				
You can have your say by:					
<ul> <li>submitting online at Wellington.govt.nz</li> </ul>	<ul> <li>phoning us on 499</li> </ul>	4444.			
<ul> <li>emailing a submission to islandbayseawall@wcc.govt.nz</li> </ul>	Submissions close at 5		av 10 Nover	nher 2014	
<ul> <li>completing this form and posting it using the FreePost form at</li> </ul>		pint mone		1001 2014.	
the back of this booklet					
Enter your name and contact details					
Mr Mrs Ms Miss Dr					
First name*	Last name				
GRAEME	WILLIP	mso	N	*********	
Street address*	• • • • • • • • •				
28 CAVE ROAD HOLD	GHTON	BAY	1		
Phone/mobile Email		(		1	
3879880					
* Mandatory fields					
I am making a submission 🛛 🛛 As an individual 🗌 On beha	lf of an organisation				1
Name of organisation					
Number of people whose views are represented by this submission:					
How have you gathered these people's views?					
now have you gamered these people's views?					
Please let us know if you would like to make an oral submission. Date	es and time for this to be	confirmed	. 🗌 Yes		0
<b>Disclaimer:</b> all submissions [including name and contact details] are publicised and used for the administration of the consultation process. All information will be held access and correct personal information.	by Wellington City Council, W	mbers and th /akefield Stre	e public. Perso et and submitt	nal information in the second s	on will be right to
·					
Section two - questions			The Line	A 2	
The Council has identified five options to resolve the damage to the Is	sland Bay Seawall, Pleas	e indicate l	now vou feel	about eac	
option below:			, on you look	doout cut	
	Strongly agree				Strongly disagree
Option 1	3	2	3	4	5
Option 2	Ð	2	3	4	5
Option 3	1	2	3	4	5.
Option 4	1	2	3	4	G
Option 5	1	2	3	4	5

Do you have any feedback or comments on the five options that have been identified?


(\*please indicate which option you are referring to)

CLOSING THE ESPLANADE TO TRAFFIC IS THE QUIMBEST IDEA SINCE THE IDEA OF SATRAFFIC SIGNALS AT DEEST

Do you have a preferred option and can you tell us more about why you chose your preferred option?

What are the things that are important to you in making your decision?

Do you have any alternative ideas about how to manage long-term coastal hazards in the area of the Island Bay Esplanade between Brighton Street and the southern end of Shorland Park?



# Thank you for your comments. Please return this submission form by 10 November 2014.

2nd fold here

FreePost Authority Number 2199

Absolutely Positively Wellington City Council Me Heke Ki Põneke Free 🔄

d

FreePost Island Bay Seawall (COP001) Wellington City Council PO Box 2199 Wellington 6140

# Island Bay Seawall: SUBMISSION FORM

Section one - your details
We are keen to get your views on the options for the Island Bay seawall.
<ul> <li>You can have your say by:</li> <li>submitting online at Wellington.govt.nz</li> <li>emailing a submission to islandbayseawall@wcc.govt.nz</li> <li>completing this form and posting it using the FreePost form at the back of this booklet</li> <li>PreePost form at the back of this booklet</li> </ul>
Enter your name and contact details
Mr Mrs Ms Miss Dr First name* Last name Raureen Cope Street address* 9 THE Parades Phone/mobile Email Maureencope & yahoo.co.uk 04 - 938 2373 * Mandatory fields a m making a submission As an individual On behalf of an organisation
am making a submission 🛛 🗹 As an individual 🔄 On behalf of an organisation
Name of organisation Number of people whose views are represented by this submission:
How have you gathered these people's views?
Please let us know if you would like to make an oral submission. Dates and time for this to be confirmed. Yes No Disclaimer: all submissions [including name and contact details] are publicised and made available to elected members and the public. Personal information will be used for the administration of the consultation process. All information will be held by Wellington City Council, Wakefield Street and submitters have the right to access and correct personal information.
Section two - questions
The Council has identified five options to resolve the damage to the Island Bay Seawall. Please indicate how you feel about each option below: Strongly Strongly
agree disagree
Option 1         1         2         3         4         5           Option 2         (1)         2         3         4         5
Option 2         1         2         3         4         5           Option 2         1         2         3         4         5
Option 3         1         2         3         4         5           Option 4         1         2         3         4         5
Option 4     1     2     3     4     5       Option 5     1     2     3     4     5

Do you have any feedback or comments on the five options that have been identified?

(\*please indicate which option you are referring to) Option (2) A think we need to keep the seconded where it is feeple like to park on the Esplanade and look only to see what is happening in the Bay st's used by backers, Runners Mun's with pushchairs A denors with options 4 + 5 you have a walkway but 9 don't think it will cope with the emont of Araffic it wooded have.

234

As for the idea of dunes, the sand will blow onto the part children will climb them affecting these purpose. The closing of the Esplanade will be a real nuiscue to those high in Reef Street with the extra parking this will make in these streets

the idea of extra sand on the beach is a good proposal.

A thunk that the piece of land where the broken sea wall sits would make an ideal situation for a cafe. we really need somewhere in that area of Asland Bay for people to eat + druck I know there is the caravan in Reef street but is not always open Do you have a preferred option and can you tell us more about why you chose your preferred option?

What are the things that are important to you in making your decision?

Do you have any alternative ideas about how to manage long-term coastal hazards in the area of the Island Bay Esplanade between Brighton Street and the southern end of Shorland Park?

Do you have any other comments you would like to make?

1st fold here - fosten here once folded

# Thank you for your comments. Please return this submission form by 10 November 2014.

2nd fold here

FreePost Authority Number 2199

Absolutely Positively Wellington City Council Me Heke Ki Põneke

-26 -3

FreePost Island Bay Seawall (COP001) Wellington City Council PO Box 2199 Wellington 6140

......



Free 資

23

# Island Bay Seawall: SUBMISSION FORM

235

Certiler and moundatails					
Section one – your details We are keen to get your views on the options for the Island Bay sea	awall.				
You can have your say by:					
<ul> <li>submitting online at Wellington.govt.nz</li> </ul>	• phoning us on 499 4	444.			
<ul> <li>emailing a submission to islandbayseawall@wcc.govt.nz</li> </ul>	Submissions close at 5p	m, Monday	10 Novemi	oer 2014.	
<ul> <li>completing this form and posting it using the FreePost form at</li> </ul>					
the back of this booklet					
Enter your name and contact details					
🗌 Mr 🗌 Mrs 🗹 Ms 🗍 Miss 🗌 Dr					
First name*	Last name		,		
LYNETTE	JAMIES	ÍON			
Street address*					
	AND BAY				
Phone/mobile Email					
3538713					
• Mandatory fields					
I am making a submission 🗹 As an individual 📋 On beh	alf of an organisation				
Name of organisation					
2					
Number of people whose views are represented by this submission:					
How have you gathered these people's views?					
			_		
Please let us know if you would like to make an oral submission. Da	tes and time for this to be	confirmed.	Yes	No	
Disclaimer: all submissions [including name and contact details] are publicised an	d made available to elected mer	nbers and the	oublic. Perso	nal information	ı will be
used for the administration of the consultation process. All information will be he access and correct personal information.	ld by Wellington City Council, W	akefield Street	and submitt	ers have the ri	ght to
Continue mustificas					
Section two - questions					
The Council has identified five options to resolve the damage to the option below:	e Island Bay Seawall. Please	e indicate ho	w you feel	about each	
option betow.	Strongly				Strongly
	agree				disagree
Option 1		2	3	4	5
Option 2	1	2	3	4	5
Option 3	1	2	3	4	(5)
Option 4	1	2	3	4	(5)
Option 5	1	2	3	4	5
				······································	$\sim$

Do you have any feedback or comments on the five options that have been identified?

3!

(\*please indicate which option you are referring to)

Do you have a preferred option and can you tell us more about why you chose your preferred option?

What are the things that are important to you in making your decision?

OPTION ! WHY CHANGE WAAT'S WORLED FOR TO YAS. IF PROPERLY REBUILT USING MODERN MATERIALS IT WILL LAST AT LEAST ANOTHER TO JAS. ALL OTHER OPMONS ARE EITHER TOO EXPENSIVE OR IMPRIATICAL AND DANGERIOUS.

Do you have any alternative ideas about how to manage long-term coastal hazards in the area of the Island Bay Esplanade between Brighton Street and the southern end of Shorland Park?

Do you have any other comments you would like to make? Dig Think MARL WORL SHE TO 1/85-ST PROPERLY PETERLE USING - 1 MARMENALS WILL LADY AT LEWIST ANOTH . TH USA ALL MARCE CETIONS AD THE APRIL AO APPRACTICAL AND SANDEROUS.

# 1st fold here – fasten here once folded

# Thank you for your comments. Please return this submission form by 10 November 2014.

2nd fold here

FreePost Authority Number 2199

Absolutely Positively Wellington City Council Me Heke Ki Põneke

> FreePost Island Bay Seawall (COP001) Wellington City Council PO Box 2199 Wellington 6140



0.122 1/ 2 424

Wellington City Council RECEIVED 0 7 NOV 2014

# Island Bay Seawall: SUBMISSION FORM

Section one - your details					
We are keen to get your views on the options for the Island Bay sea	wall.	197			
You can have your say by:					
<ul> <li>submitting online at Wellington.govt.nz</li> </ul>	<ul> <li>phoning us on 499 4</li> </ul>	444.			
<ul> <li>emailing a submission to islandbayseawall@wcc.govt.nz</li> </ul>	Submissions close at 5p	m, Monday	y 10 Noven	nber 2014.	
<ul> <li>completing this form and posting it using the FreePost form at the back of this booklet</li> </ul>					
Enter your name and contact details					
Mr Mrs Ms Miss Dr					
First name*	Last name				
BRETT	MCKAY				
Street address*	/				
380 TINAKORI ROAD	THORN DON	N			
Phone/mobile Email					
0275617000 brett	. mckay@	parao	lise. n	et.nz	
* Mandatory fields					
I am making a submission 🗹 As an individual 🗌 On beha	lf of an organisation				
Name of organisation					
Number of people whose views are represented by this submission:	•				
How have you gathered these people's views?					
Please let us know if you would like to make an oral submission. Dat	es and time for this to be	confirmed.	Ye	s 🗹 No	)
Disclaimer: all submissions [including name and contact details] are publicised and	made available to elected men	bers and the	public. Perso	onal informatio	n will be
used for the administration of the consultation process. All information will be hele access and correct personal information.	d by Wellington City Council, Wa	akefield Stree	et and submit	ters have the ri	ight to
				AND	
Section two - questions					
The Council has identified five options to resolve the damage to the	Island Bay Seawall. Please	indicate h	ow you fee	l about each	1
option below:	Charach				Chanala
	Strongly agree				Strongly disagree
Option 1	1	2	3	4	5
Option 2	1	2	3	4	5
Option 3	1	2	3	4	5
Option 4		2	3	4	5
Option 5	1	2	3	4	5
				~	



Do you have any feedback or comments on the five options that have been identified?

(\*please indicate which option you are referring to)

TITE MARCY AIM SHOULD DE TO LINK SHARELAND PARK WITH THE SPAWHILE MINIMISING TRAFFIC IMPACTS - OPTION 4 15 STY FAR THE BEST BUT COULD BE TWEAKED to FURTHER IMPROVE THE SITUATION. THIS COULD INVOLVE: OREALIGNING REEF ST AS FAR AS BOSSIBLE INTO TRENT ST RESERVE TO MAXIMISE OPEN SPACE ON THE SEPAWARD SIDE SELL REMAINDER OF TRENT ST RESERVE FOR RESIDENTIAL DEVELOPMENT TO HELP FUND THE (2) DEVELOPMENT 3 CREATE A ROUND-A-BOUT AT THE BRIGHTON STREET INTERSECTION AND USE RESIDUAL LAND TO CREATE A FURTHER RESIDENTIAL LOT TO AD FONDING CLOSE HALF OF THE ESPHANADE BETWEEN SHORELAND PARK AND THE DERWENT STREET INTERSECTION TO 0 EXTENT THE NATURAL FORESHARE

SEE ATTACITED MAD

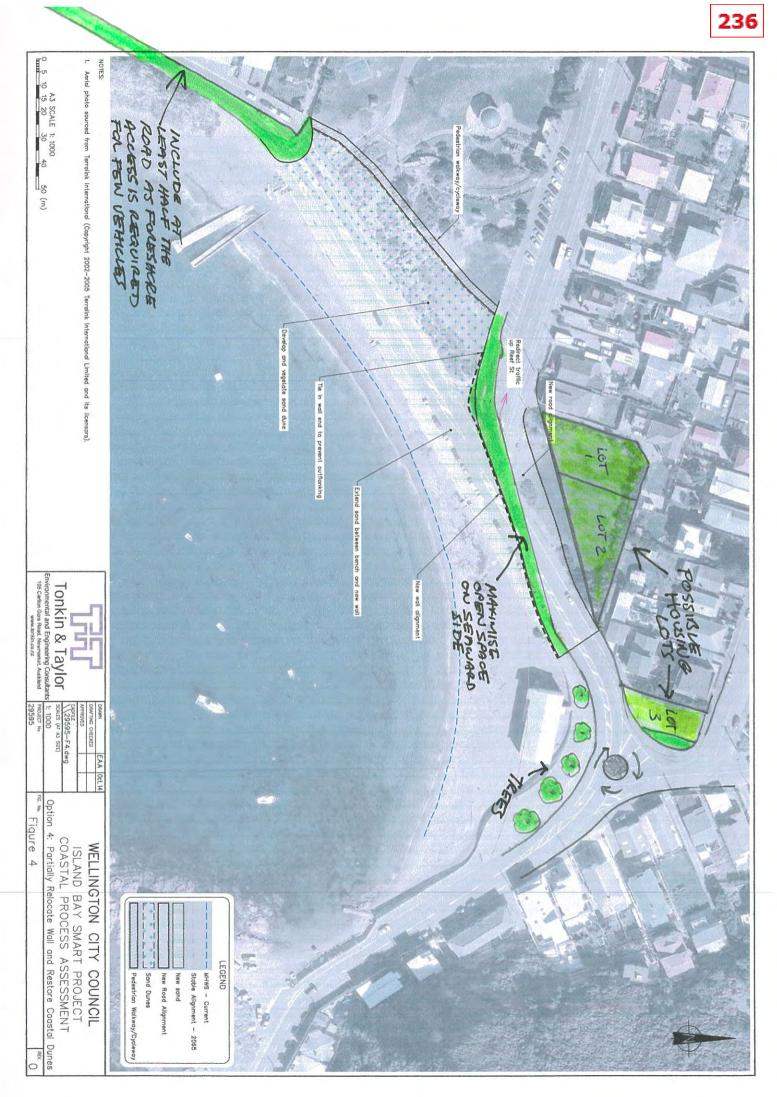


Do you have a preferred option and can you tell us more about why you chose your preferred option?

What are the things that are important to you in making your decision?

OPTION 4 IS A ONCE IN A GENERATION OPPORTUNITY TO IMPROVE THE ISCAND SAY BEACH ENVIRONMENT LINKING SHARELAND PARK TO THE SEA WOULD BE A GREAT ASSET FOR ISLAND BAY AND THE CITY.

Do you have any alternative ideas about how to manage long-term coastal hazards in the area of the Island Bay Esplanade between Brighton Street and the southern end of Shorland Park?





Do you have any other comments you would like to make?

DIVERTING TRAFFIC ALONG REEF ST WOULD PROBATING REQUIRE IMPROVEMENTS AT THE PARATOE CORNER OUT DON'T FELL ALL OF THE TREES ON SHERETAND PARK. THE APARTONITY COULD'NGE TAKEN TO IMPROVE THE BUS TERMINYC.

PLANT MORE POHUTUKAWAS ON THE SEAWARD SIDE OF REALIENED REEF STREET AND PARTICULARLY ON THE SARREN FOOTPATH AREA BY THE SURF CLUB.

1st fold here - fasten here once folded

# Thank you for your comments. Please return this submission form by 10 November 2014.

2nd fold here

FreePost Authority Number 2199

Absolutely Positively Wellington City Council Me Heke Ki Põneke CARRIED BY NEW ZEALAND POST 610-13 3 NOV 5

FreePost Island Bay Seawall (COPO01) Wellington City Council PO Box 2199 Wellington 6140

# Island Bay Seawall: SUBMISSION FORM

Section one - your details		-		-star - st	
We are keen to get your views on the options for the Island Bay sea	awall.		1.11	24 Berry	
You can have your say by:					
submitting online at Wellington.govt.nz	• phoning us on 499	4444.			
<ul> <li>emailing a submission to islandbayseawall@wcc.govt.nz</li> </ul>	Submissions close at 5	pm, Monda	y 10 Novem	ber 2014.	
• completing this form and posting it using the FreePost form at					
the back of this booklet	- x - A				
Enter your name and contact details		-			
Mr Mrs Ms Miss Dr					
First name*	Last name				
ALISON	BOYD				
Street address*					
3 DON ST. ISLAND T	SAN				
Phone/mobile Email					
021 906020					
* Mandatory fields					
I am making a submission 🛛 🖌 As an individual 🗌 On beha	alf of an organisation				
Name of organisation					
Number of people whose views are represented by this submission:					
How have you gathered these people's views?					
now have you gathered these people's views?					
Please let us know if you would like to make an oral submission. Dat	es and time for this to be	confirmed.	Yes		5
Disclaimer: all submissions [including name and contact details] are publicised and	I made available to elected me	mbers and the	e public. Perso	nal informatio	on will be
used for the administration of the consultation process. All information will be hele access and correct personal information.	d by Wellington City Council, W	/akefield Stre	et and submitt	ers have the r	ight to
		-			
Section two - questions					
The Council has identified five options to resolve the damage to the	Island Bay Seawall. Pleas	e indicate h	now you fee	l about each	ו
option below:	Strongly				Strongly
	Strongly agree				Strongly disagree
Option 1		2	3	4	5
Option 2	1	2	3	4	5
Option 3		2	3	4	5
Option 4	1	2	3	4	3
Option 5	1	2	3	4	5
					-

Do you have any feedback or comments on the five options that have been identified?

· •

. . .

(\*please indicate which option you are referring to)

\$

Do you have a preferred option and can you tell us more about why you chose your preferred option?

What are the things that are important to you in making your decision?

Option 3. . Mon beau - Less pressure in wall (from seq).

Do you have any alternative ideas about how to manage long-term coastal hazards in the area of the Island Bay Esplanade between Brighton Street and the southern end of Shorland Park?

Do you have any other comments you would like to make? Ist faid here - fasten here once folded Thank you for your comments. Please return this submission form by 10 November 20 2nd fold here Predeat Autoinly Number 2198 Absolutely Positively Wellington City Council Me Hoke KI Panele FreePost Island Bay Seawall (COP001) Wellington City Council Po Box 2199 Wellington 6140		2
Ist fold here - fasten here once folded         Thank you for your comments. Please return this submission form by 10 November 20         Znd fold here         PreePost Authenty Number 2184         Absolutely Positively         Weilington City Council         Me Hele Ri FreePost Island Bay Seawall (COP001)         Weilington City Council         Po Box 2199		
Ist fold here - fasten here once folded         Thank you for your comments. Please return this submission form by 10 November 20         Intervention of the submission form by 10 November 20         Intervention of the submission form by 10 November 20         Intervention of the submission form by 10 November 20         Intervention of the submission form by 10 November 20         Intervention of the submission form by 10 November 20         Intervention of the submission form by 10 November 20         Intervention of the submission form by 10 November 20         Intervention of the submission form by 10 November 20         Intervention of the submission form by 10 November 20         Intervention of the submission form by 10 November 20         Intervention of the submission form by 10 November 20         Intervention of the submission form by 10 November 20         Intervention of the submission form by 10 November 20         Intervention of the submission form by 10 November 20         Intervention of the submission form by 10 November 20         Intervention of the submission form by 10 November 20         Intervention of the submission form by 10 November 20         Intervention of the submission form by 10 November 20         Intervention of the submission form by 10 November 20         Intervention of the submission form by 10 November 20         Interventing the submission form by 10 November 20		
Ist fold here - fasten here once folded         Thank you for your comments. Please return this submission form by 10 November 20         In fold here         In fold here         PreePost Authority Number 2199         Absolutely Positively Wellington City Council         Me Heke Ki Péneke         FreePost Island Bay Seawall (COP001)         Wellington City Council         PO Box 2199		
Ist fold here - fasten here once folded         Thank you for your comments. Please return this submission form by 10 November 20         In fold here         In fold here         PreePost Authority Number 2199         Absolutely Positively Wellington City Council         Me Heke Ki Péneke         FreePost Island Bay Seawall (COP001)         Wellington City Council         PO Box 2199		
Ist fold here - fasten here once folded         Thank you for your comments. Please return this submission form by 10 November 20         In fold here         In fold here         PreePost Authority Number 2199         Absolutely Positively Wellington City Council         Me Heke Ki Péneke         FreePost Island Bay Seawall (COP001)         Wellington City Council         PO Box 2199		
Ist fold here - fasten here once folded         Thank you for your comments. Please return this submission form by 10 November 20         In fold here         In fold here         PreePost Authority Number 2199         Absolutely Positively Wellington City Council         Me Heke Ki Péneke         FreePost Island Bay Seawall (COP001)         Wellington City Council         PO Box 2199		
Ist fold here - fasten here once folded         Thank you for your comments. Please return this submission form by 10 November 20         In fold here         In fold here         PreePost Authority Number 2199         Absolutely Positively Wellington City Council         Me Heke Ki Péneke         FreePost Island Bay Seawall (COP001)         Wellington City Council         PO Box 2199		
Ist fold here - fasten here once folded         Thank you for your comments. Please return this submission form by 10 November 20         In fold here         In fold here         PreePost Authority Number 2199         Absolutely Positively Wellington City Council         Me Heke Ki Péneke         FreePost Island Bay Seawall (COP001)         Wellington City Council         PO Box 2199		
Ist fold here - fasten here once folded         Thank you for your comments. Please return this submission form by 10 November 20         In fold here         In fold here         PreePost Authority Number 2199         Absolutely Positively Wellington City Council         Me Heke Ki Péneke         FreePost Island Bay Seawall (COP001)         Wellington City Council         PO Box 2199		
Ist fold here - fasten here once folded         Thank you for your comments. Please return this submission form by 10 November 20         Image: PreePost Authority Number 2199         Absolutely Positively Wellington City Council Me Heke Ki Páneke         FreePost Island Bay Seawall (COP001)         Wellington City Council PO Box 2199		
Ist fold here - fasten here once folded         Thank you for your comments. Please return this submission form by 10 November 20         In fold here         In fold here         PreePost Authority Number 2199         Absolutely Positively Wellington City Council         Me Heke Ki Péneke         FreePost Island Bay Seawall (COP001)         Wellington City Council         PO Box 2199		
Thank you for your comments. Please return this submission form by 10 November 20         Znd fold here         FreePost Authority Number 2199         Absolutely Positively Wellington City Council         Me Heke KI Poneke         FreePost Island Bay Seawall (COP001)         Wellington City Council         FreePost Island Bay Seawall (COP001)         Wellington City Council         Po Box 2199		
return this submission form by 10 November 20         2nd fold here         FreePost Authority Number 2199         Absolutely Positively       CARR JED BY NEW ZEAL FILLER         Wellington City Council       CARR JED BY NEW ZEAL FILLER         Me Heke Ki Poneke       >>> GOT A QUEST JON? VISIT WWW         FreePost Island Bay Seawall (COP001)       Wellington City Council         PO Box 2199       PO Box 2199		
return this submission form by 10 November 20         2nd fold here         FreePost Authority Number 2199         Absolutely Positively       CARR JED BY NEW ZEAL FILLER         Wellington City Council       CARR JED BY NEW ZEAL FILLER         Me Heke Ki Poneke       >>> GOT A QUEST JON? VISIT WWW         FreePost Island Bay Seawall (COP001)       Wellington City Council         PO Box 2199       PO Box 2199		
return this submission form by 10 November 20         2nd fold here         FreePost Authority Number 2199         Absolutely Positively       CARR JED BY NEW ZEAL FILLER         Wellington City Council       CARR JED BY NEW ZEAL FILLER         Me Heke Ki Poneke       >>> GOT A QUEST JON? VISIT WWW         FreePost Island Bay Seawall (COP001)       Wellington City Council         PO Box 2199       PO Box 2199		
return this submission form by 10 November 20         2nd fold here         PreePost Authority Number 2199         Absolutely Positively       CARR JED BY NEW ZEAL FILLER         Wellington City Council       CARR JED BY NEW ZEAL FILLER         Me Heke Ki Poneke       >>> GOT A QUEST JON? VISIT WWW         FreePost Island Bay Seawall (COP001)       Wellington City Council         PO Box 2199       PO Box 2199		
return this submission form by 10 November 20         2nd fold here         PreePost Authority Number 2199         Absolutely Positively       CARR JED BY NEW ZEAL FILLER         Wellington City Council       CARR JED BY NEW ZEAL FILLER         Me Heke Ki Poneke       >>> GOT A QUEST JON? VISIT WWW         FreePost Island Bay Seawall (COP001)       Wellington City Council         PO Box 2199       PO Box 2199		
FreePost Authority Number 2199         Absolutely Positively         Wellington City Council         Me Heke Ki Pôneke         FreePost Island Bay Seawall (COP001)         Wellington City Council         PO Box 2199	N1 4	
FreePost Authority Number 2199 Absolutely Positively Wellington City Council Me Heke Ki Poneke Signal Bay Seawall (COP001) Wellington City Council PO Box 2199	/14.	
FreePost Authority Number 2199 Absolutely Positively Wellington City Council Me Heke Ki Poneke Signal Bay Seawall (COP001) Wellington City Council PO Box 2199		
FreePost Authority Number 2199 Absolutely Positively Wellington City Council Me Heke Ki Poneke Signal Bay Seawall (COP001) Wellington City Council PO Box 2199		
FreePost Authority Number 2199 Absolutely Positively Wellington City Council Me Heke Ki Poneke Signal Bay Seawall (COPO01) Wellington City Council PO Box 2199		
FreePost Authority Number 2199 Absolutely Positively Wellington City Council Me Heke Ki Pôneke  FreePost Island Bay Seawall (COP001) Wellington City Council PO Box 2199		
Absolutely Positively Wellington City Council Me Heke Ki Pôneke FreePost Island Bay Seawall (COP001) Wellington City Council PO Box 2199	د عمد است است الله من الله من من م	<b></b>
FreePost Island Bay Seawall (COP001) Wellington City Council P0 Box 2199		
FreePost Island Bay Seawall (COP001) Wellington City Council PO Box 2199		_
FreePost Island Bay Seawall (COPO01) Wellington City Council PO Box 2199		8 R
FreePost Island Bay Seawall (COPO01) Wellington City Council PO Box 2199	V. NZPOST. CO. NZ	Z-HELP
Wellington City Council PO Box 2199		
PO Box 2199		
Wellington 6140		

s

# Introduction

Thank you for making a submission on the Wellington City Council's Island Bay Seawall.

Consultation runs until 5.00pm Monday, 10 November 2014.

# Privacy Statement

All submissions (including name and contact details) are published and made available to elected members of the Council and the public. Personal information supplied will be used for the administration and reporting back to elected members of the Council and the public as part of the consultation process. All information collected will be held by Wellington City Council, 101 Wakefield Street, Wellington. Submitters have the right to access and correct personal information.

Submitter Details First Name: Lester Last Name: Litchfie Street:Flat 11, 33 F Suburb:Churton Pa City:Wellington Country: PostCode: 6037 Mobile: 0210842150 eMail: lesterlitch@ Resident or Ratepa	lalswater Drive ark 09 gmail.com		
	Resident Nor	n-resident ratepaver	Other
1 2	Board Area is your property i		
	I do not own a property		Northern
Not indicated	Onslow-Western	Outside Wellington	Southern
Wishes to be heard	:		
Yes			
	speak in support of my subr	nission and ask that the following	submission be
fully considered.			
Correspondence to:			
Submitter			
Agent			
Both			

Submission

The Council has identified five options to resolve the damage to the Island Bay Seawall. Please indicate how you feel about each option below:

Option 1: Status quo (click 'Option 1' to view aerial photo.)

Retain the seawall in its present alignment and rebuild the damaged section of the wall to meet the current building code specifications.

- Strongly agree
- Agree
- Neutral
- Disagree
- Strongly disagree

Fix the wall and provide a buffer by adding sand to the narrowest part of the beach where the wall is the most vulnerable to large waves and storm surge.

- Strongly agree
- Agree
- Neutral
- Disagree
- Strongly disagree

Option 3: Increase the size of the beach (click 'Option 3' to view aerial photo.)

Relocate the wall and road further inland to match the natural contour of the beach.

- Strongly agree
- Agree
- Neutral
- Disagree
- Strongly disagree

**Option 4**: Close part of The Esplanade and connect Shorland Park to the beach (*click 'Option 4' to view aerial photo.*)

Remove a section of seawall, close a part of the road and restore some coastal dunes - this option closes part of The Esplanade in front of Shorland Park.

- Strongly agree
- Agree
- Neutral
- Disagree
- Strongly disagree

Option 5: Close part of The Esplanade and the intersection between Reef Street and The Esplanade and connect the beach to Shorland Park (*click 'Option 5' to view aerial photo.*)

Remove a section of seawell, close some local roads and establish some coastal dune systems linking the beach with Shorland Park - this option closes part of The Esplanade and the Reef Street and The Esplanade intersection.

- Strongly agree
- Agree
- Neutral
- Disagree
- Strongly disagree

Do you have any feedback or comments on the five options that have been identified?

(\*please indicate which option you are referring to)

### Island Bay Seawall from Litchfield, Lester

# Comments

Our cultural attitudes and opinion on land use have moved on during the last few decades. The current layout brutally affects the natural landscape and prevents both natural processes, as well as reducing the ability of the community to enjoy one of Wellingtons best beaches. Bird life, local people and tourists would all benefit from more beach and dunes. Option five would add a new asset to the region - an easily accessible and beautiful beach landscape, while option four would at least increase the beach area and is perhaps a sensible compromise.

Do you have a preferred option and can you tell us more about why you chose your preferred option?

What are the things that are important to you in making your decision?

# Comments

Ideally option 5, as it provides the best asset for region and would add the most character to the area, attracting more visitors, and potentially benefiting local businesses. If road connection is non-negotiable, then I strongly suggest option four as the minimum modern response to repairing the landscape. We no longer live in a country where the natural world is seen as a threat - in fact it is one of the main reasons people choose to live and work in New Zealand. The councils only sensible decision is to remove at least part of the existing seawall, which was built when the natural world was an afterthought.

Heavy vehicle traffic increase

# Comments

Only temporary, and well worth it to increase one of Wellington's best beach areas.

Traffic Safety

# Comments

Obviously it is much safer to have road-free access between the beach and a child's playground!

Amenity Loss (Seawall/Esplanade)

# Comments

Both option 4 and 5 would only cause a short diversion to traffic.

Amenity Gain (Beach/Dune/Park)

# Comments

The gains of beach and pedestrian only space would be fantastic for the area. I believe it would give a greater reason for people to come and enjoy Island Bay - helping make it like other popular city beaches around the world, increasing cultural vibrancy and local business opportunities.

Do you have any alternative ideas about how to manage long-term costal hazards in the area of Island Bay Esplanade between Brighton Street and the southern end of Shorland Park?

Comments

I think calling the ocean a hazard is somewhat silly. The ocean is just part of the natural world and

## Island Bay Seawall from Litchfield, Lester

it's our responsibility to not build houses and roads too close to it. It's important to recognize that the council is the only entity with the ability to zone the beach area for safe use and enjoyment, and that means respecting natural processes by replacing the dune lands. Maintaining a road and seawall on what should be duneland would be a backwards looking step that would continue to drain resource and spoil one of the regions best beeches for very little benefit to a few motorist.

Do you have any other comments you would like to make?

### Comments

#### Attached Documents

File No records to display

# Introduction

Thank you for making a submission on the Wellington City Council's Island Bay Seawall.

Consultation runs until 5.00pm Monday, 10 November 2014.

# Privacy Statement

All submissions (including name and contact details) are published and made available to elected members of the Council and the public. Personal information supplied will be used for the administration and reporting back to elected members of the Council and the public as part of the consultation process. All information collected will be held by Wellington City Council, 101 Wakefield Street, Wellington. Submitters have the right to access and correct personal information.

Submitter Details First Name: Maria Last Name: Poynte Street:4 Maybury M Suburb:Island Bay City:Wellington Country:New Zeala PostCode: 6023 Daytime Phone: 021 Mobile: 0212624972 eMail: maria.poynt	Way Ind 12624972 2 rer@gmail.com		
<ul><li>Resident or Ratepa</li><li>Ratepayer</li></ul>	-	dent ratepayer	Other
1 2	Board Area is your property in?		Other
	I do not own a property	Lambton	Northern
	Conslow-Western	Outside Wellington	Southern
Wishes to be heard			
• Yes			
I do NOT wish to	speak in support of my submission	on and ask that the following	submission be
fully considered.			
Correspondence to:			
Submitter			
Agent			
Both			

Submission

The Council has identified five options to resolve the damage to the Island Bay Seawall. Please indicate how you feel about each option below:

Option 1: Status quo (click 'Option 1' to view aerial photo.)

Retain the seawall in its present alignment and rebuild the damaged section of the wall to meet the current building code specifications.

- Strongly agree
- Agree
- Neutral
- Disagree
- Strongly disagree

Option 2: Fix the wall and add sand to the beach (click 'Option 2' to view aerial photo.)

Fix the wall and provide a buffer by adding sand to the narrowest part of the beach where the wall is the most vulnerable to large waves and storm surge.

- Strongly agree
- Agree
- Neutral
- Disagree
- Strongly disagree

Option 3: Increase the size of the beach (click 'Option 3' to view aerial photo.)

Relocate the wall and road further inland to match the natural contour of the beach.

- Strongly agree
- Agree
- Neutral
- Disagree
- Strongly disagree

Option 4: Close part of The Esplanade and connect Shorland Park to the beach (*click 'Option 4' to view aerial photo.*)

Remove a section of seawall, close a part of the road and restore some coastal dunes - this option closes part of The Esplanade in front of Shorland Park.

- Strongly agree
- Agree
- Neutral
- Disagree
- Strongly disagree

Option 5: Close part of The Esplanade and the intersection between Reef Street and The Esplanade and connect the beach to Shorland Park (*click 'Option 5' to view aerial photo.*)

Remove a section of seawell, close some local roads and establish some coastal dune systems linking the beach with Shorland Park - this option closes part of The Esplanade and the Reef Street and The Esplanade intersection.

- Strongly agree
- Agree
- Neutral
- Disagree
- Strongly disagree

Do you have any feedback or comments on the five options that have been identified?

## Island Bay Seawall from Poynter, Maria

(\*please indicate which option you are referring to)

# Comments

Do you have a preferred option and can you tell us more about why you chose your preferred option?

What are the things that are important to you in making your decision?

# Comments

Keen for option four because it would be a safer option for families (the road is a major barrier to getting to the beach when you are at the park, and also stressful for parents of lost children playing hide and seek). ANother factor in my decision is future proofing re climate change and sea level rise, and storm surge increase. Removing the wall and using the partial road closure as an opportunity to regenerate protective sand dunes makes sense to me. Third factor is the fantastic arrival zone this would create for families to bike to the area along the cycle way!!

Heavy vehicle traffic increase

# Comments

Traffic Safety

### Comments

Road closure between park and beach would be great for families as kids often want to drift between the two.

Amenity Loss (Seawall/Esplanade)

Comments

Amenity Gain (Beach/Dune/Park)

# Comments

Public health benefits of a liveable city are not to be underestimated- urban design is an important factor in avoiding obesogenic environments, and one way to improve walkability is having beach/park connected to each other. Why prioritise the road between them that is only a passage through an area that would otherwise be enjoyed by those on foot?

Do you have any alternative ideas about how to manage long-term costal hazards in the area of Island Bay Esplanade between Brighton Street and the southern end of Shorland Park?

# Comments

Dune regeneration please. Along lines of what's happening in New York.

Do you have any other comments you would like to make?

# Comments

Thanks for allowing public consultation and for the effort that's gone into promoting it.

Attached Documents

File

No records to display.



#### Introduction

Thank you for making a submission on the Wellington City Council's Island Bay Seawall.

Consultation runs until 5.00pm Monday, 10 November 2014.

### Privacy Statement

All submissions (including name and contact details) are published and made available to elected members of the Council and the public. Personal information supplied will be used for the administration and reporting back to elected members of the Council and the public as part of the consultation process. All information collected will be held by Wellington City Council, 101 Wakefield Street, Wellington. Submitters have the right to access and correct personal information.

Submitter Details First Name: Louise Last Name: Greco Street:54 Melrose F Suburb:Island Bay City:Wellington Country:New Zeala PostCode: 6023 Daytime Phone: 04 Mobile: 022 383 721 eMail: Iouatul@hot Resident or Ratepay	nd 383 7214 I4 mail.com		
<ul> <li>Ratepayer</li> </ul>		ident ratepayer	Other
	Board Area is your property in?	ident ratepayer	Other
	I do not own a property	Lambton	Northern
_	Onslow-Western	Outside Wellington	Southern
Wishes to be heard:	:	<u> </u>	
Yes			
fully considered. Correspondence to: Submitter	speak in support of my submissi	on and ask that the following	submission be
Agent			
Both			
Outrationica			

Submission

The Council has identified five options to resolve the damage to the Island Bay Seawall. Please indicate how you feel about each option below:

Option 1: Status quo (click 'Option 1' to view aerial photo.)

Retain the seawall in its present alignment and rebuild the damaged section of the wall to meet the current building code specifications.

- Strongly agree
- Agree
- Neutral
- Disagree
- Strongly disagree

Option 2: Fix the wall and add sand to the beach (click 'Option 2' to view aerial photo.)

Fix the wall and provide a buffer by adding sand to the narrowest part of the beach where the wall is the most vulnerable to large waves and storm surge.

- Strongly agree
- Agree
- Neutral
- Disagree
- Strongly disagree

Option 3: Increase the size of the beach (click 'Option 3' to view aerial photo.)

Relocate the wall and road further inland to match the natural contour of the beach.

- Strongly agree
- Agree
- Neutral
- Disagree
- Strongly disagree

**Option 4**: Close part of The Esplanade and connect Shorland Park to the beach (*click 'Option 4' to view aerial photo.*)

Remove a section of seawall, close a part of the road and restore some coastal dunes - this option closes part of The Esplanade in front of Shorland Park.

- Strongly agree
- Agree
- Neutral
- Disagree
- Strongly disagree

Option 5: Close part of The Esplanade and the intersection between Reef Street and The Esplanade and connect the beach to Shorland Park (*click 'Option 5' to view aerial photo.*)

Remove a section of seawell, close some local roads and establish some coastal dune systems linking the beach with Shorland Park - this option closes part of The Esplanade and the Reef Street and The Esplanade intersection.

- Strongly agree
- Agree
- Neutral
- Disagree
- Strongly disagree

Do you have any feedback or comments on the five options that have been identified?

## Island Bay Seawall from Greco, Louise

(\*please indicate which option you are referring to)

# Comments

I think option 1 is the best and easiest option to get things done to a satisfactory state. Option 3 is moving the wall too far away from the existing beach area. Option 5 will create havoc on the streets. Brighton Street is very narrow at the top end and there is already a sign stating that buses must NOT go up this street. Option 4 is not ideal because it will cause traffic issues too, as well as ruin the iconic 'drive around the bays'.

Do you have a preferred option and can you tell us more about why you chose your preferred option?

What are the things that are important to you in making your decision?

# Comments

Option 1 is my preferred option. If option 1 goes ahead it will definitely get done in the not too distant future. If any other option is chosen and funding is not forthcoming, things will stand still and may not get completed, or the plans may change in the future to something that is less desirable.

Heavy vehicle traffic increase

# Comments

As mentioned above, buses are not allowed to drive up Brighton Street at present - surely this would go for all heavy vehicles. I was brought up in Brighton Street, have lived in Island Bay most of my life (50 years), and now own a rental property in Brighton Street. I still live in Island Bay. Moving heavy vehicles to Trent Street and Brighton Street would certainly ruin the quietness and attractiveness to live in those streets.

Traffic Safety

# Comments

I'm sure I don't need to point out the safety issues of residents and children living in the surrounding streets if the Esplanade is closed off to traffic?

Amenity Loss (Seawall/Esplanade)

# Comments

It would be disastrous to lose the 'drive around the bays' and/or the seawall. I feed the seagulls most weekends from the wall - just like my mother taught me when I was younger.

Amenity Gain (Beach/Dune/Park)

# Comments

Dunes would not be an asset from my viewpoint. The dunes at Lyall Bay are not comfortable - they have cutting grass in them. What I do remember from childhood is the high wall of sand that used to get bulldozed into the eastern corner every year. We used to love rushing down to the beach after the bulldozer had been to roll on that sandhill.

Do you have any alternative ideas about how to manage long-term costal hazards in the area of

# Island Bay Seawall from Greco, Louise

Island Bay Esplanade between Brighton Street and the southern end of Shorland Park?

# Comments

Do you have any other comments you would like to make?

## Comments

I prefer option 1. But I also think option 3 could work if the beach wall wasn't pushed so far inland - maybe just to the end of the existing south footpath?

### Attached Documents

File

No records to display.

## Details of submitter241

Submitter:	Mariavan der Meel
Submitter Address:	Flat 2, 20 Trent StreetWellingtonIsland Bay

# Introduction

Thank you for making a submission on the Wellington City Council's Island Bay Seawall.

Consultation runs until 5.00pm Monday, 10 November 2014.

# Privacy Statement

All submissions (including name and contact details) are published and made available to elected members of the Council and the public. Personal information supplied will be used for the administration and reporting back to elected members of the Council and the public as part of the consultation process. All information collected will be held by Wellington City Council, 101 Wakefield Street, Wellington. Submitters have the right to access and correct personal information.

Submitter Details First Name: Maria Last Name: van de Organisation: The O On behalf of: The O Street: Flat 2, 20 Tr Suburb: Island Bay City: Wellington Country: PostCode: 6023 Daytime Phone: (04 Mobile: 027-322631 eMail: thecityisour Resident or Ratepa	City is Ours Etizens of Wellington ent Street 9) 3834993 11 rs1@hotmail.com		
Ratepayer		esident ratepayer	Other
Which Community Board Area is your property in?			
Eastern	I do not own a property	Lambton	Northern
Not indicated	Onslow-Western	Outside Wellington	Southern
Wishes to be heard	:		
• Yes			
	speak in support of my submis	sion and ask that the following	submission be
fully considered.			
Correspondence to	•		
Submitter			
Agent			

Both

Submission

The Council has identified five options to resolve the damage to the Island Bay Seawall. Please indicate how you feel about each option below:

# Option 1: Status quo (click 'Option 1' to view aerial photo.)

Retain the seawall in its present alignment and rebuild the damaged section of the wall to meet the current building code specifications.

- Strongly agree
- Agree
- Neutral

Disagree

Strongly disagree

Option 2: Fix the wall and add sand to the beach (click 'Option 2' to view aerial photo.)

Fix the wall and provide a buffer by adding sand to the narrowest part of the beach where the wall is the most vulnerable to large waves and storm surge.

- Strongly agree
- Agree
- Neutral
- Disagree
- Strongly disagree

Option 3: Increase the size of the beach (click 'Option 3' to view aerial photo.)

Relocate the wall and road further inland to match the natural contour of the beach.

- Strongly agree
- Agree
- Neutral
- C Disagree
- Strongly disagree

Option 4: Close part of The Esplanade and connect Shorland Park to the beach (*click 'Option 4' to view aerial photo.*)

Remove a section of seawall, close a part of the road and restore some coastal dunes - this option closes part of The Esplanade in front of Shorland Park.

- Strongly agree
- Agree
- Neutral
- Disagree
- Strongly disagree

Option 5: Close part of The Esplanade and the intersection between Reef Street and The Esplanade and connect the beach to Shorland Park (*click 'Option 5' to view aerial photo.*)

Remove a section of seawell, close some local roads and establish some coastal dune systems linking the beach with Shorland Park - this option closes part of The Esplanade and the Reef Street and The Esplanade intersection.

- Strongly agree
- Agree
- Neutral
- Disagree
- Strongly disagree

(\*please indicate which option you are referring to)

# Comments

NA

Do you have a preferred option and can you tell us more about why you chose your preferred option?

What are the things that are important to you in making your decision?

## Comments

History of Island Bay

Heavy vehicle traffic increase

## Comments

NA

Traffic Safety

#### Comments

Improve pedestrian crossing between Shorland Park and the beach.

Amenity Loss (Seawall/Esplanade)

#### Comments

Keep it the way it is and reinforce the wall as suggested in option 2

Amenity Gain (Beach/Dune/Park)

#### Comments

By connecting the beach to the park you run the risk of It being totally unpleasant in a prevailing southerly for users of Shorland Park and it will adversely affect the traditional Annual Island Bay Festival.

Do you have any alternative ideas about how to manage long-term costal hazards in the area of Island Bay Esplanade between Brighton Street and the southern end of Shorland Park?

#### Comments

No I am not an engineer; long term coastal hazards should be addressed by the long term plan at Council. The best place to go for management of coastal hazards would be the Netherlands water is their nr. 1 enemy.

Do you have any other comments you would like to make?

#### Comments

# Island Bay Seawall from van der Meel, Maria

Can someone please research the connection between the Island Bay seawall and that of Lyall Bay being of the same design before the decision is made? Thank you

#### Attached Documents

File

No records to display.

# 242

#### Introduction

Thank you for making a submission on the Wellington City Council's Island Bay Seawall.

Consultation runs until 5.00pm Monday, 10 November 2014.

#### Privacy Statement

All submissions (including name and contact details) are published and made available to elected members of the Council and the public. Personal information supplied will be used for the administration and reporting back to elected members of the Council and the public as part of the consultation process. All information collected will be held by Wellington City Council, 101 Wakefield Street, Wellington. Submitters have the right to access and correct personal information.

Submitter Details First Name: Nic Last Name: Gibber Street:184 The Esp Suburb:Island Bay City:Wellington Country:New Zeala PostCode: 6023	blanade		
Daytime Phone: 02	76877910		
eMail: nic@paperk	ite.co.nz		
Resident or Ratepa	yer:		
Ratepayer	Resident	Ion-resident ratepayer	Other
Which Community I	Board Area is your proper	ty in?	
Eastern	I do not own a proper	ty <sup>C</sup> Lambton	Northern
Not indicated	Onslow-Western	Outside Well	lington Gouthern
Wishes to be heard	:		
Yes			
I do NOT wish to	speak in support of my s	ubmission and ask that the	e following submission be
fully considered.			
Correspondence to			
Submitter			
Agent			
Both			

Submission

The Council has identified five options to resolve the damage to the Island Bay Seawall. Please indicate how you feel about each option below:

Option 1: Status quo (click 'Option 1' to view aerial photo.)

- Strongly agree
- Agree
- Neutral
- Disagree
- Strongly disagree

Fix the wall and provide a buffer by adding sand to the narrowest part of the beach where the wall is the most vulnerable to large waves and storm surge.

- Strongly agree
- Agree
- Neutral
- Disagree
- Strongly disagree

Option 3: Increase the size of the beach (click 'Option 3' to view aerial photo.)

Relocate the wall and road further inland to match the natural contour of the beach.

- Strongly agree
- Agree
- Neutral
- Disagree
- Strongly disagree

**Option 4**: Close part of The Esplanade and connect Shorland Park to the beach (*click 'Option 4' to view aerial photo.*)

Remove a section of seawall, close a part of the road and restore some coastal dunes - this option closes part of The Esplanade in front of Shorland Park.

- Strongly agree
- Agree
- Neutral
- Disagree
- Strongly disagree

Option 5: Close part of The Esplanade and the intersection between Reef Street and The Esplanade and connect the beach to Shorland Park (*click 'Option 5' to view aerial photo.*)

Remove a section of seawell, close some local roads and establish some coastal dune systems linking the beach with Shorland Park - this option closes part of The Esplanade and the Reef Street and The Esplanade intersection.

- Strongly agree
- Agree
- Neutral
- Disagree
- Strongly disagree

Do you have any feedback or comments on the five options that have been identified?

(\*please indicate which option you are referring to)

# Comments

This is a prime opportunity to create a truly unique space in Wellington that connects the shared social area of Shoreland Park to the sea that is such a huge part of the Island Bay. At a time when the world is falling out of favour with car travel and the pollution that it brings, this is a chance to use the space that was taken up by a road and repurpose it to the benefit of the residents of Island Bay and Wellington as a whole.

Do you have a preferred option and can you tell us more about why you chose your preferred option?

What are the things that are important to you in making your decision?

# Comments

This is a chance to create a completely unique space for Wellingtonians where the social areas of Shoreland Park meet the beach and sea.

Heavy vehicle traffic increase

# Comments

A temporary inconvenience that will be outweighed by the greater benefit to the community.

Traffic Safety

## Comments

Cars racing along the esplanade are a threat to children and families crossing between the beach and Shoreland Park.

Amenity Loss (Seawall/Esplanade)

## Comments

Outweighed by the value of a park that runs to the sea.

Amenity Gain (Beach/Dune/Park)

#### Comments

As mentioned above this is a fantastic and unique space that all of Wellington will be able to be proud of.

Do you have any alternative ideas about how to manage long-term costal hazards in the area of Island Bay Esplanade between Brighton Street and the southern end of Shorland Park?

## Comments

Do you have any other comments you would like to make?

#### Comments

Attached Documents

File

## Introduction

Thank you for making a submission on the Wellington City Council's Island Bay Seawall.

Consultation runs until 5.00pm Monday, 10 November 2014.

# Privacy Statement

All submissions (including name and contact details) are published and made available to elected members of the Council and the public. Personal information supplied will be used for the administration and reporting back to elected members of the Council and the public as part of the consultation process. All information collected will be held by Wellington City Council, 101 Wakefield Street, Wellington. Submitters have the right to access and correct personal information.

Submitter Details First Name: Micha Last Name: Redde Street: 18 Bay Lair Suburb: Island Bay City: Wellington Country: New Zeal PostCode: 6023	and			
Daytime Phone: 04				
eMail: michaelrutl	-			
Resident or Ratepa	-			
	Resident		ent ratepayer	Other
	Board Area is your prope			
Eastern	I do not own a prope	erty	Lambton	Northern
Not indicated	Onslow-Western		Outside Wellington	Southern
Wishes to be heard	d:			
Yes				
I do NOT wish to	o speak in support of my	submission	and ask that the following	g submission be
fully considered.			· · · · · · · · · · · · · · · · · · ·	5
Correspondence to	);			
Submitter				
Agent     Both				

Submission

The Council has identified five options to resolve the damage to the Island Bay Seawall. Please indicate how you feel about each option below:

Option 1: Status quo (click 'Option 1' to view aerial photo.)

- Strongly agree
- Agree
- Neutral
- Disagree
- Strongly disagree

Fix the wall and provide a buffer by adding sand to the narrowest part of the beach where the wall is the most vulnerable to large waves and storm surge.

- Strongly agree
- Agree
- Neutral
- Disagree
- Strongly disagree

Option 3: Increase the size of the beach (click 'Option 3' to view aerial photo.)

Relocate the wall and road further inland to match the natural contour of the beach.

- Strongly agree
- Agree
- Neutral
- Disagree
- Strongly disagree

**Option 4**: Close part of The Esplanade and connect Shorland Park to the beach (*click 'Option 4' to view aerial photo.*)

Remove a section of seawall, close a part of the road and restore some coastal dunes - this option closes part of The Esplanade in front of Shorland Park.

- Strongly agree
- Agree
- Neutral
- Disagree
- Strongly disagree

Option 5: Close part of The Esplanade and the intersection between Reef Street and The Esplanade and connect the beach to Shorland Park (*click 'Option 5' to view aerial photo.*)

Remove a section of seawell, close some local roads and establish some coastal dune systems linking the beach with Shorland Park - this option closes part of The Esplanade and the Reef Street and The Esplanade intersection.

- Strongly agree
- Agree
- Neutral
- Disagree
- Strongly disagree

Do you have any feedback or comments on the five options that have been identified?

(\*please indicate which option you are referring to)

# Comments

In principle I quite liked option 3, but the cost is really quite prohibitive at present. I favour option 1 as far the cheapest option, and the quickest to complete (should have been completed last summer, rather than still waiting for action almost 18 months after the storm). The wall is clearly vulnerable to damage in very severe storms, but this was the first destruction in 80 years or more, despite eg the Wahine storm. I also acknowledge the possibility of climate change raising sea levels over time. At present, that is simply a possibility/forecast, and the implications for the beach are some years/decades into the future. Using, say, a 8 per cent real discount rate (as Treasury requires for central govt project evaluation), any significant spending to deal with climate change issues should be deferred for several decades. As the cost of restoring the seawall in quite low, even if some other option has to be adopted 15 years hence, it will still have proved cheaper to wait. I am not in favour of options 4 and 5. Not only will they further reduce parking at the beach, and route traffic through more residential areas (slowing each journey), but they would also change the character of the beach/park/neighbourhood relative to the model that has worked well for decades. And the cost is not inconsiderable.

Do you have a preferred option and can you tell us more about why you chose your preferred option?

What are the things that are important to you in making your decision?

#### Comments

Option 1 is my preferred option, largely on grounds of costs - both immediate costs, and discounting into the future the possible adverse effects of climate change.

Heavy vehicle traffic increase

#### Comments

It would be undesirable to route heavy traffic along Reef St and The Parade/Derwent St

Traffic Safety

Comments

Amenity Loss (Seawall/Esplanade)

Comments

Amenity Gain (Beach/Dune/Park)

#### Comments

I'm not convinced there would be material amenity gain - the existing model works well; the beach is never that crowded (and my family are regular users), and the separation of beach and park is often quite advantageous (keeping different types of users in different places, unless they consciously change over). Also the ability to drive around continuous coast is itself an amenity to sightseeing drivers.

Do you have any alternative ideas about how to manage long-term costal hazards in the area of Island Bay Esplanade between Brighton Street and the southern end of Shorland Park?

## Comments

If the sea level does rise materially in future decades, option 3 looks to be a sensible option. But the costs are high - the real discounted value of deferring the project for, say, 20 years, is a saving of some 75% relative to doing the project now.

Do you have any other comments you would like to make?

#### Comments

Attached Documents

File

No records to display.



#### Introduction

Thank you for making a submission on the Wellington City Council's Island Bay Seawall.

Consultation runs until 5.00pm Monday, 10 November 2014.

#### Privacy Statement

All submissions (including name and contact details) are published and made available to elected members of the Council and the public. Personal information supplied will be used for the administration and reporting back to elected members of the Council and the public as part of the consultation process. All information collected will be held by Wellington City Council, 101 Wakefield Street, Wellington. Submitters have the right to access and correct personal information.

Submitter Details First Name: Eva Last Name: Mengwasser Street: Suburb: City: Country: PostCode: 6023 Resident or Ratepayer:		
	Non-resident ratepayer	Other
Which Community Board Area is your pro	perty in?	
Eastern I do not own a pro	perty Cambton	Northern
Not indicated Onslow-Western	Outside Wellington	Southern
Wishes to be heard:		
Yes		
I do NOT wish to speak in support of m	y submission and ask that the following	submission be
fully considered.		
Correspondence to:		
Submitter		
Agent		
Both		

Submission

The Council has identified five options to resolve the damage to the Island Bay Seawall. Please indicate how you feel about each option below:

Option 1: Status quo (click 'Option 1' to view aerial photo.)

Retain the seawall in its present alignment and rebuild the damaged section of the wall to meet the current building code specifications.

- Strongly agree
- Agree
- Neutral
- Disagree
- Strongly disagree

Option 2: Fix the wall and add sand to the beach (click 'Option 2' to view aerial photo.)

- Strongly agree
- Agree
- Neutral
- Disagree
- Strongly disagree

Option 3: Increase the size of the beach (click 'Option 3' to view aerial photo.)

Relocate the wall and road further inland to match the natural contour of the beach.

- Strongly agree
- Agree
- Neutral
- C Disagree
- Strongly disagree

**Option 4**: Close part of The Esplanade and connect Shorland Park to the beach (*click 'Option 4' to view aerial photo.*)

Remove a section of seawall, close a part of the road and restore some coastal dunes - this option closes part of The Esplanade in front of Shorland Park.

- Strongly agree
- Agree
- Neutral
- Disagree
- Strongly disagree

Option 5: Close part of The Esplanade and the intersection between Reef Street and The Esplanade and connect the beach to Shorland Park (*click 'Option 5' to view aerial photo.*)

Remove a section of seawell, close some local roads and establish some coastal dune systems linking the beach with Shorland Park - this option closes part of The Esplanade and the Reef Street and The Esplanade intersection.

- Strongly agree
- Agree
- Neutral
- Disagree
- Strongly disagree

Do you have any feedback or comments on the five options that have been identified?

(\*please indicate which option you are referring to)

Comments

Do you have a preferred option and can you tell us more about why you chose your preferred option?

What are the things that are important to you in making your decision?

# Comments

I see this as a fantastic opportunity to make Island Bay a family friendly suburb with a great parkbeach connection. I also consider this an important decision towards issues of climate change which our city will be encountering more and more. I consider option 4 or 5 most appropriate to acknowledge and deal with issues we will face in the future. For me as an Island Bay resident and parent I see this as a minimal invasion on the 'coastal road around the bays' considering the benefits gained through joining the park and the beach. People can still enjoy the drive around the bays and can have a break in Island bay to enjoy our beautiful community. I also see it as a potential economic asset for our community, with potential cafes etc being introduced as well.

Heavy vehicle traffic increase

# Comments

It is certainly a consideration that needs to be taken seriously. I do think the option of keeping Reef St open is probably a better one for the traffic, as the corners of these Streets are wide and could easily be adjusted for bigger traffic.

Traffic Safety

## Comments

I think with some roundabouts and pedestrian crossings the whole thing could be managed well. I think the current situation is very unsafe, the traffic flies through the bay. The little detour would slow down traffic and make it safer.

Amenity Loss (Seawall/Esplanade)

# Comments

I think people who wish to have the wall for historic reasons can be content with a small part of the wall that will stay, we could put it on display for them, then they can go and visit it!

Amenity Gain (Beach/Dune/Park)

# Comments

I think there will be a great amenity gain with a unique feature nowhere else in Wellington. It is such a treat to have beach access without a road in-between, for instance up in Kapiti where we visit a lot, it makes such a difference for the attractiveness of a community, and would just be such an asset to Wellington.

Do you have any alternative ideas about how to manage long-term costal hazards in the area of Island Bay Esplanade between Brighton Street and the southern end of Shorland Park?

# Comments

# Island Bay Seawall from Mengwasser, Eva

Do you have any other comments you would like to make?

#### Comments

**Attached Documents** 

File

No records to display.





#### Introduction

Thank you for making a submission on the Wellington City Council's Island Bay Seawall.

Consultation runs until 5.00pm Monday, 10 November 2014.

#### Privacy Statement

All submissions (including name and contact details) are published and made available to elected members of the Council and the public. Personal information supplied will be used for the administration and reporting back to elected members of the Council and the public as part of the consultation process. All information collected will be held by Wellington City Council, 101 Wakefield Street, Wellington. Submitters have the right to access and correct personal information.

Submitter Details First Name: Russel Last Name: Kelly Street:8B Severn S Suburb:Island Bay City:Wellington Country:New Zeala PostCode: 6023 Daytime Phone: (04 Mobile: 021 212 398 eMail: russellkelly Resident or Ratepa	Street and 1) 383 5965 88 @xtra.co.nz		
<ul> <li>Ratepayer</li> </ul>		ident ratepayer	Other
	Board Area is your property in?	dent ratepayer	Other
	I do not own a property	Lambton	Northern
	Onslow-Western	Outside Wellington	Southern
Wishes to be heard		e ale de l'i en gioli	
• Yes	-		
	speak in support of my submissi	on and ask that the following	submission be
fully considered.			
Correspondence to:			
Submitter			
Agent			
Both			

Submission

The Council has identified five options to resolve the damage to the Island Bay Seawall. Please indicate how you feel about each option below:

Option 1: Status quo (click 'Option 1' to view aerial photo.)

- Strongly agree
- Agree
- Neutral
- Disagree
- Strongly disagree

Option 2: Fix the wall and add sand to the beach (click 'Option 2' to view aerial photo.)

Fix the wall and provide a buffer by adding sand to the narrowest part of the beach where the wall is the most vulnerable to large waves and storm surge.

- Strongly agree
- Agree
- Neutral
- Disagree
- Strongly disagree

Option 3: Increase the size of the beach (click 'Option 3' to view aerial photo.)

Relocate the wall and road further inland to match the natural contour of the beach.

- Strongly agree
- Agree
- Neutral
- Disagree
- Strongly disagree

**Option 4**: Close part of The Esplanade and connect Shorland Park to the beach (*click 'Option 4' to view aerial photo.*)

Remove a section of seawall, close a part of the road and restore some coastal dunes - this option closes part of The Esplanade in front of Shorland Park.

- Strongly agree
- Agree
- Neutral
- Disagree
- Strongly disagree

Option 5: Close part of The Esplanade and the intersection between Reef Street and The Esplanade and connect the beach to Shorland Park (*click 'Option 5' to view aerial photo.*)

Remove a section of seawell, close some local roads and establish some coastal dune systems linking the beach with Shorland Park - this option closes part of The Esplanade and the Reef Street and The Esplanade intersection.

- Strongly agree
- Agree
- Neutral
- Disagree
- Strongly disagree

Do you have any feedback or comments on the five options that have been identified?

#### Island Bay Seawall from Kelly, Russell

(\*please indicate which option you are referring to)

## Comments

Option 1 - Will mean revisiting this problem the next time Wellington has a significant storm event, which will be more often as sea levels rise. Option 2 - Is dumping massive amounts of sand even allowed in a Marine Reserve? Option 3 - Makes some sense to follow the natural contour of the bay, but comes at the unacceptable cost of reducing the size of Shorland Park. Option 5 - Would make a great park and beach, but the traffic impact on Trent St and The Parade intersection would be considerable.

Do you have a preferred option and can you tell us more about why you chose your preferred option?

What are the things that are important to you in making your decision?

## Comments

Option 4 is my preferred option. I feel that this is a unique opportunity to improve the amenity value of both the beach and Shorland Park.

Heavy vehicle traffic increase

#### Comments

Reef St is a very wide street so should be able to handle the increased traffic. Traffic calming measures would be needed along lower Derwent St.

Traffic Safety

#### Comments

The intersection of Reef St and the Parade would need to be redesigned to allow safe road crossing and turning.

Amenity Loss (Seawall/Esplanade)

#### Comments

Option 4 retains a significant section of the Seawall and still allows for beachside parking.

Amenity Gain (Beach/Dune/Park)

# Comments

Having Shorland Park joined to the beach will create a unique and exciting Wellington amenity. The duneland will allow a more natural transition from the beach to the Park and will be safer for users who will no longer have to cross the Esplanade. The dunes will help the South Coast cope with sea level rise and will allow for the revegetation of local coastal species.

Do you have any alternative ideas about how to manage long-term costal hazards in the area of Island Bay Esplanade between Brighton Street and the southern end of Shorland Park?

# Comments

Created by WCC Online submissions Page 3 of 4

Do you have any other comments you would like to make?

# Comments

Shorland Park was gifted to the people of Wellington. Decreasing the size of the Park should be a last resort.

Attached Documents

File

No records to display.

# 246

#### Introduction

Thank you for making a submission on the Wellington City Council's Island Bay Seawall.

Consultation runs until 5.00pm Monday, 10 November 2014.

#### Privacy Statement

All submissions (including name and contact details) are published and made available to elected members of the Council and the public. Personal information supplied will be used for the administration and reporting back to elected members of the Council and the public as part of the consultation process. All information collected will be held by Wellington City Council, 101 Wakefield Street, Wellington. Submitters have the right to access and correct personal information.

Submitter Details First Name: Bernhardt Last Name: Schiftner Organisation: self imployed Street:6 b Suburb: Brooklyn City: Wellington Country:nz PostCode: 6021 Daytime Phone: 049344740 eMail: bschift@paradise.net.nz Resident or Ratepayer: Other Ratepayer
Resident Non-resident ratepayer Which Community Board Area is your property in? Lambton Eastern
I do not own a property Northern Not indicated Onslow-Western Outside Wellington Southern Wishes to be heard: Yes <sup>6</sup> I do NOT wish to speak in support of my submission and ask that the following submission be fully considered. Correspondence to: Submitter Agent Both

Submission

The Council has identified five options to resolve the damage to the Island Bay Seawall. Please indicate how you feel about each option below:

Option 1: Status quo (click 'Option 1' to view aerial photo.)

- Strongly agree
- Agree
- Neutral
- Disagree
- Strongly disagree

Option 2: Fix the wall and add sand to the beach (click 'Option 2' to view aerial photo.)

Fix the wall and provide a buffer by adding sand to the narrowest part of the beach where the wall is the most vulnerable to large waves and storm surge.

- Strongly agree
- Agree
- Neutral
- C Disagree
- Strongly disagree

Option 3: Increase the size of the beach (click 'Option 3' to view aerial photo.)

Relocate the wall and road further inland to match the natural contour of the beach.

- Strongly agree
- Agree
- Neutral
- Disagree
- Strongly disagree

**Option 4**: Close part of The Esplanade and connect Shorland Park to the beach (*click 'Option 4' to view aerial photo.*)

Remove a section of seawall, close a part of the road and restore some coastal dunes - this option closes part of The Esplanade in front of Shorland Park.

- Strongly agree
- Agree
- Neutral
- Disagree
- Strongly disagree

Option 5: Close part of The Esplanade and the intersection between Reef Street and The Esplanade and connect the beach to Shorland Park (*click 'Option 5' to view aerial photo.*)

Remove a section of seawell, close some local roads and establish some coastal dune systems linking the beach with Shorland Park - this option closes part of The Esplanade and the Reef Street and The Esplanade intersection.

- Strongly agree
- Agree
- Neutral
- Disagree
- Strongly disagree

Do you have any feedback or comments on the five options that have been identified?

(\*please indicate which option you are referring to)

## Comments

Do you have a preferred option and can you tell us more about why you chose your preferred option?

What are the things that are important to you in making your decision?

## Comments

Heavy vehicle traffic increase

## Comments

Traffic Safety

Comments

Amenity Loss (Seawall/Esplanade)

## Comments

Amenity Gain (Beach/Dune/Park)

#### Comments

Do you have any alternative ideas about how to manage long-term costal hazards in the area of Island Bay Esplanade between Brighton Street and the southern end of Shorland Park?

#### Comments

Do you have any other comments you would like to make?

# Comments

## Attached Documents

File No records to display.

# 247

#### Introduction

Thank you for making a submission on the Wellington City Council's Island Bay Seawall.

Consultation runs until 5.00pm Monday, 10 November 2014.

#### Privacy Statement

All submissions (including name and contact details) are published and made available to elected members of the Council and the public. Personal information supplied will be used for the administration and reporting back to elected members of the Council and the public as part of the consultation process. All information collected will be held by Wellington City Council, 101 Wakefield Street, Wellington. Submitters have the right to access and correct personal information.

Submitter Details First Name: Caitlin Last Name: Cherry Street:193 Buckley Suburb:Southgate City:Wellington Country: PostCode: 6023 Daytime Phone: 04 Mobile: 027 25 111 eMail: cherry.lynch Resident or Ratepa	v Road 934 8851 34 n@clear.net.nz		
<ul> <li>Ratepayer</li> </ul>	-	dent ratepayer	Other
1	Board Area is your property in?	achtratopayor	Othor
	I do not own a property	Lambton	Northern
	Conslow-Western	Outside Wellington	Southern
Wishes to be heard	:	3.	
• Yes			
I do NOT wish to	speak in support of my submission	on and ask that the following	submission be
fully considered.			
Correspondence to:	:		
Submitter			
Agent			
Both			

Submission

The Council has identified five options to resolve the damage to the Island Bay Seawall. Please indicate how you feel about each option below:

Option 1: Status quo (click 'Option 1' to view aerial photo.)

- Strongly agree
- Agree
- Neutral
- Disagree
- Strongly disagree

Option 2: Fix the wall and add sand to the beach (click 'Option 2' to view aerial photo.)

Fix the wall and provide a buffer by adding sand to the narrowest part of the beach where the wall is the most vulnerable to large waves and storm surge.

- Strongly agree
- Agree
- Neutral
- Disagree
- Strongly disagree

Option 3: Increase the size of the beach (click 'Option 3' to view aerial photo.)

Relocate the wall and road further inland to match the natural contour of the beach.

- Strongly agree
- Agree
- Neutral
- Disagree
- Strongly disagree

**Option 4**: Close part of The Esplanade and connect Shorland Park to the beach (*click 'Option 4' to view aerial photo.*)

Remove a section of seawall, close a part of the road and restore some coastal dunes - this option closes part of The Esplanade in front of Shorland Park.

- Strongly agree
- Agree
- Neutral
- Disagree
- Strongly disagree

Option 5: Close part of The Esplanade and the intersection between Reef Street and The Esplanade and connect the beach to Shorland Park (*click 'Option 5' to view aerial photo.*)

Remove a section of seawell, close some local roads and establish some coastal dune systems linking the beach with Shorland Park - this option closes part of The Esplanade and the Reef Street and The Esplanade intersection.

- Strongly agree
- Agree
- Neutral
- Disagree
- Strongly disagree

Do you have any feedback or comments on the five options that have been identified?

(\*please indicate which option you are referring to)

## Comments

The hyperlinks above do not work!

Do you have a preferred option and can you tell us more about why you chose your preferred option?

What are the things that are important to you in making your decision?

## Comments

I prefer Option 4. I like the idea of an accessible beach, further from the road, and I am happy with traffic being redirected through reef street. I do not like optin 5 as i think it is unfair to disrupt traffic too much through what are now quiet suburban streets like trent street. It is also important to me to restore the natural dunes and grasses to protect the coastline. I really like the walkway too!

Heavy vehicle traffic increase

## Comments

Traffic Safety

#### Comments

Option 4 will improve traffic safety by the beach - kids wont have to cross the road to get there

Amenity Loss (Seawall/Esplanade)

#### Comments

Amenity Gain (Beach/Dune/Park)

Comments Great!

Do you have any alternative ideas about how to manage long-term costal hazards in the area of Island Bay Esplanade between Brighton Street and the southern end of Shorland Park?

#### Comments

Do you have any other comments you would like to make?

#### Comments

Attached Documents

File

No records to display.



#### Introduction

Thank you for making a submission on the Wellington City Council's Island Bay Seawall.

Consultation runs until 5.00pm Monday, 10 November 2014.

#### Privacy Statement

All submissions (including name and contact details) are published and made available to elected members of the Council and the public. Personal information supplied will be used for the administration and reporting back to elected members of the Council and the public as part of the consultation process. All information collected will be held by Wellington City Council, 101 Wakefield Street, Wellington. Submitters have the right to access and correct personal information.

Submitter Details First Name: Jo Last Name: Guard Street:2 Oku Street Suburb:Island Bay City:Wellington Country: PostCode: 6023 Daytime Phone: 048178582 Mobile: 0272818590 eMail: Joguardnz@gmail.com Resident or Ratepayer:		
Ratepayer Resident Non-resident	ratonavor	Other
Which Community Board Area is your property in?	Тасераует	Other
	Lambton	Northern
	Outside Wellington	Southern
Wishes to be heard:	Outside Weinington	Southern
Ý Yes		
<ul> <li>I do NOT wish to speak in support of my submission an fully considered.</li> <li>Correspondence to:</li> <li>Submitter</li> <li>Agent</li> <li>Both</li> </ul>	nd ask that the following su	ubmission be

Submission

The Council has identified five options to resolve the damage to the Island Bay Seawall. Please indicate how you feel about each option below:

Option 1: Status quo (click 'Option 1' to view aerial photo.)

- Strongly agree
- Agree
- Neutral
- Disagree
- Strongly disagree

Option 2: Fix the wall and add sand to the beach (click 'Option 2' to view aerial photo.)

Fix the wall and provide a buffer by adding sand to the narrowest part of the beach where the wall is the most vulnerable to large waves and storm surge.

- Strongly agree
- Agree
- Neutral
- Disagree
- Strongly disagree

Option 3: Increase the size of the beach (click 'Option 3' to view aerial photo.)

Relocate the wall and road further inland to match the natural contour of the beach.

- Strongly agree
- Agree
- Neutral
- Disagree
- Strongly disagree

**Option 4**: Close part of The Esplanade and connect Shorland Park to the beach (*click 'Option 4' to view aerial photo.*)

Remove a section of seawall, close a part of the road and restore some coastal dunes - this option closes part of The Esplanade in front of Shorland Park.

- Strongly agree
- Agree
- Neutral
- Disagree
- Strongly disagree

Option 5: Close part of The Esplanade and the intersection between Reef Street and The Esplanade and connect the beach to Shorland Park (*click 'Option 5' to view aerial photo.*)

Remove a section of seawell, close some local roads and establish some coastal dune systems linking the beach with Shorland Park - this option closes part of The Esplanade and the Reef Street and The Esplanade intersection.

- Strongly agree
- Agree
- Neutral
- Disagree
- Strongly disagree

Do you have any feedback or comments on the five options that have been identified?

#### Island Bay Seawall from Guard, Jo

(\*please indicate which option you are referring to)

#### Comments

The original beach would not have had a straight section of road cutting across it. The best option is to restore the shape of the beach to a more natural setting and design the road as it would be designed in modern conditions ie. following the natural contour of the beach. This would preserve the continuity of the coastal 'Round the bays drive' so popular with cyclists and drivers.

Do you have a preferred option and can you tell us more about why you chose your preferred option?

What are the things that are important to you in making your decision?

#### Comments

My preferred option is option 3 for the reasons outlined above.

Heavy vehicle traffic increase

#### Comments

The above rational would not change current traffic conditions.

Traffic Safety

#### Comments

The road would be less likely to be covered in sand during storm conditions, therefore possibly increasing safety.

Amenity Loss (Seawall/Esplanade)

#### Comments

Option 3 will mean the sea wall is less likely to sustain damage as it would follow the natural contours of the beach. Just fixing the existing wall will ultimately result in similar damage in future.

Amenity Gain (Beach/Dune/Park)

#### Comments

Option 3 would restore the beach to its natural contour and therefore be a more sustainable option in the long term.

Do you have any alternative ideas about how to manage long-term costal hazards in the area of Island Bay Esplanade between Brighton Street and the southern end of Shorland Park?

Comments

No

Do you have any other comments you would like to make?

#### Comments

## Island Bay Seawall from Guard, Jo

I work in civil defence emergency management and work with risk reduction, readiness, response and recovery in mind. This is a case where we have a fantastic opportunity to reduce risk by restoring the natural contour of the beach and therefore mitigating the risk of further sea wall damage.

#### **Attached Documents**

File

No records to display.



#### Introduction

Thank you for making a submission on the Wellington City Council's Island Bay Seawall.

Consultation runs until 5.00pm Monday, 10 November 2014.

#### Privacy Statement

All submissions (including name and contact details) are published and made available to elected members of the Council and the public. Personal information supplied will be used for the administration and reporting back to elected members of the Council and the public as part of the consultation process. All information collected will be held by Wellington City Council, 101 Wakefield Street, Wellington. Submitters have the right to access and correct personal information.

Resident or Ratepayer:          • Ratepayer         • Resident         • Non-resident ratepayer         • Other         Which Community Board Area is your property in?         • Eastern         • I do not own a property         • Lambton         • Northern         • Northern         • Outlaide Walliagter         • Outlaider         • Outlaider         • Outlaider         • Outl	
Which Community Board Area is your property in?         Eastern       I do not own a property         Lambton       Northern	
Eastern         I do not own a property         Lambton         Northern	
Not indicated     Onslow-Western     Outside Wellington     Southern	
Wishes to be heard:	
• Yes	
<sup>•</sup> I do NOT wish to speak in support of my submission and ask that the following submission be fully considered.	
Correspondence to:	
© Submitter	
Agent	
© Both	

Submission

The Council has identified five options to resolve the damage to the Island Bay Seawall. Please indicate how you feel about each option below:

Option 1: Status quo (click 'Option 1' to view aerial photo.)

- Strongly agree
- Agree
- Neutral
- Disagree
- Strongly disagree

Fix the wall and provide a buffer by adding sand to the narrowest part of the beach where the wall is the most vulnerable to large waves and storm surge.

- Strongly agree
- Agree
- Neutral
- Disagree
- Strongly disagree

Option 3: Increase the size of the beach (click 'Option 3' to view aerial photo.)

Relocate the wall and road further inland to match the natural contour of the beach.

- Strongly agree
- Agree
- Neutral
- Disagree
- Strongly disagree

**Option 4**: Close part of The Esplanade and connect Shorland Park to the beach (*click 'Option 4' to view aerial photo.*)

Remove a section of seawall, close a part of the road and restore some coastal dunes - this option closes part of The Esplanade in front of Shorland Park.

- Strongly agree
- Agree
- Neutral
- Disagree
- Strongly disagree

Option 5: Close part of The Esplanade and the intersection between Reef Street and The Esplanade and connect the beach to Shorland Park (*click 'Option 5' to view aerial photo.*)

Remove a section of seawell, close some local roads and establish some coastal dune systems linking the beach with Shorland Park - this option closes part of The Esplanade and the Reef Street and The Esplanade intersection.

- Strongly agree
- Agree
- Neutral
- Disagree
- Strongly disagree

Do you have any feedback or comments on the five options that have been identified?

(\*please indicate which option you are referring to)

# Comments

I am disappointed with the options presented. I dont think they fully consider the physical, ecological, and social implications. I saw this as an opportunity to think strategical about climate change mitigation, the next 20-30 years for this coastal environment and and what is required to support community resilience. I think all the proposals/ options presented are dated in there thinking and do not reflect the current international thinking or best practice. Some of the studios that are developing innovation and practical long-term solutions in this space include Kate Orff's Scape in New York (http://www.scapestudio.com/projects/living-breakwaters/), MIT CAU, WXY/West 8 (http://www.rebuildbydesign.org/project/wxywest-8-final-proposal/#details) and Sasaki/Rutgers/Arup (http://www.rebuildbydesign.org/project/sasakirutgersarup-final-proposal/). From my reading of the proposals / options there seems to have been limited investigation into international best practice, such as the examples I provided above. If both the back dune and fore dune systems are not reestablished you are going to have ongoing issues with erosion. Beach nourishment has some negative ecological implications and is not a long term solution it is more of a band-aid. With increased likelihood of storm events into the future, I do not think any of your options go far enough to consider how you are going to reduce wave energy, reduce flooding risk and protect infrastructure long-term. I would like to have seen / think you need to re-look at the options to include some sort of submerged soft reefs, living breaks (habitat breakwaters) or similar to help dissipate the potential future storm surges and disperse tidal energy, which will reduce erosion, otherwise how are you providing a long-term solution? It seems that your Tonkin & Taylor consultants have stuck with conservative and dated thinking from the 1990's, which is disappointing and will result in a missed opportunity for Wellington. I am happy to discuss any of these ideas. I was in New York earlier this year and attending an international symposium on Urban Nature at which I met a number of the people involved in the NY coastal rebuild projects, its a shame that the Wellington Council is not reaching out to find innovative solutions as these are all very approachable people with creative, innovative and practical ideas. I hope you consider a more strategic approach and revise your options. Regards Michelle Pawson BSc, PGDipSci, MSc, MPlan Director - Hydra Environmental Consultants Ltd.

Do you have a preferred option and can you tell us more about why you chose your preferred option?

What are the things that are important to you in making your decision?

## Comments

The best options presented are Option 4 and 5. But as I have highlighted above, I dont think these go far mitigate future erosion, as they seem to lack the development of a back dune and fore dune system. All proposals lack mitigation from future storm events, such as submerged soft reefs, living breaks (habitat breakwaters) or similar to help dissipate the potential future storm surges and disperse tidal energy. There seems to be little regard for ecological values.

Heavy vehicle traffic increase

Comments

Traffic Safety

## Comments

It would be good to see cycle lanes included in any re-work of road networks or changes to traffic networks.

## Island Bay Seawall from Pawson, Michelle

## Comments

Ecological restoration should be prioritised over 'amenity loss'. I think it is unrealistic to promote the notion of a lovely sandy beach in a exposed rocky coastline long-term, the community perspective on this needs to be changed through education.

Amenity Gain (Beach/Dune/Park)

#### Comments

Climate change mitigation and enduring solutions should be the priority here, anything can be made to look pretty if you have some clever designers in the mix.

Do you have any alternative ideas about how to manage long-term costal hazards in the area of Island Bay Esplanade between Brighton Street and the southern end of Shorland Park?

## Comments

As per my comments above: I saw this as an opportunity to think strategical about climate change mitigation, the next 20-30years for this coastal environment and what is required to support community resilience. I think all the proposals/ options presented are dated in there thinking and do not reflect the current international thinking or best practice. Some of the studios that are developing innovation and practical long-term solutions in this space include Kate Orff's Scape in New York (http://www.scapestudio.com/projects/living-breakwaters/), MIT CAU, WXY/West 8 (http://www.rebuildbydesign.org/project/wxywest-8-final-proposal/#details) and Sasaki/Rutgers/Arup (http://www.rebuildbydesign.org/project/sasakirutgersarup-final-proposal/). From my reading of the proposals / options there seems to have been limited investigation into international best practice, such as the examples I provided above. If both the back dune and fore dune systems are not reestablished you are going to have ongoing issues with erosion. Beach nourishment has some negative ecological implications and is not a long term solution it is more of a band-aid. With increased likelihood of storm events into the future, I do not think any of your options go far enough to consider how you are going to reduce wave energy, reduce flooding risk and protect infrastructure long-term. I would like to have seen / think you need to re-look at the options to include some sort of submerged soft reefs, living breaks (habitat breakwaters) or similar to help dissipate the potential future storm surges and disperse tidal energy, which will reduce erosion, otherwise how are you providing a long-term solution?

Do you have any other comments you would like to make?

#### Comments

#### Attached Documents

File

No records to display



#### Introduction

Thank you for making a submission on the Wellington City Council's Island Bay Seawall.

Consultation runs until 5.00pm Monday, 10 November 2014.

#### **Privacy Statement**

All submissions (including name and contact details) are published and made available to elected members of the Council and the public. Personal information supplied will be used for the administration and reporting back to elected members of the Council and the public as part of the consultation process. All information collected will be held by Wellington City Council, 101 Wakefield Street, Wellington. Submitters have the right to access and correct personal information.

Resident or Ratepayer: Ratepayer Resident Non-resident ratepayer Other Which Community Board Area is your property in? Eastern I do not own a property Lambton Northern Not indicated Onslow-Western Outside Wellington Southern Wishes to be heard: Yes I do NOT wish to speak in support of my submission and ask that the following submission be fully considered. Correspondence to: Submitter Agent Both	Submitter Details First Name: Timon Last Name: Wilkins Street:Flat 3, 1 Milr Suburb:Island Bay City:Wellington Country:New Zeala PostCode: 6023 Mobile: 021499483 eMail: timonwilkins	ne Terrace			
Which Community Board Area is your property in? <ul> <li>Eastern</li> <li>I do not own a property</li> <li>Lambton</li> <li>Northern</li> <li>Outside Wellington</li> <li>Southern</li> </ul> Wishes to be heard: <ul> <li>Yes</li> <li>I do NOT wish to speak in support of my submission and ask that the following submission be fully considered.</li> </ul> Correspondence to: <ul> <li>Submitter</li> <li>Agent</li> </ul>		-			
<ul> <li>Eastern</li> <li>I do not own a property</li> <li>Lambton</li> <li>Northern</li> <li>Not indicated</li> <li>Onslow-Western</li> <li>Outside Wellington</li> <li>Southern</li> <li>Wishes to be heard:</li> <li>Yes</li> <li>I do NOT wish to speak in support of my submission and ask that the following submission be fully considered.</li> <li>Correspondence to:</li> <li>Submitter</li> <li>Agent</li> </ul>	Ratepayer	Resident	Non-reside	ent ratepayer	Other
<ul> <li>Not indicated Onslow-Western Outside Wellington Southern</li> <li>Wishes to be heard:</li> <li>Yes</li> <li>I do NOT wish to speak in support of my submission and ask that the following submission be fully considered.</li> <li>Correspondence to:</li> <li>Submitter</li> <li>Agent</li> </ul>	Which Community E	Board Area is your prop	perty in?		
Wishes to be heard: Yes I do NOT wish to speak in support of my submission and ask that the following submission be fully considered. Correspondence to: Submitter Agent			perty	Lambton	Northern
<ul> <li>Yes</li> <li>I do NOT wish to speak in support of my submission and ask that the following submission be fully considered.</li> <li>Correspondence to:</li> <li>Submitter</li> <li>Agent</li> </ul>	Not indicated	Onslow-Western		Outside Wellington	Southern
<ul> <li>I do NOT wish to speak in support of my submission and ask that the following submission be fully considered.</li> <li>Correspondence to:</li> <li>Submitter</li> <li>Agent</li> </ul>		:			
fully considered. Correspondence to: Submitter  Agent	Yes				
Correspondence to: Submitter Agent		speak in support of m	y submission	and ask that the followin	ig submission be
<ul> <li>Submitter</li> <li>Agent</li> </ul>					
<ul> <li>Agent</li> </ul>					
© Both					
	Both				

Submission

The Council has identified five options to resolve the damage to the Island Bay Seawall. Please indicate how you feel about each option below:

Option 1: Status quo (click 'Option 1' to view aerial photo.)

- Strongly agree
- Agree
- Neutral
- Disagree
- Strongly disagree

Fix the wall and provide a buffer by adding sand to the narrowest part of the beach where the wall is the most vulnerable to large waves and storm surge.

- Strongly agree
- Agree
- Neutral
- Disagree
- Strongly disagree

Option 3: Increase the size of the beach (click 'Option 3' to view aerial photo.)

Relocate the wall and road further inland to match the natural contour of the beach.

- Strongly agree
- Agree
- Neutral
- Disagree
- Strongly disagree

**Option 4**: Close part of The Esplanade and connect Shorland Park to the beach (*click 'Option 4' to view aerial photo.*)

Remove a section of seawall, close a part of the road and restore some coastal dunes - this option closes part of The Esplanade in front of Shorland Park.

- Strongly agree
- Agree
- Neutral
- Disagree
- G Strongly disagree

Option 5: Close part of The Esplanade and the intersection between Reef Street and The Esplanade and connect the beach to Shorland Park (*click 'Option 5' to view aerial photo.*)

Remove a section of seawell, close some local roads and establish some coastal dune systems linking the beach with Shorland Park - this option closes part of The Esplanade and the Reef Street and The Esplanade intersection.

- Strongly agree
- Agree
- Neutral
- Disagree
- Strongly disagree

Do you have any feedback or comments on the five options that have been identified?

(\*please indicate which option you are referring to)

#### Comments

Do you have a preferred option and can you tell us more about why you chose your preferred option?

What are the things that are important to you in making your decision?

## Comments

Preferred is option 1. Least cost and least disruption to current uninterrupted coastal road.

Heavy vehicle traffic increase

## Comments

Traffic Safety

Comments

Amenity Loss (Seawall/Esplanade)

Comments

Amenity Gain (Beach/Dune/Park)

## Comments

Do you have any alternative ideas about how to manage long-term costal hazards in the area of Island Bay Esplanade between Brighton Street and the southern end of Shorland Park?

## Comments

Do you have any other comments you would like to make?

# Comments

# Attached Documents

File

No records to display.

# Introduction

Thank you for making a submission on the Wellington City Council's Island Bay Seawall.

Consultation runs until 5.00pm Monday, 10 November 2014.

# Privacy Statement

All submissions (including name and contact details) are published and made available to elected members of the Council and the public. Personal information supplied will be used for the administration and reporting back to elected members of the Council and the public as part of the consultation process. All information collected will be held by Wellington City Council, 101 Wakefield Street, Wellington. Submitters have the right to access and correct personal information.

Submitter Details First Name: Carolin Last Name: Easting Street:7 Cam Street Suburb:Island Bay City:Wellington Country:New Zeala PostCode: 6023 eMail: caroline.eas Resident or Ratepa	g et ind sting@gmail.com		
Ratepayer	Resident Non-resident	dent ratepayer	Other
	Board Area is your property in?		
	I do not own a property	Lambton	Northern
Not indicated	Onslow-Western	Outside Wellington	Southern
Wishes to be heard	:		
Yes			
I do NOT wish to	speak in support of my submission	on and ask that the following	submission be
fully considered.			
Correspondence to:			
Submitter			
Agent			
Both			

Submission

The Council has identified five options to resolve the damage to the Island Bay Seawall. Please indicate how you feel about each option below:

Option 1: Status quo (click 'Option 1' to view aerial photo.)

- Strongly agree
- Agree
- Neutral
- Disagree
- Strongly disagree

- Strongly agree
- Agree
- Neutral
- Disagree
- Strongly disagree

Option 3: Increase the size of the beach (click 'Option 3' to view aerial photo.)

Relocate the wall and road further inland to match the natural contour of the beach.

- Strongly agree
- Agree
- Neutral
- Disagree
- Strongly disagree

Option 4: Close part of The Esplanade and connect Shorland Park to the beach (*click 'Option 4' to view aerial photo.*)

Remove a section of seawall, close a part of the road and restore some coastal dunes - this option closes part of The Esplanade in front of Shorland Park.

- Strongly agree
- Agree
- Neutral
- Disagree
- Strongly disagree

Option 5: Close part of The Esplanade and the intersection between Reef Street and The Esplanade and connect the beach to Shorland Park (*click 'Option 5' to view aerial photo.*)

Remove a section of seawell, close some local roads and establish some coastal dune systems linking the beach with Shorland Park - this option closes part of The Esplanade and the Reef Street and The Esplanade intersection.

- Strongly agree
- Agree
- Neutral
- Disagree
- Strongly disagree

Do you have any feedback or comments on the five options that have been identified?

(\*please indicate which option you are referring to)

#### Isla

Comments	
Do you have a preferred option a option?	nd can you tell us more about why you chose your preferred
What are the things that are impo	ortant to you in making your decision?
<b>Comments</b> It will create a wider recreational a resilience for future weather even	area for the community and provide additional protection and nts.
Heavy vehicle traffic increase	
Comments	
Traffic Safety	
Comments	
Amenity Loss (Seawall/Esplanade	e)
Comments	
Amenity Gain (Beach/Dune/Park)	)
Comments	

Do you have any alternative ideas about how to manage long-term costal hazards in the area of Island Bay Esplanade between Brighton Street and the southern end of Shorland Park?

# Comments

Do you have any other comments you would like to make?

# **Comments**

Please consider community recreational needs ahead of traffic convenience.

# Attached Documents

File

No records to display.

# Introduction

Thank you for making a submission on the Wellington City Council's Island Bay Seawall.

Consultation runs until 5.00pm Monday, 10 November 2014.

# Privacy Statement

All submissions (including name and contact details) are published and made available to elected members of the Council and the public. Personal information supplied will be used for the administration and reporting back to elected members of the Council and the public as part of the consultation process. All information collected will be held by Wellington City Council, 101 Wakefield Street, Wellington. Submitters have the right to access and correct personal information.

Submitter Details First Name: Camero Last Name: Smith Street:7 Cam Street Suburb:Island Bay City:Wellington Country:New Zeala PostCode: 6023 eMail: camsmithnz Resident or Ratepa	et Ind :@gmail.com		
Ratepayer		dent ratepayer	Other
	Board Area is your property in?		
Eastern	I do not own a property	Lambton	Northern
Not indicated	Onslow-Western	Outside Wellington	Southern
Wishes to be heard	:		
Yes			
	speak in support of my submission	on and ask that the following	submission be
fully considered.			
Correspondence to:			
C Submitter			
C Agent			
Both			

Submission

The Council has identified five options to resolve the damage to the Island Bay Seawall. Please indicate how you feel about each option below:

Option 1: Status quo (click 'Option 1' to view aerial photo.)

- Strongly agree
- Agree
- Neutral
- Disagree
- Strongly disagree

- Strongly agree
- Agree
- Neutral
- Disagree
- Strongly disagree

Option 3: Increase the size of the beach (click 'Option 3' to view aerial photo.)

Relocate the wall and road further inland to match the natural contour of the beach.

- Strongly agree
- Agree
- Neutral
- Disagree
- Strongly disagree

**Option 4**: Close part of The Esplanade and connect Shorland Park to the beach (*click 'Option 4' to view aerial photo.*)

Remove a section of seawall, close a part of the road and restore some coastal dunes - this option closes part of The Esplanade in front of Shorland Park.

- Strongly agree
- Agree
- Neutral
- Disagree
- Strongly disagree

Option 5: Close part of The Esplanade and the intersection between Reef Street and The Esplanade and connect the beach to Shorland Park (*click 'Option 5' to view aerial photo.*)

Remove a section of seawell, close some local roads and establish some coastal dune systems linking the beach with Shorland Park - this option closes part of The Esplanade and the Reef Street and The Esplanade intersection.

- Strongly agree
- Agree
- Neutral
- Disagree
- Strongly disagree

Do you have any feedback or comments on the five options that have been identified?

(\*please indicate which option you are referring to)

# Isla

option? What are the things that are important to you in making your decision? Comments Preferred option is 4 because of increased community space, increased pedestrian safety,
Do you have a preferred option and can you tell us more about why you chose your preferred option? What are the things that are important to you in making your decision? <b>Comments</b> Preferred option is 4 because of increased community space, increased pedestrian safety, wonderful opportunity to make it a brilliant area.
<b>Comments</b> Preferred option is 4 because of increased community space, increased pedestrian safety,
Preferred option is 4 because of increased community space, increased pedestrian safety,
Heavy vehicle traffic increase
Comments
Traffic Safety
Comments
Amenity Loss (Seawall/Esplanade)
Comments
Amenity Gain (Beach/Dune/Park)

# **Comments**

Do you have any other comments you would like to make?

# **Comments**

please consider the opportunity to do something wonderful here and place more weight on community space rather than traffic convenience.

# Attached Documents

File

No records to display.

#### Introduction

Thank you for making a submission on the Wellington City Council's Island Bay Seawall.

Consultation runs until 5.00pm Monday, 10 November 2014.

# Privacy Statement

All submissions (including name and contact details) are published and made available to elected members of the Council and the public. Personal information supplied will be used for the administration and reporting back to elected members of the Council and the public as part of the consultation process. All information collected will be held by Wellington City Council, 101 Wakefield Street, Wellington. Submitters have the right to access and correct personal information.

Submitter Details First Name: Sienna Last Name: Kelly Street:8B Severn Street Suburb: Island Bay City: Wellington Country: New Zealand PostCode: 6023 Daytime Phone: 04 383 5965 Mobile: 027 483 5965 eMail: cabbage.tree@hotmail.com Resident or Ratepayer: Other Resident Non-resident ratepayer Ratepayer Which Community Board Area is your property in? I do not own a property Eastern Lambton Northern Not indicated Onslow-Western Outside Wellington Southern Wishes to be heard: Yes <sup>6</sup> I do NOT wish to speak in support of my submission and ask that the following submission be fully considered. Correspondence to: Submitter Agent Both

Submission

The Council has identified five options to resolve the damage to the Island Bay Seawall. Please indicate how you feel about each option below:

Option 1: Status quo (click 'Option 1' to view aerial photo.)

- Strongly agree
- Agree
- Neutral
- <sup>©</sup> Disagree
- Strongly disagree

Fix the wall and provide a buffer by adding sand to the narrowest part of the beach where the wall is the most vulnerable to large waves and storm surge.

- Strongly agree
- Agree
- Neutral
- Disagree
- Strongly disagree

Option 3: Increase the size of the beach (click 'Option 3' to view aerial photo.)

Relocate the wall and road further inland to match the natural contour of the beach.

- Strongly agree
- Agree
- Neutral
- Disagree
- Strongly disagree

Option 4: Close part of The Esplanade and connect Shorland Park to the beach (*click 'Option 4' to view aerial photo.*)

Remove a section of seawall, close a part of the road and restore some coastal dunes - this option closes part of The Esplanade in front of Shorland Park.

- Strongly agree
- Agree
- Neutral
- Disagree
- Strongly disagree

Option 5: Close part of The Esplanade and the intersection between Reef Street and The Esplanade and connect the beach to Shorland Park (*click 'Option 5' to view aerial photo.*)

Remove a section of seawell, close some local roads and establish some coastal dune systems linking the beach with Shorland Park - this option closes part of The Esplanade and the Reef Street and The Esplanade intersection.

- Strongly agree
- Agree
- Neutral
- Disagree
- Strongly disagree

Do you have any feedback or comments on the five options that have been identified?

#### Island Bay Seawall from Kelly, Sienna

(\*please indicate which option you are referring to)

#### Comments

I prefer option 4 because it would be great for the experience of being at the park to be closer to the beach. It is safer for children to not have to cross the road. Having dunes will restore the beach to how it was before human impact and will be better for the environment.

Do you have a preferred option and can you tell us more about why you chose your preferred option?

What are the things that are important to you in making your decision?

#### Comments

The environment and the experience of going to the park and beach, I live in Island Bay so go there.

Heavy vehicle traffic increase

#### Comments

Unlike option 5, Option 4 has less of an impact on redirecting the traffic and it restores the dunes aswell. Option 5 creates dead ends.

#### Traffic Safety

#### Comments

Option 4 will make being at the beach and park safer for children.

Amenity Loss (Seawall/Esplanade)

# Comments

Not all of the seawall is going, its just part of it. Because of climate change, rising sea levels will break the wall down as storms become more commen. The seawall isnt going to last forever whether we like it or not but joining the park with the beach will have a huge positive effect on anyone visiting the park.

Amenity Gain (Beach/Dune/Park)

**Comments** Restoring the dunes is good for this.

Do you have any alternative ideas about how to manage long-term costal hazards in the area of Island Bay Esplanade between Brighton Street and the southern end of Shorland Park?

#### Comments

annual beach clean days

Do you have any other comments you would like to make?

# Island Bay Seawall from Kelly, Sienna

Comments Attached Documents

File

No records to display.

253

# 254

#### Introduction

Thank you for making a submission on the Wellington City Council's Island Bay Seawall.

Consultation runs until 5.00pm Monday, 10 November 2014.

#### Privacy Statement

All submissions (including name and contact details) are published and made available to elected members of the Council and the public. Personal information supplied will be used for the administration and reporting back to elected members of the Council and the public as part of the consultation process. All information collected will be held by Wellington City Council, 101 Wakefield Street, Wellington. Submitters have the right to access and correct personal information.

Submitter Details First Name: Mike Last Name: Frew On behalf of: I have separately emailed details of Street:53 Ribble Street Suburb:Island Bay City:Wellington Country:New Zealand PostCode: 6023 Mobile: 0276109969 eMail: mj.frew@gmail.com Resident or Ratepayer:	a petition I organised	
Ratepayer Resident Non-resi	dent ratepaver	Other
Which Community Board Area is your property in?		
Eastern     I do not own a property	Lambton	Northern
Not indicated	Outside Wellington	Southern
Wishes to be heard:		
• Yes		
I do NOT wish to speak in support of my submission	on and ask that the following	submission be
fully considered.		
Correspondence to:		
Submitter		
Agent		
C Both		
Submission		

The Council has identified five options to resolve the damage to the Island Bay Seawall. Please indicate how you feel about each option below:

Option 1: Status quo (click 'Option 1' to view aerial photo.)

- Strongly agree
- Agree
- Neutral
- Disagree
- Strongly disagree

Fix the wall and provide a buffer by adding sand to the narrowest part of the beach where the wall is the most vulnerable to large waves and storm surge.

- Strongly agree
- Agree
- Neutral
- Disagree
- Strongly disagree

Option 3: Increase the size of the beach (click 'Option 3' to view aerial photo.)

Relocate the wall and road further inland to match the natural contour of the beach.

- Strongly agree
- Agree
- Neutral
- Disagree
- Strongly disagree

**Option 4**: Close part of The Esplanade and connect Shorland Park to the beach (*click 'Option 4' to view aerial photo.*)

Remove a section of seawall, close a part of the road and restore some coastal dunes - this option closes part of The Esplanade in front of Shorland Park.

- Strongly agree
- Agree
- Neutral
- Disagree
- Strongly disagree

Option 5: Close part of The Esplanade and the intersection between Reef Street and The Esplanade and connect the beach to Shorland Park (*click 'Option 5' to view aerial photo.*)

Remove a section of seawell, close some local roads and establish some coastal dune systems linking the beach with Shorland Park - this option closes part of The Esplanade and the Reef Street and The Esplanade intersection.

- Strongly agree
- Agree
- Neutral
- Disagree
- Strongly disagree

Do you have any feedback or comments on the five options that have been identified?

#### Island Bay Seawall from Frew, Mike

(\*please indicate which option you are referring to)

#### Comments

+ Of primary importance is: 'how do we want to utilise our waterfont area?' + I want to see a coherent public space, sot a series of fragmented public spaces + Consultation based on five options isn't the best way of working out best use of our waterfront area. It does and has polarised opinion. Opinion becomes position and a deterrent to dialogue. I am as guilty as any! + The best option for hazard defence is to remove the wall + Establishing dunes is the most flexible long term solution. Dunes can be an effective hazard defence and also better enhance public amenity. Dunes are a more flexible option in the face of uncertainty of impact of climate change. + Options 1 and 2 will likely result in loss of a valuable piece of beach within 20-40 years. The beach is much more valuable than even a heritage wall. + I have heard a lot about option 3 being a compromise. I reject that proposition as option 3 maintains the park/beach barrier. It also reduces recreation area available at the park.

Do you have a preferred option and can you tell us more about why you chose your preferred option?

What are the things that are important to you in making your decision?

#### Comments

Option four, because it allows for development of a coherent beach/park public space, and doesn't saddle Trent Street with all of the traffic.

Heavy vehicle traffic increase

#### Comments

Heavy traffic is no more of a concern than general traffic. WCC traffic staff are better placed to offer advice/solutions.

Traffic Safety

# Comments

It is currently unsafe crossing The Esplanade between the park and the beach. The road is an unnecessary barrier between two public spaces which could work brilliantly as one.

Amenity Loss (Seawall/Esplanade)

#### Comments

I prefer a more natural amenity. As a result I take offence at suggestions that The Esplanade is a driving amenity. The wall has historic amenity, but it's certainly not pretty.

Amenity Gain (Beach/Dune/Park)

# Comments

This is where the opportunity lies. We have a disjointed waterfront, and one of the major causes is the road and seawall. This is our opportunity to to create a coherent public space. The priority has to be laying the groundwork for a public space that offers activities to keep families at the waterfront longer: quality play, refuge from the wind, hospitality, engagement with the sea from the park. Shorland Park, with the beach, has the potential to be a drawcard for Island Bay. Not simply another residential park. By addressing recreational, social, and natural amenity concurrently we

can have a magical place that also brings wider benefits to the Bay and to the city.

Do you have any alternative ideas about how to manage long-term costal hazards in the area of Island Bay Esplanade between Brighton Street and the southern end of Shorland Park?

# Comments

Simply: dunes are more flexible and durable than a wall.

Do you have any other comments you would like to make?

# Comments

If the Council is serious about its Smart Capital aspirations (Towards 2040: Smart Capital), it will surely consider this project as an ideal opportunity to act on the people centred goal within. Reestablishing a seawall and enshrining a monument to the car would be the worst way of enhancing resilience. It would also demonstrate poor understanding of (from the strategy) 'how urban design and built form interacts with the climate and Wellington's environment'. Much has been made of the heritage value of the wall. Options 1 and 2 will require a new wall, which means loss of current heritage values. Rebuilding the wall using 'bits' of the current wall will unacceptably shorten design life and leave the area unnecessarily vulnerable to storm damage. In my view this removes the 'heritage' as a major issue in the Councils decision.

Attached Documents

File

No records to display

# Introduction

Thank you for making a submission on the Wellington City Council's Island Bay Seawall.

Consultation runs until 5.00pm Monday, 10 November 2014.

# Privacy Statement

All submissions (including name and contact details) are published and made available to elected members of the Council and the public. Personal information supplied will be used for the administration and reporting back to elected members of the Council and the public as part of the consultation process. All information collected will be held by Wellington City Council, 101 Wakefield Street, Wellington. Submitters have the right to access and correct personal information.

Submitter Details First Name: Kate Last Name: Hanan Organisation: resid Street:43 Ribble St Suburb:Island Bay City:Wellington Country:new zeala PostCode: 6023 Daytime Phone: 04 Mobile: 029934 484	treet nd 934 4840		
eMail: kate.hanan@	•		
Resident or Ratepa			
Ratepayer		esident ratepayer	Other
1 2	Board Area is your property in?		Othor
	I do not own a property	Lambton	Northern
	Conslow-Western	Outside Wellington	Southern
Wishes to be heard		5	
• Yes			
I do NOT wish to	speak in support of my submiss	sion and ask that the following	y submission be
fully considered.			
Correspondence to:	:		
Submitter			
Agent			
Both			
Submission			

Submission

The Council has identified five options to resolve the damage to the Island Bay Seawall. Please indicate how you feel about each option below:

Option 1: Status quo (click 'Option 1' to view aerial photo.)

- Strongly agree
- Agree
- Neutral
- Disagree

Strongly disagree

Option 2: Fix the wall and add sand to the beach (click 'Option 2' to view aerial photo.)

Fix the wall and provide a buffer by adding sand to the narrowest part of the beach where the wall is the most vulnerable to large waves and storm surge.

- Strongly agree
- Agree
- Neutral
- Disagree
- Strongly disagree

Option 3: Increase the size of the beach (click 'Option 3' to view aerial photo.)

Relocate the wall and road further inland to match the natural contour of the beach.

- Strongly agree
- Agree
- Neutral
- Disagree
- Strongly disagree

Option 4: Close part of The Esplanade and connect Shorland Park to the beach (*click 'Option 4' to view aerial photo.*)

Remove a section of seawall, close a part of the road and restore some coastal dunes - this option closes part of The Esplanade in front of Shorland Park.

- Strongly agree
- Agree
- Neutral
- Disagree
- Strongly disagree

Option 5: Close part of The Esplanade and the intersection between Reef Street and The Esplanade and connect the beach to Shorland Park (*click 'Option 5' to view aerial photo.*)

Remove a section of seawell, close some local roads and establish some coastal dune systems linking the beach with Shorland Park - this option closes part of The Esplanade and the Reef Street and The Esplanade intersection.

- Strongly agree
- Agree
- Neutral
- Disagree
- Strongly disagree

Do you have any feedback or comments on the five options that have been identified?

(\*please indicate which option you are referring to)

# Comments

I am heartened by the councils thorough exploration of a range of alternatives to this issue.

Do you have a preferred option and can you tell us more about why you chose your preferred option?

What are the things that are important to you in making your decision?

# Comments

I believe that this is a timely opportunity to prepare for rising sea levels as predicted by climate scientists as well as giving users of the coastal area access to the beach without the danger of road crossing. my preferences are safety and usability. I feel that the beach is underutilised- partly because it feels cut off from the park, and partly because the speed and frequency of traffic makes safety a concern for families.

Heavy vehicle traffic increase

# Comments

I see this as a benefit as it will slow the traffic down. They tend to speed along this stretch of the esplanande.

Traffic Safety

Comments As above

Amenity Loss (Seawall/Esplanade)

# Comments

I don't view the seawall as an amenity. I think that the dunes will provide more space for people to sit on and view the sea etc.

Amenity Gain (Beach/Dune/Park)

# Comments

This is the greatest benefit, providing a pedestrian friendly link to the sea shore, as well as a natural barrier to protect against flodding.

Do you have any alternative ideas about how to manage long-term costal hazards in the area of Island Bay Esplanade between Brighton Street and the southern end of Shorland Park?

# Comments

Do you have any other comments you would like to make?

# Island Bay Seawall from Hanan, Kate

#### Comments

I have been involved with the Island Bay festival for the past 7 years. Much of the feedback that I received over this time has been about how pleasant it is to be able to access the beach without fear of traffic. I noticed that the council information/ community consultation stall during market day this year was well- used. I would like to urge that that these responses are all taken into account during this process- as they are from users of the area.

**Attached Documents** 

File

No records to display

# 256

#### Introduction

Thank you for making a submission on the Wellington City Council's Island Bay Seawall.

Consultation runs until 5.00pm Monday, 10 November 2014.

# Privacy Statement

All submissions (including name and contact details) are published and made available to elected members of the Council and the public. Personal information supplied will be used for the administration and reporting back to elected members of the Council and the public as part of the consultation process. All information collected will be held by Wellington City Council, 101 Wakefield Street, Wellington. Submitters have the right to access and correct personal information.

Submitter Details First Name: steve Last Name: unwin Street:43 Ribble St Suburb:Island Bay City:Wellington Country:New Zeala PostCode: 6023 Daytime Phone: 021 Mobile: 021 934484 eMail: steveunwing	nd 1 934484 44@gmail.com		
Resident or Ratepa		dent ratepayer	Other
	Board Area is your property in?	dent ratepayer	Other
-	I do not own a property	Lambton	Northern
	Conslow-Western	Outside Wellington	<sup>©</sup> Southern
Wishes to be heard		e dielde Weinigten	Countern
• Yes	•		
_	speak in support of my submissio	n and ask that the following	submission be
fully considered.			
Correspondence to:			
Submitter			
Agent			
Both			

Submission

The Council has identified five options to resolve the damage to the Island Bay Seawall. Please indicate how you feel about each option below:

Option 1: Status quo (click 'Option 1' to view aerial photo.)

- Strongly agree
- Agree
- Neutral
- Disagree
- Strongly disagree

Fix the wall and provide a buffer by adding sand to the narrowest part of the beach where the wall is the most vulnerable to large waves and storm surge.

- Strongly agree
- Agree
- Neutral
- Disagree
- Strongly disagree

Option 3: Increase the size of the beach (click 'Option 3' to view aerial photo.)

Relocate the wall and road further inland to match the natural contour of the beach.

- Strongly agree
- Agree
- Neutral
- Disagree
- Strongly disagree

**Option 4**: Close part of The Esplanade and connect Shorland Park to the beach (*click 'Option 4' to view aerial photo.*)

Remove a section of seawall, close a part of the road and restore some coastal dunes - this option closes part of The Esplanade in front of Shorland Park.

- Strongly agree
- Agree
- Neutral
- Disagree
- Strongly disagree

Option 5: Close part of The Esplanade and the intersection between Reef Street and The Esplanade and connect the beach to Shorland Park (*click 'Option 5' to view aerial photo.*)

Remove a section of seawell, close some local roads and establish some coastal dune systems linking the beach with Shorland Park - this option closes part of The Esplanade and the Reef Street and The Esplanade intersection.

- Strongly agree
- Agree
- Neutral
- Disagree
- Strongly disagree

Do you have any feedback or comments on the five options that have been identified?

# Islar

and Bay Seawall from unwin, steve
(*please indicate which option you are referring to)
Comments
Do you have a preferred option and can you tell us more about why you chose your preferred
option?
What are the things that are important to you in making your decision?
Comments
Heavy vehicle traffic increase
Comments
Traffic Safety
Comments
Amenity Loss (Seawall/Esplanade)
Comments
Amerity Cain (Beach/Dune/Derly)
Amenity Gain (Beach/Dune/Park)
Comments
Do you have any alternative ideas about how to manage long-term costal hazards in the area of Island Bay Esplanade between Brighton Street and the southern end of Shorland Park?
Comments
Do you have any other comments you would like to make?

# Comments

# Attached Documents

File No records to display.

# 257

# Introduction

Thank you for making a submission on the Wellington City Council's Island Bay Seawall.

Consultation runs until 5.00pm Monday, 10 November 2014.

# Privacy Statement

All submissions (including name and contact details) are published and made available to elected members of the Council and the public. Personal information supplied will be used for the administration and reporting back to elected members of the Council and the public as part of the consultation process. All information collected will be held by Wellington City Council, 101 Wakefield Street, Wellington. Submitters have the right to access and correct personal information.

Submitter Details First Name: Jenny Last Name: Visser Street:206 Clyde S Suburb:Island Bay City:Wellington Country:New Zeala PostCode: 6023 Daytime Phone: 04 Mobile: 0272956444 eMail: jenny.visser	und 4730991 4		
Resident or Ratepa	-		
Ratepayer	-	dent ratepayer	Other
Which Community E	Board Area is your property in?		
Eastern	I do not own a property	Lambton	Northern
Not indicated	Onslow-Western	Outside Wellington	Southern
Wishes to be heard	•		
Yes			
I do NOT wish to	speak in support of my submission	on and ask that the following	submission be
fully considered.			
Correspondence to:			
Submitter			
Agent			
Both			

Submission

The Council has identified five options to resolve the damage to the Island Bay Seawall. Please indicate how you feel about each option below:

Option 1: Status quo (click 'Option 1' to view aerial photo.)

- Strongly agree
- Agree
- Neutral
- Disagree
- Strongly disagree

Fix the wall and provide a buffer by adding sand to the narrowest part of the beach where the wall is the most vulnerable to large waves and storm surge.

- Strongly agree
- Agree
- Neutral
- Disagree
- Strongly disagree

Option 3: Increase the size of the beach (click 'Option 3' to view aerial photo.)

Relocate the wall and road further inland to match the natural contour of the beach.

- Strongly agree
- Agree
- Neutral
- Disagree
- Strongly disagree

**Option 4**: Close part of The Esplanade and connect Shorland Park to the beach (*click 'Option 4' to view aerial photo.*)

Remove a section of seawall, close a part of the road and restore some coastal dunes - this option closes part of The Esplanade in front of Shorland Park.

- Strongly agree
- Agree
- Neutral
- Disagree
- Strongly disagree

Option 5: Close part of The Esplanade and the intersection between Reef Street and The Esplanade and connect the beach to Shorland Park (*click 'Option 5' to view aerial photo.*)

Remove a section of seawell, close some local roads and establish some coastal dune systems linking the beach with Shorland Park - this option closes part of The Esplanade and the Reef Street and The Esplanade intersection.

- Strongly agree
- Agree
- Neutral
- Disagree
- Strongly disagree

Do you have any feedback or comments on the five options that have been identified?

(\*please indicate which option you are referring to)

# Comments

In summary, in my opinion, the option chosen needs to be a long term solution. Options 1, 2 and 3 are only short term options that will either mean the loss of the beach or the beach being retained by importing sand. The importation of sans will be expensive and does nothing to address the predicted environmental changes.

Do you have a preferred option and can you tell us more about why you chose your preferred option?

What are the things that are important to you in making your decision?

# Comments

My preferred option is one that chooses the most environmentally sound approach, that is, one that uses natural defenses (sand dunes) rather than man made ones (a sea wall). Both options 4 & 5 use these. Of these, my personal preference is for option 4 as the diversion of traffic along Reef Street is safer and will cause less distribution than diverting traffic along Trent St (narrower, more densely populated, more residential cars parked). I believe that extending Shoreland Park to include sand dunes will make this an even better asset to Island Bay and all Wellingtonians while at the same time providing a neat solution as to what to do to retain the beach. I believe that the diversion of traffic into Reef St and thence the Parade can be well managed with properly designed traffic calming strategies. Any 'loss' of vehicular access along that section of the coast will be more than compensated by improved (and safe) pedestrian access to the beach. Any safety concerns regarding children being able to directly access the beach via the dunes can be easily addressed by having controlled/gated access to the dunes. This is a fantastic opportunity to contribute to our coastal ecosystem that should not be missed.

Heavy vehicle traffic increase

# Comments

I accept that there is likely an increase in heavy traffic for the bottom end of the parade should option 4 go ahead. I understand however, that heavy vehicles make up a small proportion of the traffic along that road and many affected residential properties will simply be swapping the heavy vehicles travelling on the sea side road beside their properties for the inland side road.

Traffic Safety

# Comments

As long as this is carefully planned, all traffic safety concerns can be addressed (and at least parents will no no-longer need to negotiate a road to get to the beach or be concerned about children running from the park across the road to get to the beach)

Amenity Loss (Seawall/Esplanade)

# Comments

Although I totally accept that the sea wall is part of Island Bay history, retention of the sea wall is only ever going to be a short term solution. We need to accept that we cannot continue to hold back the sea and retain a beach. Option 4 does allow for elements of the sea wall to be retained.

I totally support extending SHoreland Park to include dunes and the beach. This will be a fantastic recreational and ecological gain for the city.

Do you have any alternative ideas about how to manage long-term costal hazards in the area of Island Bay Esplanade between Brighton Street and the southern end of Shorland Park?

# Comments

No

Do you have any other comments you would like to make?

# Comments

Attached Documents

File

No records to display.

# 258

# Introduction

Thank you for making a submission on the Wellington City Council's Island Bay Seawall.

Consultation runs until 5.00pm Monday, 10 November 2014.

# Privacy Statement

All submissions (including name and contact details) are published and made available to elected members of the Council and the public. Personal information supplied will be used for the administration and reporting back to elected members of the Council and the public as part of the consultation process. All information collected will be held by Wellington City Council, 101 Wakefield Street, Wellington. Submitters have the right to access and correct personal information.

Submitter Details First Name: Ned Last Name: Hardie-Boys Street:11 Carlisle Street Suburb: Island Bay City: Wellington Country: New Zealand PostCode: 6023 Daytime Phone: 04 9722 994 Mobile: 027 585 7205 eMail: nedhardieboys@gmail.com Resident or Ratepayer: Other Ratepayer
Resident Non-resident ratepayer Which Community Board Area is your property in? Eastern
I do not own a property Northern Lambton Not indicated Onslow-Western Outside Wellington Southern Wishes to be heard: Yes <sup>6</sup> I do NOT wish to speak in support of my submission and ask that the following submission be fully considered. Correspondence to: Submitter Agent Both

Submission

The Council has identified five options to resolve the damage to the Island Bay Seawall. Please indicate how you feel about each option below:

Option 1: Status quo (click 'Option 1' to view aerial photo.)

- Strongly agree
- Agree
- Neutral
- Disagree
- Strongly disagree

Fix the wall and provide a buffer by adding sand to the narrowest part of the beach where the wall is the most vulnerable to large waves and storm surge.

- Strongly agree
- Agree
- Neutral
- Disagree
- Strongly disagree

Option 3: Increase the size of the beach (click 'Option 3' to view aerial photo.)

Relocate the wall and road further inland to match the natural contour of the beach.

- Strongly agree
- Agree
- Neutral
- Disagree
- Strongly disagree

**Option 4**: Close part of The Esplanade and connect Shorland Park to the beach (*click 'Option 4' to view aerial photo.*)

Remove a section of seawall, close a part of the road and restore some coastal dunes - this option closes part of The Esplanade in front of Shorland Park.

- Strongly agree
- Agree
- Neutral
- Disagree
- Strongly disagree

Option 5: Close part of The Esplanade and the intersection between Reef Street and The Esplanade and connect the beach to Shorland Park (*click 'Option 5' to view aerial photo.*)

Remove a section of seawell, close some local roads and establish some coastal dune systems linking the beach with Shorland Park - this option closes part of The Esplanade and the Reef Street and The Esplanade intersection.

- Strongly agree
- Agree
- Neutral
- Disagree
- Strongly disagree

Do you have any feedback or comments on the five options that have been identified?

# Island Bay Seawall from Hardie-Boys, Ned

(\*please indicate which option you are referring to)

# Comments

Pleased that you have provided a full range of options. The damage was unfortunate; but good to see the Council seeing it as a potential opportunity. For the past 7 years since I have lived in island Bay I have seen the potential to integrate Shoreland Park with the beach. The only part of the southern and eastern suburbs where this currently happens seems to be Seatoun where the coastal road cuts through the cutting and leave a park/playground with direct beach access. We go there often because of this.

Do you have a preferred option and can you tell us more about why you chose your preferred option?

What are the things that are important to you in making your decision?

# Comments

Option 4 is my preferred option. Two key reasons: only an option that realigns the road seems to best protect it from future storms / sea level rise. I'm not keen on the idea of extending the beach outwards to protect the road - it seems very 1970s to fight back against 'nature'. My second key reason for supporting option 4 is the amenity and safety gains from having Shoreland Park integrated with the beach.

Heavy vehicle traffic increase

# Comments

I'm not sure why there would be an 'increase' in heavy vehicle traffic. Same volumes, just using an alternative route. So yes, an increase on Reef Street (which currently has heavy vehicle traffic in the form of WCC buses) and lower Parade, but a decrease on the Esplanade. It is unfortunate for those residents on Reef Street and the Parade; however the Parade is a major road and Reef Street is very wide with housing only on one side. I am not nearly so keen on Option 5 as (1) it will direct too much traffic up Trent Street which is heavily residential; (2) it will increase traffic volumes on the Parade past the group of shops near the corner of Reef Street.

Traffic Safety

# Comments

Huge benefits in Option 4 of current road layout. I have three children who have played a great deal in Shoreland Park and it is terrifying whenever they head towards the Esplanade/beach. Beaches and parks are both play spaces and we should be integrating them where possible.

Amenity Loss (Seawall/Esplanade)

# Comments

The seawall has been there a long time but I am not the slightest concerned at losing it from a historical perspective. Nature and dunes have been there longer. I hear people say how wonderful it is that you can essentially drive from Eastbourne to Owhiro Bay, or at least along most of the Wellington City coast beside the sea the entire time. That doesn't make me proud. It's a lovely drive, but more attention needs to be given to those who want to enjoy the Wellington coast without vehicle traffic - we should be doing what we can to make people, stop, park, and get out of their cars.

# Island Bay Seawall from Hardie-Boys, Ned

Amenity Gain (Beach/Dune/Park)

# Comments

Again this is a huge benefit for Option 4. It would make a wonderful park, dune, beach area. A big bonus for those who live in the Esplanade where the road will be blocked off. And if anyone complains about sand from the dunes blowing into their property, tell them to move to Karori!

Do you have any alternative ideas about how to manage long-term costal hazards in the area of Island Bay Esplanade between Brighton Street and the southern end of Shorland Park?

# Comments

No thank you.

Do you have any other comments you would like to make?

# Comments

As an add-on to Option 4, I would suggest extending the proposed pedestrian walkway/cycleway, along the southern edge of the Esplanade until just east of the surfclub, and then having one major pedestrian/cycle crossing of the Esplanade. It would be great for children and adults to be able to ride bikes from one end of island bay beach to the other without having to go on and cross the Esplanade.

#### Attached Documents

File

No records to display.

#### Introduction

Thank you for making a submission on the Wellington City Council's Island Bay Seawall.

Consultation runs until 5.00pm Monday, 10 November 2014.

# Privacy Statement

All submissions (including name and contact details) are published and made available to elected members of the Council and the public. Personal information supplied will be used for the administration and reporting back to elected members of the Council and the public as part of the consultation process. All information collected will be held by Wellington City Council, 101 Wakefield Street, Wellington. Submitters have the right to access and correct personal information.

Submitter Details First Name: Christi Last Name: Stocku Street:91 View Roa Suburb:Houghton City:Wellington Country: PostCode: 6023 Daytime Phone: 027 Mobile: 021119059 eMail: christine.sto Resident or Ratepa	im ad Bay 11190597 7 pockum@vuw.ac.nz		
<ul> <li>Ratepayer</li> </ul>	-	dent ratepayer	Other
	Board Area is your property in?	aontratopayor	Other
Eastern	I do not own a property	Lambton	Northern
Not indicated	Conslow-Western	Outside Wellington	Southern
Wishes to be heard		-	
• Yes			
I do NOT wish to	speak in support of my submission	on and ask that the following	submission be
fully considered.			
Correspondence to	:		
Submitter			
Agent			
Both			

Submission

The Council has identified five options to resolve the damage to the Island Bay Seawall. Please indicate how you feel about each option below:

Option 1: Status quo (click 'Option 1' to view aerial photo.)

- Strongly agree
- Agree
- Neutral
- Disagree
- Strongly disagree

Fix the wall and provide a buffer by adding sand to the narrowest part of the beach where the wall is the most vulnerable to large waves and storm surge.

- Strongly agree
- Agree
- Neutral
- C Disagree
- Strongly disagree

Option 3: Increase the size of the beach (click 'Option 3' to view aerial photo.)

Relocate the wall and road further inland to match the natural contour of the beach.

- Strongly agree
- Agree
- Neutral
- Disagree
- Strongly disagree

Option 4: Close part of The Esplanade and connect Shorland Park to the beach (*click 'Option 4' to view aerial photo.*)

Remove a section of seawall, close a part of the road and restore some coastal dunes - this option closes part of The Esplanade in front of Shorland Park.

- Strongly agree
- Agree
- Neutral
- Disagree
- Strongly disagree

Option 5: Close part of The Esplanade and the intersection between Reef Street and The Esplanade and connect the beach to Shorland Park (*click 'Option 5' to view aerial photo.*)

Remove a section of seawell, close some local roads and establish some coastal dune systems linking the beach with Shorland Park - this option closes part of The Esplanade and the Reef Street and The Esplanade intersection.

- Strongly agree
- Agree
- Neutral
- Disagree
- Strongly disagree

Do you have any feedback or comments on the five options that have been identified?

(\*please indicate which option you are referring to)

# Comments

I oppose options 4 and 5 as I do not think any roads should be closed

Do you have a preferred option and can you tell us more about why you chose your preferred option?

What are the things that are important to you in making your decision?

# Comments

I prefer option 3 as it is the most natural. The bay would have its original shape back, the wall would last longer because it won't need to withstand the same forces as in the current location, and the traffic flow won't be impeded.

Heavy vehicle traffic increase

# Comments

# Traffic Safety

# Comments

If the traffic needs to be slowed down between Shorland Park and the beach to make beach access safer I propose a roundabout at the Esplanade Reef street intersection and another one at the Esplanade/Beach Street/Derwent Street intersection. This would make both these intersections safer as well as slow down traffic between Shorland Park and the beach making crossing the road safer.

Amenity Loss (Seawall/Esplanade)

# Comments

It would be a huge inconvenience to residents and traffic if the Esplanade was closed.

Amenity Gain (Beach/Dune/Park)

# Comments

Do you have any alternative ideas about how to manage long-term costal hazards in the area of Island Bay Esplanade between Brighton Street and the southern end of Shorland Park?

# Comments

No, I think option 3 is perfect.

Do you have any other comments you would like to make?

# Comments

Attached Documents

File No records to display.



#### Introduction

Thank you for making a submission on the Wellington City Council's Island Bay Seawall.

Consultation runs until 5.00pm Monday, 10 November 2014.

#### **Privacy Statement**

All submissions (including name and contact details) are published and made available to elected members of the Council and the public. Personal information supplied will be used for the administration and reporting back to elected members of the Council and the public as part of the consultation process. All information collected will be held by Wellington City Council, 101 Wakefield Street, Wellington. Submitters have the right to access and correct personal information.

Submitter Details First Name: Shirley Last Name: Tarrant Street:36 Tamar Street Suburb:Island Bay		
City:Wellington		
Country: New Zealand		
PostCode: 6023		
Resident or Ratepayer:	C New weather that an even	C Othor
	Non-resident ratepayer	Other
Which Community Board Area is your pro	· · · ·	<b>C</b>
Eastern I do not own a pro		Northern
Not indicated Onslow-Western	Outside Wellington	Southern
Wishes to be heard:		
• Yes		
I do NOT wish to speak in support of m	y submission and ask that the following	submission be
fully considered.		
Correspondence to:		
C Submitter		
Agent		
Both		

Submission

The Council has identified five options to resolve the damage to the Island Bay Seawall. Please indicate how you feel about each option below:

Option 1: Status quo (click 'Option 1' to view aerial photo.)

Retain the seawall in its present alignment and rebuild the damaged section of the wall to meet the current building code specifications.

- Strongly agree
- Agree
- Neutral
- Disagree
- Strongly disagree

Option 2: Fix the wall and add sand to the beach (click 'Option 2' to view aerial photo.)

Fix the wall and provide a buffer by adding sand to the narrowest part of the beach where the wall is the most vulnerable to large waves and storm surge.

- Strongly agree
- Agree
- Neutral
- Disagree
- Strongly disagree

Option 3: Increase the size of the beach (click 'Option 3' to view aerial photo.)

Relocate the wall and road further inland to match the natural contour of the beach.

- Strongly agree
- Agree
- Neutral
- Disagree
- Strongly disagree

Option 4: Close part of The Esplanade and connect Shorland Park to the beach (*click 'Option 4' to view aerial photo.*)

Remove a section of seawall, close a part of the road and restore some coastal dunes - this option closes part of The Esplanade in front of Shorland Park.

- Strongly agree
- Agree
- Neutral
- Disagree
- Strongly disagree

Option 5: Close part of The Esplanade and the intersection between Reef Street and The Esplanade and connect the beach to Shorland Park (*click 'Option 5' to view aerial photo.*)

Remove a section of seawell, close some local roads and establish some coastal dune systems linking the beach with Shorland Park - this option closes part of The Esplanade and the Reef Street and The Esplanade intersection.

- Strongly agree
- Agree
- Neutral
- Disagree
- Strongly disagree

Do you have any feedback or comments on the five options that have been identified?

(\*please indicate which option you are referring to)

Comments

#### Island Bay Seawall from Tarrant, Shirley

I strongly disagree with Options 4 and 5 because they involve closing part of The Esplanade and removing a section of the seawall. My reasons are: a) Driving around the bays is an iconic Wellington pastime for locals and visitors which should not be lost. b) Closing off part of The Esplanade would severely alter local traffic flows, and not for the better. c) The seawall was built as protection and needs to remain. Removing a section of it may leave us more vulnerable to severe southerly storms like the one in June 2013.

Do you have a preferred option and can you tell us more about why you chose your preferred option?

What are the things that are important to you in making your decision?

# Comments

Preferred Option 3. It would be nice for the road and seawall to match the natural contour of the beach, and more in keeping with other sections of the drive around the bays. In order of preference, the other options I would consider acceptable are 2 (because it would be nice to use this opportunity to improve the beach if possible) and 1 (because it is the most economical and readily achievable option).

Heavy vehicle traffic increase

Comments

Traffic Safety

# Comments

A pedestrian crossing from the park to the beach would be helpful. WCC could also consider reducing the speed limit on the stretch of road between Shorland Park and the beach.

Amenity Loss (Seawall/Esplanade)

Comments

Amenity Gain (Beach/Dune/Park)

Comments

Do you have any alternative ideas about how to manage long-term costal hazards in the area of Island Bay Esplanade between Brighton Street and the southern end of Shorland Park?

# Comments

Do you have any other comments you would like to make?

# Comments

Attached Documents

File

# Introduction

Thank you for making a submission on the Wellington City Council's Island Bay Seawall.

Consultation runs until 5.00pm Monday, 10 November 2014.

# Privacy Statement

All submissions (including name and contact details) are published and made available to elected members of the Council and the public. Personal information supplied will be used for the administration and reporting back to elected members of the Council and the public as part of the consultation process. All information collected will be held by Wellington City Council, 101 Wakefield Street, Wellington. Submitters have the right to access and correct personal information.

Submission

The Council has identified five options to resolve the damage to the Island Bay Seawall. Please indicate how you feel about each option below:

Option 1: Status quo (click 'Option 1' to view aerial photo.)

- Strongly agree
- Agree
- Neutral
- Disagree
- Strongly disagree

Fix the wall and provide a buffer by adding sand to the narrowest part of the beach where the wall is the most vulnerable to large waves and storm surge.

- Strongly agree
- Agree
- Neutral
- C Disagree
- Strongly disagree

Option 3: Increase the size of the beach (click 'Option 3' to view aerial photo.)

Relocate the wall and road further inland to match the natural contour of the beach.

- Strongly agree
- Agree
- Neutral
- Disagree
- Strongly disagree

**Option 4**: Close part of The Esplanade and connect Shorland Park to the beach (*click 'Option 4' to view aerial photo.*)

Remove a section of seawall, close a part of the road and restore some coastal dunes - this option closes part of The Esplanade in front of Shorland Park.

- Strongly agree
- Agree
- Neutral
- Disagree
- Strongly disagree

Option 5: Close part of The Esplanade and the intersection between Reef Street and The Esplanade and connect the beach to Shorland Park (*click 'Option 5' to view aerial photo.*)

Remove a section of seawell, close some local roads and establish some coastal dune systems linking the beach with Shorland Park - this option closes part of The Esplanade and the Reef Street and The Esplanade intersection.

- Strongly agree
- Agree
- Neutral
- Disagree
- Strongly disagree

(\*please indicate which option you are referring to)

## Comments

I strongly support the options that reconnect Shoreland Park to the sea.

Do you have a preferred option and can you tell us more about why you chose your preferred option?

What are the things that are important to you in making your decision?

## Comments

I strongly support the options that reconnect Shoreland Park to the beach, via sand dunes. The destruction of part of the wall is an exciting opportunity for us to create a new recreational space in Island Bay. Both the park and the beach are enjoyed by a wide cross section of the community, and connecting them would enormously enhance the use of both areas. Reconnecting the two also allows us to begin a strategic retreat from the coast as sea levels rise. This retreat will happen - the only question is whether are prepared to face the reality of climate change and sea level rise, or have it wash over us. The status quo is not an option - in anything other than the short term. The wall, if reinstated will slowly be approached by the sea - even if it is moved further inland to follow the curve of the bay. Over the course of the next century, we will lose the beach. And we should be planning for the next century, not the next decade, or even decades. I understand there are traffic issues arising from the loss of the Esplanade to through traffic. But there is something deeply troubling about the prospect of keeping a road to allow rubbish trucks to dispose of our waste, at the cost of our connection to the land and sea. If our approach is simply to keep surrendering green spaces to tarmac and vehicles we will lose much of what is special about our suburb, city and country. I would like both re-connection options considered, and traffic considerations assist the choice between the two. My children are third generation bayislanders, I would love their grandchildren to enjoy a sea-connected park that we had the wisdom and imagination to create.

Heavy vehicle traffic increase

#### Comments

**Traffic Safety** 

Comments

Amenity Loss (Seawall/Esplanade)

Comments

Amenity Gain (Beach/Dune/Park)

#### Comments

Do you have any alternative ideas about how to manage long-term costal hazards in the area of Island Bay Esplanade between Brighton Street and the southern end of Shorland Park?

# Comments

Do you have any other comments you would like to make?

# Comments

# **Attached Documents**

File

# 262

#### Introduction

Thank you for making a submission on the Wellington City Council's Island Bay Seawall.

Consultation runs until 5.00pm Monday, 10 November 2014.

## Privacy Statement

All submissions (including name and contact details) are published and made available to elected members of the Council and the public. Personal information supplied will be used for the administration and reporting back to elected members of the Council and the public as part of the consultation process. All information collected will be held by Wellington City Council, 101 Wakefield Street, Wellington. Submitters have the right to access and correct personal information.

Submitter Details First Name: Mark Last Name: Lindsay Organisation: Lindsay Street:21 Trent Street, Island Bay Suburb:21 Trent Street, Island Bay City:Wellington Country:Wellington PostCode: 21 T Daytime Phone: 04 383 8743 Mobile: 04 383 8743 eMail: mark.lindsay@clear.net.nz Resident or Ratepayer:				
	dent ratepayer	Other		
Which Community Board Area is your property in?				
Eastern I do not own a property	Lambton	Northern		
Not indicated Onslow-Western	Outside Wellington	Southern		
Wishes to be heard:				
e Yes				
I do NOT wish to speak in support of my submission fully considered.	on and ask that the following	submission be		
fully considered. Correspondence to:				
Submitter				
<ul> <li>Agent</li> </ul>				
© Both				
Submission				

The Council has identified five options to resolve the damage to the Island Bay Seawall. Please indicate how you feel about each option below:

Option 1: Status quo (click 'Option 1' to view aerial photo.)

- Strongly agree
- Agree
- Neutral
- Disagree

Strongly disagree

Option 2: Fix the wall and add sand to the beach (click 'Option 2' to view aerial photo.)

Fix the wall and provide a buffer by adding sand to the narrowest part of the beach where the wall is the most vulnerable to large waves and storm surge.

- Strongly agree
- Agree
- Neutral
- Disagree
- Strongly disagree

Option 3: Increase the size of the beach (click 'Option 3' to view aerial photo.)

Relocate the wall and road further inland to match the natural contour of the beach.

- Strongly agree
- Agree
- Neutral
- Disagree
- Strongly disagree

Option 4: Close part of The Esplanade and connect Shorland Park to the beach (*click 'Option 4' to view aerial photo.*)

Remove a section of seawall, close a part of the road and restore some coastal dunes - this option closes part of The Esplanade in front of Shorland Park.

- Strongly agree
- Agree
- Neutral
- Disagree
- Strongly disagree

Option 5: Close part of The Esplanade and the intersection between Reef Street and The Esplanade and connect the beach to Shorland Park (*click 'Option 5' to view aerial photo.*)

Remove a section of seawell, close some local roads and establish some coastal dune systems linking the beach with Shorland Park - this option closes part of The Esplanade and the Reef Street and The Esplanade intersection.

- Strongly agree
- Agree
- Neutral
- Disagree
- Strongly disagree

(\*please indicate which option you are referring to)

# Comments

I am a property owner on the south side of Trent street , who is directly affected by the projected sea level rises and by any changes to the Island Bay coastal environment. In my view, given the paramount risk and costs potentially borne by directly affected property owners, our views should be given greater weight in this consultation than the views of the submitters who are not directly affected.

Do you have a preferred option and can you tell us more about why you chose your preferred option?

What are the things that are important to you in making your decision?

# Comments

Option FOUR by a long margin meets ALL of the the following criteria, where as the other options all do not. 1. Property and well-being is sustainably secured. 2. Community utility is enhanced - ease and increased open space and usage; amalgamated beach and park; 3. Traffic calming is achieved 4.Environmental restoration is enhanced; some dune restoration; more natural beach shape; and access 5. Aesthetics: the look and feel of the Bay is improved 6. Broader benefits to Wellington. The city can be proud of, and promote itself, as a progressive city that is CLOSING roads in favour of natural sea rise solutions; community enhancement; the benefit of children, families and the future. 7. Long standing community interest: the community has made several attempts to over many years to link the beach and the park. Now is our chance!

Heavy vehicle traffic increase

# Comments

Option FOUR will slow and calm traffic, reducing risk and noise. Currently fast moving trucks in the Bay present a hazard to walkers, cyclists, scooting children etc. They create a barrier to the beach from crossing the Esplanade. Traffic access through Derwent St will have the net affect of reducing noise, speeds and hazards. Option FIVE is untenable because Trent St has no carrying capacity for rerouting the Esplanade. It has extensive parking on both sides of the street, rendering it narrow and often one-way now. It is already a hazard to load children in and out of cars because of the narrowness. There is little off street parking or other parking alternatives for residents. Trent Street will be in permanent gridlock.

Traffic Safety

# Comments

Option FOUR will best achieve traffic calming and increase safety. Traffic loads and heavy truck speeds are increasing so traffic calming is needed under any circumstances to maintain current safety and beach usage. Option FIVE will increase risk by routing unsustainable volumes of traffic into Trent street which is designed as a suburban, residential street, not a thorough fare.

Amenity Loss (Seawall/Esplanade)

# Comments

Anything other than Option FOUR is an amenity opportunity loss.

Amenity Gain (Beach/Dune/Park)

## Comments

Option FOUR allows the historic sea wall to be reformed and improved. This option increases amenity across the Bay, and will help restore its place as one of Wellington's premier sea-side locations. The beach will be bigger, the park enlarged and improved; the sea level threat mitigated and show cased as an example of world leading, science based sustainability solutions. We will be the suburb that closed the road and opened the beach!

Do you have any alternative ideas about how to manage long-term costal hazards in the area of Island Bay Esplanade between Brighton Street and the southern end of Shorland Park?

## Comments

Do you have any other comments you would like to make?

## Comments

Change is inevitable in the Bay because of sea level rise. First the Council must meet its legal obligation to provide protection for threatened properties and homes. Second, Council must take the opportunity to boldly create future - focussed solutions that claim back this environment from traffic and on behalf f the families and future beach and park users. Option FOUR does these, and creates new opportunities for subsequent improvements such as appropriate commercial development around the park. Far more than any of the other options, it presents the chance to create something ecologically sustainable, safe from sea level rise and hugely beneficial to all of Wellington.

#### Attached Documents

File

# Introduction

Thank you for making a submission on the Wellington City Council's Island Bay Seawall.

Consultation runs until 5.00pm Monday, 10 November 2014.

# Privacy Statement

All submissions (including name and contact details) are published and made available to elected members of the Council and the public. Personal information supplied will be used for the administration and reporting back to elected members of the Council and the public as part of the consultation process. All information collected will be held by Wellington City Council, 101 Wakefield Street, Wellington. Submitters have the right to access and correct personal information.

Submitter Details				
First Name: Matt				
Last Name: Paterson				
On behalf of: Jo Anderson Laila Paterson Louis Paterson Reuben Paterson				
Street:12 Hudson Street				
Suburb: Island Bay				
City:Wellington				
Country: New Zealand				
PostCode: 6023				
Daytime Phone: 0210474869				
Mobile: 021844602				
eMail: Joamattp@gmail.com				
Resident or Ratepayer:				
Ratepayer Resident Non-resident ratepayer Other				
Which Community Board Area is your property in?				
Eastern     I do not own a property     Lambton     Norther	'n			
Not indicated     Onslow-Western     Outside Wellington     Souther	rn			
Wishes to be heard:				
• Yes				
<sup>6</sup> I do NOT wish to speak in support of my submission and ask that the following submission b	эе			
fully considered.				
Correspondence to:				
G Submitter				
Agent				
C Both				
Submission				

Submission

The Council has identified five options to resolve the damage to the Island Bay Seawall. Please indicate how you feel about each option below:

Option 1: Status quo (click 'Option 1' to view aerial photo.)

- Strongly agree
- Agree
- Neutral
- Disagree

Strongly disagree

Option 2: Fix the wall and add sand to the beach (click 'Option 2' to view aerial photo.)

Fix the wall and provide a buffer by adding sand to the narrowest part of the beach where the wall is the most vulnerable to large waves and storm surge.

- Strongly agree
- Agree
- Neutral
- Disagree
- Strongly disagree

Option 3: Increase the size of the beach (click 'Option 3' to view aerial photo.)

Relocate the wall and road further inland to match the natural contour of the beach.

- Strongly agree
- Agree
- Neutral
- Disagree
- Strongly disagree

Option 4: Close part of The Esplanade and connect Shorland Park to the beach (*click 'Option 4' to view aerial photo.*)

Remove a section of seawall, close a part of the road and restore some coastal dunes - this option closes part of The Esplanade in front of Shorland Park.

- Strongly agree
- Agree
- Neutral
- Disagree
- Strongly disagree

Option 5: Close part of The Esplanade and the intersection between Reef Street and The Esplanade and connect the beach to Shorland Park (*click 'Option 5' to view aerial photo.*)

Remove a section of seawell, close some local roads and establish some coastal dune systems linking the beach with Shorland Park - this option closes part of The Esplanade and the Reef Street and The Esplanade intersection.

- Strongly agree
- Agree
- Neutral
- Disagree
- Strongly disagree

(\*please indicate which option you are referring to)

# Comments

Option 3 is likely the most expensive as it requires both building a new bigger sea wall and relocating the road. More importantly it is the biggest regret option as it would destroy the existing dunes at the edge of Shorland Park marking connecting the park and the beach a less viable future option. Option 4 is our favourite but we would prefer option 1 any day over option 3

Do you have a preferred option and can you tell us more about why you chose your preferred option?

What are the things that are important to you in making your decision?

# Comments

Option 4 provides the best recreation space allowing for a good family day out at both the park and the beach. we like the return to natural heritage with new fore and back dunes. It is the best option as the family grows giving options for children of all ages.

Heavy vehicle traffic increase

**Comments** I do not see this as an issue.

Traffic Safety

#### Comments

We find the current arrangement of having a road between the park and the sea a safety worry for our kids and definitely see option 4 as safer (especially if mitigation options are put in reef st).

Amenity Loss (Seawall/Esplanade)

Comments

Amenity Gain (Beach/Dune/Park)

#### Comments

Option 4 adds extra option to the beach and the park through the dunes. Those who worry about safety for young children with access to the water from the park can be mitigated with a fence

Do you have any alternative ideas about how to manage long-term costal hazards in the area of Island Bay Esplanade between Brighton Street and the southern end of Shorland Park?

#### Comments

Do you have any other comments you would like to make?

# Comments

# Island Bay Seawall from Paterson, Matt

Option 5 is the best long term option but the short term traffic hassles on Trent St don't make it the best option now. Option 4 leaves open option 5 for the future

#### **Attached Documents**

File

# 264

#### Introduction

Thank you for making a submission on the Wellington City Council's Island Bay Seawall.

Consultation runs until 5.00pm Monday, 10 November 2014.

## Privacy Statement

All submissions (including name and contact details) are published and made available to elected members of the Council and the public. Personal information supplied will be used for the administration and reporting back to elected members of the Council and the public as part of the consultation process. All information collected will be held by Wellington City Council, 101 Wakefield Street, Wellington. Submitters have the right to access and correct personal information.

Submitter Details First Name: Alice Last Name: Domett Doyle Street:16 Brighton Street Suburb: Island Bay City: Wellington Country: PostCode: 6023 Daytime Phone: 9730634 Mobile: 0210435871 eMail: alicedomettdoyle@gmail.com Resident or Ratepayer: Other Ratepayer
Resident Non-resident ratepayer Which Community Board Area is your property in? Lambton Eastern
I do not own a property Northern Not indicated Onslow-Western Outside Wellington Southern Wishes to be heard: Yes <sup>6</sup> I do NOT wish to speak in support of my submission and ask that the following submission be fully considered. Correspondence to: Submitter Agent Both

Submission

The Council has identified five options to resolve the damage to the Island Bay Seawall. Please indicate how you feel about each option below:

Option 1: Status quo (click 'Option 1' to view aerial photo.)

- Strongly agree
- Agree
- Neutral
- <sup>©</sup> Disagree
- Strongly disagree

Fix the wall and provide a buffer by adding sand to the narrowest part of the beach where the wall is the most vulnerable to large waves and storm surge.

- Strongly agree
- Agree
- Neutral
- Disagree
- Strongly disagree

Option 3: Increase the size of the beach (click 'Option 3' to view aerial photo.)

Relocate the wall and road further inland to match the natural contour of the beach.

- Strongly agree
- Agree
- Neutral
- Disagree
- Strongly disagree

**Option 4**: Close part of The Esplanade and connect Shorland Park to the beach (*click 'Option 4' to view aerial photo.*)

Remove a section of seawall, close a part of the road and restore some coastal dunes - this option closes part of The Esplanade in front of Shorland Park.

- Strongly agree
- Agree
- Neutral
- Disagree
- Strongly disagree

Option 5: Close part of The Esplanade and the intersection between Reef Street and The Esplanade and connect the beach to Shorland Park (*click 'Option 5' to view aerial photo.*)

Remove a section of seawell, close some local roads and establish some coastal dune systems linking the beach with Shorland Park - this option closes part of The Esplanade and the Reef Street and The Esplanade intersection.

- Strongly agree
- Agree
- Neutral
- Disagree
- Strongly disagree

### Island Bay Seawall from Domett Doyle, Alice

(\*please indicate which option you are referring to)

## Comments

I would love to see a water park somewhere at Shorland park like they have at Raumati beach.

Do you have a preferred option and can you tell us more about why you chose your preferred option?

What are the things that are important to you in making your decision?

## Comments

Option 4. This would make the small businesses at Reef Street still viable. There is also good parking and not many residents that will be affected by the increase of traffic. If you close Reef street then traffic will be too much for Trent and Brighton street. I love the idea of the beach and park being connected, especially with a water park included in the park.

Heavy vehicle traffic increase

#### Comments

So pleased that the traffic will be stopped around the esplanade. At least there is a pedestrian crossing on Reef street. It is so hard to cross the Esplanade at present!

Traffic Safety

#### Comments

Like I said before, at least there is a pedestrian crossing on Reef street!

Amenity Loss (Seawall/Esplanade)

Comments

Amenity Gain (Beach/Dune/Park)

Comments

Do you have any alternative ideas about how to manage long-term costal hazards in the area of Island Bay Esplanade between Brighton Street and the southern end of Shorland Park?

## Comments

Do you have any other comments you would like to make?

# Comments

Attached Documents

File

# 265

#### Introduction

Thank you for making a submission on the Wellington City Council's Island Bay Seawall.

Consultation runs until 5.00pm Monday, 10 November 2014.

## Privacy Statement

All submissions (including name and contact details) are published and made available to elected members of the Council and the public. Personal information supplied will be used for the administration and reporting back to elected members of the Council and the public as part of the consultation process. All information collected will be held by Wellington City Council, 101 Wakefield Street, Wellington. Submitters have the right to access and correct personal information.

Submitter Details First Name: Sam Last Name: Donald Street:6 Connaugh Suburb:Brooklyn City:Wellington Country:New Zeala PostCode: 6021 Daytime Phone: 04	nt Terrace and 384 2969		
Mobile: 021 0231 3			
eMail: samhdonald	-		
Resident or Ratepa	-		_
Ratepayer	Resident	sident ratepayer	Other
Which Community E	Board Area is your property in?		
Eastern	I do not own a property	Lambton	Northern
Not indicated	Onslow-Western	Outside Wellington	Southern
Wishes to be heard	:		
Yes			
I do NOT wish to	speak in support of my submiss	ion and ask that the following	submission be
fully considered.		-	
Correspondence to:			
Submitter			
Agent			
Both			
Submission			

Submission

The Council has identified five options to resolve the damage to the Island Bay Seawall. Please indicate how you feel about each option below:

Option 1: Status quo (click 'Option 1' to view aerial photo.)

- Strongly agree
- Agree
- Neutral
- <sup>©</sup> Disagree
- Strongly disagree

Fix the wall and provide a buffer by adding sand to the narrowest part of the beach where the wall is the most vulnerable to large waves and storm surge.

- Strongly agree
- Agree
- Neutral
- Disagree
- Strongly disagree

Option 3: Increase the size of the beach (click 'Option 3' to view aerial photo.)

Relocate the wall and road further inland to match the natural contour of the beach.

- Strongly agree
- Agree
- Neutral
- Disagree
- Strongly disagree

**Option 4**: Close part of The Esplanade and connect Shorland Park to the beach (*click 'Option 4' to view aerial photo.*)

Remove a section of seawall, close a part of the road and restore some coastal dunes - this option closes part of The Esplanade in front of Shorland Park.

- Strongly agree
- Agree
- Neutral
- Disagree
- Strongly disagree

Option 5: Close part of The Esplanade and the intersection between Reef Street and The Esplanade and connect the beach to Shorland Park (*click 'Option 5' to view aerial photo.*)

Remove a section of seawell, close some local roads and establish some coastal dune systems linking the beach with Shorland Park - this option closes part of The Esplanade and the Reef Street and The Esplanade intersection.

- Strongly agree
- Agree
- Neutral
- Disagree
- Strongly disagree

#### Island Bay Seawall from Donald, Sam

(\*please indicate which option you are referring to)

#### Comments

Option 2 feels like fighting a loosing battle ie. how long would the additional sand last? Option 5 involves major changes to traffic flow and doesn't seem practical with little additional benefit over Option 4.

Do you have a preferred option and can you tell us more about why you chose your preferred option?

What are the things that are important to you in making your decision?

#### Comments

Option 4. A fantastic opportunity for Wellington to have a great family friendly park and playground connected directly with a beach, without undue inconvienence to local vehicular traffic.

Heavy vehicle traffic increase

#### Comments

Traffic Safety

## Comments

Options 1, 2 & 3 all have pedestrian vs. traffic safety issues that can be mitigated with Option 4.

Amenity Loss (Seawall/Esplanade)

#### Comments

Amenity Gain (Beach/Dune/Park)

#### Comments

Do you have any alternative ideas about how to manage long-term costal hazards in the area of Island Bay Esplanade between Brighton Street and the southern end of Shorland Park?

#### Comments

Do you have any other comments you would like to make?

# Comments

Attached Documents

File

# 266

#### Introduction

Thank you for making a submission on the Wellington City Council's Island Bay Seawall.

Consultation runs until 5.00pm Monday, 10 November 2014.

## Privacy Statement

All submissions (including name and contact details) are published and made available to elected members of the Council and the public. Personal information supplied will be used for the administration and reporting back to elected members of the Council and the public as part of the consultation process. All information collected will be held by Wellington City Council, 101 Wakefield Street, Wellington. Submitters have the right to access and correct personal information.

Submitter Details First Name: Richard Last Name: Walker Street:9 Milne Terr Suburb:Island Bay City:Wellington Country:New Zeala PostCode: 6023 Daytime Phone: 04 Mobile: 021 679 88 eMail: rwalker@cle Resident or Ratepa	and 934 2567 7 ear.net.nz		
Ratepayer		ident ratenaver	Other
Ratepayer Resident Non-resident ratepayer Other Which Community Board Area is your property in?			
	I do not own a property	Lambton	Northern
	Conslow-Western	Outside Wellington	Southern
Wishes to be heard			oodanonn
• Yes			
<ul> <li>I do NOT wish to fully considered.</li> <li>Correspondence to</li> <li>Submitter</li> <li>Agent</li> <li>Both</li> </ul>	speak in support of my submissi	on and ask that the following	I submission be
Quibasiasiaa			

Submission

The Council has identified five options to resolve the damage to the Island Bay Seawall. Please indicate how you feel about each option below:

Option 1: Status quo (click 'Option 1' to view aerial photo.)

- Strongly agree
- Agree
- Neutral
- Disagree
- Strongly disagree

Fix the wall and provide a buffer by adding sand to the narrowest part of the beach where the wall is the most vulnerable to large waves and storm surge.

- Strongly agree
- Agree
- Neutral
- Disagree
- Strongly disagree

Option 3: Increase the size of the beach (click 'Option 3' to view aerial photo.)

Relocate the wall and road further inland to match the natural contour of the beach.

- Strongly agree
- Agree
- Neutral
- Disagree
- Strongly disagree

**Option 4**: Close part of The Esplanade and connect Shorland Park to the beach (*click 'Option 4' to view aerial photo.*)

Remove a section of seawall, close a part of the road and restore some coastal dunes - this option closes part of The Esplanade in front of Shorland Park.

- Strongly agree
- Agree
- Neutral
- Disagree
- Strongly disagree

Option 5: Close part of The Esplanade and the intersection between Reef Street and The Esplanade and connect the beach to Shorland Park (*click 'Option 5' to view aerial photo.*)

Remove a section of seawell, close some local roads and establish some coastal dune systems linking the beach with Shorland Park - this option closes part of The Esplanade and the Reef Street and The Esplanade intersection.

- Strongly agree
- Agree
- Neutral
- Disagree
- Strongly disagree

(\*please indicate which option you are referring to)

# Comments

I strongly disagree with closing part of The Esplanade (Options 4 and 5) as it will divert traffic onto streets that are unable to safely and effectively accommodate the heavy traffic. In particular, the bottom end of Derwent St (between Reef St and The Esplanade) is very narrow and has a slope and curve that inhibits visibility from the bottom of Milne Tce for traffic exiting it. Cyclists on Derwent St will also be at huge risk for the same reasons. Derwent St will become as dangerous as Manners St with pedestrians on the narrow footpaths being forced perilosuly close to moving cars, trucks and buses. Long lines of traffic are present on The Esplanade on sunny warm weekends. Traffic surveys must cover these days during the summer to provide a true reflection of the traffic conditions. Large trucks use The Esplanade to carry waste and freight between Happy Valley and the Eastern suburbs which cannot be safely be diverted onto Derwent St. Severn St is the only alternative route to lower Derwent St and that is no better an option due to its steepness and narrowness. Loss of parking for locals and visitors (which must occur in order to permit traffic flow) is unfair to locals, and they should not permanently suffer so that outsiders can briefly benefit. Connecting Shorland Park to the sea is an idealistic idea. Living in a city is a compromise where efficient travel is essential and large green spaces a compromise. Live in the countryside if this is a priority. Existing nearby green spaces on the seashore include Ohiro Bay Parade, Queens Drive in the vicinity of Hungerford Rd, and Greta Point. It is not necessary to connect Shorland Park to the beach in order to gain additional recreational area as there is plenty within the city. Though it might be considered nice to have the play area joined to the beach, the cost to cross-city travel, the safety of cyclists and pedestrians, and the quality of life for locals would be far too high.

Do you have a preferred option and can you tell us more about why you chose your preferred option?

What are the things that are important to you in making your decision?

#### Comments

I am open to Options 1, 2 and 3 as long as traffic flow on The Esplanade is not compromised. I would leave it to engineers to determine the best solution, which should be the ability to withstand future storms.

Heavy vehicle traffic increase

#### Comments

Heavy vehicle increase is not acceptable on lower Derwent St.

Traffic Safety

#### Comments

A major concern for Derwent St, as noted previously. I do not have an issue with safety on The Esplanade as it currently stands.

Amenity Loss (Seawall/Esplanade)

#### Comments

The sea wall is important for quality of beach time as it provides some shelter from northerlies on warn summer days.

907

#### Island Bay Seawall from Walker, Richard

Amenity Gain (Beach/Dune/Park)

## Comments

There is pleanty of beach, dune and park around Wellington without taking away roading essential to have a properly functioning city in order to create more. This is a city - a hub of economic activity which requires efficient safe roading and footpaths. There is plenty of beach around New Zealand and we don't need a bigger one here. The park is not pleasant to use a lot of the time, as there is pleanty of poor weather, so it will be for the benefit of a few at the expense of many. In fact, it is likley that if the sand is allowed to encroach onto the park then in a good southerly those who are hardy enough to venture out to the area will be stung by flying sand.

Do you have any alternative ideas about how to manage long-term costal hazards in the area of Island Bay Esplanade between Brighton Street and the southern end of Shorland Park?

#### Comments

No. Rebuilding the seawall is fine.

Do you have any other comments you would like to make?

#### Comments

Attached Documents

File



#### Introduction

Thank you for making a submission on the Wellington City Council's Island Bay Seawall.

Consultation runs until 5.00pm Monday, 10 November 2014.

#### **Privacy Statement**

All submissions (including name and contact details) are published and made available to elected members of the Council and the public. Personal information supplied will be used for the administration and reporting back to elected members of the Council and the public as part of the consultation process. All information collected will be held by Wellington City Council, 101 Wakefield Street, Wellington. Submitters have the right to access and correct personal information.

Suburb:Island Bay City:Wellington Country:New Zealand PostCode: 6023 Daytime Phone: 04 570 4688 Mobile: 0278388797 eMail: home@davich.co.nz Resident or Ratepayer:			
Ratepayer     Resident     Non-resident ratepayer     Other			
Which Community Board Area is your property in?			
Eastern     I do not own a property     Lambton     Northern			
Not indicated     Onslow-Western     Outside Wellington     Southern			
Wishes to be heard:			
<sup>©</sup> Yes			
<ul> <li>I do NOT wish to speak in support of my submission and ask that the following submission be fully considered.</li> <li>Correspondence to:</li> <li>Submitter</li> <li>Agent</li> <li>Both</li> </ul>			

Submission

The Council has identified five options to resolve the damage to the Island Bay Seawall. Please indicate how you feel about each option below:

Option 1: Status quo (click 'Option 1' to view aerial photo.)

- Strongly agree
- Agree
- Neutral
- Disagree
- Strongly disagree

Fix the wall and provide a buffer by adding sand to the narrowest part of the beach where the wall is the most vulnerable to large waves and storm surge.

- Strongly agree
- Agree
- Neutral
- Disagree
- Strongly disagree

Option 3: Increase the size of the beach (click 'Option 3' to view aerial photo.)

Relocate the wall and road further inland to match the natural contour of the beach.

- Strongly agree
- Agree
- Neutral
- Disagree
- Strongly disagree

**Option 4**: Close part of The Esplanade and connect Shorland Park to the beach (*click 'Option 4' to view aerial photo.*)

Remove a section of seawall, close a part of the road and restore some coastal dunes - this option closes part of The Esplanade in front of Shorland Park.

- Strongly agree
- Agree
- Neutral
- Disagree
- Strongly disagree

Option 5: Close part of The Esplanade and the intersection between Reef Street and The Esplanade and connect the beach to Shorland Park (*click 'Option 5' to view aerial photo.*)

Remove a section of seawell, close some local roads and establish some coastal dune systems linking the beach with Shorland Park - this option closes part of The Esplanade and the Reef Street and The Esplanade intersection.

- Strongly agree
- Agree
- Neutral
- Disagree
- Strongly disagree

#### Island Bay Seawall from Davy, Perry

(\*please indicate which option you are referring to)

#### Comments

I strongly support reconnection of Shoreland Park with the beach. This will serve to enhance the amenity of both the beach and the park whilst making it a safer place to be for the community.

Do you have a preferred option and can you tell us more about why you chose your preferred option?

What are the things that are important to you in making your decision?

#### Comments

I prefer option 4. It was c;ear that the seawall is not providing the necessary protection and attempts to rebuild it in its current location are likely tois result in similar failure and an alternative solution is required. Reconnecting Shoreland Park with the beach will provide a fantastic, accessible and safe amenity for the entire Wellington community to enjoy. i would strongly object to ratepayers money being spent on another doomed rebuild of the current wall and would suggest such natural process as sand dunes to provide the initial protection from erosion.

Heavy vehicle traffic increase

#### Comments

I do not think the heavy vehicle traffic will increase significantly over the status qou

Traffic Safety

#### Comments

Removing the road that currently separates the beach from Shoreland Park can only improve traffic safety in the area.

Amenity Loss (Seawall/Esplanade)

#### Comments

I do not see any particular amenity loss with removal of the current seawall. The historic merits of the seawall are questionable and it is merely a failed engineering solution .

Amenity Gain (Beach/Dune/Park)

#### Comments

Much is to be gained from the reconnection of Shoreland Park to the beach. I would be one of the few places in Wellington where the beach and extended foreshore are not bisected by a road. I believe Option 4 will offer the greatest gain and enhancement to amenity while not interrupting local traffic flows significantly Access to a safe park and beach for my family would definitely be a significant enhancement to the local amenity.

Do you have any alternative ideas about how to manage long-term costal hazards in the area of Island Bay Esplanade between Brighton Street and the southern end of Shorland Park?

#### Comments

## Island Bay Seawall from Davy, Perry

I think that natural coastal processes must be given as much opportunity as possible to provide a low cost but effective solution to the current situation.

Do you have any other comments you would like to make?

# Comments

I would strongly object to ratepayers money being used for any temporary or ineffective engineering solutions. It is clear the the current wall is subject to significant coastal processes and a different solution is required.

Attached Documents

File

#### Introduction

Thank you for making a submission on the Wellington City Council's Island Bay Seawall.

Consultation runs until 5.00pm Monday, 10 November 2014.

#### Privacy Statement

All submissions (including name and contact details) are published and made available to elected members of the Council and the public. Personal information supplied will be used for the administration and reporting back to elected members of the Council and the public as part of the consultation process. All information collected will be held by Wellington City Council, 101 Wakefield Street, Wellington. Submitters have the right to access and correct personal information.

Submitter Details First Name: Lorinda Last Name: Kelly Street:8B Severn S Suburb:Island Bay City:Wellington Country:New Zeala PostCode: 6023 Daytime Phone: 04 Mobile: 021886049 eMail: Iorindakelly Resident or Ratepa	St Ind 4703749 @xtra.co.nz		
<ul> <li>Ratepayer</li> </ul>	-	ident ratepayer	Other
	Board Area is your property in?	acht ratepayer	Other
	I do not own a property	Lambton	Northern
	Conslow-Western	Outside Wellington	Southern
Wishes to be heard		e anerere i rennigioni	
• Yes			
I do NOT wish to	speak in support of my submission	on and ask that the following	submission be
fully considered.			,
Correspondence to:			
Submitter			
Agent			
Both			

Submission

The Council has identified five options to resolve the damage to the Island Bay Seawall. Please indicate how you feel about each option below:

Option 1: Status quo (click 'Option 1' to view aerial photo.)

- Strongly agree
- Agree
- Neutral
- C Disagree
- Strongly disagree

Fix the wall and provide a buffer by adding sand to the narrowest part of the beach where the wall is the most vulnerable to large waves and storm surge.

- Strongly agree
- Agree
- Neutral
- Disagree
- Strongly disagree

Option 3: Increase the size of the beach (click 'Option 3' to view aerial photo.)

Relocate the wall and road further inland to match the natural contour of the beach.

- Strongly agree
- Agree
- Neutral
- Disagree
- Strongly disagree

**Option 4**: Close part of The Esplanade and connect Shorland Park to the beach (*click 'Option 4' to view aerial photo.*)

Remove a section of seawall, close a part of the road and restore some coastal dunes - this option closes part of The Esplanade in front of Shorland Park.

- Strongly agree
- Agree
- Neutral
- Disagree
- Strongly disagree

Option 5: Close part of The Esplanade and the intersection between Reef Street and The Esplanade and connect the beach to Shorland Park (*click 'Option 5' to view aerial photo.*)

Remove a section of seawell, close some local roads and establish some coastal dune systems linking the beach with Shorland Park - this option closes part of The Esplanade and the Reef Street and The Esplanade intersection.

- Strongly agree
- Agree
- Neutral
- Disagree
- Strongly disagree

## Island Bay Seawall from Kelly, Lorinda

(\*please indicate which option you are referring to)

## Comments

Option 1 is not viable for the longer term as climate change means that the storms surges that caused the damage will become more and more common. Option 2 is unacceptable in a marine reserve and is also unlikely to be a longer term solution. Option 3 decreases the size of Shorland Park when this is a unique opportunity to utilise this resource more. This should be a last resort when the Park has been gifted to the residents of Wellington. Option 5 will create unacceptable traffic implications.

Do you have a preferred option and can you tell us more about why you chose your preferred option?

What are the things that are important to you in making your decision?

## Comments

My preferred option is number 4. This addresses the long term issues that we will face with a greater number of storm surges and also enables the development of the community resource that is Shorland Park. It will be excellent to join this area up to the beach without people (particularly children) having to cross the road.

Heavy vehicle traffic increase

#### Comments

This would need addressing in lower Derwent St, but should not be an issue in Reef St as this is a very wide street.

Traffic Safety

#### Comments

The intersection at Reef St & The Parade already needs improving and this will need to be addressed.

Amenity Loss (Seawall/Esplanade)

#### Comments

The seawall is largely retained in option 4, as are seaside parks

Amenity Gain (Beach/Dune/Park)

# Comments

Option 4 will enable the joining of Shorland Park to the beach and is a unique and exciting opportunity for Wellington. The dunes will allow a more natural transition from the beach to the Park and will be safer for users who will no longer have to cross the Esplanade. This is an excellent long-term option as the dunes will help the South Coast cope with sea level rise and will allow for the revegetation of local coastal species.

Do you have any alternative ideas about how to manage long-term costal hazards in the area of Island Bay Esplanade between Brighton Street and the southern end of Shorland Park?

Do you have any other comments you would like to make?

## Comments

Comments

Attached Documents

File



#### Introduction

Thank you for making a submission on the Wellington City Council's Island Bay Seawall.

Consultation runs until 5.00pm Monday, 10 November 2014.

#### Privacy Statement

All submissions (including name and contact details) are published and made available to elected members of the Council and the public. Personal information supplied will be used for the administration and reporting back to elected members of the Council and the public as part of the consultation process. All information collected will be held by Wellington City Council, 101 Wakefield Street, Wellington. Submitters have the right to access and correct personal information.

Submitter Details First Name: Tessa Last Name: Coppar Street:7 Milne Terr Suburb:Island Bay City:Wellington Country:New Zeala PostCode: 6023 Daytime Phone: +64 Mobile: +64438352 eMail: tcoppard@c	ace Ind 443835299 99 Slear.net.nz		
Resident or Ratepa	-	sident ratepayer	Other
Which Community Board Area is your property in?			
	I do not own a property	Lambton	Northern
	Conslow-Western	Outside Wellington	Southern
Wishes to be heard	•	_	
Yes			
<ul> <li>I do NOT wish to fully considered.</li> <li>Correspondence to</li> <li>Submitter</li> <li>Agent</li> <li>Both</li> </ul>	speak in support of my submiss	sion and ask that the following	submission be
Cubmission			

Submission

The Council has identified five options to resolve the damage to the Island Bay Seawall. Please indicate how you feel about each option below:

Option 1: Status quo (click 'Option 1' to view aerial photo.)

- Strongly agree
- Agree
- Neutral
- Disagree
- Strongly disagree

Fix the wall and provide a buffer by adding sand to the narrowest part of the beach where the wall is the most vulnerable to large waves and storm surge.

- Strongly agree
- Agree
- Neutral
- Disagree
- Strongly disagree

Option 3: Increase the size of the beach (click 'Option 3' to view aerial photo.)

Relocate the wall and road further inland to match the natural contour of the beach.

- Strongly agree
- Agree
- Neutral
- Disagree
- Strongly disagree

**Option 4**: Close part of The Esplanade and connect Shorland Park to the beach (*click 'Option 4' to view aerial photo.*)

Remove a section of seawall, close a part of the road and restore some coastal dunes - this option closes part of The Esplanade in front of Shorland Park.

- Strongly agree
- Agree
- Neutral
- Disagree
- Strongly disagree

Option 5: Close part of The Esplanade and the intersection between Reef Street and The Esplanade and connect the beach to Shorland Park (*click 'Option 5' to view aerial photo.*)

Remove a section of seawell, close some local roads and establish some coastal dune systems linking the beach with Shorland Park - this option closes part of The Esplanade and the Reef Street and The Esplanade intersection.

- Strongly agree
- Agree
- Neutral
- Disagree
- Strongly disagree

#### Island Bay Seawall from Coppard, Tessa

(\*please indicate which option you are referring to)

#### Comments

Option 2 : I am a regular user of the marine reserve including having volunteered with the EMR (Experiencing Marine Reserves) Programme. Island Bay beach is a sheltered habitat for many sea creatures including colonies of brittle stars and a large kelp forest. Introducing additional sand on to the beach would definitely impact on the existing ecosystem. The ongoing cost of replenishing the sand after large storms is another reason I do not support this option.

Do you have a preferred option and can you tell us more about why you chose your preferred option?

What are the things that are important to you in making your decision?

#### Comments

Options 4 and 5. I would like to see the road closed and the park connected with the beach. This would provide a fantastic amenity for the Island Bay community and the wider Wellington region. The park is extremely well-used particularly in the summer season. Enabling direct, safe access to the beach would transform this area into the jewel of the South coast's crown.

Heavy vehicle traffic increase

## Comments

As a resident of Milne Terrace I will be directly affected by an increase in traffic where Milne Terrace joins Derwent Street. Serious traffic calming measures would be needed particularly for vehicles travelling North from the coast as visibility is minimal due to a slight rise in the road South of the Milne Terrace intersection. Speed humps and a 30km limit would be needed.

Traffic Safety

Comments See above

Amenity Loss (Seawall/Esplanade)

#### Comments

No loss as there will still be sections of the wall. A paved cycling and walking path including access for dogs should be retained if possible.

Amenity Gain (Beach/Dune/Park)

#### Comments

Enormous gain - additional space reclaimed for the many pedestrians who frequent the area. Ability for children to move freely between the beach and the park.

Do you have any alternative ideas about how to manage long-term costal hazards in the area of Island Bay Esplanade between Brighton Street and the southern end of Shorland Park?

#### Comments

#### Island Bay Seawall from Coppard, Tessa

If the decision is made to keep traffic access (e.g. option 3) I would like to propose an alternative: Reduce the existing road to a single lane and have traffic moving one way only with a corresponding one way route in the opposite direction travelling down Reef street and back to the coast via Derwent Street. Advantages of this would be to reduce the volume of traffic moving between the park and the beach and to narrow the road area which divides the two.

Do you have any other comments you would like to make?

## Comments

As a keen cyclist and a Cycle Skills instructor for PedalReady I would very much like to see cycling access retained around the coast. Providing children with safe places to cycle is a priority and a cycling path adjacent to the beach could be a great facility for young cyclists in Island Bay. At the moment Oriental Bay is the only other place in central Wellington that offers a similar facility. Finally I would like to point out that Island Bay is a diverse community. While there are a significant number of older long-term residents, some of whom are fearful of change, there are also a huge number of young families who would welcome a safer connection between the beach and the park. Furthermore, the need to future-proof the area for sea-level rises and possibly increased severe storms means that as a community we must accept that change is inevitable.

#### Attached Documents

File

# 270

#### Introduction

Thank you for making a submission on the Wellington City Council's Island Bay Seawall.

Consultation runs until 5.00pm Monday, 10 November 2014.

## Privacy Statement

All submissions (including name and contact details) are published and made available to elected members of the Council and the public. Personal information supplied will be used for the administration and reporting back to elected members of the Council and the public as part of the consultation process. All information collected will be held by Wellington City Council, 101 Wakefield Street, Wellington. Submitters have the right to access and correct personal information.

Submitter Details First Name: Sarb Last Name: Johal Street:8B Frobishe Suburb:Island Bay City:Wellington Country:New Zeala PostCode: 6023 Daytime Phone: 021 Mobile: 021725707 eMail: sarb.johal@ Resident or Ratepa	nd I725707 gmail.com		
<ul> <li>Ratepayer</li> </ul>		dent ratepayer	Other
1	Board Area is your property in?	dent latepayer	Other
	I do not own a property	Lambton	Northern
	Conslow-Western	Outside Wellington	Southern
Wishes to be heard		e diolate mennigien	oodaloin
• Yes	-		
	speak in support of my submissio	n and ask that the following	submission be
fully considered.		3	
Correspondence to:			
Submitter			
Agent			
Both			

Submission

The Council has identified five options to resolve the damage to the Island Bay Seawall. Please indicate how you feel about each option below:

Option 1: Status quo (click 'Option 1' to view aerial photo.)

- Strongly agree
- Agree
- Neutral
- <sup>©</sup> Disagree
- Strongly disagree

Option 2: Fix the wall and add sand to the beach (click 'Option 2' to view aerial photo.)

Fix the wall and provide a buffer by adding sand to the narrowest part of the beach where the wall is the most vulnerable to large waves and storm surge.

- Strongly agree
- Agree
- Neutral
- Disagree
- Strongly disagree

Option 3: Increase the size of the beach (click 'Option 3' to view aerial photo.)

Relocate the wall and road further inland to match the natural contour of the beach.

- Strongly agree
- Agree
- Neutral
- Disagree
- Strongly disagree

**Option 4**: Close part of The Esplanade and connect Shorland Park to the beach (*click 'Option 4' to view aerial photo.*)

Remove a section of seawall, close a part of the road and restore some coastal dunes - this option closes part of The Esplanade in front of Shorland Park.

- Strongly agree
- Agree
- Neutral
- Disagree
- Strongly disagree

Option 5: Close part of The Esplanade and the intersection between Reef Street and The Esplanade and connect the beach to Shorland Park (*click 'Option 5' to view aerial photo.*)

Remove a section of seawell, close some local roads and establish some coastal dune systems linking the beach with Shorland Park - this option closes part of The Esplanade and the Reef Street and The Esplanade intersection.

- Strongly agree
- Agree
- Neutral
- Disagree
- Strongly disagree

Do you have any feedback or comments on the five options that have been identified?

### Island Bay Seawall from Johal, Sarb

(\*please indicate which option you are referring to)

### Comments

I prefer a solution that is staged between Option 3 and 4. Option 3 may be an interim solution that addresses immediate concerns concerning loss of business and traffic management and safety, but is not a long-term sustainable solution. I think an explicit objective to move to Option 4 as soon as is possible, perhaps within a 5 year period will enable businesses to plan, and for adequate solutions to be developed to produce a thriving little section of wellbeing - embracing adapting businesses and communities to make the most of what nature will throw as us - making it better than ever before and envy of the world.

Do you have a preferred option and can you tell us more about why you chose your preferred option?

What are the things that are important to you in making your decision?

## Comments

Heavy vehicle traffic increase

Comments

Traffic Safety

Comments

Amenity Loss (Seawall/Esplanade)

Comments

Amenity Gain (Beach/Dune/Park)

## Comments

Do you have any alternative ideas about how to manage long-term costal hazards in the area of Island Bay Esplanade between Brighton Street and the southern end of Shorland Park?

## Comments

Do you have any other comments you would like to make?

## Comments

Attached Documents

File

## Introduction

Thank you for making a submission on the Wellington City Council's Island Bay Seawall.

Consultation runs until 5.00pm Monday, 10 November 2014.

# Privacy Statement

All submissions (including name and contact details) are published and made available to elected members of the Council and the public. Personal information supplied will be used for the administration and reporting back to elected members of the Council and the public as part of the consultation process. All information collected will be held by Wellington City Council, 101 Wakefield Street, Wellington. Submitters have the right to access and correct personal information.

Submitter Details			
First Name: Marnie	•		
Last Name: Woodd		. –	
0	payer, parent, resident of Isl	-	
	If and my 3 school-aged chil	ldren	
Street:170 Derwen			
Suburb: Island Bay			
City: Wellington			
Country:			
PostCode: 6023			
Daytime Phone: 04			
Mobile: 021055542	2		
eMail: marnie.woo	dd@gmail.com		
Resident or Ratepa	yer:		
Ratepayer	Resident	esident ratepayer	Other
Which Community I	Board Area is your property in?		
Eastern	I do not own a property	Lambton	Northern
Not indicated	Onslow-Western	Outside Wellington	Southern
Wishes to be heard	1:		
Yes			
I do NOT wish to	speak in support of my submis	ssion and ask that the following	submission be
fully considered.			
Correspondence to	:		
Submitter			
Agent			
Both			

Submission

The Council has identified five options to resolve the damage to the Island Bay Seawall. Please indicate how you feel about each option below:

Option 1: Status quo (click 'Option 1' to view aerial photo.)

- Strongly agree
- Agree
- Neutral

- Disagree
- Strongly disagree

Option 2: Fix the wall and add sand to the beach (*click 'Option 2' to view aerial photo.*)

Fix the wall and provide a buffer by adding sand to the narrowest part of the beach where the wall is the most vulnerable to large waves and storm surge.

- Strongly agree
- Agree
- Neutral
- Disagree
- Strongly disagree

Option 3: Increase the size of the beach (click 'Option 3' to view aerial photo.)

Relocate the wall and road further inland to match the natural contour of the beach.

- Strongly agree
- Agree
- Neutral
- Disagree
- Strongly disagree

Option 4: Close part of The Esplanade and connect Shorland Park to the beach (*click 'Option 4' to view aerial photo.*)

Remove a section of seawall, close a part of the road and restore some coastal dunes - this option closes part of The Esplanade in front of Shorland Park.

- Strongly agree
- Agree
- Neutral
- Disagree
- Strongly disagree

Option 5: Close part of The Esplanade and the intersection between Reef Street and The Esplanade and connect the beach to Shorland Park (*click 'Option 5' to view aerial photo.*)

Remove a section of seawell, close some local roads and establish some coastal dune systems linking the beach with Shorland Park - this option closes part of The Esplanade and the Reef Street and The Esplanade intersection.

- Strongly agree
- Agree
- Neutral
- Disagree
- Strongly disagree

Do you have any feedback or comments on the five options that have been identified?

271

(\*please indicate which option you are referring to)

## Comments

Great to see more than two options. It is possible to honour the past (the heritage of the seawall) and adapt for the present (an enormous shift in demographics of ratepayers and residents living in the southern suburbs and particularly Island Bay) and future. Council staff have done great work to get the discussion to this point.

Do you have a preferred option and can you tell us more about why you chose your preferred option?

What are the things that are important to you in making your decision?

## Comments

My preferred option is 4 or 5. I am a parent who regularly uses Shorland Park, our children use the park up to 4 times a week during summer, and Island Bay beach. I am AMAZED that no child has been injured crossing from Shorland Park to the beach (to my knowledge) in the past 6 years. This is an opportunity to create a wonderful destination for grandparents, individuals, families and couples by integrating the beach with the park. What better way to honour the heritage of the suburb but by restoring its status as a destination for many Wellingtonians. Councillors PLEASE be creative and bold for the many ratepayers with families who live in this suburb looking for vision from our civic leaders. Look out your window at the leading city-to-sea bridge linking civic square to the harbour and remember the courageousness of that decision-making, yet you can see daily what a tourism and community asset it is now. Many families here want change and bold solutions. We have invested here, we are raising families here, our children go to school here, we shop and live here. We are invested here, but we expect progress and vision from our civic leaders. Don't let us down.

Heavy vehicle traffic increase

# Comments

It is nothing worse than residents on The Esplanade currently experience daily.

Traffic Safety

## Comments

It is a serious, current hazard that there is NO safe crossing for anyone from Shorland Park to the beach.

Amenity Loss (Seawall/Esplanade)

## Comments

Look at the Coastal Walkway along New Plymouth shoreline: an incredible community and tourism asset. So much so that it should have been built 50% wider; it is so popular.

Amenity Gain (Beach/Dune/Park)

# Comments

Do you have any alternative ideas about how to manage long-term costal hazards in the area of Island Bay Esplanade between Brighton Street and the southern end of Shorland Park?

## Comments

Do you have any other comments you would like to make?

#### Comments

Be bold! Be creative! Be visionary! Many people who have moved to Island Bay in the past 10 years are looking for progress and vision from you.

#### Attached Documents

File

# 272

#### Introduction

Thank you for making a submission on the Wellington City Council's Island Bay Seawall.

Consultation runs until 5.00pm Monday, 10 November 2014.

#### Privacy Statement

All submissions (including name and contact details) are published and made available to elected members of the Council and the public. Personal information supplied will be used for the administration and reporting back to elected members of the Council and the public as part of the consultation process. All information collected will be held by Wellington City Council, 101 Wakefield Street, Wellington. Submitters have the right to access and correct personal information.

Submitter Details First Name: Michelle Last Name: McGillivray Street: Suburb: City: Country: PostCode: 6023 Resident or Ratepayer:		
C Ratepayer C Resident C	Non-resident ratepayer	Other
Which Community Board Area is your prope	rty in?	
Eastern I do not own a prope	erty <sup>C</sup> Lambton	Northern
Not indicated Onslow-Western	Outside Wellington	Southern
Wishes to be heard:		
Yes		
I do NOT wish to speak in support of my s	submission and ask that the following	submission be
fully considered.		
Correspondence to:		
Submitter		
Agent		
C Both		

Submission

The Council has identified five options to resolve the damage to the Island Bay Seawall. Please indicate how you feel about each option below:

Option 1: Status quo (click 'Option 1' to view aerial photo.)

Retain the seawall in its present alignment and rebuild the damaged section of the wall to meet the current building code specifications.

- Strongly agree
- Agree
- Neutral
- Disagree
- Strongly disagree

Option 2: Fix the wall and add sand to the beach (click 'Option 2' to view aerial photo.)

- Strongly agree
- Agree
- Neutral
- Disagree
- Strongly disagree

Option 3: Increase the size of the beach (click 'Option 3' to view aerial photo.)

Relocate the wall and road further inland to match the natural contour of the beach.

- Strongly agree
- Agree
- Neutral
- Disagree
- Strongly disagree

**Option 4**: Close part of The Esplanade and connect Shorland Park to the beach (*click 'Option 4' to view aerial photo.*)

Remove a section of seawall, close a part of the road and restore some coastal dunes - this option closes part of The Esplanade in front of Shorland Park.

- Strongly agree
- Agree
- Neutral
- Disagree
- Strongly disagree

Option 5: Close part of The Esplanade and the intersection between Reef Street and The Esplanade and connect the beach to Shorland Park (*click 'Option 5' to view aerial photo.*)

Remove a section of seawell, close some local roads and establish some coastal dune systems linking the beach with Shorland Park - this option closes part of The Esplanade and the Reef Street and The Esplanade intersection.

- Strongly agree
- Agree
- Neutral
- Disagree
- Strongly disagree

Do you have any feedback or comments on the five options that have been identified?

(\*please indicate which option you are referring to)

Comments

Do you have a preferred option and can you tell us more about why you chose your preferred option?

What are the things that are important to you in making your decision?

## Comments

I would love to see Island Bay beach returned to a more natural shape and to have safer access to the beach from Shorland park for families, pedestrians and cyclists. The larger dune system allowed under Option 5 would be an attractive asset for island bay but I am concerned this option could impact heavily on residents in Reef St (sand) and Trent St (traffic). If this is the case then Option 4 seems a good compromise.

Heavy vehicle traffic increase

Comments

Traffic Safety

Comments

Amenity Loss (Seawall/Esplanade)

Comments

Amenity Gain (Beach/Dune/Park)

# Comments

Do you have any alternative ideas about how to manage long-term costal hazards in the area of Island Bay Esplanade between Brighton Street and the southern end of Shorland Park?

# Comments

Do you have any other comments you would like to make?

# Comments

Attached Documents

File

# 273

## Introduction

Thank you for making a submission on the Wellington City Council's Island Bay Seawall.

Consultation runs until 5.00pm Monday, 10 November 2014.

# Privacy Statement

All submissions (including name and contact details) are published and made available to elected members of the Council and the public. Personal information supplied will be used for the administration and reporting back to elected members of the Council and the public as part of the consultation process. All information collected will be held by Wellington City Council, 101 Wakefield Street, Wellington. Submitters have the right to access and correct personal information.

Submitter Details First Name: Ben Last Name: White Street:236A The Esplanade Suburb: Island Bay City: Wellington Country: New Zealand PostCode: 6023 Daytime Phone: +64272900423 Mobile: +64272900423 eMail: Benjamin.white@xtra.co.nz Resident or Ratepayer: Resident Other Ratepayer Non-resident ratepayer Which Community Board Area is your property in? Eastern
I do not own a property Northern Lambton Onslow-Western Not indicated Outside Wellington Southern Wishes to be heard: Yes <sup>6</sup> I do NOT wish to speak in support of my submission and ask that the following submission be fully considered. Correspondence to: Submitter Agent Both

Submission

The Council has identified five options to resolve the damage to the Island Bay Seawall. Please indicate how you feel about each option below:

Option 1: Status quo (click 'Option 1' to view aerial photo.)

- Strongly agree
- Agree
- Neutral
- Disagree
- Strongly disagree

Option 2: Fix the wall and add sand to the beach (click 'Option 2' to view aerial photo.)

Fix the wall and provide a buffer by adding sand to the narrowest part of the beach where the wall is the most vulnerable to large waves and storm surge.

- Strongly agree
- Agree
- Neutral
- Disagree
- Strongly disagree

Option 3: Increase the size of the beach (click 'Option 3' to view aerial photo.)

Relocate the wall and road further inland to match the natural contour of the beach.

- Strongly agree
- Agree
- Neutral
- Disagree
- Strongly disagree

**Option 4**: Close part of The Esplanade and connect Shorland Park to the beach (*click 'Option 4' to view aerial photo.*)

Remove a section of seawall, close a part of the road and restore some coastal dunes - this option closes part of The Esplanade in front of Shorland Park.

- Strongly agree
- Agree
- Neutral
- Disagree
- Strongly disagree

Option 5: Close part of The Esplanade and the intersection between Reef Street and The Esplanade and connect the beach to Shorland Park (*click 'Option 5' to view aerial photo.*)

Remove a section of seawell, close some local roads and establish some coastal dune systems linking the beach with Shorland Park - this option closes part of The Esplanade and the Reef Street and The Esplanade intersection.

- Strongly agree
- Agree
- Neutral
- Disagree
- Strongly disagree

Do you have any feedback or comments on the five options that have been identified?

#### Island Bay Seawall from White, Ben

(\*please indicate which option you are referring to)

## Comments

Do you have a preferred option and can you tell us more about why you chose your preferred option?

What are the things that are important to you in making your decision?

## Comments

Opotion 5, Rising sea levels and more sever weather patterns suggest it will be a constant struggle in the future to retain the sea wall in its present location, Allowing the beach to reconnect with the dune area in Shorland Park will recreate a great natural area with excellent amenity value and greatly enhance the environs of Island Bay for all to enjoy.

Heavy vehicle traffic increase

Comments

Traffic Safety

## Comments

Amenity Loss (Seawall/Esplanade)

Comments

Amenity Gain (Beach/Dune/Park)

## Comments

Option 5 is a very exciting opportunity to recreate a small part of a natural dune system that has been totally lost on the south coast of Wellington.

Do you have any alternative ideas about how to manage long-term costal hazards in the area of Island Bay Esplanade between Brighton Street and the southern end of Shorland Park?

## Comments

Do you have any other comments you would like to make?

#### Comments

WCC is running a another great consultation process. Quality of the information provided is top shelf.

#### Attached Documents

File

#### Introduction

Thank you for making a submission on the Wellington City Council's Island Bay Seawall.

Consultation runs until 5.00pm Monday, 10 November 2014.

#### Privacy Statement

All submissions (including name and contact details) are published and made available to elected members of the Council and the public. Personal information supplied will be used for the administration and reporting back to elected members of the Council and the public as part of the consultation process. All information collected will be held by Wellington City Council, 101 Wakefield Street, Wellington. Submitters have the right to access and correct personal information.

Submitter Details First Name: Ralph Last Name: Wilkins Street:9 Dover Str Suburb:Island Bay City:Wellington Country: PostCode: 6023 eMail: ralph.wilkins Resident or Ratepa	eet son@xtra.co.nz		
Ratepayer	Resident Non-resident	ent ratepaver	Other
	Board Area is your property in?		
	I do not own a property	Lambton	Northern
Not indicated	Onslow-Western	Outside Wellington	Southern
Wishes to be heard	:	_	
Yes			
<ul> <li>I do NOT wish to fully considered.</li> <li>Correspondence to</li> <li>Submitter</li> <li>Agent</li> <li>Both</li> </ul>	speak in support of my submissio	n and ask that the following	submission be

Submission

The Council has identified five options to resolve the damage to the Island Bay Seawall. Please indicate how you feel about each option below:

Option 1: Status quo (click 'Option 1' to view aerial photo.)

- Strongly agree
- Agree
- Neutral
- Disagree
- Strongly disagree

#### Island Bay Seawall from Wilkinson, Ralph

Option 2: Fix the wall and add sand to the beach (click 'Option 2' to view aerial photo.)

Fix the wall and provide a buffer by adding sand to the narrowest part of the beach where the wall is the most vulnerable to large waves and storm surge.

- Strongly agree
- Agree
- Neutral
- Disagree
- Strongly disagree

Option 3: Increase the size of the beach (click 'Option 3' to view aerial photo.)

Relocate the wall and road further inland to match the natural contour of the beach.

- Strongly agree
- Agree
- Neutral
- Disagree
- Strongly disagree

Option 4: Close part of The Esplanade and connect Shorland Park to the beach (*click 'Option 4' to view aerial photo.*)

Remove a section of seawall, close a part of the road and restore some coastal dunes - this option closes part of The Esplanade in front of Shorland Park.

- Strongly agree
- Agree
- Neutral
- C Disagree
- G Strongly disagree

Option 5: Close part of The Esplanade and the intersection between Reef Street and The Esplanade and connect the beach to Shorland Park (*click 'Option 5' to view aerial photo.*)

Remove a section of seawell, close some local roads and establish some coastal dune systems linking the beach with Shorland Park - this option closes part of The Esplanade and the Reef Street and The Esplanade intersection.

- Strongly agree
- Agree
- Neutral
- Disagree
- Strongly disagree

Do you have any feedback or comments on the five options that have been identified?

(\*please indicate which option you are referring to)

#### Island Bay Seawall from Wilkinson, Ralph

#### Comments

Comment on options 4 & 5. Road closure interrupts the iconic coastal seaside drive around Wellington waterfront, It has negative impacts for private vehicle motorist and cyclists, heavy traffic usage and local residents. This is a significant route for heavy vehicles going to the Happy Valley tip. Road closure should never have made the options and is completely unacceptable. Council officers waste of ratepayers money in commissioning an additional report on a supplementary road closure option - option 5 - is both inexplicable and unacceptable. It was even proposed to trial this before consultation - in an attempt to ram these options through. Where does the agenda for road closure arise from? The other three, less invasive options (i.e. broadly the status quo for road access) provide adequate communal space for the annual Island Bay Festival and the blessing of the fleet - it works perfectly well at present.

Do you have a preferred option and can you tell us more about why you chose your preferred option?

What are the things that are important to you in making your decision?

Comments

Heavy vehicle traffic increase

## Comments

Route options 4 and 5 don't address increased heavy traffic - they just reroute it, down narrow roads and intersections. Better ways of addressing this issue are a). short term - build a pedestrian overpass walkway from Shorland park to the beach and b). longer term, identify and develop a new rubbish dump.

Traffic Safety

Comments

Amenity Loss (Seawall/Esplanade)

Comments

Amenity Gain (Beach/Dune/Park)

# Comments

Do you have any alternative ideas about how to manage long-term costal hazards in the area of Island Bay Esplanade between Brighton Street and the southern end of Shorland Park?

# Comments

Do you have any other comments you would like to make?

# Comments

# Island Bay Seawall from Wilkinson, Ralph

Attached Documents

File

# Introduction

Thank you for making a submission on the Wellington City Council's Island Bay Seawall.

Consultation runs until 5.00pm Monday, 10 November 2014.

# Privacy Statement

All submissions (including name and contact details) are published and made available to elected members of the Council and the public. Personal information supplied will be used for the administration and reporting back to elected members of the Council and the public as part of the consultation process. All information collected will be held by Wellington City Council, 101 Wakefield Street, Wellington. Submitters have the right to access and correct personal information.

Submitter Details First Name: Dianne				
Last Name: Hendey Street:	у			
Suburb:				
City:				
Country:				
PostCode: 6023				
Daytime Phone: 64				
eMail: hendey@ac	-			
Resident or Ratepa	-			
Ratepayer			ent ratepayer	Other
	Board Area is your prope			
Eastern		erty	Lambton	Northern
Not indicated	Onslow-Western		Outside Wellington	Southern
Wishes to be heard	:			
Yes				
I do NOT wish to	speak in support of my	submissior	and ask that the followin	g submission be
fully considered.				
Correspondence to:	:			
Submitter				
Agent				
Both				

Submission

The Council has identified five options to resolve the damage to the Island Bay Seawall. Please indicate how you feel about each option below:

Option 1: Status quo (click 'Option 1' to view aerial photo.)

- Strongly agree
- Agree
- Neutral
- Disagree
- Strongly disagree

Fix the wall and provide a buffer by adding sand to the narrowest part of the beach where the wall is the most vulnerable to large waves and storm surge.

- Strongly agree
- Agree
- Neutral
- Disagree
- Strongly disagree

Option 3: Increase the size of the beach (click 'Option 3' to view aerial photo.)

Relocate the wall and road further inland to match the natural contour of the beach.

- Strongly agree
- Agree
- Neutral
- Disagree
- Strongly disagree

**Option 4**: Close part of The Esplanade and connect Shorland Park to the beach (*click 'Option 4' to view aerial photo.*)

Remove a section of seawall, close a part of the road and restore some coastal dunes - this option closes part of The Esplanade in front of Shorland Park.

- Strongly agree
- Agree
- Neutral
- Disagree
- <sup>6</sup> Strongly disagree

Option 5: Close part of The Esplanade and the intersection between Reef Street and The Esplanade and connect the beach to Shorland Park (*click 'Option 5' to view aerial photo.*)

Remove a section of seawell, close some local roads and establish some coastal dune systems linking the beach with Shorland Park - this option closes part of The Esplanade and the Reef Street and The Esplanade intersection.

- Strongly agree
- Agree
- Neutral
- Disagree
- Strongly disagree

Do you have any feedback or comments on the five options that have been identified?

(\*please indicate which option you are referring to)

# **Comments**

4 & 5. I do not consider that closing the roads will make the environment safer for children - it will just change the nature of the hazards. The one death on the Esplanade in recent years was due to drunk driving at high speed and failure to take a bend.

Do you have a preferred option and can you tell us more about why you chose your preferred option?

What are the things that are important to you in making your decision?

# Comments

3. 'The Esplanade' will remain an accurate description of its location Being able to walk and drive beside the sea and enjoy the view Quick access to the beach The curve of the beach is in line with what it should be and there is less risk of future damage to the sea wall The best compromise between protection of the environment and access to it. Direct vehicle access from the Quarry to the Airport

Heavy vehicle traffic increase

# **Comments**

3. The traffic flows will remain much the same as they are now 4&5 There will be a substantial increase in heavy vehicle traffic travelling down awkward suburban streets with housing on both sides. Especially difficult turning from Derwent to the right onto The Esplanade

**Traffic Safety** 

# **Comments**

3. Traffic on a road that has a footpath and the sea on one side and a footpath plus some housing on the other and safe places for crossing is safe 4&5 more traffic will travel down suburban streets with housing on both sides - greater the opportunity for accidents

Amenity Loss (Seawall/Esplanade)

# **Comments**

3. Existing parking remains. The wall remains. 4&5 Loss of parking. Loss of easy access. Harder to access if disabled

Amenity Gain (Beach/Dune/Park)

# Comments

3. Is a compromise between retaining the ability to drive beside the sea, increasing the size of the beach and aligning the wall and road to match the natural contour of the beach (and thus reducing the risk of future damage to the wall) 4&5 more beach/dune/park

Do you have any alternative ideas about how to manage long-term costal hazards in the area of Island Bay Esplanade between Brighton Street and the southern end of Shorland Park?

# Comments

Do you have any other comments you would like to make?

# Comments

Attached Documents

File

# Introduction

Thank you for making a submission on the Wellington City Council's Island Bay Seawall.

Consultation runs until 5.00pm Monday, 10 November 2014.

# Privacy Statement

All submissions (including name and contact details) are published and made available to elected members of the Council and the public. Personal information supplied will be used for the administration and reporting back to elected members of the Council and the public as part of the consultation process. All information collected will be held by Wellington City Council, 101 Wakefield Street, Wellington. Submitters have the right to access and correct personal information.

Submitter Details First Name: Amy Last Name: Bowan Street:174A The Es Suburb:Island Bay City:Wellington Country: PostCode: 6023	splanade			
Mobile: 021 1194 12				
eMail: amicitab@y				
Resident or Ratepa	-	-		-
Ratepayer	Resident	Non-reside	ent ratepayer	Other
	Board Area is your prop			
Eastern	I do not own a prop	perty	Lambton	Northern
Not indicated	Onslow-Western		Outside Wellington	Southern
Wishes to be heard	:			
Yes				
I do NOT wish to	speak in support of my	y submission	and ask that the followin	g submission be
fully considered.				
Correspondence to:				
Submitter				
Agent				
Both				

Submission

The Council has identified five options to resolve the damage to the Island Bay Seawall. Please indicate how you feel about each option below:

Option 1: Status quo (click 'Option 1' to view aerial photo.)

- Strongly agree
- Agree
- Neutral
- Disagree
- Strongly disagree

Fix the wall and provide a buffer by adding sand to the narrowest part of the beach where the wall is the most vulnerable to large waves and storm surge.

- Strongly agree
- Agree
- Neutral
- Disagree
- Strongly disagree

Option 3: Increase the size of the beach (click 'Option 3' to view aerial photo.)

Relocate the wall and road further inland to match the natural contour of the beach.

- Strongly agree
- Agree
- Neutral
- Disagree
- Strongly disagree

**Option 4**: Close part of The Esplanade and connect Shorland Park to the beach (*click 'Option 4' to view aerial photo.*)

Remove a section of seawall, close a part of the road and restore some coastal dunes - this option closes part of The Esplanade in front of Shorland Park.

- Strongly agree
- Agree
- Neutral
- Disagree
- Strongly disagree

Option 5: Close part of The Esplanade and the intersection between Reef Street and The Esplanade and connect the beach to Shorland Park (*click 'Option 5' to view aerial photo.*)

Remove a section of seawell, close some local roads and establish some coastal dune systems linking the beach with Shorland Park - this option closes part of The Esplanade and the Reef Street and The Esplanade intersection.

- Strongly agree
- Agree
- Neutral
- Disagree
- Strongly disagree

Do you have any feedback or comments on the five options that have been identified?

(\*please indicate which option you are referring to)

## Comments

Do you have a preferred option and can you tell us more about why you chose your preferred option?

What are the things that are important to you in making your decision?

## Comments

I prefer options 4 and 5 which will restore/establish coastal dunes, allowing the beach to follow natural contours and re route the road further inland.

Heavy vehicle traffic increase

# Comments

Traffic Safety

Comments

Nice for young families to have beach/park area joined with no traffic

Amenity Loss (Seawall/Esplanade)

## Comments

Amenity Gain (Beach/Dune/Park)

# Comments

Do you have any alternative ideas about how to manage long-term costal hazards in the area of Island Bay Esplanade between Brighton Street and the southern end of Shorland Park?

# Comments

Do you have any other comments you would like to make?

# Comments

Attached Documents

File

# 277

#### Introduction

Thank you for making a submission on the Wellington City Council's Island Bay Seawall.

Consultation runs until 5.00pm Monday, 10 November 2014.

## Privacy Statement

All submissions (including name and contact details) are published and made available to elected members of the Council and the public. Personal information supplied will be used for the administration and reporting back to elected members of the Council and the public as part of the consultation process. All information collected will be held by Wellington City Council, 101 Wakefield Street, Wellington. Submitters have the right to access and correct personal information.

Submitter Details First Name: Fiona Cocker Last Name: Ghane Street:5 The Parad Suburb:Island Bay City:Wellington	m le		
Country:			
PostCode: 6023			
	rillghanem@gmail.com		
Resident or Ratepa			
1 2	Resident Non-		Other
	Board Area is your property in		
	I do not own a property Onslow-Western	Lambton Outside Wellington	Northern Southern
Wishes to be heard		Outside Weinington	Southern
<ul> <li>Yes</li> </ul>	•		
		ssion and ask that the following	submission be
Agent			
Both			

Submission

The Council has identified five options to resolve the damage to the Island Bay Seawall. Please indicate how you feel about each option below:

Option 1: Status quo (click 'Option 1' to view aerial photo.)

- Strongly agree
- Agree
- Neutral
- Disagree
- Strongly disagree

Fix the wall and provide a buffer by adding sand to the narrowest part of the beach where the wall is the most vulnerable to large waves and storm surge.

- Strongly agree
- Agree
- Neutral
- Disagree
- Strongly disagree

Option 3: Increase the size of the beach (click 'Option 3' to view aerial photo.)

Relocate the wall and road further inland to match the natural contour of the beach.

- Strongly agree
- Agree
- Neutral
- Disagree
- Strongly disagree

**Option 4**: Close part of The Esplanade and connect Shorland Park to the beach (*click 'Option 4' to view aerial photo.*)

Remove a section of seawall, close a part of the road and restore some coastal dunes - this option closes part of The Esplanade in front of Shorland Park.

- Strongly agree
- Agree
- Neutral
- Disagree
- Strongly disagree

Option 5: Close part of The Esplanade and the intersection between Reef Street and The Esplanade and connect the beach to Shorland Park (*click 'Option 5' to view aerial photo.*)

Remove a section of seawell, close some local roads and establish some coastal dune systems linking the beach with Shorland Park - this option closes part of The Esplanade and the Reef Street and The Esplanade intersection.

- Strongly agree
- Agree
- Neutral
- Disagree
- Strongly disagree

Do you have any feedback or comments on the five options that have been identified?

(\*please indicate which option you are referring to)

#### Island Bay Seawall from Cockerill-Ghanem, Fiona

# 277

# Comments

I would like the wall to very rebuilt (Option 1). I do not want any road closures or sand dunes as this will create further issues with sand relocation, traffic congestion, impact on home owners, risk to small children heading towards the water or vice versa towards the traffic,etc.

Do you have a preferred option and can you tell us more about why you chose your preferred option?

What are the things that are important to you in making your decision?

# Comments

Option 1. I would like the retaining of the unique nature of this coastal road. It works well as it is. The high water rises, if they actually occur, will not be stopped by any option. I believe that by changing the way it is we actually create more problems.

Heavy vehicle traffic increase

# Comments

This will definitely create more issues for the community if there are road closures.

Traffic Safety

# Comments

With road closures and directing traffic into small roads will increase risk to other road users and pedestrians. If the road closures happen what will the impact be on the cycle way - heavy traffic crossing the 'safe' cycleway for the nervous and children will defeat the whole purpose!!!

Amenity Loss (Seawall/Esplanade)

# Comments

This road is enjoyed by all sections of society and it is lovely to be able to drive around this area with visitors, family, children. Especially in gale force winds and rain. I would not want to be out there with the whipping of sand, if there were sand dunes.

Amenity Gain (Beach/Dune/Park)

# Comments

None!! It will create further dangers for families with small children - it will create blind spots if you're either in the park or the beach. I would not want my child to be exposed to a water (beach)or traffic (from the park) risk. The sand dunes will also be costly in terms of the cleaning up after a strong wind!! It would also mean road closures which will create further issues for the community.

Do you have any alternative ideas about how to manage long-term costal hazards in the area of Island Bay Esplanade between Brighton Street and the southern end of Shorland Park?

# Comments

No. Leave it as it is.

## Comments

It is great to see that better consultation happened with the community. I would like to see this happen with all projects.

**Attached Documents** 

File

# 278

# Introduction

Thank you for making a submission on the Wellington City Council's Island Bay Seawall.

Consultation runs until 5.00pm Monday, 10 November 2014.

# Privacy Statement

All submissions (including name and contact details) are published and made available to elected members of the Council and the public. Personal information supplied will be used for the administration and reporting back to elected members of the Council and the public as part of the consultation process. All information collected will be held by Wellington City Council, 101 Wakefield Street, Wellington. Submitters have the right to access and correct personal information.

Submitter Details First Name: Ritch Last Name: Wood Organisation: None Street:2 Oku Stree Suburb:Island Bay City:Wellington Country: PostCode: 6023 Daytime Phone: (04 Mobile: 027 441 024 eMail: ritch.wood5	t ) 383 4188 46 6@gmail.com			
Resident or Ratepa		Non-reside	ant rotopoyor	Other
Ratepayer			ent ratepayer	• Other
Eastern	Board Area is your prop I do not own a pro		Cambton	Northern
	<ul> <li>Onslow-Western</li> </ul>	perty	Outside Wellington	Southern
Wishes to be heard			Outside Weinington	Countern
• Yes	•			
	speak in support of m	v submission	and ask that the following	submission be
fully considered.		<b>,</b>	5	
Correspondence to:				
Submitter				
Agent				
Both				
Submission				

Submission

The Council has identified five options to resolve the damage to the Island Bay Seawall. Please indicate how you feel about each option below:

Option 1: Status quo (click 'Option 1' to view aerial photo.)

- Strongly agree
- Agree
- Neutral
- Disagree

Strongly disagree

Option 2: Fix the wall and add sand to the beach (click 'Option 2' to view aerial photo.)

Fix the wall and provide a buffer by adding sand to the narrowest part of the beach where the wall is the most vulnerable to large waves and storm surge.

- Strongly agree
- Agree
- Neutral
- Disagree
- Strongly disagree

Option 3: Increase the size of the beach (click 'Option 3' to view aerial photo.)

Relocate the wall and road further inland to match the natural contour of the beach.

- Strongly agree
- Agree
- Neutral
- Disagree
- Strongly disagree

Option 4: Close part of The Esplanade and connect Shorland Park to the beach (*click 'Option 4' to view aerial photo.*)

Remove a section of seawall, close a part of the road and restore some coastal dunes - this option closes part of The Esplanade in front of Shorland Park.

- Strongly agree
- Agree
- Neutral
- Disagree
- Strongly disagree

Option 5: Close part of The Esplanade and the intersection between Reef Street and The Esplanade and connect the beach to Shorland Park (*click 'Option 5' to view aerial photo.*)

Remove a section of seawell, close some local roads and establish some coastal dune systems linking the beach with Shorland Park - this option closes part of The Esplanade and the Reef Street and The Esplanade intersection.

- Strongly agree
- Agree
- Neutral
- Disagree
- Strongly disagree

Do you have any feedback or comments on the five options that have been identified?

(\*please indicate which option you are referring to)

# Comments

As a engineer, with considerable experience in the design of large road work projects in North America, I cannot understand how following the natural contour of the coast is not the logical (and only) option under consideration (and in the process preserving the coastal 'round the bays' route enjoyed by thousands each day). I have lived in Island Bay for 20 years (formerly on The Esplanade). Since moving here in 1994 I have often wondered how the engineer who designed the short section of road in question, ever got licensed, and his 'shortest route between two points' design approved. I am quite sure the design, if proposed today, would not meet local approval. I attended the first public meeting on the 9th of October, and thought that it was really, really great to see such a great panel of experts available for public consultation. However, after hearing the general public's concerns and input, I had to leave as I knew that the task at hand would be quite frustrating for the experts. I actually heard one fellow state 'can't you just put new reinforcing steel back into the old wall...'. Good luck on convincing the locals that Option Three is the only real viable option, and I look forward to see the road being reinstated as it should have been first designed and built.

Do you have a preferred option and can you tell us more about why you chose your preferred option?

What are the things that are important to you in making your decision?

## Comments

Natural contour of the beach preserved (reinstating it to it's former glory days). Local arterial traffic not unduly affected by rerouting. The council needs to spend as much money (and time) to do the right thing. The beach does not need to be connected to Shoreline Park. Adequate parking available for beach (and park) goers. Please do not listen to the opinions of people who are not experts in design.

Heavy vehicle traffic increase

Comments

Traffic Safety

Comments

Amenity Loss (Seawall/Esplanade)

Comments

Amenity Gain (Beach/Dune/Park)

# Comments

Do you have any alternative ideas about how to manage long-term costal hazards in the area of Island Bay Esplanade between Brighton Street and the southern end of Shorland Park?

Do you have any other comments you would like to make?

## Comments

Comments

Attached Documents

File

# 279

# Introduction

Thank you for making a submission on the Wellington City Council's Island Bay Seawall.

Consultation runs until 5.00pm Monday, 10 November 2014.

# Privacy Statement

All submissions (including name and contact details) are published and made available to elected members of the Council and the public. Personal information supplied will be used for the administration and reporting back to elected members of the Council and the public as part of the consultation process. All information collected will be held by Wellington City Council, 101 Wakefield Street, Wellington. Submitters have the right to access and correct personal information.

Submitter Details First Name: Rachael Last Name: Bell Street:29 Beach Street Suburb:Island Bay City:Wellington Country: PostCode: 6023 Daytime Phone: 04 383 6440 Mobile: 021 237 2718 eMail: rachaelbell@paradise.net.nz Resident or Ratepayer:		
	n-resident ratepayer	Other
Which Community Board Area is your property i		Othor
Eastern     I do not own a property	C Lambton	Northern
Not indicated     Onslow-Western	Outside Wellington	Southern
Wishes to be heard:	e steres i transgrati	
• Yes		
• I do NOT wish to speak in support of my sub	mission and ask that the following	submission be
fully considered.		, ,
Correspondence to:		
C Submitter		
Agent		
Both		

Submission

The Council has identified five options to resolve the damage to the Island Bay Seawall. Please indicate how you feel about each option below:

Option 1: Status quo (click 'Option 1' to view aerial photo.)

- Strongly agree
- Agree
- Neutral
- Disagree
- Strongly disagree

Option 2: Fix the wall and add sand to the beach (click 'Option 2' to view aerial photo.)

Fix the wall and provide a buffer by adding sand to the narrowest part of the beach where the wall is the most vulnerable to large waves and storm surge.

- Strongly agree
- Agree
- Neutral
- Disagree
- Strongly disagree

Option 3: Increase the size of the beach (click 'Option 3' to view aerial photo.)

Relocate the wall and road further inland to match the natural contour of the beach.

- Strongly agree
- Agree
- Neutral
- Disagree
- Strongly disagree

Option 4: Close part of The Esplanade and connect Shorland Park to the beach (*click 'Option 4' to view aerial photo.*)

Remove a section of seawall, close a part of the road and restore some coastal dunes - this option closes part of The Esplanade in front of Shorland Park.

- Strongly agree
- Agree
- Neutral
- Disagree
- Strongly disagree

Option 5: Close part of The Esplanade and the intersection between Reef Street and The Esplanade and connect the beach to Shorland Park (*click 'Option 5' to view aerial photo.*)

Remove a section of seawell, close some local roads and establish some coastal dune systems linking the beach with Shorland Park - this option closes part of The Esplanade and the Reef Street and The Esplanade intersection.

- Strongly agree
- Agree
- Neutral
- Disagree
- Strongly disagree

Do you have any feedback or comments on the five options that have been identified?

### Island Bay Seawall from Bell, Rachael

(\*please indicate which option you are referring to)

## Comments

I believe any efforts to retain the status quo will be a waste of money. Current damage to the sea wall makes this the perfect time to explore alternatives, and hopefully reinstate a dune system more able to cope with predicted sea level rises and increased storm events. I sincerely hope that common sense prevails, and that this does not become just a missed opportunity.

Do you have a preferred option and can you tell us more about why you chose your preferred option?

What are the things that are important to you in making your decision?

## Comments

My preferred option is to reinstate the sand dune system and connect Shoreland Park with the beach, ie. either option 4 or 5. However, I think option 5 will have greater impact on traffic for residents on Trent St, so therefore prefer option 4 overall.

Heavy vehicle traffic increase

# Comments

Heavy vehicle traffic will not 'increase' - it will shift. By my (very brief, and therefore possibly incorrect) interpretation, HV figures are stated as increasing by 44%, 71% and 554%. However these seemingly enormous percentages all appear to be referring to the same 15 trucks. These trucks already constitute a hazard on the road running between Shoreland Park and the beachfront. I would like to see efforts (driver education perhaps, or traffic calming) put into slowing these trucks down. (Also, slowing the average 34 trucks already travelling down Derwent Street). Overall, the traffic count data is not easy for the public to interpret. In future I think raw numbers would be more useful than percentage increases. Ultimately, the best way to get an accurate picture of impacts on traffic will be a trial road closure, being sure to collect reliable before and after data.

Traffic Safety

## Comments

This is a perfect opportunity to improve traffic safety.In particular I believe the Beach St/Derwent St/Esplanade intersection needs to be addressed. A round-a-bout perhaps? Most cars (and trucks) currently travel too fast on this turning, with many neglecting to indicate. Also, the intersection of Reef St and The Parade is a bit of a blind spot (for cars turning right onto the Parade).

Amenity Loss (Seawall/Esplanade)

## Comments

I am sure the seawall can be retained in a different form within the park somehow.

Amenity Gain (Beach/Dune/Park)

## Comments

So long as it is done sensitively, and with adequate resources, extending the sand dunes would be a fantastic gain. Creating a park with uninterrupted access to the shore, without a hazardous road in between, would also be a great amenity, not just for Island Bay residents, but for all visitors who

come to the beach and suburb too.

Do you have any alternative ideas about how to manage long-term costal hazards in the area of Island Bay Esplanade between Brighton Street and the southern end of Shorland Park?

## Comments

Do you have any other comments you would like to make?

## Comments

I would like to see experts - for example in sand dune management - consulted before making any major decisions. I also hope the experiences and expertise of the Island Bay Coast Care group are utilised.

## Attached Documents

File

## Introduction

Thank you for making a submission on the Wellington City Council's Island Bay Seawall.

Consultation runs until 5.00pm Monday, 10 November 2014.

# Privacy Statement

All submissions (including name and contact details) are published and made available to elected members of the Council and the public. Personal information supplied will be used for the administration and reporting back to elected members of the Council and the public as part of the consultation process. All information collected will be held by Wellington City Council, 101 Wakefield Street, Wellington. Submitters have the right to access and correct personal information.

Submitter Details First Name: Steffen Last Name: Sorens Street:4 Trent Stre Suburb:Island Bay City:Wellington Country:New Zeala PostCode: 6023 eMail: Ssorensen @ Resident or Ratepa	en et Ind Dxtra.co.nz		
Ratepayer	Resident Non-resi	dent ratepayer	Other
	Board Area is your property in?		
	I do not own a property	Lambton	Northern
Not indicated	Onslow-Western	Outside Wellington	Southern
Wishes to be heard	:		
Yes			
	speak in support of my submission	on and ask that the following	submission be
fully considered.			
Correspondence to:			
C Submitter			
Agent			
Both			

Submission

The Council has identified five options to resolve the damage to the Island Bay Seawall. Please indicate how you feel about each option below:

Option 1: Status quo (click 'Option 1' to view aerial photo.)

- Strongly agree
- Agree
- Neutral
- Disagree
- Strongly disagree

Option 2: Fix the wall and add sand to the beach (click 'Option 2' to view aerial photo.)

Fix the wall and provide a buffer by adding sand to the narrowest part of the beach where the wall is the most vulnerable to large waves and storm surge.

- Strongly agree
- Agree
- Neutral
- C Disagree
- Strongly disagree

Option 3: Increase the size of the beach (click 'Option 3' to view aerial photo.)

Relocate the wall and road further inland to match the natural contour of the beach.

- Strongly agree
- Agree
- Neutral
- Disagree
- Strongly disagree

**Option 4**: Close part of The Esplanade and connect Shorland Park to the beach (*click 'Option 4' to view aerial photo.*)

Remove a section of seawall, close a part of the road and restore some coastal dunes - this option closes part of The Esplanade in front of Shorland Park.

- Strongly agree
- Agree
- Neutral
- Disagree
- Strongly disagree

Option 5: Close part of The Esplanade and the intersection between Reef Street and The Esplanade and connect the beach to Shorland Park (*click 'Option 5' to view aerial photo.*)

Remove a section of seawell, close some local roads and establish some coastal dune systems linking the beach with Shorland Park - this option closes part of The Esplanade and the Reef Street and The Esplanade intersection.

- Strongly agree
- Agree
- Neutral
- Disagree
- Strongly disagree

Do you have any feedback or comments on the five options that have been identified?

(\*please indicate which option you are referring to)

#### Island Bay Seawall from Sorensen, Steffen

#### Comments

It is very important that additional traffic controls are considered for Option 4. If the road between the beach and Shoreland Park were to be closed, there is a danger that heavy traffic will favour Trent Street or Brighton Street over Reef Street. This would seem likely especially for traffic going to the landfill where going through Trent Street or Brighton/Humber Streets and then up over the hill through Severn Street, could easily be favoured, over Reef Street/Derwent Street/Esplanade. To avoid this controls should be put in place in both Trent and Brighton Streets that discourage through traffic. Additionally the road via Reef Street, The Parade and Derwent Street onto The Esplanade should be made as friendly as possible for traffic, especially heavy.

Do you have a preferred option and can you tell us more about why you chose your preferred option?

What are the things that are important to you in making your decision?

#### Comments

Option 4. This is because we have a unique opportunity to create something special incorporating the beach and the park. However, this will only work if the park is also upgraded and the access to the facility from the community is considered as part of a holistic approach. Also, there is a danger that the nett effect on the community is negative if the potential traffic problems resulting from closing The Esplanade are not considered.

Heavy vehicle traffic increase

#### Comments

Yes, see above regarding implementation of traffic controls in Trent and Brighton Streets.

**Traffic Safety** 

Comments As above.

Amenity Loss (Seawall/Esplanade)

#### Comments

I think the integration of the beach and the park outweighs the negative impact of losing a part of The Esplanade.

Amenity Gain (Beach/Dune/Park)

#### Comments

As stated above, I think it is a unique opportunity to create something special. But it has to be done right!

Do you have any alternative ideas about how to manage long-term costal hazards in the area of Island Bay Esplanade between Brighton Street and the southern end of Shorland Park?

#### Comments

Created by WCC Online submissions Page 3 of 4

Do you have any other comments you would like to make?

#### Comments

Attached Documents

File No records to display.

#### Introduction

Thank you for making a submission on the Wellington City Council's Island Bay Seawall.

Consultation runs until 5.00pm Monday, 10 November 2014.

#### Privacy Statement

All submissions (including name and contact details) are published and made available to elected members of the Council and the public. Personal information supplied will be used for the administration and reporting back to elected members of the Council and the public as part of the consultation process. All information collected will be held by Wellington City Council, 101 Wakefield Street, Wellington. Submitters have the right to access and correct personal information.

Submitter Details First Name: Lars Last Name: Mathiasen Street:170 Derwent Street Suburb:Island Bay City:Wellington Country: PostCode: 6023 Daytime Phone: 04 977 29 Mobile: 027 733 5557 eMail: Iars.mathiasen@g Resident or Ratepayer:	24		
	esident <sup>©</sup> Non-resid	ent ratepayer	Other
Which Community Board A		entratepayer	Other
	o not own a property	Lambton	Northern
Not indicated     One		Outside Wellington	Southern
Wishes to be heard:		<u> </u>	
Yes			
I do NOT wish to speak	in support of my submissior	n and ask that the following s	ubmission be
fully considered.		0	
Correspondence to:			
Submitter			
Agent			
Both			

Submission

The Council has identified five options to resolve the damage to the Island Bay Seawall. Please indicate how you feel about each option below:

Option 1: Status quo (click 'Option 1' to view aerial photo.)

Retain the seawall in its present alignment and rebuild the damaged section of the wall to meet the current building code specifications.

- Strongly agree
- Agree
- Neutral
- Disagree
- Strongly disagree

Option 2: Fix the wall and add sand to the beach (click 'Option 2' to view aerial photo.)

Fix the wall and provide a buffer by adding sand to the narrowest part of the beach where the wall is the most vulnerable to large waves and storm surge.

- Strongly agree
- Agree
- Neutral
- Disagree
- Strongly disagree

Option 3: Increase the size of the beach (click 'Option 3' to view aerial photo.)

Relocate the wall and road further inland to match the natural contour of the beach.

- Strongly agree
- Agree
- Neutral
- Disagree
- Strongly disagree

Option 4: Close part of The Esplanade and connect Shorland Park to the beach (*click 'Option 4' to view aerial photo.*)

Remove a section of seawall, close a part of the road and restore some coastal dunes - this option closes part of The Esplanade in front of Shorland Park.

- Strongly agree
- Agree
- Neutral
- Disagree
- Strongly disagree

Option 5: Close part of The Esplanade and the intersection between Reef Street and The Esplanade and connect the beach to Shorland Park (*click 'Option 5' to view aerial photo.*)

Remove a section of seawell, close some local roads and establish some coastal dune systems linking the beach with Shorland Park - this option closes part of The Esplanade and the Reef Street and The Esplanade intersection.

- Strongly agree
- Agree
- Neutral
- Disagree
- Strongly disagree

Do you have any feedback or comments on the five options that have been identified?

#### Island Bay Seawall from Mathiasen, Lars

(\*please indicate which option you are referring to)

#### Comments

OPTION 2: FOR: Creating a wider beach. No increase in traffic flow off the Esplanade. AGAINST: Unknown long-term protection for the wall, and concerns that the sand would need to be replenished at regular intervals. Cost of rebuilding and maintaining the wall. OPTION 3: FOR: Creating a slightly wider beach. No increase in traffic flow off the Esplanade. AGAINST: Reducing the park area and having the added cost of moving the road and rebuilding and maintaining the wall. OPTION 4: FOR: Creating a unique city park and beach with easy and safe access, that would benefit a large number of users from Wellington. Potential to become a tourist attraction and add another reason to visit Wellington. Maintaining a large part of the original wall and heritage. Saving the cost of rebuilding the damaged part of the wall. Minimal road changes at Esplanade/Derwent and Reef/Esplanade intersections. AGAINST: Some increase in traffic on Reef St and parts of Derwent St. This would only affect a net of 15 houses, as some houses would see a decrease in traffic and some would see the traffic flow moved from one side of the section to another. OPTION 5: FOR: Creating a unique city park and beach with easy and safe access, that would benefit a large number of users from Wellington. Potential to become a tourist attraction and add another reason to visit Wellington. Integrating the dog walking area at the end of Reef St into the greater park. Saving the cost of rebuilding the damaged part of the wall. AGAINST: Some increase in traffic on Trent St and parts of Derwent St. This would affect a significantly higher number of residents than option 4. Removal of most of the seawall and potential loss of heritage. Cost of removing seawall to the Surf Club building and additional road changes.

Do you have a preferred option and can you tell us more about why you chose your preferred option?

What are the things that are important to you in making your decision?

#### Comments

Option 4 is my preferred choice. If cost, traffic and heritage were not a factor, I would prefer option 5, but I think Option 4 offers a good balance between creating an exciting and easily accessible new public space in Wellington while still acknowledging the seawall heritage and minimising increased traffic flow. It also leaves the door open to a future expansion of the park and part or full implementation of Option 5 at a later date. Also getting my kids from the park to the beach without having to dodge traffic on the Esplanade would be a very welcome result of both option 4 and 5.

#### Heavy vehicle traffic increase

#### Comments

We live in 170 Derwent Street a few houses down from the Parade and Derwent street intersection. While we won't be experiencing the 'full' impact of the heavy traffic, we will be able to see and hear it from our house and section under both option 4 and 5. We don't have an issue with this and are strong supporters of both option 4 and 5. And who knows - maybe the small detour down Reef St or Trent St will change the amount of heavy traffic to some extend.

Traffic Safety

#### Comments

It would be good to have council traffic experts look at the existing crossings on the corner of Reef St and the Parade as well as The Parade and Derwent St intersection where many children cross to get to the park.

#### Comments

Option 4 retains most of the seawall and the part of the Esplanade blocked off in Option 4 and 5 is minimal.

Amenity Gain (Beach/Dune/Park)

#### Comments

Option 4 and 5 creates a unique city park and beach with easy and safe access, that will benefit a large number of users from Wellington. Potential to become a tourist attraction and add another reason to visit Wellington.

Do you have any alternative ideas about how to manage long-term costal hazards in the area of Island Bay Esplanade between Brighton Street and the southern end of Shorland Park?

**Comments** Reverse global warming?

Do you have any other comments you would like to make?

#### Comments

I have attached a PDF with visuals of how Option 4 and 5 might look.

Attached Documents

File

IB Seawall Options 4 and 5









#### Introduction

Thank you for making a submission on the Wellington City Council's Island Bay Seawall.

Consultation runs until 5.00pm Monday, 10 November 2014.

#### Privacy Statement

All submissions (including name and contact details) are published and made available to elected members of the Council and the public. Personal information supplied will be used for the administration and reporting back to elected members of the Council and the public as part of the consultation process. All information collected will be held by Wellington City Council, 101 Wakefield Street, Wellington. Submitters have the right to access and correct personal information.

Submitter Details First Name: <b>Matt</b>			
Last Name: Sharpe			
Street:289 Rintoul			
Suburb:Berhamph	ore		
City: Wellington			
Country: New Zeala	and		
PostCode: 6023			
Mobile: 022415384	6		
eMail: matt.sharpe	emedia@gmail.com		
Resident or Ratepa	ver:		
Ratepayer		resident ratepaver	Other
	Board Area is your property in		
	I do not own a property		Northern
	Onslow-Western	Outside Wellington	Southern
Wishes to be heard			oodanonn
• Yes	•		
	speak in support of my submi	ssion and ask that the following	u submission bo
fully considered.	speak in support of my submi		300111331011 DE
5			
Correspondence to	•		
C Submitter			
Agent			
Both			

Submission

The Council has identified five options to resolve the damage to the Island Bay Seawall. Please indicate how you feel about each option below:

Option 1: Status quo (click 'Option 1' to view aerial photo.)

Retain the seawall in its present alignment and rebuild the damaged section of the wall to meet the current building code specifications.

- Strongly agree
- Agree
- Neutral
- Disagree
- Strongly disagree

Fix the wall and provide a buffer by adding sand to the narrowest part of the beach where the wall is the most vulnerable to large waves and storm surge.

- Strongly agree
- Agree
- Neutral
- Disagree
- Strongly disagree

Option 3: Increase the size of the beach (click 'Option 3' to view aerial photo.)

Relocate the wall and road further inland to match the natural contour of the beach.

- Strongly agree
- Agree
- Neutral
- Disagree
- Strongly disagree

**Option 4**: Close part of The Esplanade and connect Shorland Park to the beach (*click 'Option 4' to view aerial photo.*)

Remove a section of seawall, close a part of the road and restore some coastal dunes - this option closes part of The Esplanade in front of Shorland Park.

- Strongly agree
- Agree
- Neutral
- Disagree
- Strongly disagree

Option 5: Close part of The Esplanade and the intersection between Reef Street and The Esplanade and connect the beach to Shorland Park (*click 'Option 5' to view aerial photo.*)

Remove a section of seawell, close some local roads and establish some coastal dune systems linking the beach with Shorland Park - this option closes part of The Esplanade and the Reef Street and The Esplanade intersection.

- Strongly agree
- Agree
- Neutral
- Disagree
- Strongly disagree

Do you have any feedback or comments on the five options that have been identified?

(\*please indicate which option you are referring to)

#### Comments

Option 1: We shouldn't stay with the status quo and it wont address at all the effect of climate change on or community.

Do you have a preferred option and can you tell us more about why you chose your preferred option?

What are the things that are important to you in making your decision?

#### Comments

My preferred option is option 4, as it will reconnect the park to the beach, making it safer for people to access the beach from the park. It will allow sand dunes to be restored. And will mitigate and allow for climate change related changes to the area. Option5 is my second option, option 3 is my third option.

Heavy vehicle traffic increase

# Comments

Traffic Safety

#### Comments

Traffic calming measures can be introduced to slow the traffic before entering residential areas.

Amenity Loss (Seawall/Esplanade)

# Comments

Parts of the seawall can be reintroduced into the final landscaping of the park/beach to retain heritage and recreational uses.

Amenity Gain (Beach/Dune/Park)

# Comments

A larger recreational area for he community will be gained that has a natural flow from town to sea. Some dunes can be restored to provide habitat for wildlife and help ease erosion.

Do you have any alternative ideas about how to manage long-term costal hazards in the area of Island Bay Esplanade between Brighton Street and the southern end of Shorland Park?

# Comments

Do you have any other comments you would like to make?

**Comments** Go option 4!

Attached Documents

No records to display.

#### Introduction

Thank you for making a submission on the Wellington City Council's Island Bay Seawall.

Consultation runs until 5.00pm Monday, 10 November 2014.

#### Privacy Statement

All submissions (including name and contact details) are published and made available to elected members of the Council and the public. Personal information supplied will be used for the administration and reporting back to elected members of the Council and the public as part of the consultation process. All information collected will be held by Wellington City Council, 101 Wakefield Street, Wellington. Submitters have the right to access and correct personal information.

Submitter Details First Name: Guy Last Name: Short Street:4B Lavaud S Suburb:Berhampo City:Wellington Country:New Zeala PostCode: 6023	and		
eMail: gkshort@gr			
Resident or Ratepa			<b>6</b>
Ratepayer	Resident Non-		Other
	Board Area is your property in		
	I do not own a property		Northern
Not indicated	Onslow-Western	Outside Wellington	Southern
Wishes to be heard	l:		
Yes			
I do NOT wish to	speak in support of my subm	ission and ask that the following	submission be
fully considered.			
Correspondence to	:		
Submitter			
Agent			
Both			

Submission

The Council has identified five options to resolve the damage to the Island Bay Seawall. Please indicate how you feel about each option below:

Option 1: Status quo (click 'Option 1' to view aerial photo.)

Retain the seawall in its present alignment and rebuild the damaged section of the wall to meet the current building code specifications.

- Strongly agree
- Agree
- Neutral
- Disagree
- Strongly disagree

Option 2: Fix the wall and add sand to the beach (click 'Option 2' to view aerial photo.)

283

Fix the wall and provide a buffer by adding sand to the narrowest part of the beach where the wall is the most vulnerable to large waves and storm surge.

- Strongly agree
- Agree
- Neutral
- Disagree
- Strongly disagree

Option 3: Increase the size of the beach (click 'Option 3' to view aerial photo.)

Relocate the wall and road further inland to match the natural contour of the beach.

- Strongly agree
- Agree
- Neutral
- Disagree
- Strongly disagree

Option 4: Close part of The Esplanade and connect Shorland Park to the beach (*click 'Option 4' to view aerial photo.*)

Remove a section of seawall, close a part of the road and restore some coastal dunes - this option closes part of The Esplanade in front of Shorland Park.

- Strongly agree
- Agree
- Neutral
- Disagree
- Strongly disagree

Option 5: Close part of The Esplanade and the intersection between Reef Street and The Esplanade and connect the beach to Shorland Park (*click 'Option 5' to view aerial photo.*)

Remove a section of seawell, close some local roads and establish some coastal dune systems linking the beach with Shorland Park - this option closes part of The Esplanade and the Reef Street and The Esplanade intersection.

- Strongly agree
- Agree
- Neutral
- Disagree
- Strongly disagree

Do you have any feedback or comments on the five options that have been identified?

(\*please indicate which option you are referring to)

#### Island Bay Seawall from Short, Guy

#### Comments

Option 3 particularly poor continues separtion of park & beach while hacking off substatial chunk of parkland.

Do you have a preferred option and can you tell us more about why you chose your preferred option?

What are the things that are important to you in making your decision?

#### Comments

Option 4. Connects park to beach. Currently separated by excessively wide road and speeding cars.

Heavy vehicle traffic increase

Comments

Traffic Safety

#### Comments

Consider: - Reducing speed limit around the Reef St/Parade intersection & the terminus shops. Speed limit backed by appropriate traffic calming measures (speed pillows, narrow lanes?). - Signalising Reef St/Parade intersection. - Moving bus turning area away from intesection after the end of the trolley bus service - further along Reef St could be a possibility (with some land take from the park). - Proper provision for cyclists - separate cyleway and footpath rather than proposed shared path. In addition to running through the park, this should start near the old surf club building and continue to the Derwent St intersection. Also separate cycleway along Reef St (next to the park) to connect with Parade cycle lanes. - Remaining stub of the Esplanade from Derwent St should be reduced to a narrow access lane providing property access only with minimal on street parking and without the large turning area shown on options 4 & 5. (Allows for cycleway mentioned above.)

Amenity Loss (Seawall/Esplanade)

#### Comments

Amenity Gain (Beach/Dune/Park)

Comments

Do you have any alternative ideas about how to manage long-term costal hazards in the area of Island Bay Esplanade between Brighton Street and the southern end of Shorland Park?

#### Comments

Remove old surf club building - bottom level seems to get smashed in everytime there is a decent storm. Build replacement changing sheds/toilets - either on another site or in the same location but much smaller set right back against the seawall and raised up to footpath level on a strorm resistant base.

#### Comments

Attached Documents

File No records to display.



#### Introduction

Thank you for making a submission on the Wellington City Council's Island Bay Seawall.

Consultation runs until 5.00pm Monday, 10 November 2014.

#### Privacy Statement

All submissions (including name and contact details) are published and made available to elected members of the Council and the public. Personal information supplied will be used for the administration and reporting back to elected members of the Council and the public as part of the consultation process. All information collected will be held by Wellington City Council, 101 Wakefield Street, Wellington. Submitters have the right to access and correct personal information.

Submitter Details First Name: Juliet Last Name: Sorens Street:4 Trent Stre Suburb:Island Bay City:Wellington Country: PostCode: 6023 eMail: juliet.sorens Resident or Ratepa	et sen@xtra.co.nz		
	Resident Non-resident	dent ratepayer	Other
Which Community E	Board Area is your property in?		
Eastern	I do not own a property	Lambton	Northern
Not indicated	Onslow-Western	Outside Wellington	Southern
Wishes to be heard	:		
Yes			
	speak in support of my submissio	on and ask that the following	submission be
fully considered.			
Correspondence to:			
Submitter			
Agent			
Both			

Submission

The Council has identified five options to resolve the damage to the Island Bay Seawall. Please indicate how you feel about each option below:

Option 1: Status quo (click 'Option 1' to view aerial photo.)

Retain the seawall in its present alignment and rebuild the damaged section of the wall to meet the current building code specifications.

- Strongly agree
- Agree
- Neutral
- Disagree
- Strongly disagree

#### Island Bay Seawall from Sorensen, Juliet

Option 2: Fix the wall and add sand to the beach (click 'Option 2' to view aerial photo.)

- Strongly agree
- Agree
- Neutral
- C Disagree
- Strongly disagree

Option 3: Increase the size of the beach (click 'Option 3' to view aerial photo.)

Relocate the wall and road further inland to match the natural contour of the beach.

- Strongly agree
- Agree
- Neutral
- Disagree
- Strongly disagree

Option 4: Close part of The Esplanade and connect Shorland Park to the beach (*click 'Option 4' to view aerial photo.*)

Remove a section of seawall, close a part of the road and restore some coastal dunes - this option closes part of The Esplanade in front of Shorland Park.

- Strongly agree
- Agree
- Neutral
- Disagree
- Strongly disagree

Option 5: Close part of The Esplanade and the intersection between Reef Street and The Esplanade and connect the beach to Shorland Park (*click 'Option 5' to view aerial photo.*)

Remove a section of seawell, close some local roads and establish some coastal dune systems linking the beach with Shorland Park - this option closes part of The Esplanade and the Reef Street and The Esplanade intersection.

- Strongly agree
- Agree
- Neutral
- Disagree
- Strongly disagree

Do you have any feedback or comments on the five options that have been identified?

(\*please indicate which option you are referring to)

#### Island Bay Seawall from Sorensen, Juliet

#### Comments

It is so so important to get this right. We have an opportunity to remedy a seawall and build a special community pedestrian focused park beach access, however if it is built without consideration of the surrounding community it defeats it's own purpose. Traffic must NOT be allowed to favour Trent, Brighton and Humber streets over Reef street. BTW Regardless of the result speed bumps must be put into Trent and Brighton street. Already traffic including trucks and buses hurtle through these two streets (even with the small traffic control islands and points). A bus mounted the pavement the other day in it's excitement to race around Trent Street and get turned around into Reef - (and it can do it with more consideration and patience correctly in the turning bay in Reef and the Parade) this was appalling to see and many parents are with prams and young children on trikes and easily are waiting to cross the road to go to the park or the beach at exactly the corner of Trent and The Parade where the bus went up on the pavement. Making Island Bay more pedestrian friendly the closer you get to the beach is imperative to support any investment made in the immediate vicinity of the beach - ie a seawall and associated traffic/road upgrades/changes. Reef street is wide and one side is not even populated. It already has buses turning in it and all you need to do is lop off a piece of the North west corner of the Shoreland park to enable a shared thoroughfare route for the trucks and buses on Reef Street. Island Bay is a family friendly, child rich suburb, there are two large schools, a vibrant village, a marine center and a large family park. Currently access to and from these wonderful related venues is constrained by traffic that is of a heavy nature (trucks and buses etc). Encouraging trucks on their way to the dump to use one street only, and to use it well - Reef street (and there are loads of them daily. And as well the buses - who already know better but flout that arrangement very disrespectfully. The WCC traffic guy has and used (at the public meetings) old traffic flow statistics from 2011 and early 2013) these have changed massively as the Eastern suburbs grow, whenever movies are shot over in Miramar and with the sports stadium, the continual work at Wellington airport, the commercial park (Warehouse, Briscoes etc) and the growth in those suburbs.

Do you have a preferred option and can you tell us more about why you chose your preferred option?

What are the things that are important to you in making your decision?

Comments

as above

Heavy vehicle traffic increase

Comments as above

**Traffic Safety** 

#### Comments

as above

Amenity Loss (Seawall/Esplanade)

#### Comments

as above

#### Comments

as above

Do you have any alternative ideas about how to manage long-term costal hazards in the area of Island Bay Esplanade between Brighton Street and the southern end of Shorland Park?

#### Comments

as above

Do you have any other comments you would like to make?

#### Comments

as above

Attached Documents

File

No records to display.

#### Introduction

Thank you for making a submission on the Wellington City Council's Island Bay Seawall.

Consultation runs until 5.00pm Monday, 10 November 2014.

#### Privacy Statement

All submissions (including name and contact details) are published and made available to elected members of the Council and the public. Personal information supplied will be used for the administration and reporting back to elected members of the Council and the public as part of the consultation process. All information collected will be held by Wellington City Council, 101 Wakefield Street, Wellington. Submitters have the right to access and correct personal information.

Submitter Details First Name: Robyn Last Name: Green Organisation: Resident & ratepayer Street:25 Welland Place Suburb:Island Bay City:Wellington Country: PostCode: 6023 Resident or Ratepayer:		
Ratepayer Resident Non-resident	ratepayer	Other
Which Community Board Area is your property in?		
Eastern I do not own a property	Lambton	Northern
Not indicated	Outside Wellington	Southern
Wishes to be heard:		
Yes		
I do NOT wish to speak in support of my submission an	nd ask that the following su	Ibmission be
fully considered.		
Correspondence to:		
Submitter		
Agent		
Both		

Submission

The Council has identified five options to resolve the damage to the Island Bay Seawall. Please indicate how you feel about each option below:

Option 1: Status quo (click 'Option 1' to view aerial photo.)

Retain the seawall in its present alignment and rebuild the damaged section of the wall to meet the current building code specifications.

- Strongly agree
- Agree
- Neutral
- Disagree
- Strongly disagree

Option 2: Fix the wall and add sand to the beach (click 'Option 2' to view aerial photo.)

285

Fix the wall and provide a buffer by adding sand to the narrowest part of the beach where the wall is the most vulnerable to large waves and storm surge.

- Strongly agree
- Agree
- Neutral
- Disagree
- Strongly disagree

Option 3: Increase the size of the beach (click 'Option 3' to view aerial photo.)

Relocate the wall and road further inland to match the natural contour of the beach.

- Strongly agree
- Agree
- Neutral
- Disagree
- Strongly disagree

Option 4: Close part of The Esplanade and connect Shorland Park to the beach (*click 'Option 4' to view aerial photo.*)

Remove a section of seawall, close a part of the road and restore some coastal dunes - this option closes part of The Esplanade in front of Shorland Park.

- Strongly agree
- Agree
- Neutral
- Disagree
- Strongly disagree

Option 5: Close part of The Esplanade and the intersection between Reef Street and The Esplanade and connect the beach to Shorland Park (*click 'Option 5' to view aerial photo.*)

Remove a section of seawell, close some local roads and establish some coastal dune systems linking the beach with Shorland Park - this option closes part of The Esplanade and the Reef Street and The Esplanade intersection.

- Strongly agree
- Agree
- Neutral
- Disagree
- Strongly disagree

Do you have any feedback or comments on the five options that have been identified?

(\*please indicate which option you are referring to)

# Isla

Comments
Do you have a preferred option and can you tell us more about why you chose your preferred option?
What are the things that are important to you in making your decision?
Comments
Heavy vehicle traffic increase
Comments
Traffic Safety
Comments
Amenity Loss (Seawall/Esplanade)
Comments
Amenity Gain (Beach/Dune/Park)
Comments
Do you have any alternative ideas about how to manage long-term costal hazards in the area sland Bay Esplanade between Brighton Street and the southern end of Shorland Park?
Comments
Do you have any other comments you would like to make?
Comments
Attached Documents
File
No records to display.

#### **Sharon Bennett**

From:	Robyn Green <robyn@greennewman.co.nz></robyn@greennewman.co.nz>
Sent:	Monday, 10 November 2014 3:01 p.m.
То:	BUS: Policy Submission
Subject:	Submission Re: Island Bay Seawall

Hello,

I am writing with reference to the future of the Island Bay Seawall .

I am a born and bred Wellingtonian and have been both a resident and ratepayer of Island Bay since December 1981. That is over half my life.

My late husband and his father were both commercial fisherman who fished out of Island Bay.

I have made a submission on line but it didn't appear that you could tick more than one box.

For example; you could only tick that you were a ratepayer or a resident. What about the vast population of Island Bay who are both?

People in Island Bay don't ask for much – just rebuild our seawall. **It is pivotal to our community**. The seawall and beach <u>are</u> synonymous with Island Bay. They go hand in hand. They give us our special community feeling and great sense of pride. As a lifelong Wellingtonian, the beach and sea wall has always set Island Bay apart and given this southern suburb its unique character.

I want to record my preferred option.

Retain the sea wall in its present alignment and re-build the damaged section to current building code specifications.

Thank you

Robyn Green

Robyn Green CEO Green Newman Holdings 25 Welland Place, Island Bay 6023, Wellington Ph +64 4 3836 381, Fax +64 4 383 6314 <u>robyn@greennewman.co.nz</u>



o avast!

This email is free from viruses and malware because <u>avast! Antivirus</u> protection is active.

# Island Bay Seawall: SUBMISSION FORM

Section one - your details	Station States		and the second second	and the	
We are keen to get your views on the options for the Island Bay sea	wall.	C. Mar		1. 1. 1. 1. 1. 1. 1. 1. 1. 1. 1. 1. 1. 1	No. Carlo
You can have your say by:					
<ul> <li>submitting online at Wellington.govt.nz</li> </ul>	• phoning us on 499 4	444.			
emailing a submission to islandbayseawall@wcc.govt.nz	Submissions close at 5p	m, Monda	y 10 Novem	ber 2014.	
<ul> <li>completing this form and posting it using the FreePost form at the back of this booklet</li> </ul>					
Enter your name and contact details	,				
Mr Mrs Ms Miss Dr					
First name* PETERS	Last name BRIY	AN			
		0	. 1.		,
Street address* 320 MANS FIELD ST B.	WOLKE APT	801	NEN	JOW,	N
Phone/mobile 727-508 4444 Email					
Endl					
* Mandatory fields					
I am making a submission 🛛 🗍 Ás an individual 🗌 On beha	lf of an organisation				
Name of organisation					
Number of people whose views are represented by this submission:					
How have you gathered these people's views?					
Please let us know if you would like to make an oral submission. Dat	es and time for this to be	confirmed.	Yes		)
<b>Disclaimer:</b> all submissions [including name and contact details] are publicised and used for the administration of the consultation process. All information will be held					
access and correct personal information.					
Section two - questions		N. Joseph			
The Council has identified five options to resolve the damage to the	Island Bay Seawall. Please	indicate h	now you feel	about each	1
option below:	2000	1			Same
	Strongly agree				Strongly disagree
Option 1	(1)	2	3	4	5
Option 2	1	2	3	4	5
Option 3	1	2	3	4	5
Option 4	1	2	3	4	5
Option 5	1	2	3	4	5

#### Section two - questions (continued)

Do you have any feedback or comments on the five options that have been identified?

•

.

.

.

(\*please indicate which option you are referring to)

.

|--|

#### Section two - questions (continued)

ŝ

Do you have a preferred option and can you tell us more about why you chose your preferred option?

What are the things that are important to you in making your decision?

Do you have any alternative ideas about how to manage long-term coastal hazards in the area of the Island Bay Esplanade between Brighton Street and the southern end of Shorland Park?

,

,	286
<b>,</b>	1
Do you have any other comments you would like to make?	
Ş.	1 1 1
	1 .* 1 1
· .	
	1
1st fold here – fasten here once folded	i

# Thank you for your comments. Please return this submission form by 10 November 2014.

FreePost Authority Number 2199         Absolutely Positively Wellington City Council         Me Heke Ki Pöneke         FreePost Island Bay Seawall (COP001)         Wellington City Council         PO Box 2199         Wellington 6140	***************************************	2nd fold here
Me Heke Ki Pöneke >>> 60T A QUESTION? VISIT WWW. NZPUST. CO. P 24 EL FreePost Island Bay Seawall (COP001) Wellington City Council PO Box 2199	FreePost Authority Number 2199	
Me Heke Ki Põneke >>> GOT A QUESTION? VISIT WWW. NZPUST. CO. P 24 EL FreePost Island Bay Seawall (COP001) Wellington City Council PO Box 2199	Absolutely Positively Wellington City Council	CARRIED BY NEW ZEAL TYPEE (12)
Wellington City Council PO Box 2199		>>> GOT A QUESTION? VISIT WWW.NZPOST.CO.TZ/1EL
Wellington City Council PO Box 2199		
Wellington City Council PO Box 2199	FreePost Island Bay Seawall (COP001)	
PO Box 2199	- , .	
Wellington 6140		
	Wellington 6140	

Ę,

#### Introduction

Thank you for making a submission on the Wellington City Council's Island Bay Seawall.

Consultation runs until 5.00pm Monday, 10 November 2014.

#### Privacy Statement

All submissions (including name and contact details) are published and made available to elected members of the Council and the public. Personal information supplied will be used for the administration and reporting back to elected members of the Council and the public as part of the consultation process. All information collected will be held by Wellington City Council, 101 Wakefield Street, Wellington. Submitters have the right to access and correct personal information.

Submitter Details First Name: Alison Last Name: Stewart Street:28 Brighton Street Suburb:Island Bay City:Wellington Country:New Zealand PostCode: 6023 Daytime Phone: 04 971 4273 Mobile: 021 209 8127 eMail: acestewart28@gmail.com						
Resident or Ratepayer: Ratepayer Resident Non-resident	lent ratenaver	Other				
<ul> <li>Ratepayer</li> <li>Resident</li> <li>Non-resident ratepayer</li> <li>Other</li> <li>Which Community Board Area is your property in?</li> </ul>						
Eastern     I do not own a property	Lambton	Northern				
Not indicated     Onslow-Western	Outside Wellington	Southern				
Wishes to be heard:	e allera e l'hennigten					
• Yes						
I do NOT wish to speak in support of my submission and ask that the following submission be						
fully considered.	C C					
Correspondence to:						
<sup>©</sup> Submitter						
Agent						
Both						

Submission

The Council has identified five options to resolve the damage to the Island Bay Seawall. Please indicate how you feel about each option below:

Option 1: Status quo (click 'Option 1' to view aerial photo.)

Retain the seawall in its present alignment and rebuild the damaged section of the wall to meet the current building code specifications.

- Strongly agree
- Agree
- Neutral
- Disagree
- Strongly disagree

Option 2: Fix the wall and add sand to the beach (click 'Option 2' to view aerial photo.)

Fix the wall and provide a buffer by adding sand to the narrowest part of the beach where the wall is the most vulnerable to large waves and storm surge.

- Strongly agree
- Agree
- Neutral
- Disagree
- Strongly disagree

Option 3: Increase the size of the beach (click 'Option 3' to view aerial photo.)

Relocate the wall and road further inland to match the natural contour of the beach.

- Strongly agree
- Agree
- Neutral
- Disagree
- Strongly disagree

**Option 4**: Close part of The Esplanade and connect Shorland Park to the beach (*click 'Option 4' to view aerial photo.*)

Remove a section of seawall, close a part of the road and restore some coastal dunes - this option closes part of The Esplanade in front of Shorland Park.

- Strongly agree
- Agree
- Neutral
- Disagree
- Strongly disagree

Option 5: Close part of The Esplanade and the intersection between Reef Street and The Esplanade and connect the beach to Shorland Park (*click 'Option 5' to view aerial photo.*)

Remove a section of seawell, close some local roads and establish some coastal dune systems linking the beach with Shorland Park - this option closes part of The Esplanade and the Reef Street and The Esplanade intersection.

- Strongly agree
- Agree
- Neutral
- Disagree
- Strongly disagree

Do you have any feedback or comments on the five options that have been identified?

#### Island Bay Seawall from Stewart, Alison

(\*please indicate which option you are referring to)

#### Comments

General feedback on the options is that the status quo (option 1) will not resolve the issue of the maintenance required to the whole wall. Option 2 does fix and strengthen the wall but does not address the need to change the alignment of the wall. Option 4 and 5 I strongly disagree with as they create traffic hazards for the surrounding residential area which reduces the safety of the community as a whole and I feel is reducing the enjoyment of the south coast by visitors and residents alike as the drive from Seatoun to the quarry is lovely and absolutely needs to remain. It is part of the attaction of Wellington.

Do you have a preferred option and can you tell us more about why you chose your preferred option?

What are the things that are important to you in making your decision?

#### Comments

Option 3 is my preferred option for the following reasons: - It keeps the sea wall for the full length of the beach but follows the line of the beach which is important to reduce future errosion. - It maintains the flow of traffic around the coast, commercial and recreational (trucks, light vehicles, cyclists) away from inappropriate residential streets. - The esplanade is an essential route around the coast for commercial traffic travelling to the Wellington landfill and other landfill sites up Owhiro Valley. - Keeping the beach separate from Shoreline Park maintains a safe playing environment for children are quick and parents cannot always keep track of more than one and having the park linked with the sea introduces safety issues for families at the park. At the moment the road provides definitive demarkation for children = no drownings. - residential streets which are currently relatively safe for children to bike down due to only having a light flow of light traffic going down them will no longer be safe as they will be catering for heavy trucks, buses (which they normally would not) and increased light vehicle flows. This is a negative impact on the community.

Heavy vehicle traffic increase

#### Comments

Options 1, 2 & 3 all keep the heavy traffic which is going to landfill sites away from residential areas. This is essential as this flow of trucks starts at approximately 0600 and continues through the day Neither Brighton Street or Trent Street have bus routes in them. Brighton Street has signs at each end advising that buses are not to enter (from either end) and yet they still do regularly every day. Buses are not supposed to go up Brighton Street because it is a narrow street and cars are damaged because they force their way through. Should Option 5 be implemented Buses and trucks would be coming up Trent and Brighton Streets. Neither street is designed for significant traffic flows which puts the residents, their families and pets at significant risk. While Reef Street is a wide street which is really beneficial for parking when at the park. This makes Shoreline Park really popular because of good safe access. Should Option 4 be implemented the increased traffic flows would reduce the safety and have a potentially negative impact on the use of the park and the businesses adjacent to the park. With implementation of Option 4 & 5 there is the issue of getting traffic from the parade back to the esplanade. The seaward end of Derwent Street is narrow and there are no options available for widening this stretch of road. This introduces hazards at this point for drivers and pedestrians alike. I see no benefit to the community of Island bay with the uptake of any option that closes the esplanade to traffic at any point.

Traffic Safety

#### Comments

Pertains to my comments above. The esplanade funnels traffic around the coast. This means that commercial traffic that has no requirement to be in Island Bay residential streets is not using those

#### Island Bay Seawall from Stewart, Alison

streets and they can safely travel to their destination. Should the Esplanade not be an option for the bulk of the traffic flow the safety of residents and their vehicles is at risk. Brighton Street is off limits to regular bus runs because of the narrow nature of the street and the damage that was occurring to vehicles. Closure of the Esplanade to the main flow of traffic is not a safe option for the community of Island Bay

Amenity Loss (Seawall/Esplanade)

#### Comments

For me as a resident of Island Bay the Sea wall is part of our community. I have listened to the long standing residents of this community and how they and their forefathers developed the community and the sea wall is significant to them. It was constructed to stop erosion and therefore needs to stay. The coastal road was put in for residents and further developed for commercial purposes (quarry and fishing). While the commercial aspects may have changed the traffic has increased and therefore the esplanade is essential to this traffic. Tourist traffic is another group who enjoy our south coast and being able to enjoy an unbroken drive round the coast. As a resident it is a drive I personally enjoy also. Cyclists are a group that may not have been consulted sufficiently. The south coast is part of their training routes and while I do not know the actual numbers who train regularly there are high numbers who go round the coast and then up Owhiro Valley as their chosen route. They do not go through Island Bay Parade as it only leads to Berhampore which is not safe for large groups of cyclists on a training run. By removing the wall we would not be returning the bay to its natural appearance rather issues of sand invasion would need to be addressed long term, thus introducing a new issue.

Amenity Gain (Beach/Dune/Park)

#### Comments

As the beach is a reserve area and therefore does not get groomed to remove debris after a storm having more beach is not significant. I do not agree with creating un-natural beaches so option 2 does not seem sensible. The action of the sea changes and any sand bought in will either get added to or removed naturally. This is why I see option 3 as a good fit as the shape of the wall works with the considered direction of the wave action but does not interfer with the below waterline bed of the sea.

Do you have any alternative ideas about how to manage long-term costal hazards in the area of Island Bay Esplanade between Brighton Street and the southern end of Shorland Park?

#### Comments

I genuinely feel the curve built into the wall in option 3 addressses the issues at hand. I do not accept that there will be further significant sea level rise through global warming as the major melts have already occurred. The direction of storms have always changed and are cyclic to a certain extent so feel Option 3 meets the challenges.

Do you have any other comments you would like to make?

#### Comments

Attached Documents

File

No records to display

# Island Bay Seawall: SUBMISSION FORM

Section one - your details		1			
We are keen to get your views on the options for the Island Bay sea	wall.				
<ul> <li>You can have your say by:</li> <li>submitting online at Wellington.govt.nz</li> <li>emailing a submission to islandbayseawall@wcc.govt.nz</li> <li>completing this form and posting it using the FreePost form at the back of this booklet</li> </ul>	• phoning us on 499 4 Submissions close at 5p		/ 10 Novem	ber 2014.	
Enter your name and contact details					
Mr Mrs Ms Miss Dr First name* Anton Street address* 140 Derwent St Island Bay	Last name Naboji				
Phone/mobile Email					
027 569 38 35 * Mandatory fields					
_/ _/	If of an organisation				
Number of people whose views are represented by this submission: How have you gathered these people's views?					
Please let us know if you would like to make an oral submission. Dat Disclaimer: all submissions [including name and contact details] are publicised and used for the administration of the consultation process. All information will be held access and correct personal information. Section two – questions	made available to elected men	nbers and the	Public. Person t and submitte	No nal informatio ers have the ri	n will be
The Council has identified five options to resolve the damage to the option below:	Island Bay Seawall. Please Strongly agree	e indicate h	ow you feel	about each	Strongly disagree
Option 1		2	3	4	5
Option 2	1	2	3	4	(5)
Option 3	1	2	3	4	(5)
Option 4	1	2	3	4	(5)
Option 5	1	2	3	4	5

# Section two - questions (continued)

Do you have any feedback or comments on the five options that have been identified?

(\*please indicate which option you are referring to)

#### Section two - questions (continued)

Do you have a preferred option and can you tell us more about why you chose your preferred option?

What are the things that are important to you in making your decision?

Do you have any alternative ideas about how to manage long-term coastal hazards in the area of the Island Bay Esplanade between Brighton Street and the southern end of Shorland Park?

4. S.

	288
Do you have any other comments you would like to make?	
1st fold here – fasten here once folded	

# Thank you for your comments. Please return this submission form by 10 November 2014.

	2nd fold here
FreePost Authority Number 2199	CARRIED BY NEW ZEALAND POST 610-13 04 NOV 14
Absolutely Positively Wellington City Council Me Heke Ki Põneke	>>> GOT A QUESTION? VISIT WWW. HERE CO. NZ-LEL (K(
FreePost Island Bay Seawall (COP001) Wellington City Council PO Box 2199 Wellington 6140	

ę

 $\sigma'$ 



#### Introduction

Thank you for making a submission on the Wellington City Council's Island Bay Seawall.

Consultation runs until 5.00pm Monday, 10 November 2014.

#### **Privacy Statement**

All submissions (including name and contact details) are published and made available to elected members of the Council and the public. Personal information supplied will be used for the administration and reporting back to elected members of the Council and the public as part of the consultation process. All information collected will be held by Wellington City Council, 101 Wakefield Street, Wellington. Submitters have the right to access and correct personal information.

Submitter Details First Name: Cam Last Name: Leslie Street:85 Rintoul S Suburb:Newtown City:Wellington Country:New Zeala PostCode: 6021 eMail: cam@leslies Resident or Ratepa	nd s.co.nz		
Ratepayer	Resident Non-resi	dent ratenaver	Other
1 2	Board Area is your property in?	aontratopayor	Othor
	I do not own a property	Lambton	Northern
	Onslow-Western	Outside Wellington	Southern
Wishes to be heard		Ū.	
• Yes			
<ul> <li>I do NOT wish to fully considered.</li> <li>Correspondence to:</li> <li>Submitter</li> <li>Agent</li> <li>Both</li> </ul>	speak in support of my submission	on and ask that the following	submission be

Submission

The Council has identified five options to resolve the damage to the Island Bay Seawall. Please indicate how you feel about each option below:

Option 1: Status quo (click 'Option 1' to view aerial photo.)

- Strongly agree
- Agree
- Neutral
- Disagree
- Strongly disagree

Option 2: Fix the wall and add sand to the beach (click 'Option 2' to view aerial photo.)

289

Fix the wall and provide a buffer by adding sand to the narrowest part of the beach where the wall is the most vulnerable to large waves and storm surge.

- Strongly agree
- Agree
- Neutral
- C Disagree
- Strongly disagree

Option 3: Increase the size of the beach (click 'Option 3' to view aerial photo.)

Relocate the wall and road further inland to match the natural contour of the beach.

- Strongly agree
- Agree
- Neutral
- Disagree
- Strongly disagree

Option 4: Close part of The Esplanade and connect Shorland Park to the beach (*click 'Option 4' to view aerial photo.*)

Remove a section of seawall, close a part of the road and restore some coastal dunes - this option closes part of The Esplanade in front of Shorland Park.

- Strongly agree
- Agree
- Neutral
- Disagree
- Strongly disagree

Option 5: Close part of The Esplanade and the intersection between Reef Street and The Esplanade and connect the beach to Shorland Park (*click 'Option 5' to view aerial photo.*)

Remove a section of seawell, close some local roads and establish some coastal dune systems linking the beach with Shorland Park - this option closes part of The Esplanade and the Reef Street and The Esplanade intersection.

- Strongly agree
- Agree
- Neutral
- Disagree
- Strongly disagree

Do you have any feedback or comments on the five options that have been identified?

(\*please indicate which option you are referring to)

289

Do you have a preferred option and can you tell us more about why you chose your preferred option?

What are the things that are important to you in making your decision?

# Comments

Comments

My preferred option is either option 4 or 5. This is my preferred option because it better protects against Climate change, has good cost benefit ratios, and is more natural and family friendly. It connects the park to the beach which I think will markedly improve that area and make it more family friendly.

Heavy vehicle traffic increase

Comments

Traffic Safety

**Comments** I believe that option 4 or 5 will increase traffic safety.

Amenity Loss (Seawall/Esplanade)

# Comments

I see this as more of an improvement and replacement with more natural sand dunes. If someone really wants to see a seawall they are welcome to go to lyall bay and look at the wall there. A small detour with the loss of Esplanade will not add significant time to any journeys and still maintain views.

Amenity Gain (Beach/Dune/Park)

# Comments

High public benefits which is why we should go with option 4 or 5 and will tie in with a safe separated cycleway to Island bay making it a more people focused and family friendly destination.

Do you have any alternative ideas about how to manage long-term costal hazards in the area of Island Bay Esplanade between Brighton Street and the southern end of Shorland Park?

# Comments

Keep moving the city in a sustainable direction and make climate change a serious and priority issue.

Do you have any other comments you would like to make?

# Comments

Attached Documents

File No records to display.



#### Introduction

Thank you for making a submission on the Wellington City Council's Island Bay Seawall.

Consultation runs until 5.00pm Monday, 10 November 2014.

# Privacy Statement

All submissions (including name and contact details) are published and made available to elected members of the Council and the public. Personal information supplied will be used for the administration and reporting back to elected members of the Council and the public as part of the consultation process. All information collected will be held by Wellington City Council, 101 Wakefield Street, Wellington. Submitters have the right to access and correct personal information.

Submitter Details First Name: Sam Last Name: Rye Organisation: n/a Street:46 High Stree Suburb:Island Bay City:Wellington Country:	et		
PostCode: 6023			
Daytime Phone: +64			
Mobile: +642111413			
eMail: samrye@gm			
Resident or Ratepay			
Ratepayer		n-resident ratepayer	Other
	Board Area is your property		_
Eastern	I do not own a property		Northern
Not indicated	Onslow-Western	Outside Wellington	Southern
Wishes to be heard:			
Yes			
I do NOT wish to	speak in support of my sub	mission and ask that the following	submission be
fully considered.			
Correspondence to:			
Submitter			
Agent			
Both			
Submission			

Submission

The Council has identified five options to resolve the damage to the Island Bay Seawall. Please indicate how you feel about each option below:

Option 1: Status quo (click 'Option 1' to view aerial photo.)

- Strongly agree
- Agree
- Neutral
- Disagree

Strongly disagree

Option 2: Fix the wall and add sand to the beach (click 'Option 2' to view aerial photo.)

Fix the wall and provide a buffer by adding sand to the narrowest part of the beach where the wall is the most vulnerable to large waves and storm surge.

- Strongly agree
- Agree
- Neutral
- Disagree
- Strongly disagree

Option 3: Increase the size of the beach (click 'Option 3' to view aerial photo.)

Relocate the wall and road further inland to match the natural contour of the beach.

- Strongly agree
- Agree
- Neutral
- Disagree
- Strongly disagree

Option 4: Close part of The Esplanade and connect Shorland Park to the beach (*click 'Option 4' to view aerial photo.*)

Remove a section of seawall, close a part of the road and restore some coastal dunes - this option closes part of The Esplanade in front of Shorland Park.

- Strongly agree
- Agree
- Neutral
- Disagree
- Strongly disagree

Option 5: Close part of The Esplanade and the intersection between Reef Street and The Esplanade and connect the beach to Shorland Park (*click 'Option 5' to view aerial photo.*)

Remove a section of seawell, close some local roads and establish some coastal dune systems linking the beach with Shorland Park - this option closes part of The Esplanade and the Reef Street and The Esplanade intersection.

- Strongly agree
- Agree
- Neutral
- Disagree
- Strongly disagree

Do you have any feedback or comments on the five options that have been identified?

(\*please indicate which option you are referring to)

# Comments

Considering the extreme weather events, the proximity to Tapu Te Ranga Reserve, the knowledge that sea walls harm the ecology of shorelines and dune systems, and the forecast sea rise, it would make much more sense to go for regenerating dune systems - hence my strong disagreement with options 1 & 2, and disagreement of option 3.

Do you have a preferred option and can you tell us more about why you chose your preferred option?

What are the things that are important to you in making your decision?

# Comments

Option 5 is an ideal scenario where Island Bay beach is rejuvenated and regenerated by working with ecology to provide natural protection of dune systems. My primary drivers in this are: - Regenerating the ecology of the area - Improving the aesthetics of the beach - removing ugly concrete walls which create a man-made barrier for residents and visitors with the amazing bay. - Extending the appeal of the area for sustainable (domestic & international) tourism with better aesthetics and ecological value of the bay. - Showcasing for the city & beyond, Wellington's commitment to regenerating our iconic natural spaces where possible, and leading the country in natural protection from coastal erosion. - Extending community spaces where individuals and families can gather, creating greater social cohesion of our community. - Enabling a corridor for leisure use of the park to the beach without having to cross a road.

Heavy vehicle traffic increase

**Comments** Unsure what this means?

Traffic Safety

# Comments

Currently to get to the beach we must cross a road. There is also the danger that small children and pets will come out of the park into the road. It would be much safer to cut off road use along this section of the beach.

Amenity Loss (Seawall/Esplanade)

# Comments

Suggest a raised boardwalk could provide an excellent leisure access to amend for the loss of the ugly concrete wall and road.

Amenity Gain (Beach/Dune/Park)

# Comments

This is a huge benefit for the community and ecology of the area. The possibility of having species such as little blue penguins living in this area is very exciting (possibly could be worth thinking about small 'hides' for people to see them in the evening if they do return).

Do you have any alternative ideas about how to manage long-term costal hazards in the area of Island Bay Esplanade between Brighton Street and the southern end of Shorland Park?

# Comments

I have been involved in coastal regeneration projects in Australia, and have been working with Biomimicry Aotearoa (a fledgling node in a global network of people looking at learning how nature 'engineers' complex systems like this and applies it to challenges in our communities). I have found a couple of links about coastal erosion/regeneration projects for you: Cape Cod: http://safeharborenv.com/coastal-restoration-strategies/biomimicry-creating-land-from-air/ and NYC project after Hurricane Sandy: http://biomimicrynyc.com/greenharbors/

Do you have any other comments you would like to make?

# Comments

Attached Documents

File

No records to display.

# Introduction

Thank you for making a submission on the Wellington City Council's Island Bay Seawall.

Consultation runs until 5.00pm Monday, 10 November 2014.

# Privacy Statement

All submissions (including name and contact details) are published and made available to elected members of the Council and the public. Personal information supplied will be used for the administration and reporting back to elected members of the Council and the public as part of the consultation process. All information collected will be held by Wellington City Council, 101 Wakefield Street, Wellington. Submitters have the right to access and correct personal information.

Submitter Details First Name: Brighid Last Name: Jamieson Street:53 ribble st Suburb: City: Country: PostCode: 6023 Daytime Phone: 0212429121 Mobile: 0212429121 eMail: brighidjamieson@yahoo.com Resident or Ratepayer: Resident Other Ratepayer Non-resident ratepayer Which Community Board Area is your property in? Eastern
I do not own a property Northern Lambton Not indicated Onslow-Western Outside Wellington Southern Wishes to be heard: Yes <sup>6</sup> I do NOT wish to speak in support of my submission and ask that the following submission be fully considered. Correspondence to: Submitter Agent Both

Submission

The Council has identified five options to resolve the damage to the Island Bay Seawall. Please indicate how you feel about each option below:

Option 1: Status quo (click 'Option 1' to view aerial photo.)

- Strongly agree
- Agree
- Neutral
- Disagree
- Strongly disagree

Option 2: Fix the wall and add sand to the beach (click 'Option 2' to view aerial photo.)

Fix the wall and provide a buffer by adding sand to the narrowest part of the beach where the wall is the most vulnerable to large waves and storm surge.

- Strongly agree
- Agree
- Neutral
- Disagree
- Strongly disagree

Option 3: Increase the size of the beach (click 'Option 3' to view aerial photo.)

Relocate the wall and road further inland to match the natural contour of the beach.

- Strongly agree
- Agree
- Neutral
- Disagree
- Strongly disagree

Option 4: Close part of The Esplanade and connect Shorland Park to the beach (*click 'Option 4' to view aerial photo.*)

Remove a section of seawall, close a part of the road and restore some coastal dunes - this option closes part of The Esplanade in front of Shorland Park.

- Strongly agree
- Agree
- Neutral
- Disagree
- Strongly disagree

Option 5: Close part of The Esplanade and the intersection between Reef Street and The Esplanade and connect the beach to Shorland Park (*click 'Option 5' to view aerial photo.*)

Remove a section of seawell, close some local roads and establish some coastal dune systems linking the beach with Shorland Park - this option closes part of The Esplanade and the Reef Street and The Esplanade intersection.

- Strongly agree
- Agree
- Neutral
- Disagree
- Strongly disagree

Do you have any feedback or comments on the five options that have been identified?

(\*please indicate which option you are referring to)

# Comments

Thank you for giving me the opportunity to submit my thoughts on the upcoming Island Bay seawall decision. My family love living in Island Bay and regularly enjoy using the park and beach area. I believe this section of the public waterfront is Island Bay's greatest asset and could become a key public amenity for the greater wellington area. In considering this opportunity, the first question to ask is 'what do we want this public space for? (i.e. what could its potential function/s be?) and then 'how do we best achieve this vision' (I.e. what form could this take?). In terms of the function, I would like to see a significant family-friendly well-integrated recreational public space which caters to the greater Wellington public and is around for the long term. The public BBQ area, popular childrens play areas, marine education centre and beautiful beach with its stunning coastal views are already there. Its just v fragmented. There is a road that runs through the area, the wall between the park and beach is a barrier and a large under-utilized grassed area on the east side of the park, which is wasted space. For me, options 1 and 2 do not add anything to the area, are short term in thinking and a waste of ratepayers money. Option 3 still means the area remains somewhat fragmented. There is a disconnect between park and beach and reduces park recreation space. I strongly support Option 4. I envision the area becoming an attraction something akin to Days Bay, but much better, as it is better located, the area would be more connected and wouldn't have the infamous road hazard running through the middle. I note there is considerable local buzz about the potential this option provides. I urge the council to take this exciting progressive and future proofing option.

Do you have a preferred option and can you tell us more about why you chose your preferred option?

What are the things that are important to you in making your decision?

#### Comments

Option 4 is my preferred option. As per reasons noted above. It enables the development of a coherent beach/park public space. Also it doesn't create a traffic issue on Trent St.

Heavy vehicle traffic increase

#### Comments

Increased traffic on the road to the north of the park is worth considering but Im sure traffic staff can advice on solutions.

**Traffic Safety** 

#### Comments

I suggest that there is currently a traffic danger as kids going between the park and beach (the two areas they particularly enjoy) due to the roading layout.

Amenity Loss (Seawall/Esplanade)

#### Comments

Option 4 would improve amenity and provide a more natural appeal. The wall would remain in other places and in my opinion is not a visual amenity.

#### Comments

Option 4 would provide an oppotunity for significant amenity gain and increased use of the space. Reasons are as above. Also dunes would provide additional beauty and potential wind buffer.

Do you have any alternative ideas about how to manage long-term costal hazards in the area of Island Bay Esplanade between Brighton Street and the southern end of Shorland Park?

#### Comments

Do you have any other comments you would like to make?

#### Comments

Attached Documents

File

No records to display.



#### Introduction

Thank you for making a submission on the Wellington City Council's Island Bay Seawall.

Consultation runs until 5.00pm Monday, 10 November 2014.

#### **Privacy Statement**

All submissions (including name and contact details) are published and made available to elected members of the Council and the public. Personal information supplied will be used for the administration and reporting back to elected members of the Council and the public as part of the consultation process. All information collected will be held by Wellington City Council, 101 Wakefield Street, Wellington. Submitters have the right to access and correct personal information.

Submitter Details First Name: Jay Last Name: Anders Street:PO Box 121 Suburb:Thorndon City:Wellington Country:New Zeala PostCode: 6144 Daytime Phone: 048 Mobile: 0272112078 eMail: wcc@jay.ge Resident or Ratepa	75 ind 8880001 8 sek.nz		
<ul> <li>Ratepayer</li> </ul>		sident ratepayer	Other
1	Board Area is your property in?	sident ratepayer	Other
	<sup>©</sup> I do not own a property	Lambton	Northern
	<ul> <li>Onslow-Western</li> </ul>	<ul> <li>Outside Wellington</li> </ul>	Southern
Wishes to be heard		Outside Weinington	Southern
Yes			
	an a altrin augment of muraubmice	ion and only that the following	
	speak in support of my submiss	ion and ask that the following	, submission be
fully considered.			
Correspondence to: Submitter			
C Agent			
Both			
O ultra in a in a			

Submission

The Council has identified five options to resolve the damage to the Island Bay Seawall. Please indicate how you feel about each option below:

Option 1: Status quo (click 'Option 1' to view aerial photo.)

- Strongly agree
- Agree
- Neutral
- Disagree
- Strongly disagree

Option 2: Fix the wall and add sand to the beach (click 'Option 2' to view aerial photo.)

Fix the wall and provide a buffer by adding sand to the narrowest part of the beach where the wall is the most vulnerable to large waves and storm surge.

- Strongly agree
- Agree
- Neutral
- C Disagree
- Strongly disagree

Option 3: Increase the size of the beach (click 'Option 3' to view aerial photo.)

Relocate the wall and road further inland to match the natural contour of the beach.

- Strongly agree
- Agree
- Neutral
- Disagree
- Strongly disagree

**Option 4**: Close part of The Esplanade and connect Shorland Park to the beach (*click 'Option 4' to view aerial photo.*)

Remove a section of seawall, close a part of the road and restore some coastal dunes - this option closes part of The Esplanade in front of Shorland Park.

- Strongly agree
- Agree
- Neutral
- Disagree
- Strongly disagree

Option 5: Close part of The Esplanade and the intersection between Reef Street and The Esplanade and connect the beach to Shorland Park (*click 'Option 5' to view aerial photo.*)

Remove a section of seawell, close some local roads and establish some coastal dune systems linking the beach with Shorland Park - this option closes part of The Esplanade and the Reef Street and The Esplanade intersection.

- Strongly agree
- Agree
- Neutral
- Disagree
- Strongly disagree

Do you have any feedback or comments on the five options that have been identified?

# Island Bay Seawall from Anderson, Jay

(*please indicate which option you are referring to)
Comments
Do you have a preferred option and can you tell us more about why you chose your preferred option?
What are the things that are important to you in making your decision?
Comments
Heavy vehicle traffic increase
Comments
Traffic Safety
Comments
Amenity Loss (Seawall/Esplanade)
Comments
Amenity Gain (Beach/Dune/Park)
Comments
Do you have any alternative ideas about how to manage long-term costal hazards in the area of Island Bay Esplanade between Brighton Street and the southern end of Shorland Park?
Comments

Do you have any other comments you would like to make?

# Comments

#### Attached Documents

File No records to display.

# Introduction

Thank you for making a submission on the Wellington City Council's Island Bay Seawall.

Consultation runs until 5.00pm Monday, 10 November 2014.

# Privacy Statement

All submissions (including name and contact details) are published and made available to elected members of the Council and the public. Personal information supplied will be used for the administration and reporting back to elected members of the Council and the public as part of the consultation process. All information collected will be held by Wellington City Council, 101 Wakefield Street, Wellington. Submitters have the right to access and correct personal information.

Submitter Details			
First Name: Liz			
Last Name: Spring	iord		
Organisation: N/A			
On behalf of: N/A			
Street:16 Chatham	Street		
Suburb:Berhampo	re		
City: Wellington			
Country:New Zeala	nd		
PostCode: 6023			
Daytime Phone: 04	9709 126		
Mobile: 021 0617 63	38		
eMail: liz.springfor	d@gmail.com		
Resident or Ratepa	-		
Ratepayer		esident ratepayer	Other
	Board Area is your property in?		
	I do not own a property	Lambton	Northern
	Conslow-Western	Outside Wellington	Southern
Wishes to be heard		5	
Yes			
I do NOT wish to	speak in support of my submiss	sion and ask that the following	submission be
fully considered.			
Correspondence to:			
© Submitter			
Agent			
C Poth			

Both

Submission

The Council has identified five options to resolve the damage to the Island Bay Seawall. Please indicate how you feel about each option below:

# Option 1: Status quo (click 'Option 1' to view aerial photo.)

- Strongly agree
- Agree
- Neutral

- Disagree
- Strongly disagree

Option 2: Fix the wall and add sand to the beach (*click 'Option 2' to view aerial photo.*)

Fix the wall and provide a buffer by adding sand to the narrowest part of the beach where the wall is the most vulnerable to large waves and storm surge.

- Strongly agree
- Agree
- Neutral
- Disagree
- Strongly disagree

Option 3: Increase the size of the beach (click 'Option 3' to view aerial photo.)

Relocate the wall and road further inland to match the natural contour of the beach.

- Strongly agree
- Agree
- Neutral
- Disagree
- Strongly disagree

Option 4: Close part of The Esplanade and connect Shorland Park to the beach (*click 'Option 4' to view aerial photo.*)

Remove a section of seawall, close a part of the road and restore some coastal dunes - this option closes part of The Esplanade in front of Shorland Park.

- Strongly agree
- Agree
- Neutral
- Disagree
- Strongly disagree

Option 5: Close part of The Esplanade and the intersection between Reef Street and The Esplanade and connect the beach to Shorland Park (*click 'Option 5' to view aerial photo.*)

Remove a section of seawell, close some local roads and establish some coastal dune systems linking the beach with Shorland Park - this option closes part of The Esplanade and the Reef Street and The Esplanade intersection.

- Strongly agree
- Agree
- Neutral
- Disagree
- Strongly disagree

Do you have any feedback or comments on the five options that have been identified?

(\*please indicate which option you are referring to)

# Comments

I believe local government has a responsibility to both lead and listen to Wellingtonians in managing natural hazards. I congratulate the Council on this consultation which shows that the Council is listening to the local wisdom of Wellingtonians . Leadership means both elected councillors and appointed council staff have been trusted with the resources to anticipate future challenges and opportunities for our city - other Wellingtonians in their day-to-day lives do not have this same capacity to anticipate and plan for our city's future. This means the Council has the responsibility to act on the most up-to-date information sources on climate changes and share that knowledge with Wellingtonians. Unfortunately the Tonkin and Taylor report informing the options seems to several serious limitations. Firstly, the extent of climate changes, including sea level rises seems to be based on out-of-date under-estimates, and secondly, quatifying the likely range of future costs of the options has been omitted from their analysis out - both limitations of the report make a true comparison of the options difficult for submitters and indeed, councillors. Tonkins and Taylor quote Ministry for the Environment guidelines from 2008 with a base value sea level rise of 0.5m by 2100, and 0.8m beyond that. Two important points to note - (i) MfE 2008 guidelines were based on IPCC's Assessment Report 4 from 2007, and as the 2013-2014 IPCC AR5 reports state, much more is now known about sea level rise, and (ii) according to an official originally involved in writing those guidelines, these values were minimum values and local councils were expected to use the latest research to plan for their communities. The AR5 'The Physical Science Basis' gives estimates of between 0.5m and 0.98m by 2100 for the various pathways of future emissions. Until there is clear international progress on emissions reductions that support the best-case pathway, the Council would be prudent to plan for sea level rises of at least 1m during the lifetime of any further seawall construction. Incidentally amongst many other more serious implications, this would mean the seawall would need to be raised much higher than Tonkins and Taylor estimate, which means the beach view would be much less accessible and attractive.

Do you have a preferred option and can you tell us more about why you chose your preferred option?

What are the things that are important to you in making your decision?

# Comments

I strongly prefer option 5 where part of the Esplanade is closed along with the Reef Street/Esplanade intersection, the beach is connected with Shorland Park and a section of the seawall is removed. 1. The top priority to me is wise stewardship of limited ratepayer funds in the face of climate changes which are increasing the sea level along our coastlines and increasing the frequency and intensity of extreme weather events. Returning the beach to a natural system capable of adapting to storm events and long-term climate changes is important. 2. Safe vehicle access to local residents' homes is also important whilst no official decision has been made to retreat from those homes. 3. This adaptation challenge offers an opportunity to enhance a community recreation resource and further enhance the marine reserve environment. However if there is insufficient community support for option 5, then I recommend that the Council takes an incremental approach to increasing the beach's adaptive capacity to climate changes and adopts option 4 where the Reef Street/Esplanade intersection stays open for now, but there is no attempt to reinstate the wall at the narrowest part of the beach. Experiential learning from the attractiveness of Shorland Park flowing on to the beach and continuing climate changes (especially increasing frequency and severity of extreme weather events) is likely to encourage community support in time for option 5. As both the IPPC AR5 Synthesis report and the NZ Insurance Council report 'Protecting NZ from Natural Hazards' (both released last week) indicate, local government has a critical role in adaptation to and mitigation of climate change impacts. The decision about the Island Bay Seawall will ripple out as a model for future adaptation decisions and helps Wellingtonians understand that our climate is changing and decisions need to be made wisely with limited ratepayer funds.

Heavy vehicle traffic increase

#### Comments

This is a case for thinking in terms of joined-up policy. If we are going to support the emissions reduction pathway outlined in the IPCC AR5 reports that hopefully limit sea level rise to 0.5m, then substantial transport emission reductions are needed. Given the average age of NZ's vehicle fleet is over a decade, this will also mean a substantial reduction in vehicle traffic at least until electric vehicles are commonplace.

Traffic Safety

#### Comments

Options 4 and 5 increase traffic safety with access to the beach from the playground made safe from traffic.

Amenity Loss (Seawall/Esplanade)

#### Comments

This is a human-made structure which actually reduces the attractiveness of the beach, and if made high enough to temporarily withstand sea level rises and storm events, will block the view even more.

Amenity Gain (Beach/Dune/Park)

#### Comments

Both options 4 and 5 will substantially increase this amenity.

Do you have any alternative ideas about how to manage long-term costal hazards in the area of Island Bay Esplanade between Brighton Street and the southern end of Shorland Park?

#### Comments

No comment at this stage.

Do you have any other comments you would like to make?

#### Comments

Island Bay beach is important to my family as our closest beach and a place of beauty and contemplation in all weathers. I love jogging to the beach in the weekend (a nice 5km return run from home), and pause to gaze out across the water. Recently we stayed at the Lighthouse which was magic, and last year I got to kayak to the island after decades of enjoying the beach. A taonga to enhance in the face of our changing climate.

Attached Documents

File

No records to display.

# 294

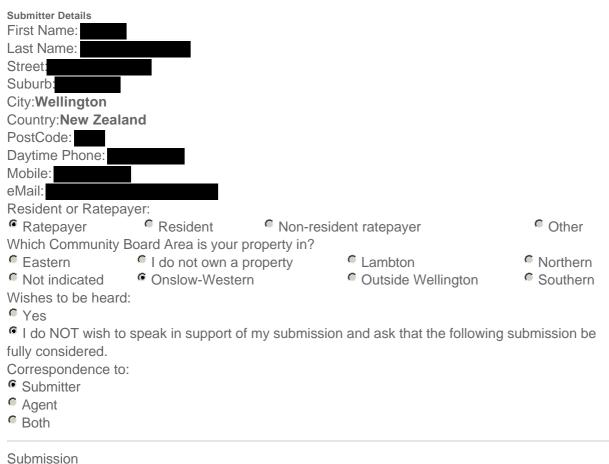
#### Introduction

Thank you for making a submission on the Wellington City Council's Island Bay Seawall.

Consultation runs until 5.00pm Monday, 10 November 2014.

#### Privacy Statement

All submissions (including name and contact details) are published and made available to elected members of the Council and the public. Personal information supplied will be used for the administration and reporting back to elected members of the Council and the public as part of the consultation process. All information collected will be held by Wellington City Council, 101 Wakefield Street, Wellington. Submitters have the right to access and correct personal information.



The Council has identified five options to resolve the damage to the Island Bay Seawall. Please indicate how you feel about each option below:

Option 1: Status quo (click 'Option 1' to view aerial photo.)

- Strongly agree
- Agree
- Neutral
- Disagree
- Strongly disagree

Option 2: Fix the wall and add sand to the beach (click 'Option 2' to view aerial photo.)

Fix the wall and provide a buffer by adding sand to the narrowest part of the beach where the wall is the most vulnerable to large waves and storm surge.

- Strongly agree
- Agree
- Neutral
- Disagree
- Strongly disagree

Option 3: Increase the size of the beach (click 'Option 3' to view aerial photo.)

Relocate the wall and road further inland to match the natural contour of the beach.

- Strongly agree
- Agree
- Neutral
- Disagree
- Strongly disagree

Option 4: Close part of The Esplanade and connect Shorland Park to the beach (*click 'Option 4' to view aerial photo.*)

Remove a section of seawall, close a part of the road and restore some coastal dunes - this option closes part of The Esplanade in front of Shorland Park.

- Strongly agree
- Agree
- Neutral
- Disagree
- Strongly disagree

Option 5: Close part of The Esplanade and the intersection between Reef Street and The Esplanade and connect the beach to Shorland Park (*click 'Option 5' to view aerial photo.*)

Remove a section of seawell, close some local roads and establish some coastal dune systems linking the beach with Shorland Park - this option closes part of The Esplanade and the Reef Street and The Esplanade intersection.

- Strongly agree
- Agree
- Neutral
- Disagree
- Strongly disagree

Do you have any feedback or comments on the five options that have been identified?

(\*please indicate which option you are referring to)

#### Comments

Option 1, and to a lesser degree Option 2 are not tenable to me because if the impacts of climate change are not built into the design then the sea will continue to resolve the seawall problem itself. I think it is far wiser to build in adaptations now.

Do you have a preferred option and can you tell us more about why you chose your preferred option?

What are the things that are important to you in making your decision?

#### Comments

I prefer Option 5 because it would not only rectify the storm damage but take advantage of the situation by creating an environment that complements the existing Shorland Park, Taputeranga Marine Reserve and builds in some durability to accommodate the expected impacts of climate change.

Heavy vehicle traffic increase

#### Comments

Connecting Shorland Park with a dune system would create a much safer environment where people (particularly children) don't have to navigate heavy traffic. Traffic calming measures in this area could help, the bays road is a road that drivers seem to cruise on anyway.

Traffic Safety

#### Comments

The South Coast is a very popular cycling route. It is an asset we could be celebrating more as it is magnificent whether you're cruising, commuting or training. Ensuring people can move freely and safely in this way is important to me and needs to be properly incorporated into the design.

Amenity Loss (Seawall/Esplanade)

# Comments

To me the Seawall is a visual barrier to the South Coast that I love. I'd much prefer to admire the wild and dynamic ocean than an aging concrete structure. The South Coast environment is unique, unfortunately a concrete wall is not. Even before the Seawall was damaged, the Esplanade was often covered with sand making it hard to navigate on a bike.

Amenity Gain (Beach/Dune/Park)

#### Comments

Option 5 would ensure Island Bay became a destination for locals and tourists, it would become a real feature of the city; a place where both the environment and people thrive. As the marine reserve becomes more established it will grow into a greater attraction and this option would ensure Island Bay becomes of the hub of marine reserve activity. There is very little duneland currently on the South Coast and having such an accessible dune system would provide great educational and research opportunities as well as increasing the amenity value. A large, safe community space would be great for festivals and family activities.

Do you have any alternative ideas about how to manage long-term costal hazards in the area of Island Bay Esplanade between Brighton Street and the southern end of Shorland Park?

# Comments

Do you have any other comments you would like to make?

#### Comments

Sieze the opportunity this storm has provided; the South Coast is a treasure, let's work with it and not against it.

#### Attached Documents

File No records to display



#### Introduction

Thank you for making a submission on the Wellington City Council's Island Bay Seawall.

Consultation runs until 5.00pm Monday, 10 November 2014.

#### **Privacy Statement**

All submissions (including name and contact details) are published and made available to elected members of the Council and the public. Personal information supplied will be used for the administration and reporting back to elected members of the Council and the public as part of the consultation process. All information collected will be held by Wellington City Council, 101 Wakefield Street, Wellington. Submitters have the right to access and correct personal information.

Submitter Details First Name: Adrian Last Name: Glen Street:9 Kapil Grove Suburb:Khandallah City:Wellington Country: PostCode: 3035 Daytime Phone: 0214 eMail: adrian.glen@ Resident or Ratepay	494062 2clear.net.nz			
<ul> <li>Ratepayer</li> </ul>		Non-reside	ent ratenaver	Other
	oard Area is your prop		ontratopayor	Othor
	I do not own a prop		Lambton	Northern
Not indicated		5	Outside Wellington	Southern
Wishes to be heard:			Ŭ	
• Yes				
I do NOT wish to s	speak in support of my	submission	and ask that the followin	g submission be
fully considered.				-
Correspondence to:				
Submitter				
Agent				
Both				

Submission

The Council has identified five options to resolve the damage to the Island Bay Seawall. Please indicate how you feel about each option below:

Option 1: Status quo (click 'Option 1' to view aerial photo.)

- Strongly agree
- Agree
- Neutral
- C Disagree
- Strongly disagree

Fix the wall and provide a buffer by adding sand to the narrowest part of the beach where the wall is the most vulnerable to large waves and storm surge.

- Strongly agree
- Agree
- Neutral
- Disagree
- Strongly disagree

Option 3: Increase the size of the beach (click 'Option 3' to view aerial photo.)

Relocate the wall and road further inland to match the natural contour of the beach.

- Strongly agree
- Agree
- Neutral
- Disagree
- Strongly disagree

**Option 4**: Close part of The Esplanade and connect Shorland Park to the beach (*click 'Option 4' to view aerial photo.*)

Remove a section of seawall, close a part of the road and restore some coastal dunes - this option closes part of The Esplanade in front of Shorland Park.

- Strongly agree
- Agree
- Neutral
- Disagree
- Strongly disagree

Option 5: Close part of The Esplanade and the intersection between Reef Street and The Esplanade and connect the beach to Shorland Park (*click 'Option 5' to view aerial photo.*)

Remove a section of seawell, close some local roads and establish some coastal dune systems linking the beach with Shorland Park - this option closes part of The Esplanade and the Reef Street and The Esplanade intersection.

- Strongly agree
- Agree
- Neutral
- Disagree
- Strongly disagree

Do you have any feedback or comments on the five options that have been identified?

(\*please indicate which option you are referring to)

#### Comments

In my opinion Option 4 is the most sustainable in the long term

Do you have a preferred option and can you tell us more about why you chose your preferred option?

What are the things that are important to you in making your decision?

#### Comments

See above option 4 is without doubt the most logical option. It would be Wellington Cities first real chance to make a decision that can be seen to be in sync with future global warming and the associated sea rise we are told will happen.

Heavy vehicle traffic increase

#### Comments

do not see a correlation. Heavy vehicle traffic is still going to be there regardless of the options. The advantage of option 4 is that this traffic is going to be rerouted away from and around the park/dune/beach precinct

Traffic Safety

#### Comments

safer for beach users as it creates a beach precinct and excludes traffic by rerouting it.

Amenity Loss (Seawall/Esplanade)

#### Comments

Not an issue for me as one amenity (seawall) is going to be replaced by another (beach and dunes) linking another amenity (Shoreland Park)

Amenity Gain (Beach/Dune/Park)

#### Comments

Amenity gain links existing Shoreland Park with the beach directly

Do you have any alternative ideas about how to manage long-term costal hazards in the area of Island Bay Esplanade between Brighton Street and the southern end of Shorland Park?

Comments

No

Do you have any other comments you would like to make?

# Comments

No

Attached Documents

File No records to display.

# 296

#### Introduction

Thank you for making a submission on the Wellington City Council's Island Bay Seawall.

Consultation runs until 5.00pm Monday, 10 November 2014.

#### Privacy Statement

All submissions (including name and contact details) are published and made available to elected members of the Council and the public. Personal information supplied will be used for the administration and reporting back to elected members of the Council and the public as part of the consultation process. All information collected will be held by Wellington City Council, 101 Wakefield Street, Wellington. Submitters have the right to access and correct personal information.

Submitter Details First Name: jane Last Name: clink Street:3 Tyne Street Suburb:Island Bay City:Wellington Country:New Zealand PostCode: 6023 Daytime Phone: 027 672 7774 Mobile: 027 672 7774 eMail: janeclink@yahoo.com		
Resident or Ratepayer:		C out
	lent ratepayer	Other
Which Community Board Area is your property in?		Northern
Eastern     I do not own a property     Constant Wastern	Lambton	_
Not indicated     Onslow-Western	Outside Wellington	Southern
Wishes to be heard:		
Yes		
I do NOT wish to speak in support of my submission	h and ask that the following s	submission be
fully considered.		
Correspondence to:		
© Submitter		
Agent		
C Both		

Submission

The Council has identified five options to resolve the damage to the Island Bay Seawall. Please indicate how you feel about each option below:

Option 1: Status quo (click 'Option 1' to view aerial photo.)

- Strongly agree
- Agree
- Neutral
- Disagree
- Strongly disagree

Option 2: Fix the wall and add sand to the beach (click 'Option 2' to view aerial photo.)

Fix the wall and provide a buffer by adding sand to the narrowest part of the beach where the wall is the most vulnerable to large waves and storm surge.

- Strongly agree
- Agree
- Neutral
- Disagree
- Strongly disagree

Option 3: Increase the size of the beach (click 'Option 3' to view aerial photo.)

Relocate the wall and road further inland to match the natural contour of the beach.

- Strongly agree
- Agree
- Neutral
- Disagree
- Strongly disagree

**Option 4**: Close part of The Esplanade and connect Shorland Park to the beach (*click 'Option 4' to view aerial photo.*)

Remove a section of seawall, close a part of the road and restore some coastal dunes - this option closes part of The Esplanade in front of Shorland Park.

- Strongly agree
- Agree
- Neutral
- Disagree
- Strongly disagree

Option 5: Close part of The Esplanade and the intersection between Reef Street and The Esplanade and connect the beach to Shorland Park (*click 'Option 5' to view aerial photo.*)

Remove a section of seawell, close some local roads and establish some coastal dune systems linking the beach with Shorland Park - this option closes part of The Esplanade and the Reef Street and The Esplanade intersection.

- Strongly agree
- Agree
- Neutral
- Disagree
- Strongly disagree

Do you have any feedback or comments on the five options that have been identified?

(\*please indicate which option you are referring to)

#### Comments

Options 1, 2, and 3 make the most sense as they do not close any roads. The intersection at Beach Road, Derwent, and the Esplanade will be a nightmare to negotiate if the Esplanade is closed in any way. Derwent cannot handle the heavy traffic.

Do you have a preferred option and can you tell us more about why you chose your preferred option?

What are the things that are important to you in making your decision?

#### Comments

Options 1, 2 or 3 make the most sense.

Heavy vehicle traffic increase

#### Comments

To close the Esplanade will make the north end of the park extremely dangerous to pedestrians, cyclists, etc. It is already a danger to cars and cyclists trying to pull out onto Derwent from Reef street, or vice versa.

#### Traffic Safety

#### Comments

To close the Esplanade will make the north end of the park extremely dangerous to pedestrians, cyclists, etc. It is already a danger to cars and cyclists trying to pull out onto Derwent from Reef street, or vice versa.

Amenity Loss (Seawall/Esplanade)

#### Comments

The seawall is an historical part of Island Bay. To take it down would destroy that for future generations. Better to improve it than destroy it.

Amenity Gain (Beach/Dune/Park)

#### Comments

To close the Esplanade would be a huge detriment to the community, and serve only a few people, not the majority. To combine a cycleway with a pedestrian walkway (Options 4 and 5) will cause many accidents and 'walkway rage.'

Do you have any alternative ideas about how to manage long-term costal hazards in the area of Island Bay Esplanade between Brighton Street and the southern end of Shorland Park?

#### Comments

I think Option 3 makes the most sense. It retains the sense of what Island Bay is and has always been, and looks to the future to preserve that. Options 4 and 5 just sound like some people who DON'T live in Island bay who just want to come down to the beach occasionally.



Do you have any other comments you would like to make?

# Comments

Please don't close any roads!

# Attached Documents

File

No records to display.

# Island Bay Seawall: SUBMISSION FORM

Section one - your details	
We are keen to get your views on the options for the Island Bay se	awall.
You can have your say by:	
<ul> <li>submitting online at Wellington.govt.nz</li> </ul>	• phoning us on 499 4444.
<ul> <li>emailing a submission to islandbayseawall@wcc.govt.nz</li> </ul>	Submissions close at 5pm, Monday 10 November 2014.
<ul> <li>completing this form and posting it using the FreePost form at the back of this booklet</li> </ul>	
Enter your name and contact details	
Mr Mrs Ms Miss Dr	
First name*	Last name
TINA Street address*	HAKARAIA
10 FOYLE STREET ISLAN	D BAY 6022
Phone/mobile Email	
04 3837105 hav	axtra.co.nz
* Mandatory fields	
I am making a submission 🛛 🗸 As an individual 📃 On beha	alf of an organisation
Name of organisation	
Number of people whose views are represented by this submission:	
How have you gathered these people's views?	
Please let us know if you would like to make an oral submission. Dat	es and time for this to be confirmed. Yes No
<b>Disclaimer:</b> all submissions [including name and contact details] are publicised and used for the administration of the consultation process. All information will be held access and correct personal information.	made available to elected members and the public. Personal information will be d by Wellington City Council, Wakefield Street and submitters have the right to
Section two - questions	
The Council has identified five options to resolve the damage to the option below:	Island Bay Seawall. Please indicate how you feel about each
	Strongly Strongly agree disagree

	Strongly agree				Strongly disagree
Option 1		2	3	4	5
Option 2	1	2	3	4	5
Option 3	1	2	3	4	5
Option 4	1	2	3	4	5
Option 5	1	2	3	4	5

# Section two - questions (continued)

Do you have any feedback or comments on the five options that have been identified?

(\*please indicate which option you are referring to)



Do you have a preferred option and can you tell us more about why you chose your preferred option?

What are the things that are important to you in making your decision?

uny preferred option is to just replace the current sea wall. I have lived in Island Pay for most of my life (over 60 years) thave never found this a hage iscue, is storm; causing flooding onto road; etc) in this particular area. While I accopt that storms may increase in intensity in the future ljust calt accept that is a particular problem for a very small part of the Island Ray Esplande, rather all of wellington's coastline of over to king possibly being in clarger. Effort t functions of the obinger.

Effort & finances should be concentrated on the wider Issue instead of this very minute local one.

Refer to Above

	2	29
Do you have any other comments you would like to make?		-
		The second s
		-

1st fold here - fasten here once folded

# Thank you for your comments. Please return this submission form by 10 November 2014.

2nd fold here

FreePost Authority Number 2199

Absolutely Positively Wellington City Council Me Heke Ki Pôneke CARRIED BY NEW ZEAL FREE STON? VISIT WWW.NZPOST.CO. NZ-MEL ((()

FreePost Island Bay Seawall (COPO01) Wellington City Council PO Box 2199 Wellington 6140

Section one - your details					
We are keen to get your views on the options for the Island Bay sea	wall.		1		
<ul> <li>You can have your say by:</li> <li>submitting online at Wellington.govt.nz</li> <li>emailing a submission to islandbayseawall@wcc.govt.nz</li> <li>completing this form and posting it using the FreePost form at the back of this booklet</li> </ul>	<ul> <li>phoning us on 499 44</li> <li>Submissions close at 5pm</li> </ul>		10 Novembo	er 2014.	
Enter your name and contact details					-
Mr Mrs Ms Miss Dr First name* ANTON 10 Street address* 87 FARNHAM ST, MORN Phone/mobile Email 021841510. * Mandatory fields I am making a submission As an individual On beha Name of organisation Number of people whose views are represented by this submission: How have you gathered these people's views?	Last name DE GRE INCITON egorio Ø8 alf of an organisation		elo naili	con	<
Please let us know if you would like to make an oral submission. Data <b>Disclaimer:</b> all submissions [including name and contact details] are publicised and used for the administration of the consultation process. All information will be hele access and correct personal information. <b>Section two – questions</b> The Council has identified five options to resolve the damage to the option below: Option 1	d made available to elected mem d by Wellington City Council, Wa	bers and the kefield Stree	et and submitte	rs have the hy	
	1	2	3	4	(5)
Option 2	1	2	3	4	5
Option 3	1	2	3	4	5
Option 4 Option 5	1	2	3	4	5

Do you have any feedback or comments on the five options that have been identified?

298

(\*please indicate which option you are referring to)

Do you have a preferred option and can you tell us more about why you chose your preferred option?

What are the things that are important to you in making your decision?

	298
Do you have any other comments you would like to make?	
	,
1st fold here - fosten here once folded	

### Thank you for your comments. Please return this submission form by 10 November 2014.

2nd fold here

CARRIED BY NEW ZEALAND POST 610-13 03 VON 14
>>> GOT A QUESTION? FILE

ď

Section one - your details				200	
We are keen to get your views on the options for the Island Bay	seawall.				
<ul> <li>You can have your say by:</li> <li>submitting online at Wellington.govt.nz</li> <li>emailing a submission to islandbayseawall@wcc.govt.nz</li> <li>completing this form and posting it using the FreePost form a the back of this booklet</li> </ul>	<ul> <li>phoning us on 499 4</li> <li>Submissions close at 5p</li> </ul>		10 Novemb	oer 2014.	
Enter your name and contact details					
Mr Mrs Ms Miss Dr					
First name*	Last name				
GIUSEPPE	grees	- •			
Street address*					
132THEESPHANAde ISL	and BAY	602	-3.		
Phone/mobile Email					
0211179060					
* Mandatory fields					
I am making a submission 🛛 🗹 As an individual 🗌 On be	ehalf of an organisation				
Name of organisation					
Number of people whose views are represented by this submissio	n: <u>2</u>				
How have you gathered these people's views?					
Please let us know if you would like to make an oral submission. I	Dates and time for this to be	confirmed.	Yes	No	
<b>Disclaimer:</b> all submissions [including name and contact details] are publicised used for the administration of the consultation process. All information will be access and correct personal information.	and made available to elected mer held by Wellington City Council, W	nbers and the akefield Stree	public. Persor and submitte	nal informatio ers have the ri	n will be ght to
Section two - questions				Variation	
The Council has identified five options to resolve the damage to t option below:	he Island Bay Seawall. Pleas	e indicate h	ow you feel	about each	
	Strongly agree				Strongly disagree
Option 1	(1)	2	3	4	5
Option 2	1	2	3	4	5
Option 3	1	2	3	4	5
Option 4	1	2	3	4	(5)
Option 5	1	2	3	4	5

Do you have any feedback or comments on the five options that have been identified?


(\*please indicate which option you are referring to)

OPTION D' JUST REBUILD THE SEAWARE. ASITWAS, AND get Rid OFTHAT OLD Toilet Brick WALLS THAT STICKUPIN HEPARK, put ANie CAFE THERE For people To come To Isund Bug And Have TEAX CALLES JUST Like THEOLD DAY'S THAT WOULD BE THAVE BRENIN IS UNDBAY all OF MY 64 YEARS AND I THINK THE COUNC'L SHOULD FAKE NOTE OF US RATE PAyers.

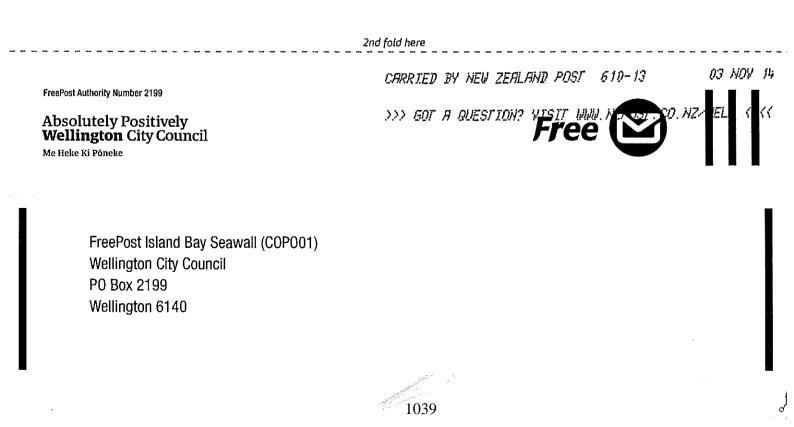
Do you have a preferred option and can you tell us more about why you chose your preferred option?

299

What are the things that are important to you in making your decision?



# Thank you for your comments. Please return this submission form by 10 November 2014.




Castley and shalls	No. of Concession, Name	and show the			
Section one - your details			a south		
We are keen to get your views on the options for the Island Bay sea	iwall.				
You can have your say by:	4				
<ul> <li>submitting online at Wellington.govt.nz</li> </ul>	<ul> <li>phoning us on 499 4</li> </ul>	444.			
<ul> <li>emailing a submission to islandbayseawall@wcc.govt.nz</li> </ul>	Submissions close at 5p	m, Monday	10 Novem	ber 2014.	
<ul> <li>completing this form and posting it using the FreePost form at the back of this booklet</li> </ul>					
Enter your name and contact details	ev 1/				
Mr Mrs Ms Miss Dr					
First name* Alista.r	Last name HoG	G			
YVONNE	HOG	4			
Street address*					
64 Clyde St 5	Fsland	Ba	1		
Phone/mobile Email	1	-	5		
0213836315					
* Mandatory fields					
I am making a submission 📝 As an individual 🗌 On beha	lf of an organisation				
Name of organisation					
Number of people whose views are represented by this submission:	2				
How have you gathered these people's views?					
My wifes					
2 41103					
Please let us know if you would like to make an oral submission. Dat	es and time for this to be o	onfirmed.	Yes	No	
Disclaimer: all submissions [including name and contact details] are publicised and	made available to elected mem	bers and the	public. Perso	nal informatio	n will be
used for the administration of the consultation process. All information will be held access and correct personal information.	d by Wellington City Council, Wa	kefield Stree	t and submitt	ers have the ri	ght to
Section two - questions		661-15		at an an an	ALC: NO.
				in an	
The Council has identified five options to resolve the damage to the option below:	Island Bay Seawall. Please	indicate he	ow you feel	about each	
	Strongly agree				Strongly disagree
Option 1	$(\mathbf{j})$	2	3	4	5
Option 2	1	2	3	4	5
Option 3	()	2	3	4	5
Option 4	1	2	3	4	5
Option 5	1	2	3	4	5



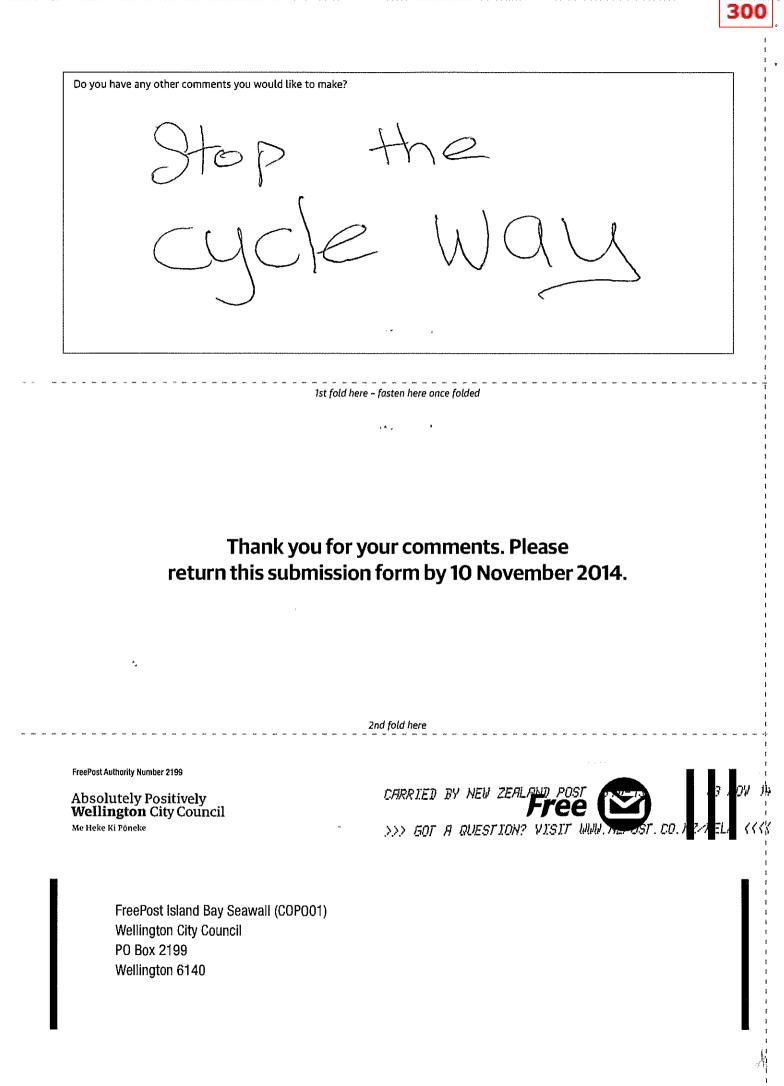
Do you have any feedback or comments on the five options that have been identified?

. -

(\*please indicate which option you are referring to)



,



Section one - your details	
We are keen to get your views on the options for the Island Bay se	awall.
You can have your say by:	
<ul> <li>submitting online at Wellington.govt.nz</li> </ul>	<ul> <li>phoning us on 499 4444.</li> </ul>
<ul> <li>emailing a submission to islandbayseawall@wcc.govt.nz</li> </ul>	Submissions close at 5pm, Monday 10 November 2014.
<ul> <li>completing this form and posting it using the FreePost form at the back of this booklet</li> </ul>	
Enter your name and contact details	
Mr Mrs Ms Miss Dr	
First name*	Last name
Jonathan	Basile BAY WETN
Street address*	R. I. Il TAI
335 TARAOK ISLAND	ISAY WORTH
Phone/mobile Email	
* Mandatory fields	In the second
I am making a submission As an individual On beh	alf of an organisation
Name of organisation	
Number of people whose views are represented by this submission:	
How have you gathered these people's views?	
now have you gathered these people's views.	
Please let us know if you would like to make an oral submission. Dat	tes and time for this to be confirmed. 🗌 Yes 🔤 No
Disclaimer: all submissions [including name and contact details] are publicised an	d made available to elected members and the public. Personal information will be
used for the administration of the consultation process. All information will be hel access and correct personal information.	
Section two - questions	
The Council has identified five options to resolve the damage to the option below:	Island Bay Seawall. Please indicate how you feel about each
	Strongly Strongly agree disagree
Option 1	

Option 2	1	$\bigcirc$	3	4	5
Option 3	1	2	3	4	5
Option 4	1	2	3	4	5
Option 5	1	2	3	4	5

Do you have any feedback or comments on the five options that have been identified?

(\*please indicate which option you are referring to)

Do you have a preferred option and can you tell us more about why you chose your preferred option?

What are the things that are important to you in making your decision?

	301
Do you have any other comments you would like to make?	
1st fold here – fasten here once folded	ארי אדי דיי דיי איז אין

### Thank you for your comments. Please return this submission form by 10 November 2014.

	2nd fold here
FreePost Authority Number 2199 Absolutely Positively <b>Wellington</b> City Council Me Heke Ki Pôneke	CARRIED BY NEW ZEALAND POST 610-13 3 ADV 14
FreePost Island Bay Seawall (COPO01) Wellington City Council PO Box 2199 Wellington 6140	

¢

Section one - your details					
We are keen to get your views on the options for the Island Bay sea	wall.				
You can have your say by:					
<ul> <li>submitting online at Wellington.govt.nz</li> </ul>	<ul> <li>phoning us on 499 4</li> </ul>	444.			
<ul> <li>emailing a submission to islandbayseawall@wcc.govt.nz</li> </ul>	Submissions close at Sp	m, Monday 1	0 Novemb	oer 2014.	
<ul> <li>completing this form and posting it using the FreePost form at</li> </ul>					
the back of this booklet					
Enter your name and contact details			(6) (8, 79, 67) (6) (8) (8) (8)	2000-2075 205-202-204	
Mr Mrs Ms Miss Dr					
First name*	Last name				
Maria-Rose Street address* 335 The Parade IS la	Basile.				
Street address*	1 8			······	
335 The Parade Lila	and Bay.				
Phone/mobile Email					
* Mandatory fields					
I am making a submission 🖵 As an individual 🗌 On beha	alf of an organisation				
Name of organisation			,,,		
	1				
Number of people whose views are represented by this submission:					
How have you gathered these people's views?					
Please let us know if you would like to make an oral submission. Da	tes and time for this to be	confirmed.	🔄 Yes	L <u>-</u> No	
Disclaimer: all submissions [including name and contact details] are publicised an used for the administration of the consultation process. All information will be he	id made available to elected mer	nbers and the p	ublic. Perso	nal information	will be tht to
used for the administration of the consultation process. All information will be ne access and correct personal information.	in by weitington city council, w	akeneta Street			
Section two - questions					
		- iadicata bo	fool		
The Council has identified five options to resolve the damage to the option below:	e Island Bay Seawall. Pleas	e muicate no	w you leel		
	Strongly				Strongly
	agree		_		disagree 
Option 1	0	2	3	4	
Option 2	1	2	3	4	5
Option 3	1	2	3	4	5
Option 4	1	2	3	4	<u>(5)</u>
Option 5	1	2	3	4	Ś

Do you have any feedback or comments on the five options that have been identified?

(\*please indicate which option you are referring to)

Do you have a preferred option and can you tell us more about why you chose your preferred option?

302

What are the things that are important to you in making your decision?

	302
Do you have any other comments you would like to make?	
	,
1st fold here - fasten here once folded	

### Thank you for your comments. Please return this submission form by 10 November 2014.

	2nd fold here	
FreePost Authority Number 2199 Absolutely Positively Wellington City Council Me Heke Ki Põneke	CARRIED BY NEW ZEALAND POST 610-13 >>> GOT A QUESTION? ITTER	0V 14 {{{
FreePost Island Bay Seawall (COP001) Wellington City Council PO Box 2199 Wellington 6140		
	1051	. d

Section one - your details					
We are keen to get your views on the options for the Island Bay sea	wall.				
You can have your say by:					
<ul> <li>submitting online at Wellington.govt.nz</li> </ul>	phoning us on 499	1444.			
<ul> <li>emailing a submission to islandbayseawall@wcc.govt.nz</li> </ul>	Submissions close at 5	om, Monday	10 Novem	ber 2014.	
<ul> <li>completing this form and posting it using the FreePost form at</li> </ul>					
the back of this booklet					
Enter your name and contact details					
Mr Mrs Ms Miss Dr					
First name*	Last name				
GUISSEDDE	Natoli				
Street address*					
140 Derwend St TSL	and Bay				
Phone/mobile Email					
02276114 0272414880					
* Mandatory fields					
I am making a submission 🛛 🗛 an individual 🗌 On beha	lf of an organisation				
Name of organisation					
Number of people whose views are represented by this submission:					
How have you gathered these people's views?					
now have you gathered these people's views:					
Please let us know if you would like to make an oral submission. Dat	es and time for this to be	confirmed.	Yes		D
Disclaimer: all submissions [including name and contact details] are publicised and	I made available to elected me	mbers and the	public. Perso	nal informatio	on will be
used for the administration of the consultation process. All information will be hele access and correct personal information.	d by Wellington City Council, W	/akefield Stree	t and submitt	ers have the r	right to
Castion true anostions		-	Sy P F	S. A. State	
Section two - questions	ananana an anana a ta an a		ALL DO		Ada Co
The Council has identified five options to resolve the damage to the option below:	Island Bay Seawall. Pleas	e indicate h	ow you feel	about eacl	h
option below.	Strongly				Strongly
	agree				disagree
Option 1		2	3	4	5
Option 2	1	2	3	4	5
Option 3	1	2	3	4	5
Option 4	1	2	3	4	(5)
Ontion 5	1	2	3	4	(5)

Do you have any feedback or comments on the five options that have been identified?

(\*please indicate which option you are referring to)

Do you have a preferred option and can you tell us more about why you chose your preferred option?

What are the things that are important to you in making your decision?

303

ļ

1st fold here - fasten here once folded

# Thank you for your comments. Please return this submission form by 10 November 2014.

*****	2nd fold here	
FreePost Authority Number 2199		0V 14
Absolutely Positively Wellington City Council Me Heke Ki Pöneke	>>> GOT A QUESTION? VISIT WWW. I CO. NZ-VEL	
FreePost Island Bay Seawall (COPO01) Wellington City Council PO Box 2199 Wellington 6140		

### 

### Island Bay Seawall: SUBMISSION FORM

Section one - your details					
We are keen to get your views on the options for the Island Bay seawall.			80.55		
You can have your say by:					
submitting online at Wellington.govt.nz     p	honing us on 499 4	444.			
emailing a submission to islandbayseawall@wcc.govt.nz     Subn	nissions close at 5p	m, Monday	10 Noveml	oer 2014.	
<ul> <li>completing this form and posting it using the FreePost form at the back of this booklet</li> </ul>					
Enter your name and contact details					
🗹 Mr 🗌 Mrs 🗌 Ms 🗌 Miss 🗌 Dr					
First name* Last na	ime				
JAMER MY	C BRIDA				
Street address*					
3DARTERAS ISLAND BA	y WAL	GANG	(DAU	602	3
Phone/mobile Email	1				
* Mandatory fields					
l am making a submission 🛛 🖓 As an individual 🗌 On behalf of ar	organisation				-
Name of organisation					
, , , , , , , , , , , , , , , , , , ,	······				
Number of people whose views are represented by this submission:					
How have you gathered these people's views?					
Please let us know if you would like to make an oral submission. Dates and	time for this to be	confirmed.	🗌 Yes		
Disclaimer: all submissions [including name and contact details] are publicised and made av					
used for the administration of the consultation process. All information will be held by Well access and correct personal information.	lington City Council, W	akefield Street	and submitte	ers have the ri	ght to
Section two - questions					
The Council has identified five options to resolve the damage to the Island option below:	Bay Seawall. Please	indicate ho	w you feel	about each	
	Strongly agree				Strongly disagree
Option 1	1	2	3	4	5
Option 2	1	2	3	4	5
Option 3	1	2	3	4	(5)
Option 4	1	2	3	4	5

Option 5

Do you have any feedback or comments on the five options that have been identified?


(\*please indicate which option you are referring to)

Do you have a preferred option and can you tell us more about why you chose your preferred option?

What are the things that are important to you in making your decision?


		304
Do you have any other comr	nents you would like to make?	
	1st fold here – fasten here once folded	
1. S.		

# Thank you for your comments. Please return this submission form by 10 November 2014.



J

Section one - your details		The second second		
We are keen to get your views on the options for the Island Bay sea	wall.			Henry (
<ul> <li>You can have your say by:</li> <li>submitting online at Wellington.govt.nz</li> <li>emailing a submission to islandbayseawall@wcc.govt.nz</li> <li>completing this form and posting it using the FreePost form at the back of this booklet</li> </ul>	• phoning us on 499 4 Submissions close at 5p		ovember 2014.	
Enter your name and contact details				(Septem)
Mr Mrs Ms Miss Dr First name* Steere Street address* If were perce	Last name Seott IB			
Phone/mobile Email	10			
0274801793				
* Mandatory fields				
I am making a submission 🛛 As an individual 🗌 On beha	lf of an organisation			
Name of organisation	2			
Number of people whose views are represented by this submission:	L			
How have you gathered these people's views?				
Please let us know if you would like to make an oral submission. Dat	es and time for this to be c	onfirmed.	Yes Yes	10
<b>Disclaimer:</b> all submissions [including name and contact details] are publicised and used for the administration of the consultation process. All information will be hele access and correct personal information.	made available to elected mem d by Wellington City Council, Wa	bers and the public. kefield Street and su	Personal informat Ibmitters have the	ion will be right to
Section two - questions				2 - 2
The Council has identified five options to resolve the damage to the option below:	Island Bay Seawall. Please	indicate how you	u feel about ead	ch
	Strongly agree			Strongly disagree
Option 1	1	2 3	4	5
Option 2	1	2 3	4	5
Option 3	()	2 3	4	5
Option 4	1	2 3	4	5
Option 5	1	2 3	4	5



Do you have a preferred option and can you tell us more about why you chose your preferred option?

What are the things that are important to you in making your decision?

Do you have any other comments you would like to make?

1st fold here - fasten here once folded

30

# Thank you for your comments. Please return this submission form by 10 November 2014.

2nd fold here 03 101 11 >>> GOT A QUESTION? VISIT WWW.NZEDST.CO. FreePost Authority Number 2199 5555 Absolutely Positively Wellington City Council Free Me Heke Ki Pôneke FreePost Island Bay Seawall (COP001) Wellington City Council P0 Box 2199 Wellington 6140



Section one – your details			19:5 10 13	e di	THE LAN
We are keen to get your views on the options for the Island Bay seawall.					
	oning us on 499 ssions close at 5p	om, Monda	y 10 Noveml	ber 2014.	- 17
Enter your name and contact details			Che -		
Mr Mrs Ms Miss Dr   First name*   Last name* Last name   PETER Dz   Street address*   44 30 Avon   Phone/mobile Email   043825666 0211673156   Peter and pe	EAR 7 polly@s	lings	hot. G	». H M	
Please let us know if you would like to make an oral submission. Dates and ti Disclaimer: all submissions [including name and contact details] are publicised and made ava used for the administration of the consultation process. All information will be held by Wellin access and correct personal information. Section two – questions The Council has identified five options to resolve the damage to the Island Ba option below:	ilable to elected men Igton City Council, W	nbers and the akefield Stree	e public. Person et and submitte	rs have the r	n will be ight to
Option 1		2	3	4	5
Option 2	1	2	3	4	(5)
Option 3	1	2	3	4	5
Option 4	1	2	3	4	5
Option 5	1	2	3	4	5



Do you have any feedback or comments on the five options that have been identified?

(\*please indicate which option you are referring to)

OPTION 4:5. THE W.C.C. WOULD BE BLOCKING A HERITAGE ROAD. ONE OF THE LONGEST MARINE DRIVES IN THE SOUTHERN HEMISPHERE, TRASTIC CHAOS, LARGE TRUCK TRYING TO GET TO THE TIP. ETC. THE HUGE COSTS. TO THE RATE. PAYER.

306 Section two - questions (continued) Do you have a preferred option and can you tell us more about why you chose your preferred option? What are the things that are important to you in making your decision? Do you have any alternative ideas about how to manage long-term coastal hazards in the area of the Island Bay Esplanade between Brighton Street and the southern end of Shorland Park? UST REBUILDING THE SEA WILL OPTION ONE CAREFORD DI VER DER DER DER DE TETER

Do you have any	other commo	ents you would	like to make?
-----------------	-------------	----------------	---------------

1st fold here - fasten here once folded

# Thank you for your comments. Please return this submission form by 10 November 2014.

2nd fold here

FreePost Authority Number 2199

Absolutely Positively Wellington City Council Me Heke Ki Pôneke CARRIED BY NEW ZEALAND POST 61 3 DW 1 >>> GOT A QUESTION? VISITEND. NEWDON, NEWDON, O. NZ ... EL . . .

306

FreePost Island Bay Seawall (COP001) Wellington City Council PO Box 2199 Wellington 6140

# **Island Bay Seawall: SUBMISSION FORM**

Option 4

Option 5

Section one - your details		-			1000
We are keen to get your views on the options for the Island Bay se	awall.				
You can have your say by:					
submitting online at Wellington.govt.nz	phoning us on 499 4				
emailing a submission to islandbayseawall@wcc.govt.nz	Submissions close at 5p	om, Monda	y 10 Novem	ber 2014.	
<ul> <li>completing this form and posting it using the FreePost form at the back of this booklet</li> </ul>					
Enter your name and contact details					
Mr Mrs Ms Miss Dr					
First name*	Last name				
LISA	DE GREC	ide	0		
Street address*					
BT FARNHAM STREET,	MORNINC	ntor	$\checkmark$		
Phone/mobile Email				1,	
021533079 lisa.n	n. degrego	VID C	2 gm	allic	Lom
* Mandatory fields	5 5		0		
I am making a submission As an individual On beh	alf of an organisation				
Name of organisation					
Number of people whose views are represented by this submission:					
How have you gathered there populate views?					
How have you gathered these people's views?					
Please let us know if you would like to make an oral submission. Dat	tes and time for this to be	confirmed.	Yes	No	
Disclaimer: all submissions [including name and contact details] are publicised and	d made available to elected men	nbers and the	public. Persor	al informatio	n will be
used for the administration of the consultation process. All information will be hel access and correct personal information.					
				and the second second second	
Section two - questions		2		al al	CALL NO
The Council has identified five options to resolve the damage to the option below:	Island Bay Seawall. Please	e indicate h	ow you feel	about each	l .
	Strongly				Strongly
	agree				disagree
Option 1		2	3	4	5
Option 2	1	2	3	4	5
Option 3	1	2	3	4	5

307

1

1

2

2

3

3

4

4

5

5

## Section two - questions (continued)

Do you have any feedback or comments on the five options that have been identified?


(\*please indicate which option you are referring to)

Do you have a preferred option and can you tell us more about why you chose your preferred option?

30)

What are the things that are important to you in making your decision?

Do you have any alternative ideas about how to manage long-term coastal hazards in the area of the Island Bay Esplanade between Brighton Street and the southern end of Shorland Park?



# Thank you for your comments. Please return this submission form by 10 November 2014.

2nd fold here 03 NOV 14 CARRIED BY NEW ZEALAND POST 610-13 FreePost Authority Number 2199 >>> GOT A QUESTION? **Absolutely Positively** Wellington City Council Me Heke Ki Pôneke FreePost Island Bay Seawall (COP001) Wellington City Council PO Box 2199 Wellington 6140

ζ

# **Island Bay Seawall: SUBMISSION FORM**

-----

Option 5

	THE CONTRACT OF A DESCRIPTION OF	and the second	and the second second	Sector Sector	A READER
Section one – your details					
We are keen to get your views on the options for the Island Bay seav	vall.				11 5 11
You can have your say by:					
<ul> <li>submitting online at Wellington.govt.nz</li> </ul>	<ul> <li>phoning us on 499 4</li> </ul>				
<ul> <li>emailing a submission to islandbayseawall@wcc.govt.nz</li> </ul>	Submissions close at 5p	m, Monday	10 Novemb	er 2014.	
<ul> <li>completing this form and posting it using the FreePost form at the back of this booklet</li> </ul>					
Enter your name and contact details					
Mr Mrs Ms Miss Dr					
First name*	ast name				
Jocelyn Street address*	Wilso	$\cap$			
8 Maybury Way Isla Phone/mobile Email	nd Bay				
* Mandatory fields					
am making a submission As an individual On behal	f of an organisation			i	
Name of organisation					
Number of people whose views are represented by this submission:					
How have you gathered these people's views?			2		
Ratio of people on the beau	ch to road	d 1 kg	otpa	th i	llers
is 500 to 1. ie one on the	he beach.	Other	- that	n Su	nny
Please let us know if you would like to make an oral submission. Date	es and time for this to be	confirmed.	Yes	No	D Pla
Disclaimer: all submissions [including name and contact details] are publicised and used for the administration of the consultation process. All information will be held access and correct personal information.	made available to elected me by Wellington City Council, W	hbers and the /akefield Street	public. Person t and submitte	al informations have the right	if will be ight to
Sueckens		2	- Martin	Color Ne	1919 T 27
Section two - questions			and the second	The second	10.000
The Council has identified five options to resolve the damage to the I option below:	sland Bay Seawall. Pleas	e indicate ho	ow you feel	about each	1
	Strongly agree				Strongly disagree
Option 1		2	3	4	5
Option 2	1	2	3	4	5
Option 3	1	2	3	4	5
Option 4	1	2	3	4	5

Do you have any other comments you would like to make?

308 The road is an artenial pute and essential. Far more people week the road & bothaths than use the beach. The weather in the weekends, Fattemoons

1st fold here - fasten here once folded



Thank you for your comments. Please return this submission form by 10 November 2014.

2nd fold here

FreePost Authority Number 2199

Absolutely Positively Wellington City Council Me Heke Ki Põneke

CARRIED BY NEW ZEALAND POST 610-13 >>> GOT A QUESTION? FIEGI

FreePost Island Bay Seawall (COP001) Wellington City Council PO Box 2199 Wellington 6140

# Island Bay Seawall: SUBMISSION FORM

Section one - your details		14/3		ST DIN ST	STALL ST
We are keen to get your views on the options for the Island Bay sea	wall.			1.1.1	
<ul><li>You can have your say by:</li><li>submitting online at Wellington.govt.nz</li></ul>	• phoning us on 499	4444.			
<ul> <li>emailing a submission to islandbayseawall@wcc.govt.nz</li> <li>completing this form and posting it using the FreePost form at the back of this booklet</li> </ul>	Submissions close at 5	om, Monda	y 10 Noven	ıber 2014.	
Enter your name and contact details					
Ravji Street address* 103 B Dgniell St Neutro Phone/mobile Email 0274403629 (9)jii * Mandatory fields	Last name SJCh wn (form SS Q hut f of an organisation	ally naïl	clydd · Con	2 St.)	
Number of people whose views are represented by this submission: How have you gathered these people's views?					
Please let us know if you would like to make an oral submission. Date Disclaimer: all submissions [including name and contact details] are publicised and used for the administration of the consultation process. All information will be held access and correct personal information. Section two – questions	made available to elected mer by Wellington City Council, W	nbers and the lakefield Stree	e public. Perso	nal information ters have the ri	n will be ght to
The Council has identified five options to resolve the damage to the la option below:	sland Bay Seawall. Please Strongly agree	e indicate h	iow you fee	l about each	Strongly disagree
Option 1		2	3	4	5
Option 2	1	2	3	4	3
Option 3	R	2	3	4	5
Option 4		2	3	(4)	5
Option 5	1	2	3	4	5

## Section two - questions (continued)

Do you have any feedback or comments on the five options that have been identified?

•

(\*please indicate which option you are referring to)

،

#### Section two - questions (continued)

Do you have a preferred option and can you tell us more about why you chose your preferred option?

What are the things that are important to you in making your decision?

Do you have any alternative ideas about how to manage long-term coastal hazards in the area of the Island Bay Esplanade between Brighton Street and the southern end of Shorland Park?

• • • •

ï

ų

		309
Do you have any other comments you would like to make?		
		l l
		E E E
		l l
	· · ·	i i
		i i i
1st fold h	here – fasten here once folded	; ;   
		1
		י 1 ז
	your comments. Please	1
return this submissio	on form by 10 November 2014.	i i i
		1
		1 1 1
		1 1 1
	2nd fold here	   
FreePost Authority Number 2199		1 1 1
Absolutely Positively Wellington City Council	CARRIED BY NEW ZEAL FICE	א עס כ
Me Heke Ki Pôneke	>>> GOT A QUESTION? VISIT WWW.NZPOST.CO.NZ/H	ELP ((
	··· •··	t t t
FreePost Island Bay Seawall (COPO01)		i i i
Wellington City Council PO Box 2199		
Wellington 6140		1 1 1 1
		ş ş

r

# Island Bay Seawall: SUBMISSION FORM

310

Section one - your details
We are keen to get your views on the options for the Island Bay seawall.
You can have your say by:
<ul> <li>submitting online at Wellington.govt.nz</li> <li>phoning us on 499 4444.</li> </ul>
emailing a submission to islandbayseawall@wcc.govt.nz     Submissions close at 5pm, Monday 10 November 2014.
<ul> <li>completing this form and posting it using the FreePost form at</li> </ul>
the back of this booklet
Enter your name and contact details
Mr Mrs Ms Miss Dr
First name* Last name
TERRYN NATOLI-ROGERS
Street address*
9 BURNHAM ST. PETONE
Phone/mobile Email
021 2531074, Terryn. Natoli > hotmail.com
* Mandatory fields
I am making a submission 📈 As an individual 🗌 On behalf of an organisation
Name of organisation
Number of people whose views are represented by this submission:
How have you gathered these people's views?
Please let us know if you would like to make an oral submission. Dates and time for this to be confirmed. 🗌 Yes 🗌 No
Disclaimer: all submissions [including name and contact details] are publicised and made available to elected members and the public. Personal information will be
used for the administration of the consultation process. All information will be held by Wellington City Council, Wakefield Street and submitters have the right to access and correct personal information.
Section two - questions
The Council has identified five options to resolve the damage to the Island Bay Seawall. Please indicate how you feel about each
option below:
Strongly Strongly disagree
Option 1 2 3 4 5
Option 2 1 2 3 4 5
Option 3 1 2 3 4 (5)
Option 4 1 2 3 4 5
Option 5 1 2 3 4 5

# Section two - questions (continued)

Do you have any feedback or comments on the five options that have been identified?

(\*please indicate which option you are referring to)

ŧ

# Section two – questions (continued)

Do you have a preferred option and can you tell us more about why you chose your preferred option?

What are the things that are important to you in making your decision?

Do you have any alternative ideas about how to manage long-term coastal hazards in the area of the Island Bay Esplanade between Brighton Street and the southern end of Shorland Park?

,

Do you have any other comments	you would like to make?			
		· 1	 	

1

# Thank you for your comments. Please return this submission form by 10 November 2014.

CARRIED BY NEW ZEALAND POST 610-13 FreePost Authority Number 2199 < << >>> GOT A QUESTION? FILE Absolutely Positively Wellington City Council Me Heke Ki Põneke FreePost Island Bay Seawall (COP001) Wellington City Council P0 Box 2199 Wellington 6140 1081 .

2nd fold here

# 311

#### Introduction

Thank you for making a submission on the Wellington City Council's Island Bay Seawall.

Consultation runs until 5.00pm Monday, 10 November 2014.

## Privacy Statement

All submissions (including name and contact details) are published and made available to elected members of the Council and the public. Personal information supplied will be used for the administration and reporting back to elected members of the Council and the public as part of the consultation process. All information collected will be held by Wellington City Council, 101 Wakefield Street, Wellington. Submitters have the right to access and correct personal information.

Submitter Details First Name: Barbara Last Name: Fill Street: 2 High St Suburb: Island Bay City: Country: PostCode: 6023 Daytime Phone: +6443837996 Mobile: +6443837996 eMail: barb.fill@xtra.co.nz		
Resident or Ratepayer: Ratepayer Resident Non-resident	sident ratepayer	Other
Which Community Board Area is your property in?	Sident Tatepayer	Other
Eastern     I do not own a property	Lambton	Northern
Not indicated     Onslow-Western	Outside Wellington	Southern
Wishes to be heard:		oodiioiii
<sup>©</sup> Yes		
<ul> <li>I do NOT wish to speak in support of my submiss fully considered.</li> <li>Correspondence to:</li> <li>Submitter</li> <li>Agent</li> <li>Both</li> </ul>	sion and ask that the following	submission be

Submission

The Council has identified five options to resolve the damage to the Island Bay Seawall. Please indicate how you feel about each option below:

Option 1: Status quo (click 'Option 1' to view aerial photo.)

Retain the seawall in its present alignment and rebuild the damaged section of the wall to meet the current building code specifications.

- Strongly agree
- Agree
- Neutral
- Disagree
- Strongly disagree

Option 2: Fix the wall and add sand to the beach (click 'Option 2' to view aerial photo.)

Fix the wall and provide a buffer by adding sand to the narrowest part of the beach where the wall is the most vulnerable to large waves and storm surge.

- Strongly agree
- Agree
- Neutral
- Disagree
- Strongly disagree

Option 3: Increase the size of the beach (click 'Option 3' to view aerial photo.)

Relocate the wall and road further inland to match the natural contour of the beach.

- Strongly agree
- Agree
- Neutral
- Disagree
- Strongly disagree

Option 4: Close part of The Esplanade and connect Shorland Park to the beach (*click 'Option 4' to view aerial photo.*)

Remove a section of seawall, close a part of the road and restore some coastal dunes - this option closes part of The Esplanade in front of Shorland Park.

- Strongly agree
- Agree
- Neutral
- Disagree
- Strongly disagree

Option 5: Close part of The Esplanade and the intersection between Reef Street and The Esplanade and connect the beach to Shorland Park (*click 'Option 5' to view aerial photo.*)

Remove a section of seawell, close some local roads and establish some coastal dune systems linking the beach with Shorland Park - this option closes part of The Esplanade and the Reef Street and The Esplanade intersection.

- Strongly agree
- Agree
- Neutral
- Disagree
- Strongly disagree

Do you have any feedback or comments on the five options that have been identified?

#### Island Bay Seawall from Fill, Barbara

(\*please indicate which option you are referring to)

#### Comments

Options 4 and 5 need to be explored further and involve a dune specialist to advise on which is the most sustainable option in the long term.

Do you have a preferred option and can you tell us more about why you chose your preferred option?

What are the things that are important to you in making your decision?

#### Comments

Reinstatement of the seawall in the current position is not a viable option. The whole project needs to be revisited in terms of the long term sustainability of the beach system from the western side of the beach taking into account the restored dune system to the eastern side of the beach past the surf club building which is a major structural impediment to the re-establishment of the dune at this end of the beach as is the seawall. These factors all need to be considered for the long term sustainability of the beach system as well as the roading networks.

Heavy vehicle traffic increase

#### Comments

Traffic Safety

Comments

Amenity Loss (Seawall/Esplanade)

#### Comments

The Island Bay beach has significant heritage values - social, cultural and ecological. The construction of the seawall and Esplanade while extant for a long time have undermined the ecological values of the beach and continue to be eroded. The sea wall has important amenity value to the local community as a gathering place. The promenade seawall experience can be re-established at the rear of a reconstructed dune, either using original pieces or a new structure.

Amenity Gain (Beach/Dune/Park)

#### Comments

There will be significant gains to the beach system being stabilised by appropriate plantings and controlled access ways as well as enhanced visitor experience of the beach and park through a natural and safer connection to a greatly improved beach with natural plantings rather than wind blown sand and concrete.

Do you have any alternative ideas about how to manage long-term costal hazards in the area of Island Bay Esplanade between Brighton Street and the southern end of Shorland Park?

#### Comments

Thought should be given to creating a back dune/wetland as part of this process. This is a lot of

#### Island Bay Seawall from Fill, Barbara

'waste land' in the current park and options of raising the stormwater outlets through the park should be considered.

Do you have any other comments you would like to make?

#### Comments

We believe that a planned retreat from 'pinch' areas such as the Island Bay Dune along the coast is essential to manage the long term effects of inundation that is being intensified by climate change.

**Attached Documents** 

File

No records to display.

# Island Bay Seawall: SUBMISSION FORM

Section one - your details					70
We are keen to get your views on the options for the Island Bay sea	awall.				
<ul> <li>You can have your say by:</li> <li>submitting online at Wellington.govt.nz</li> <li>emailing a submission to islandbayseawall@wcc.govt.nz</li> <li>completing this form and posting it using the FreePost form at the back of this booklet</li> </ul>	<ul> <li>phoning us on 499</li> <li>Submissions close at 5</li> </ul>		y 10 Novem	ber 2014.	
Enter your name and contact details					
Mr Mrs Ms Miss Dr   First name*   Darlene   Street address*   HD Derwent Street   Phone/mobile Email   Darlbit Addot   * Mandatory fields   I am making a submission   Name of organisation   Number of people whose views are represented by this submission: How have you gathered these people's views?	Last name Natoli 1sland Ba Nið Xtva · C Ilf of an organisation	iy 0. n	2		
Please let us know if you would like to make an oral submission. Date Disclaimer: all submissions [including name and contact details] are publicised and used for the administration of the consultation process. All information will be held access and correct personal information.	made available to elected mer	nbers and the	Public. Person e public. Person et and submitte	nal informatic	on will be
Section two - questions				The second second	1
The Council has identified five options to resolve the damage to the loption below:	Island Bay Seawall. Please Strongly agree	e indicate h	ow you feel	about each	n Strongly disagree
Option 1	(1)	2	3	4	5
Option 2	1	2	3	4	5
Option 3	1	2	3	4	5
Option 4	1	2	3	4	5
Ontion 5	1	2	2	1	th

### Section two - questions (continued)

Do you have any feedback or comments on the five options that have been identified?

(\*please indicate which option you are referring to)

Do you have a preferred option and can you tell us more about why you chose your preferred option?

What are the things that are important to you in making your decision?

Do you have any alternative ideas about how to manage long-term coastal hazards in the area of the Island Bay Esplanade between Brighton Street and the southern end of Shorland Park?

	31
Do you have any other comments you would like to make?	

## 1st fold here - fosten here once folded

# Thank you for your comments. Please return this submission form by 10 November 2014.

** ** ** ** ** ** ** ** ** ** ** ** **	2nd fold here	
	CARRIED BY NEW ZEALAND POST 610-13 03	NOV 14
FreePost Authority Number 2199 Absolutely Positively <b>Wellington</b> City Council Me Heke Ki Põneke	>>> GOT A QUESTION? VISIT WWW.NY SO. NZ-IE	
FreePost Island Bay Seawall (COPO01) Wellington City Council PO Box 2199 Wellington 6140		

¢

#### Introduction

Thank you for making a submission on the Wellington City Council's Island Bay Seawall.

Consultation runs until 5.00pm Monday, 10 November 2014.

### Privacy Statement

All submissions (including name and contact details) are published and made available to elected members of the Council and the public. Personal information supplied will be used for the administration and reporting back to elected members of the Council and the public as part of the consultation process. All information collected will be held by Wellington City Council, 101 Wakefield Street, Wellington. Submitters have the right to access and correct personal information.

Submitter Details First Name: Dan Last Name: Wilkins Street:45 High Stree Suburb:Island Bay City:Wellington Country:New Zeala PostCode: 6023 eMail: d.wilkinson Resident or Ratepa	eet Ind @tlc.ac.nz		
Ratepayer	-	dent ratepayer	Other
	Board Area is your property in?		
	I do not own a property	Lambton	Northern
Not indicated	Onslow-Western	Outside Wellington	Southern
Wishes to be heard	:		
Yes			
	speak in support of my submissio	n and ask that the following	submission be
fully considered.			
Correspondence to:			
Submitter			
C Agent			
Both			

Submission

The Council has identified five options to resolve the damage to the Island Bay Seawall. Please indicate how you feel about each option below:

Option 1: Status quo (click 'Option 1' to view aerial photo.)

Retain the seawall in its present alignment and rebuild the damaged section of the wall to meet the current building code specifications.

- Strongly agree
- Agree
- Neutral
- Disagree
- Strongly disagree

#### Island Bay Seawall from Wilkinson, Dan

Option 2: Fix the wall and add sand to the beach (click 'Option 2' to view aerial photo.)

- Strongly agree
- Agree
- Neutral
- Disagree
- Strongly disagree

Option 3: Increase the size of the beach (click 'Option 3' to view aerial photo.)

Relocate the wall and road further inland to match the natural contour of the beach.

- Strongly agree
- Agree
- Neutral
- Disagree
- Strongly disagree

Option 4: Close part of The Esplanade and connect Shorland Park to the beach (*click 'Option 4' to view aerial photo.*)

Remove a section of seawall, close a part of the road and restore some coastal dunes - this option closes part of The Esplanade in front of Shorland Park.

- Strongly agree
- Agree
- Neutral
- Disagree
- Strongly disagree

Option 5: Close part of The Esplanade and the intersection between Reef Street and The Esplanade and connect the beach to Shorland Park (*click 'Option 5' to view aerial photo.*)

Remove a section of seawell, close some local roads and establish some coastal dune systems linking the beach with Shorland Park - this option closes part of The Esplanade and the Reef Street and The Esplanade intersection.

- Strongly agree
- Agree
- Neutral
- Disagree
- Strongly disagree

Do you have any feedback or comments on the five options that have been identified?

(\*please indicate which option you are referring to)

# Isla

Bay Seawall from Wilkinson, Dan omments
o you have a preferred option and can you tell us more about why you chose your preferred
otion?
hat are the things that are important to you in making your decision?
omments
the flow of beach to park could make the whole area very usual friendly for young & old alike it bould be visually pleasing & free of hazards of cars going along the esplanade.
eavy vehicle traffic increase
omments
affic Safety
omments
menity Loss (Seawall/Esplanade)
omments
menity Gain (Beach/Dune/Park)
omments
o you have any alternative ideas about how to manage long-term costal hazards in the area of
and Bay Esplanade between Brighton Street and the southern end of Shorland Park?
omments
o you have any other comments you would like to make?
omments

## Comments

### Attached Documents

File No records to display.

#### Introduction

Thank you for making a submission on the Wellington City Council's Island Bay Seawall.

Consultation runs until 5.00pm Monday, 10 November 2014.

## Privacy Statement

All submissions (including name and contact details) are published and made available to elected members of the Council and the public. Personal information supplied will be used for the administration and reporting back to elected members of the Council and the public as part of the consultation process. All information collected will be held by Wellington City Council, 101 Wakefield Street, Wellington. Submitters have the right to access and correct personal information.

Submitter Details First Name: Reina Last Name: Solome Organisation: Te Ru On behalf of: Ngati	unanga o Toa Rangatira Inc		
Street:PO Box 503	55		
Suburb:			
City: <b>Porirua</b>			
Country: PostCode: <b>5240</b>			
Daytime Phone: 06	2376763		
Mobile: 0275472047			
eMail: reina.solom	on@ngatitoa.iwi.nz		
Resident or Ratepa	yer:		
Ratepayer	Resident Non-re	esident ratepayer	Other
	Board Area is your property in?		
Eastern	I do not own a property	Lambton	Northern
Not indicated	Onslow-Western	Outside Wellington	Southern
Wishes to be heard	:		
• Yes			
I do NOT wish to	speak in support of my submis	sion and ask that the following	submission be
fully considered.			
Correspondence to:	•		
C Submitter			
<ul> <li>Agent</li> </ul>			
Roth			

Both

Submission

The Council has identified five options to resolve the damage to the Island Bay Seawall. Please indicate how you feel about each option below:

# Option 1: Status quo (click 'Option 1' to view aerial photo.)

Retain the seawall in its present alignment and rebuild the damaged section of the wall to meet the current building code specifications.

- Strongly agree
- Agree
- Neutral

- Disagree
- Strongly disagree

Option 2: Fix the wall and add sand to the beach (*click 'Option 2' to view aerial photo.*)

Fix the wall and provide a buffer by adding sand to the narrowest part of the beach where the wall is the most vulnerable to large waves and storm surge.

- Strongly agree
- Agree
- Neutral
- Disagree
- Strongly disagree

Option 3: Increase the size of the beach (click 'Option 3' to view aerial photo.)

Relocate the wall and road further inland to match the natural contour of the beach.

- Strongly agree
- Agree
- Neutral
- Disagree
- Strongly disagree

**Option 4**: Close part of The Esplanade and connect Shorland Park to the beach (*click 'Option 4' to view aerial photo.*)

Remove a section of seawall, close a part of the road and restore some coastal dunes - this option closes part of The Esplanade in front of Shorland Park.

- Strongly agree
- Agree
- Neutral
- Disagree
- Strongly disagree

Option 5: Close part of The Esplanade and the intersection between Reef Street and The Esplanade and connect the beach to Shorland Park (*click 'Option 5' to view aerial photo.*)

Remove a section of seawell, close some local roads and establish some coastal dune systems linking the beach with Shorland Park - this option closes part of The Esplanade and the Reef Street and The Esplanade intersection.

- Strongly agree
- Agree
- Neutral
- Disagree
- Strongly disagree

(\*please indicate which option you are referring to)

#### Comments

A good range of options for consideration

Do you have a preferred option and can you tell us more about why you chose your preferred option?

What are the things that are important to you in making your decision?

#### Comments

Heavy vehicle traffic increase

Comments

Traffic Safety

#### Comments

Amenity Loss (Seawall/Esplanade)

Comments

Amenity Gain (Beach/Dune/Park)

#### Comments

Do you have any alternative ideas about how to manage long-term costal hazards in the area of Island Bay Esplanade between Brighton Street and the southern end of Shorland Park?

#### Comments

Do you have any other comments you would like to make?

#### Comments

Tena koe This submission is made by Te Runanga o Toa Rangatira (The Runanga), the mandated iwi organization for Ngati Toa Rangatira. The overall vision of the Runanga is to promote the mana of Ngati Toa Rangatira by enhancing the social, economic, educational, cultural and spiritual development of all whanau members, in an open and responsive manner, by enabling them opportunities to attain their full potential for the benefit of the lwi and the community. In pursuit of this vision, the Runanga's role includes defending and promoting our Treaty of Waitangi rights, protecting Ngati Toa's customary interests, and promoting the sustainable management of the environment within our tribal area. It is the view of Ngati Toa that every effort must be made to restore coastal systems and processes as much as possible. Circumstances such as the one that has arisen at the Island Bay Seawall provide rare opportunities for ecological restoration or

#### Island Bay Seawall from Solomon, Reina

enhancement in historically developed areas. Ngati Toa has Statutory Recognition over the coastal marine area at Island Bay and is supportive of environmental improvements that will benefit the marine environment. For these reasons we support options 4 or 5.

**Attached Documents** 

File

No records to display.

#### Introduction

Thank you for making a submission on the Wellington City Council's Island Bay Seawall.

Consultation runs until 5.00pm Monday, 10 November 2014.

### Privacy Statement

All submissions (including name and contact details) are published and made available to elected members of the Council and the public. Personal information supplied will be used for the administration and reporting back to elected members of the Council and the public as part of the consultation process. All information collected will be held by Wellington City Council, 101 Wakefield Street, Wellington. Submitters have the right to access and correct personal information.

Submitter Details First Name: yanos Last Name: fill-dryden Street: Suburb: City: Country: PostCode: 6023 Resident or Ratepayer:		
	dent ratepayer	Other
Which Community Board Area is your property in?		
Eastern I do not own a property	Lambton	Northern
Not indicated	Outside Wellington	Southern
Wishes to be heard:		
• Yes		
<ul> <li>I do NOT wish to speak in support of my submission fully considered.</li> <li>Correspondence to:</li> <li>Submitter</li> <li>Agent</li> <li>Both</li> </ul>	on and ask that the following	submission be

Submission

The Council has identified five options to resolve the damage to the Island Bay Seawall. Please indicate how you feel about each option below:

Option 1: Status quo (click 'Option 1' to view aerial photo.)

Retain the seawall in its present alignment and rebuild the damaged section of the wall to meet the current building code specifications.

- Strongly agree
- Agree
- Neutral
- Disagree
- Strongly disagree

Option 2: Fix the wall and add sand to the beach (click 'Option 2' to view aerial photo.)

- Strongly agree
- Agree
- Neutral
- Disagree
- Strongly disagree

Option 3: Increase the size of the beach (click 'Option 3' to view aerial photo.)

Relocate the wall and road further inland to match the natural contour of the beach.

- Strongly agree
- Agree
- Neutral
- Disagree
- Strongly disagree

**Option 4**: Close part of The Esplanade and connect Shorland Park to the beach (*click 'Option 4' to view aerial photo.*)

Remove a section of seawall, close a part of the road and restore some coastal dunes - this option closes part of The Esplanade in front of Shorland Park.

- Strongly agree
- G Agree
- Neutral
- Disagree
- Strongly disagree

Option 5: Close part of The Esplanade and the intersection between Reef Street and The Esplanade and connect the beach to Shorland Park (*click 'Option 5' to view aerial photo.*)

Remove a section of seawell, close some local roads and establish some coastal dune systems linking the beach with Shorland Park - this option closes part of The Esplanade and the Reef Street and The Esplanade intersection.

- Strongly agree
- Agree
- Neutral
- Disagree
- Strongly disagree

Do you have any feedback or comments on the five options that have been identified?

(\*please indicate which option you are referring to)

Comments

#### Island Bay Seawall from fill-dryden, yanos

Wellington Council will need to adopt the planned retreat strategy in the face of rising sea level if they are going to have any hope of continuing to provide affordable amenity. Options 4 & 5 should be seen as the first major step in a long term strategy of planned retreat.

Do you have a preferred option and can you tell us more about why you chose your preferred option?

What are the things that are important to you in making your decision?

#### Comments

Heavy vehicle traffic increase

#### Comments

Traffic Safety

Comments

Amenity Loss (Seawall/Esplanade)

Comments

Amenity Gain (Beach/Dune/Park)

#### Comments

Options 4&5 contain the biggest potential amenity gains by far; connecting the park directly to an improved beach will make a safer and more enjoyable recreation experience.

Do you have any alternative ideas about how to manage long-term costal hazards in the area of Island Bay Esplanade between Brighton Street and the southern end of Shorland Park?

#### Comments

Do you have any other comments you would like to make?

#### Comments

The options are very poorly presented, further illustrating that enginneers should not be left in charge to this type of work.

#### Attached Documents

File

No records to display.



### **Sharon Bennett**

From:	mloughnan@actrix.gen.nz
Sent:	Sunday, 9 November 2014 4:39 p.m.
То:	BUS: Policy Submission
Subject:	Island Bay Sea wall.

I vote for Option 3 of the proposal because my ancestors arrived in New Zealand in the late 1800s.

They were part of the Italian Community that fished from the boats anchored in the lee of the island.

The island reminded them of the island they left behind, the Island of Stromboli, off the coast of Italy. So, to me, and my family, it is part of our history, in New Zealand.

Wellington owes a lot to its early settlers and it would be a real shame if their heritage is lost.

Sincerely

Marie Barnao Loughnan

22 A Hall Street

Newtown

Wellington.

# 316

## **Sharon Bennett**

From:	mloughnan@actrix.gen.nz
Sent:	Sunday, 9 November 2014 4:52 p.m.
То:	BUS: Policy Submission
Subject:	Island Bay Sea bWall

I would like to vote for Option 3 of the proposal.

My ancestors arrived in New Zealand in the late 1800s. They came from a small island off the coast of Italy, Stromboli.

Island Bay reminded them of their homeland.

Fishing boats were anchored in the lee of the island at Island Bay.

Wellington became their chosen country, and Island Bay their place of residence. Wellington owes a great deal to its earliest settlers. It would be a real shame if the sea wall was not renewed as it is part of the heritage of Italians living in and around the suburb of Island Bay.

Please consider Option 3 as the best solution to the problem.

Sincerely.

Marie Barnao Loughnan

22 A Hall Street

Newtown

Wellington.

## Island Bay Seawall: SUBMISSION FORM

Section one - your details					
We are keen to get your views on the options for the Island Bay sea	wall.				
You can have your say by:					
<ul> <li>submitting online at Wellington.govt.nz</li> </ul>	• phoning us on 4	99 <b>44</b> 44.			
<ul> <li>emailing a submission to islandbayseawall@wcc.govt.nz</li> </ul>	Submissions close a	t 5pm, Monda	y 10 Noveml	ber 2014.	
<ul> <li>completing this form and posting it using the FreePost form at the back of this booklet</li> </ul>					
Enter your name and contact details					
Mr Mrs Ms Miss Dr		ana mpena ku na na mana (kapita biaka			
First name*	Last name				
GAVIN	PEAR	LOCK			
Street address*			······································		
12 REEF ST. ISLA	NA BAL	7			
Phone/metrice Email					
3838713					
* Mandatory fields					
I am making a submission 🗹 As an individual 🗌 On beha	lf of an organisation				]
Name of organisation	*****				
Number of people whose views are represented by this submission:					
Number of people whose news are represented by this submission:					
How have you gathered these people's views?					
Please let us know if you would like to make an oral submission. Date	es and time for this to	be confirmed.	🗹 Yes		)
Disclaimer: all submissions [including name and contact details] are publicised and	made available to elected	members and th	e oublic. Persor	al informatio	n will he
used for the administration of the consultation process. All information will be held access and correct personal information.					
Section two - questions					
			<u></u>		
The Council has identified five options to resolve the damage to the option below:	sland Bay Seawall. Pl	ease indicate h	iow you feel	about each	Ì
	Strongly agree				Strongly disagree
Option 1		2	3	4	5
Option 2	1	2	3	4	(5)
Option 3	1	2	3	4	5
Option 4	1	2	3	4	(5)
Option 5	1	2	3	4	Ś

#### Section two - questions (continued)

Do you have any feedback or comments on the five options that have been identified?

(\*please indicate which option you are referring to)

#### Section two - questions (continued)

Do you have a preferred option and can you tell us more about why you chose your preferred option?

What are the things that are important to you in making your decision?

Do you have any alternative ideas about how to manage long-term coastal hazards in the area of the Island Bay Esplanade between Brighton Street and the southern end of Shorland Park?

Do you have any othe	r comments you	would like to make?
----------------------	----------------	---------------------

1st fold here - fasten here once folded

# Thank you for your comments. Please return this submission form by 10 November 2014.

2nd fold here

FreePost Authority Number 2199

Absolutely Positively Wellington City Council Me Heke Ki Põneke

> FreePost Island Bay Seawall (COP001) Wellington City Council PO Box 2199 Wellington 6140



### 3**18**

#### **Sharon Bennett**

From:	Tony Corlett <ajames.corlett@gmail.com></ajames.corlett@gmail.com>
Sent:	Sunday, 9 November 2014 5:29 p.m.
То:	BUS: Policy Submission
Subject:	Submission for Island Bay Park / Seawall.

I would like to submit my **support** for **Option 4**.

This is with one important proviso: That the traffic / roading changes to achieve Option 4 do NOT, under any circumstances, involve putting TRAFFIC LIGHTS anywhere in Island Bay. (If traffic lights are deemed "necessary", I would prefer the status quo, i.e. Option 1.)

I believe Option 4 offers the greatest improvement for the park and seashore area, balanced against a reasonable alternative traffic route to the current one.

I do not believe that the fact that the seawall has been there for approximately a century is an argument to retain the status quo. It was built at a time of very little vehicular traffic, and very different attitudes to parks and natural, or semi-natural reserves.

Thank you.

Tony Corlett 36A Freeling Street, Island Bay, WELLINGTON. Ph: 0211-922-151

## Island Bay Seawall: SUBMISSION FORM

We are keen to get your views on the options for the Island Bay seawall.   You can have your say by:   • submitting online at Wellington.govt.nz   • emailing a submission to Islandbayseawal@wcc.govt.nz   • completing this form and posting it using the FreePost form at the back of this booket   Image: Street your name and contact details   Image: Street your you	Section one - your details					
<ul> <li>submitting online at Wellington.govt.nz</li> <li>emailing a submission to islandbayseawall@vcc.govt.nz</li> <li>submissions close at 5pm, Monday 10 November 2014.</li> </ul> Submissions close at 5pm, Monday 10 November 2014. Submission close at 5pm, Monday 10 November 2014. Number of organisation close at 10 november 2014. Number of people whose views are represented by this submission. Declaimer all s	We are keen to get your views on the options for the Island Bay sea	wall.				
emailing a submission to Islandayseavall@wcc.govt.nz Submissions close at Spm, Monday 10 November 2014. completing this form and posting it using the FreePost form at the back of this booklet   Image: the back of this booklet   Enter your name and contact details   Image: the back of this booklet   Enter your name and contact details   Image: the back of this booklet Enter your name and contact details   Image: the back of this booklet   Enter your name and contact details   Image: the back of this booklet Enter your name and contact details   Image: the back of this booklet   Enter your name and contact details   Image: the back of this booklet   Enter your name and contact details   Image: the back of this booklet   Enter your name and contact details   Image: the back of this booklet   Enter your name and contact details   Image: the back of this booklet   Submission: Image: the back of the back back of the back of the back of the	You can have your say by:					
emailing a submission to islandbayseawall@wcc.govt.nz     submissions close at Spm, Monday 10 November 2014.     completing this form and posting it using the FreePost form at     the back of this booktet   Enter your name and contact details     Last name     Number of people whose views are represented by this submission. Dates and time for this to be confirmed.	<ul> <li>submitting online at Wellington.govt.nz</li> </ul>	<ul> <li>phoning us on 499</li> </ul>	4444.			
completing this form and posting it using the FreePost form at the back of this booklet <b>Enter your name and contact details</b> Mr   Mr Mrs   Mrs Ms   Mrs Ms <td><ul> <li>emailing a submission to islandbayseawall@wcc.govt.nz</li> </ul></td> <td></td> <td></td> <td>ay 10 Novemi</td> <td>per 2014.</td> <td></td>	<ul> <li>emailing a submission to islandbayseawall@wcc.govt.nz</li> </ul>			ay 10 Novemi	per 2014.	
Enter your name and contact details   Mr   Mrs   Mrs <td><ul> <li>completing this form and posting it using the FreePost form at</li> </ul></td> <td></td> <td></td> <td></td> <td></td> <td></td>	<ul> <li>completing this form and posting it using the FreePost form at</li> </ul>					
Mr       Mrs       Mrs       Mrs       Dr         First name*       Last name         Lessley       BAILEY         Street address*       ISI       Eden St, Island Bay, Wellington         Phone/mobile       Email         934<5936	the back of this booklet					
First name*       Last name         Lessley       BAILEY         Street address*       I31         I31       Eden 5t, Island Bay, Wellington         Phone/mobile       Email         934       \$936         * Mindstory fields         I am making a submission       As an individual         On behalf of an organisation         Number of people whose views are represented by this submission:         How have you gathered these people's views?         Please let us know if you would like to make an oral submission. Dates and time for this to be confirmed.       Yes         Please let us know if you would like to make an oral submission. Dates and time for this to be confirmed.       Yes         Strongly       Strongly         agree       Strongly         Gption 1       (1)       2       3       4       5         Option 2       1       2       3       4       (5)	Enter your name and contact details					
Lesley BAILEY   Street address* 131   Eden St, Island Bay, Wellington   Phone/mobile   Email   934   934   934   5936   * Mandatory fields Iam making a submission If As an individual On behalf of an organisation Number of people whose views are represented by this submission: How have you gathered these people's views? Please let us know if you would like to make an oral submission. Dates and time for this to be confirmed. Yes No Disclaimer: all submissions (including name and contact details) are publicised and made available to elected members and the public. Personal information will be used for the administration process. All Information will be held by Wellington City Council, Wakefield Street and submitters have the right to access and correct genomal information. Section two - questions The Council has identified five options to resolve the damage to the Island Bay Seawall. Please indicate how you feel about each option below: Strongly agree Option 1 1 2 3 4 5 Option 2 1 2 3 4 5	Mr Mrs Ms Miss Dr					
Street address*   131   Eden 5t, 15122 Bary, Wellington   Phone/mobile Email   934   934   5934   * Mandatory fields   I am making a submission   I' As an individual   On behalf of an organisation   Name of organisation   Name of organisation   Number of people whose views are represented by this submission:   How have you gathered these people's views?   Please let us know if you would like to make an oral submission. Dates and time for this to be confirmed.   Ves   Please let us know if you would like to make an oral submission. Dates and time for this to be confirmed.   Ves   Please let us know if you would like to make an oral submission. Dates and time for this to be confirmed.   Ves   Please let us know if you would like to make an oral submission. Dates and time for this to be confirmed.   Ves   Please let us know if you would like to make an oral submission. Dates and time for this to be confirmed.   Ves   Please let us know if you would like to make an oral submission. Dates and time for this to be confirmed.   Ves   Please let us know if you would like to make an oral submission. Dates and time for this to be confirmed.   Ves   Please let us know if you would like to make an oral submission. Dates and time for this to be confirmed.   Ves   Please let us know if you would like to make an oral submission. Dates and time for this to be confirmed.   Ves   Ploton the admistration process. All information will be held by Wellingto	First name*	Last name				
Street address*   131   Eden 5t, 15122 Bary, Wellington   Phone/mobile Email   934   934   5934   * Mandatory fields   I am making a submission   I' As an individual   On behalf of an organisation   Name of organisation   Name of organisation   Number of people whose views are represented by this submission:   How have you gathered these people's views?   Please let us know if you would like to make an oral submission. Dates and time for this to be confirmed.   Ves   Please let us know if you would like to make an oral submission. Dates and time for this to be confirmed.   Ves   Please let us know if you would like to make an oral submission. Dates and time for this to be confirmed.   Ves   Please let us know if you would like to make an oral submission. Dates and time for this to be confirmed.   Ves   Please let us know if you would like to make an oral submission. Dates and time for this to be confirmed.   Ves   Please let us know if you would like to make an oral submission. Dates and time for this to be confirmed.   Ves   Please let us know if you would like to make an oral submission. Dates and time for this to be confirmed.   Ves   Please let us know if you would like to make an oral submission. Dates and time for this to be confirmed.   Ves   Please let us know if you would like to make an oral submission. Dates and time for this to be confirmed.   Ves   Ploton the admistration process. All information will be held by Wellingto	Lesley	BAILEY				
Phone/mobile Email   934 5936   * Mandatory fields I am making a submission  As an individual On behalf of an organisation Name of organisation Number of people whose views are represented by this submission: How have you gathered these people's views? Please let us know if you would like to make an oral submission. Dates and time for this to be confirmed. Yes No Disclaimer: all submissions [including name and contact details] are publicised and made available to elected members and the public. Personal information will be used for the dation process. All information will be held by Weilington City Council, Wakefield Street and submitters have the right to access and correct personal information. Section two - questions The Council has identified five options to resolve the damage to the Island Bay Seawall. Please indicate how you feel about each option below: Strongly agree Option 1 1 2 3 4 5 Option 1 1 2 3 4 5						
934 5936         * Mandatory fields         I am making a submission       As an individual       On behalf of an organisation         Name of organisation         Number of people whose views are represented by this submission:       Image: Comparison of the submission of the consultation process. All information will be held by Wellington City Council, Wakefield Street and submitters have the right to access and correct personal information.         Section two - questions         The Council has identified five options to resolve the damage to the Island Bay Seawall. Please indicate how you feel about each option below:         Strongly agree       Strongly agree         Option 1       (1)       2       3       4       5         Option 2       1       2       3       4       5	131 Eden St, Island	Bay, We,	11.ng-	ton		
* Mandatory fields         I am making a submission       As an individual       On behalf of an organisation         Name of organisation						
I am making a submission As an individual On behalf of an organisation     Name of organisation     Number of people whose views are represented by this submission:   How have you gathered these people's views?    Please let us know if you would like to make an oral submission. Dates and time for this to be confirmed.    Please let us know if you would like to make an oral submission. Dates and time for this to be confirmed.    Please let us know if you would like to make an oral submission. Dates and time for this to be confirmed.    Please let us know if you would like to make an oral submission. Dates and time for this to be confirmed.    Please let us know if you would like to make an oral submission. Dates and time for this to be confirmed.    Please let us know if you would like to make an oral submission. Dates and time for this to be confirmed.    Please let us know if you would like to make an oral submission. Dates and time for this to be confirmed.    Please let us know if you would like to make an oral submission. Dates and time for this to be confirmed.    Please let us know if you would like to make an oral submission. Dates and time for this to be confirmed.    Please let us know if you would like to make an oral submission. Disclammer: all submissions fincluding name and contact details) are publicided and made available to elected members and the public. Personal information will be used for the administration of the consultation process. All information will be held by Wellington City Council, Wakefield Street and submitters have the right to access and correct personal information.    Section two - questions     The Council has identified five options to resolve the damage t	934 5936					
Name of organisation   Number of people whose views are represented by this submission:   How have you gathered these people's views?   Please let us know if you would like to make an oral submission. Dates and time for this to be confirmed.   Yes   Please let us know if you would like to make an oral submission. Dates and time for this to be confirmed.   Yes   Disclaimer: all submissions [including name and contact details] are publicised and made available to elected members and the public. Personal information will be used for the administration or process. All information will be held by Wellington City Council, Wakefield Street and submitters have the right to access and correct personal information.   Section two - questions   The Council has identified five options to resolve the damage to the Island Bay Seawall. Please indicate how you feel about each option below:   Strongly agree   Option 1   1   2   3   4   5	,					
Number of people whose views are represented by this submission:         How have you gathered these people's views?         Please let us know if you would like to make an oral submission. Dates and time for this to be confirmed.       Yes       ✓ No         Disclaimer: all submissions [including name and contact details] are publicised and made available to elected members and the public. Personal information will be used for the administration of the consultation process. All information will be held by Wellington City Council, Wakefield Street and submitters have the right to access and correct personal information.         Section two - questions       The Council has identified five options to resolve the damage to the Island Bay Seawall. Please indicate how you feel about each option below:         Strongly agree       Strongly disagree         Option 1       2       3       4       5         Option 2       1       2       3       4       5	I am making a submission 🛛 🖉 As an individual 🗌 On beha	lf of an organisation				
Number of people whose views are represented by this submission:         How have you gathered these people's views?         Please let us know if you would like to make an oral submission. Dates and time for this to be confirmed.       Yes       ✓ No         Disclaimer: all submissions [including name and contact details] are publicised and made available to elected members and the public. Personal information will be used for the administration of the consultation process. All information will be held by Wellington City Council, Wakefield Street and submitters have the right to access and correct personal information.         Section two - questions       The Council has identified five options to resolve the damage to the Island Bay Seawall. Please indicate how you feel about each option below:         Strongly agree       Strongly disagree         Option 1       2       3       4       5         Option 2       1       2       3       4       5	Name of organisation					
How have you gathered these people's views?         Please let us know if you would like to make an oral submission. Dates and time for this to be confirmed.       Yes       No         Disclaimer: all submissions [including name and contact details] are publicised and made available to elected members and the public. Personal information will be used for the administration of the consultation process. All information will be held by Wellington City Council, Wakefield Street and submitters have the right to access and correct personal information.         Section two - questions       The Council has identified five options to resolve the damage to the Island Bay Seawall. Please indicate how you feel about each option below:         Strongly agree       Strongly agree         Option 1       1       2       3       4       5         Option 2       1       2       3       4       5						
Please let us know if you would like to make an oral submission. Dates and time for this to be confirmed.       Yes       Yes         Disclaimer: all submissions [including name and contact details] are publicised and made available to elected members and the public. Personal information will be used for the administration of the consultation process. All information will be held by Wellington City Council, Wakefield Street and submitters have the right to access and correct personal information.         Section two - questions       The Council has identified five options to resolve the damage to the Island Bay Seawall. Please indicate how you feel about each option below:         Strongly agree       Strongly agree         Option 1       1       2       3       4       5         Option 2       1       2       3       4       5	Number of people whose views are represented by this submission:					
Please let us know if you would like to make an oral submission. Dates and time for this to be confirmed.       Yes       Yes         Disclaimer: all submissions [including name and contact details] are publicised and made available to elected members and the public. Personal information will be used for the administration of the consultation process. All information will be held by Wellington City Council, Wakefield Street and submitters have the right to access and correct personal information.         Section two - questions       The Council has identified five options to resolve the damage to the Island Bay Seawall. Please indicate how you feel about each option below:         Strongly agree       Strongly agree         Option 1       1       2       3       4       5         Option 2       1       2       3       4       5	How have you gathered there are also it with a					
Disclaimer: all submissions [including name and contact details] are publicised and made available to elected members and the public. Personal information will be used for the administration of the consultation process. All information will be held by Wellington City Council, Wakefield Street and submitters have the right to access and correct personal information.         Section two - questions	now have you gathered these people's views?					
Disclaimer: all submissions [including name and contact details] are publicised and made available to elected members and the public. Personal information will be used for the administration of the consultation process. All information will be held by Wellington City Council, Wakefield Street and submitters have the right to access and correct personal information.         Section two - questions						
Disclaimer: all submissions [including name and contact details] are publicised and made available to elected members and the public. Personal information will be used for the administration of the consultation process. All information will be held by Wellington City Council, Wakefield Street and submitters have the right to access and correct personal information.         Section two - questions						
Disclaimer: all submissions [including name and contact details] are publicised and made available to elected members and the public. Personal information will be used for the administration of the consultation process. All information will be held by Wellington City Council, Wakefield Street and submitters have the right to access and correct personal information.         Section two - questions						
used for the administration of the consultation process. All information will be held by Wellington City Council, Wakefield Street and submitters have the right to access and correct personal information.         Section two - questions         The Council has identified five options to resolve the damage to the Island Bay Seawall. Please indicate how you feel about each option below:         Strongly agree         Option 1       2       3       4       5         Option 2       1       2       3       4       5	Please let us know if you would like to make an oral submission. Date	es and time for this to be	confirmed	. 🗌 Yes	1 No	D
used for the administration of the consultation process. All information will be held by Wellington City Council, Wakefield Street and submitters have the right to access and correct personal information.         Section two - questions         The Council has identified five options to resolve the damage to the Island Bay Seawall. Please indicate how you feel about each option below:         Strongly agree         Option 1       2       3       4       5         Option 2       1       2       3       4       5	Disclaimer: all submissions [including name and contact details] are publicised and	made available to elected men	nbers and th	e public. Person	al informatic	on will be
Strongly agree       Strongly disagree         Option 1       2       3       4       5         Option 1       2       3       4       5         Option 1       2       3       4       5         Option 2       1       2       3       4       5	used for the administration of the consultation process. All information will be held	by Wellington City Council, W	akefield Stre	et and submitte	rs have the r	ight to
Strongly agree       Strongly disagree         Option 1       2       3       4       5         Option 1       2       3       4       5         Option 1       2       3       4       5         Option 2       1       2       3       4       5						a formation of the second s
option below:Strongly agreeStrongly disagreeOption 112345Option 212345	Section two – questions					
Strongly agreeStrongly disagreeOption 112345Option 212345		sland Bay Seawall. Please	indicate h	now you feel a	about each	1
agree         disagree           Option 1         1         2         3         4         5           Option 2         1         2         3         4         5		Strongly				<b>C</b> 1 <b>1</b>
Option 2     1     2     3     4     5						
	Option 1		2	3	4	5
	Option 2	1	2	3	4	(5)
Option 3 1 2 (3) 4 5	Option 3	1	2	(3)	4	5
Option 4 1 2 3 4 5	Option 4	1	2	~	4	(5)
Option 5 1 2 3 4 5	Option 5	1				~

Do you have any feedback or comments on the five options that have been identified?

(\*please indicate which option you are referring to)

Option 1 (rebuilding, strengthening and maintaining the sea wall in its present position) is the simplest and least expensive choice. Tonkin + Taylor in their report to Council (May 2014) suggest whe wall should be rebuilt half a metre higher to cope with projected sea level rise to 2065. Option 2 (rebuilding the seawall and adding sand to the beach) given the power of the sea, would require condent meintenance and sand replenishment. This may deprive some other area of a stable sand system. People in the north of the South Island, I remember, were not happy that local sand was send to wellington to construct Oriental Bay beach. Option 3 (relocating wall and road, and enlarging the beach) adds considerable expense to Option I for very little gain. 4 would involve a lov more demolition and rebuilding. Options 4 and 5 (creating coastal sand dunes in place of the Esplanade and removing (5) or partially removing and re-aligneng the sea wall (4) would be very expensive. Tonkin & Taylor do not give costs for re- Rligning roads but they would be substantial. The proposed atternative trafic rowles would also be inconvenient, I walk on the south coast offen and know that traffic usage is ligh on the Esplanade and many vehicles, especially on week days, are large trucks. Lower perwent Street (Options 44 5) and Trent Street (Options) are narrow. Vehicles would be Varialine with turning bases at the end of the Parade in both options. 1108 (continued on secarate shept

Do you have a preferred option and can you tell us more about why you chose your preferred option?

What are the things that are important to you in making your decision?

1 prefer Option 1. Who wants a sand dune when they have had an Esplanade. Would you Yurn Oriental Parade of Wellington Waterfront into a sand dune? The Esplanade at Island Bay gets much the same use and provides much the same shipyment to local people what whey do. I have walked Frequently on the south coast for years. Now that I have arthritis (but my doctor thinks Ishould keep walking) I find it difficult and painful to walk on surfaces which are sandy, uneven or sloping. I have much appreciated the wide, flax, paved footpath of the Esplanade, and also the Neritage sea wall, which keeps sand off the footpath effectively and gives me something to lean on. This wall has successfully curbed sand blrift, wind and sea surge for 75 years, and had it been adequately maintained continued to do would have

319

Do you have any alternative ideas about how to manage long-term coastal hazards in the area of the Island Bay Esplanade between Brighton Street and the southern end of Shorland Park?

Tonkin and Taylor suggest, based on Wstorical pholographs, "low, hummicky dunes RL3.5 to 5.5 mg in height". The minimum here is no higher whan the current sea wall. IF, as current reportage suggests, climate change is running ahead of IPCC torecasts, the proposed sand dunes might be over-topped by sea surges in 2065 and beyond. Houses in Keef and Trand Streets might be threadened and roads night need ve engineering in 50-100 years' time. We don't know at this point what will happen. It would make sense to cloose the least expensive but adequale option 1 NOW, and keep a watching brief on sea level rise, (continued overleaf ....

31

Do you have any other comments you would like to make?

(continued from previous page): with a view to making much bigger change in 50-100 years' time, if necessary.

1st fold here - fasten here once folded

# Thank you for your comments. Please return this submission form by 10 November 2014.

2nd fold here CARRIED BY NEW ZEALAND POST 610-13 FreePost Authority Number 2199 >>> GOT A QUESTION? V Absolutely Positively Wellington City Council Me Heke Ki Põneke

1110

FreePost Island Bay Seawall (COP001) Wellington City Council PO Box 2199 Wellington 6140

(Options 4 and 5 continued):

- 4

The other major problem with Options 4 and 5 is sand. Tonkin and Taylor propose building sand dunes with costly imported sand. This is environmentally questionable (see Option 2), Sand dunes may be fine in a natural setting where there is room for roll-over, but Island Bay is a highly modified, residential suburb. It is also subject to strong winds. Putting a sand dune in the modelle of Island Bay is not sensible. As is obvious in Lyall Bay and the part of Island Bay Esplanade where the sea wall has been replaced by a chicken-wire fence, sand-drift is an endrmous problem. A substantial parrier wall along Reef Street would be necessary to prevent gardens and roadways in Reet and Trent Streets being covered in sand. Itny paths in the sand dures or gateways in the wall would become conducts for sand. Sand dunes would vhus become a barrier, nov a link, between Shorland Park and the sea. When I was a child sand-dunes were fun. you ran and jumped on vhem. Now vhey are fonced of and have signs velling you vo 'Stay OF'. Finovher piece of public space would be vaken from public use.

 $\sum_{i=1}^{n} \left( \frac{1}{2} + \frac{1}{2} +$ 

## Island Bay Seawall: SUBMISSION FORM

ş

320

Section one - your details			
We are keen to get your views on the options for the Is	and Bay seawall.		
You can have your say by:			
<ul> <li>submitting online at Wellington.govt.nz</li> </ul>	• phoning us on 499 4444.		
<ul> <li>emailing a submission to islandbayseawall@wcc.gov</li> </ul>	.nz Submissions close at 5pm, Monday 10 November 2014.		
<ul> <li>completing this form and posting it using the FreePo the back of this booklet</li> </ul>	st form at		
Enter your name and contact details			
Mr Mrs Ms Miss	Dr		
First name*	Last name		
Murray	Shearer		
Street address" /// Volgor ST	4		
Phone/mobile Em	ail		
0274483669	jawge shearer@ gmail.com		
• Mandatory fields			
I am making a submission 🔄 As an individual 🗌	On behalf of an organisation		
Name of organisation			
Number of people whose views are represented by this s	Jbmission:		
How have you gathered these people's views?			
Planet between the second s			
Please let us know if you would like to make an oral subn			
Disclaimer: all submissions [including name and contact details] are used for the administration of the consultation process. All informati access and correct personal information.	ublicised and made available to elected members and the public. Personal information n will be held by Wellington City Council, Wakefield Street and submitters have the ric	will be ht to	
Section two - questions			
The Council has identified five options to resolve the dam option below:	age to the Island Bay Seawall. Please indicate how you feel about each		
	Strongly	Strongly	
	agree	disagree	
Option 1	1 2 3 4	(5)	
Option 2	1 2 3 4	(5)	
Option 3		5	
Option 4	1 2 3 4	5	
Option 5	1 2 3 4	5	

#### Section two - questions (continued)

Do you have any feedback or comments on the five options that have been identified?

٠

e

, **•** 

(\*please indicate which option you are referring to)

,

#### Section two - questions (continued)

Do you have a preferred option and can you tell us more about why you chose your preferred option?

What are the things that are important to you in making your decision?

Do you have any alternative ideas about how to manage long-term coastal hazards in the area of the Island Bay Esplanade between Brighton Street and the southern end of Shorland Park?

.

,

Do you have any other	comments you w	ould like to make?
-----------------------	----------------	--------------------

1st fold here - fasten here once folded

# Thank you for your comments. Please return this submission form by 10 November 2014.

2nd fold here

FreePost Authority Number 2199

Absolutely Positively Wellington City Council Me Heke Ki Pôneke CARRIED BY NEW ZEALAND POST Free >>> GOT A QUESTION? VISIT WWW. CO. N. A. אין עכ גער עכ גער גער

FreePost Island Bay Seawall (COP001) Wellington City Council PO Box 2199 Wellington 6140

#### **Sharon Bennett**

From:	Graeme Crawley < Graeme.Crawley@vuv
Sent:	Sunday, 9 November 2014 9:21 p.m.
То:	BUS: Policy Submission
Subject:	Seawall submission
-	

To Whom It May Concern,

Re the seawall options.

Just get on with it and fix the seawall,: I think option 3 is the one most of the locals I have discussed this with prefer, as I do. I don't believe anybody doesn't think that this is about saving money by not fixing the seawall so it can be spent on buggering up the roading system through Island Bay, regardless of what happens with the cycle lane.

w.ac.nz>

The Council needs to face the reality that the only reason there is a Shoreland Park is because the existing seawall and road protect it from dune encroachment, and the Council's engineers need to stand up and be honest about it instead of fudging the issue because the Council is trying to dissuade the residents from choosing the repair option.

At the last public meeting I asked the question "If the seawall is not repaired, how long before Shoreland Park is eaten by the sand dunes?". The Council representative that answered this gave a very dubious answer that reflected the lack of science Council brought to this meeting. He said that, yes, sand dunes do advance, but over time they often return to original location. This is a very spurious answer, as if the sea level does indeed rise to the level the Council documentation presented at the meeting, then the Council living in fantasy land if it thinks the dunes are going to remain neatly along the water's edge. When the sand eventually fills the amphitheatre around the Rotunda it is never going to leave, and the Shoreland Park will be ruined for everybody.

I also find the Council's claims of the engineering problems in re-establishing the seawall difficult to accept: the existing seawall is nearly 100 years old, and I bet the engineers at the time saw it as merely a challenge to be overcome. Is the problem that the Council doesn't have enough competent engineers to address the issue? The Council should take the advice of the old established seaside families in the area over what seems to be the theoretical assumptions of what sounded to my ear to be an American accented engineer, who failed to adequately answer my question, any day of the week.

I also have concerns about what will happen in the dunes if they are allowed to roam freely across the Park. One particularly fluffy-brained female letter writer opined in the Wellingtonian recently that "nature had determined that children should have a park that runs to the water's edge". Well, nature is going to be perfectly comfortable to claim any children from the water's edge, especially if we can expect stronger storm/tidal surges in times to come. How long before the first. unattended 4year old wanders down to the water and is taken be the sea: then there will be "Hell" about why wasn't the park fenced off!

Also, the demographic in Island Bay has changed dramatically in the 30years I have lived in the area: Island Bay has become something of a baby farm as young breading couples displace the retired folk who were the dominant householders in my area. In a few years there is going to be a massive upsurge in the teenage population. Given a bunch of sand dunes to play in, there will be all sorts of nefarious activities going on, from drinking parties, the consequence being sand littered with broken glass and the subsequent injuries, to assaults, and the eventual lurking paedophile/flasher/deviant that sand dunes in an urban environment inevitably seem to attract. If this is the future the Council is happy to visit in Island Bay, then go ahead and let the dunes consume the park, but the Council will be entirely responsible for the outcome!

I would be willing and happy to put a \$100 wager against the council, to be placed in a trust account earing interest, payable in 25yrs time to a mutually agreed charity, that my predictions will come to be should an option that involves not fixing/replacing the seawall be the final choice.

Respectfully yours,

Graeme Crawley, 75 Tiber Street, Island Bay

### **Island Bay Seawall: SUBMISSION FORM**

-

Section one - your details		Alexandra San			
We are keen to get your views on the options for the Island Bay s	eawall.		per ser oper	4	No. No
You can have your say by:					
<ul> <li>submitting online at Wellington.govt.nz</li> </ul>	<ul> <li>phoning us on 499 4</li> </ul>	444.			
<ul> <li>emailing a submission to islandbayseawall@wcc.govt.nz</li> </ul>	Submissions close at 5p	m, Monday	y 10 Novemb	er 2014.	
<ul> <li>completing this form and posting it using the FreePost form at</li> </ul>	t				
the back of this booklet					
Enter your name and contact details					
Mrs Ms Miss Dr					
First name*	Last name				
Robert	Navalou	olo			
Street address*					
Il Milne Phone/mobile Email					
Phone/mobile Email	~				
02102594994 robe	rtSarah G	Xtr	ζ		
* Mandatory fields					
I am making a submission 👘 🖌 As an individual 📃 On be	half of an organisation				
Name of organisation					
	0				
Number of people whose views are represented by this submissio	n:				
How have you gathered these people's views?					
	ti				
By discussing the various	0011025.				
*					
Please let us know if you would like to make an oral submission.	Dates and time for this to be	confirmed.	Yes	No	
Disclaimer: all submissions [including name and contact details] are publicised used for the administration of the consultation process. All information will be	and made available to elected mer	nbers and the	e public. Person	al informatio	n will be
used for the administration of the consultation process. All information will be access and correct personal information.	neta by weitington city councit, w	akeneta Stre	et and submitte	is have the h	9110 00
Section two - questions		The alter			
	La La d Day Converte Diogo	, indicato k	now you fool	about oach	
The Council has identified five options to resolve the damage to to option below:	ne island bay Seawall, Please	e mulcate l	iow you reet	about each	
	Strongly				Strongly
	agree				disagree
Option 1	(1)	2	3	4	5
Option 2	1	(2)	3	4	5
Option 3	1	2	(3)	4	5
Option 4	1	2	3	4	5
Option 5	1	2	3	4	(5)

Do you have any other comments you would like to make?

4 & 5 unnessesorily increase the size Options 04 the beach, & stops the simplicity of large amounts of traffic going following the road (Esplanade) Diversion de trattic past Milne Tee ingreases trattic post an already dangerous road entrance (intersection, Care already drive too fact past this road.

1st fold here - fasten here once folded

Thank you for your comments. Please return this submission form by 10 November 2014.

2nd fold here

FreePost Authority Number 2199

Absolutely Positively Wellington City Council Me Heke Ki Põneke CARRIED BY NEW ZEALAND POST 610-13 03 NOV 14

FreePost Island Bay Seawall (COPO01) Wellington City Council PO Box 2199 Wellington 6140



#### **Sharon Bennett**

From:	Mike Frew <mj.frew@gmail.com></mj.frew@gmail.com>
Sent:	Sunday, 9 November 2014 9:54 p.m.
То:	BUS: Policy Submission
Cc:	Dan Neely
Subject:	Submission of 142 petitioners advocating against re-establishing the wall
Attachments:	Island Bay seawall petition at change.org 20141109.xlsx
Follow Up Flag:	Follow up
Flag Status:	Flagged

Hi there

--

Please find attached a list of signatories to <u>a petition I have established on change.org</u>.

The petition is titled:

"Create a more Family Friendly Island Bay by re-establishing the dune system, removing a section of the damaged seawall, and closing a part of The Esplanade"

The detail can be found at the URL hyperlinked above.

I and some other individuals will also make individual submissions.

Many thanks for the opportunity to have our say.

Mike Frew Mobile: +64 27 610 9969 Skype: mike.frew Gavin Mouldey **Trent Fulcher** Jo Horrocks Amelia Smith Kirk Archibald Paul Cording **Mike Frew** cushla jamieson Matt Walker Eva Neely Patrick Filoche Steve Unwin Jim Tapp **Daniel Neely** Pam Micklewright Wendy Bown **Kerry Daniel** Ben Western Linda Soeberg **Kirsten Podmore** Susan Carson **Charlotte Weston Erin Coull-Roberts** Idris Unwin deanna brosnan Emma Thorp **Bridie Thompson** Tamar Mckewen Jack Taylor-Clemett Natasha Walczak **Trish Brosnan Helen Baggaley** Jayne Fox Lacey Blass Kathleen Kerr Jaya Gibson Jayne Mason Jess Glen Melissa Mckenzie Nicky Hill **Rona Carroll** zoe hainge **RRM Samaeli Richard Carroll** jono Regan Jon-Paul Smith Olivia Doonan Brenda Solon Stefan Mengwasser

Name

City	State	Zip Code	Country	Signed On
Wellingtor		Zip Couc	country	8/07/2014
Wellingtor			New Zeala	
Wellingtor		6023	New Zeala	
Queensto			New Zeala	
Auckland	VII	9300	New Zeala	• •
Wellingtor			New Zeala	
0			New Zeala	
Wellington		n Navi Zaa		8/07/2014 8/07/2014
Christchur	-	n, New Zea	lanu	8/07/2014 9/07/2014
Wellingtor		n Now 7oo	land	9/07/2014 9/07/2014
		n, New Zea		
Wellingtor			New Zeala	
Wellington			Now Zoolo	9/07/2014
Wellington			New Zeala	
Masterton			New Zeala	- 1 - 1 -
Wellingtor			New Zeala	
Wellingtor				9/07/2014
Wellingtor			New Zeala	
Paraparau			New Zeala	- 1 - 1 -
	n, Wellingto	on, New Zea		9/07/2014
Levin			New Zeala	- 1 - 1 -
-	-	on, New Zea	New Zeala	
Wellingtor			New Zeala	
Wellingtor			New Zeala	
Wellingtor			New Zeala	
Wellingtor			New Zeala	- / - / -
Wellingtor			New Zeala	
Wellingtor			New Zeala	
-	-	on, New Zea		9/07/2014
Wellingtor	า		New Zeala	9/07/2014
Wellingtor	า		New Zeala	9/07/2014
Wellingtor	า		New Zeala	
Wellingtor	า		New Zeala	9/07/2014
Wellingtor	n, Wellingto	n, New Zea	land	9/07/2014
Wellingtor			New Zeala	9/07/2014
Wellingtor	ı		New Zeala	9/07/2014
Wellingtor	۱		New Zeala	9/07/2014
Wellingtor	۱		New Zeala	9/07/2014
Wellingtor	۱		New Zeala	9/07/2014
Wellingtor	า		New Zeala	9/07/2014
Wellingtor	า		New Zeala	9/07/2014
Wellingtor	า		New Zeala	9/07/2014
Wellingtor	า		New Zeala	9/07/2014
Wellingtor	า		New Zeala	9/07/2014
Wellingtor	ı			9/07/2014
Wellingtor	ı		New Zeala	9/07/2014
Blenheim,	Marlborou	gh, New Zea	aland	9/07/2014
Wellingtor	ı		New Zeala	9/07/2014
		Wellingtor	New Zeala	9/07/2014

Lauren Wills	Wellington	New Zeala	9/07/2014
Emma Hudson-Doyle	Wellington	6023 New Zeala	9/07/2014
Jon Mitchell	Christchurch	8081 New Zeala	9/07/2014
Kate O'Regan	Wellington	New Zeala	9/07/2014
Michael Hudson-Doyle	Wellington		9/07/2014
Cristin Jamieson	Wellington		9/07/2014
fiona hayvice	Wellington	New Zeala	9/07/2014
Mary Horn	Wellington	New Zeala	9/07/2014
Lindsay Cowley	Lower Hutt	New Zeala	9/07/2014
Rose Swindells	Wellington	New Zeala	9/07/2014
Michael Szabo	Wellington, Well	ington, New Zealand	9/07/2014
Jessica mcivor	Wellington	New Zeala	9/07/2014
Dickon Lentell	Wellington, Well	ington, New Zealand	9/07/2014
Karen Shuker	Wellington	New Zeala	9/07/2014
Madison Brown	Wellington	New Zeala	9/07/2014
Irina Mosina	Wellington	New Zeala	9/07/2014
Hilleke Townsend	Wellington	New Zeala	10/07/2014
Jessica Vincent	Wellington	New Zeala	10/07/2014
Kay Eden	Wellington	New Zeala	10/07/2014
Jason Price	Wellington	New Zeala	10/07/2014
Bronwyn Sweeney	Wellington, Well	ington, New Zealand	10/07/2014
Kate MacFadyen	Wellington		10/07/2014
Stu Print	Wellington	New Zeala	10/07/2014
sarena Syphers	Wellington		10/07/2014
Stephen Coppard	Island Bay	New Zeala	10/07/2014
Bridget Lissaman	Wellington, Well	ington, New Zealand	10/07/2014
EMILY IRELAND	Wellington	6023 New Zeala	10/07/2014
Gino Acevedo	Wellington, Well	ington, New Zealand	10/07/2014
Matthew Wadsworth	Wellington	6023 New Zeala	10/07/2014
jono kriechbaum	Palmerston Nort	h New Zeala	10/07/2014
Anton Oosterbaan	WELLINGTON	New Zeala	10/07/2014
Aaron Miller	Wellington	New Zeala	10/07/2014
Alice Coppard	Wellington	6023 New Zeala	10/07/2014
Heather Brown	Wellington	New Zeala	10/07/2014
Kathryn Stent	Wellington		10/07/2014
Holly Nepia	Wellington		11/07/2014
Svenja Plaumann	Wellington	New Zeala	11/07/2014
Jeff Jones	Wellington	New Zeala	11/07/2014
Ingrid O'sullivan	Upper Hutt	New Zeala	11/07/2014
Brighid Jamieson	Wellington, Well	ington, New Zealand	11/07/2014
Tanja Schubert-McArthur	Wellington	New Zeala	12/07/2014
Leanne Stubbing	Wellington		12/07/2014
Anna Dunford	Kaitaia	New Zeala	12/07/2014
Erin Bellhouse	Wellington	New Zeala	12/07/2014
kim chappel	wellington		12/07/2014
Ange Anderson	Wellington	New Zeala	12/07/2014
Rosie Gibson	Wellington	New Zeala	13/07/2014
Leslie Titheridge	Wellington	New Zeala	13/07/2014
Zoe McGavock	Island Bay	New Zeala	13/07/2014
Laura Nicholls	Wellington	New Zeala	13/07/2014

Karakate Mansfield Anne Williams winifred moffat **Curtis Nixon** Hannah Cameron Sarah Lee **Darien Montgomerie** Matt Sharpe Barbara Mccallum Karen Hofmann-Body Tasja Hawthorne Jacinda Shailer Nancy Flores Maureen Mooney Nick Laurence Heidi Irion Michael Hartfield **Fingal Pollock** HOLLY MCCLOY Jon Terry **Daniel OConnell Cheree Ridder** ross jamieson Louise Poynton **Robert Whitaker** Frith Williams Grhaam Leonard **Owen Frew** Amber Parry Strong **Russell Kelly** Cathryn Monro **Rebecca Erlewein** Frannie Aston Karl Woodhead alex hills lars stannard Janet Lucas Saskia Booiman Naomi Taylor Arda Booiman ingrid booiman Jess Manins Helen Williamson

Wellington New Zeala: 13/07/2014 Wellington 13/07/2014 Wellington New Zeala: 13/07/2014 Wellington New Zeala: 14/07/2014 Wellington New Zeala: 14/07/2014 Wellington 14/07/2014 Wellington New Zeala: 14/07/2014 New Zeala: 14/07/2014 Wellington, New Zealand New Zeala: 14/07/2014 Wellington Wellington New Zeala: 14/07/2014 New Zeala: 14/07/2014 Wellington 14/07/2014 Wellington, Wellington, New Zealand Wellington, Wellington, New Zealand 15/07/2014 Wellington, Wellington, New Zealand 15/07/2014 Wellington, Wellington, New Zealand 16/07/2014 Wellington New Zeala: 16/07/2014 Wellington New Zeala: 16/07/2014 New Zeala: 16/07/2014 Wellington hUTT cITY 16/07/2014 Wellington New Zeala: 16/07/2014 Wellington, Wellington, New Zealand 16/07/2014 Island Bay New Zeala: 17/07/2014 Wellington 21/07/2014 Fernside New Zeala: 27/07/2014 Wellington 29/07/2014 Wellington 9/10/2014 Wellington New Zeala 9/10/2014 Wellington New Zeala 9/10/2014 Wellington 6023 New Zeala: 10/10/2014 11/10/2014 Wellington Wellington, Wellington, New Zealand 11/10/2014 New Zeala: 13/10/2014 Wellington Wa, Upper West, Ghana 13/10/2014 Wellington New Zeala: 15/10/2014 New Zeala: 15/10/2014 Wellington Omarama 9448 New Zeala: 15/10/2014 campbell river v9w5c5 Canada 17/10/2014 Wellington New Zeala: 22/10/2014 Wellington 29/10/2014

### 324

#### **Sharon Bennett**

From:	thegrays@orcon.net.nz
Sent:	Sunday, 9 November 2014 9:54 p.m.
То:	BUS: Policy Submission
Subject:	Island bay seawall

Submission on Island Bay Seawall restoration

We have a great opportunity to join the park the beach and make this area an exceptional recreation space for all to enjoy.

But alas the Island Bay beach was a jewel for our city until the decision was made not to maintain its usability (or very rarely). As part of the marine reserve the decision to let nature have its way has meant that the beaches use has become limited as the debris, seaweed associated rubbish and insects have made the use of the beach less than satisfactory during the summer months when the beach should be at its busiest.

Unfortunately the presented options all appear to allow the status quo to continue, we could join the park up, but by just having sand dunes we make access safer but still don't get to appreciate the beach for anything other than its wild and unkempt state. We have kilometres of rugged coastline and would suggest the least cost option should be taken if the council has no desire to make the short stretch of the Island Bay beach usable as a beach for recreation other than walking your dog whilst wearing safety boots.

I would like to see both options 4 and 5 explored more. They provide more room and therefore protection options, but we do need to ensure traffic (including buses) can flow safely, but instead of sand dunes, I would like to see space for beach cricket, Frisbee throwing, kite flying and sunbathing with sheltered views to the (in summer) cleaned beach. We are blessed to have this on our doorstep, let's make it usable for more than the few who cherish the current nature maintained state. A nice wide sandy beach before heading down the slope to the sea. Consider how the current park could be opened up with the road gone as the current design is a sensible barricade between the park / road / beach which could be opened up to make a fantastic open space. Opening up and maintaining the beach during summer would also relieve pressure off Oriental Parade and beach which now gets over crowded in summer.

Kind Regards

Chris Gray 139 Coromandel Street Newtown Wellington 6021 021 253 7223

#### Island Bay Seawall Submission

From: Helen Scobie 242 Buckley Rd, Wgtn 6023 027 331 3589 <u>H.scobie@clear.net.nz</u>

Individual submission.

I strongly agree with Option 3. I strongly disagree with Option 4 and Option 5.

#### Comments on the five options:

**Local views:** I ask that Council give extra weight to the views of locals, and not to groups from outside the area who may have a particular agenda.

**Frequency of breach**: the 2013 breach appears to be the sole occasion this has happened. Tomkin and Taylor estimate the next occurrence to be in excess of 50 years. It would be prudent to mitigate for a sooner, or any, similar event, rather than to take extremes such as Options 4 & 5.

**Cycleway:** only some of the options are put forward with cycleway options. There appears to be no explanation for this bias. Whey, for example, was a cycleway not incorporated into the designs for Options 1, 2 or 3?

**Options 4 and 5: Dunes:** 5.5m high dunes, a result of options 4 and 5 will destroy the sea vistas that are possible from further back in the Bay.

Dunes will form a barrier from the suburb to the beach, both visually and for accessibility. For those with mobility issues – especially as the population ages – the beach will become exclusive. Dunes create a zone that attracts litter. Dunes provide obscured spaces for, and encourage, antisocial behaviour such as the leaving of glass bottles and use of the land for toileting.

**Safety:** Diverting traffic further north into the residential area, particularly heavy transport vehicles going to the Happy Valley tip, would be a retrograde move. It would mean much more traffic on Reef St, where thousands of pedestrians, particularly pre-school age, cross the road each week walking to the beach and to Shorland Park play area. It would also stress roads not built for heavy vehicles, and create unnecessary noise pollution in a residential area.

**Shorland Park:** There needs to be much more detail on the impact of these options on Shorland Park and its recreational facilities and capacity. It is a very well used space and hosts fairs annually. The clearing of 2,500m2 of Council Reserve inland of the road will have a huge impact on the character of Shorland Park as a play and picnic area. Dunes will not serve this same purpose.

#### Option 1:

The wall breach could happen again sooner, UNLESS sand is continually shifted. NB: I understand, from speaking to elderly Island Bay residents, that prior to the 1970s, sand was regularly shifted to maintain the shore contour. It is only since

this regularly operational service was abandoned that the risk of a wall breach became real. I ask that Council research this and comment on this before any submissions are presented, and that if this is correct, that all submittors be given this important information and be allowed to reconsider their position. Quite possibly, the wall breach was an event waiting to happen due to the lapsing of this sand-shift service. The bay is "relatively stable in its present form" according to Tonkin and Taylor.

#### Preferred Option: Option 3.

Reasons:

Keeping a lovely character seawall will allow ALL ages to enjoy the beach, not just the young and mobile. It is such an asset for the elderly to be able to step onto the beach rather than to potentially face a barrier of deep dunes.

Island Bay is such an amazing tourist attraction – for kiwi as well as overseas tourists. Part of the attraction is its accessibility and the picturesque nature of the bay.

**Cultural heritage:** The promenade, road and wall should remain as an iconic and historic feature and asset of the Bay. The wall should be rebuilt in the same style to preserve links to the past; Island Bay has a tremendous and valuable history associated with the Italian fishing industry, early settlement of Island Bay, and the Italian practice of promenading: "Ia passeggiata".

"As day softens into dusk in Italy, something in the air seems to tug people from their homes and workplaces to participate in one of the enduring traditions of Italian life: la passeggiata. This evening promenade, generally between 5 and 8 PM, occurs in virtually every town, village, or big city in Italy."

This is cultural heritage worth keeping alive. In a city where we encourage resilience and community, the art and practice of meeting, congregating and walking together close to the sea, is integral to this occurring in Island Bay.

**The wall itself**: the wall is many faceted: it is a fish and chip table, a seat, a changing space, and resting space. It is shelter – particularly important in Wellington winds. It is a feature that enables people to linger, savour the sea views, and to lose their thoughts in a busy world.

Relocating sand: Maintaining the contour of the beach by periodically shifting sand is an operational task that should be reinstated. Doing so will avoid a repeat of the 2013 wall breach. This task is worth doing to keep the flavour of the area. **Urban mix:** We are discussing the future of an urban area, i.e. an area that exists adjacent to houses, roads, shops and recreational spaces. These facilities can be retained, without risk, with the alteration of the road line. (And addition of a cycleway as part of the promenade.)

Option 3 allows for the curving of the road that should originally have been built with such a curve: bays are curved by definition.

**Iconic coastal road**: The Esplanade forms part of a wonderful coastal road that has no equal in New Zealand. It is enjoyed by cyclists, motorists and walkers.

#### **Sharon Bennett**

From:	Peta Hird <petahird@hotmail.com></petahird@hotmail.com>
Sent:	Sunday, 9 November 2014 10:03 p.m.
То:	BUS: Policy Submission
Subject:	Submission on sea wall

Name and contact details: Miss Peta Hird 85 Tiber Street, Island Bay Phone 021-149-2923 Email <u>petahird@hotmail.com</u>

I am making a submission as an individual: resident, mother of pre-schooler, cyclist, pedestrian, and car diver (ex-motorcyclist).

Using the rating system in the paper submission form (strongly agree=1 through to strongly disagree=5): Option 1 status quo: 2

Option 2 repair wall and add sand to the beach: 3

Option 3 increase the size of the beach: 1

Option 4 close part of esplanade and connect Shorland park to beach: 5 strongly disagree Option 5 close part of esplanade and the intersection between Reef st etc: 5 strongly disagree

Comments and concerns:

#### Options 4 and 5

- will bring an increase in traffic, including heavy vehicles that often use this route to get to the southern landfill, further into the suburban area

- the intersection of Reef St and the Parade is of great concern if larger volumes of traffic are re-routed down Reef St, as would be the intersection of Trent St and the Parade though possibly to a lesser extent - connecting the dunes to the park will increase the sand drift into the park (how long before the band rotunda at the park's lowest point starts to get buried?)

- connecting the dunes to the park also increases the risk of children making their way to the beach without adequate/adult supervision. Currently the exits from the park are largely visible from all around the park, making it easier to keep an eye on wandering children (siblings do not always play in the same areas of the park at the same time)

There are too many safety factors being compromised in options 4 and 5.

Option 3 (over Option 1 or 2) would have the added benefit of better aligning the Esplanade, making it easier for traffic and pedestrians crossing to/from the beach to Shorland Park more visible to each other.

Regarding management of long-term coastal hazards:

I don't consider the area of the seawall to present the greatest risk in terms of coastal hazards; setting aside the location of the surf club directly on the beach which would be at risk, the increase in coastal hazards in the sea wall area of The Esplanade only presents the possibility of loosing recreation amenity. The more significant issue in respect of coastal hazards is the areas of the south coast where the damage is highly likely to the road, as experienced in the recent storms, and those areas where there is little between the shore and housing.

Regards Peta Hird

## **Island Bay Seawall: SUBMISSION FORM**

Section one - your details	A NAW SI	1000	1		3
We are keen to get your views on the options for the Island Bay sea	wall.			$\mathbb{H}_{\mathcal{T}}^{*}(\mathbb{R})$	
You can have your say by:					
<ul> <li>submitting online at Wellington.govt.nz</li> </ul>	• phoning us on 499 4	444.			
<ul> <li>emailing a submission to islandbayseawall@wcc.govt.nz</li> </ul>	Submissions close at 5p	m, Monda	y 10 Novemb	er 2014.	
<ul> <li>completing this form and posting it using the FreePost form at the back of this booklet</li> </ul>					
Enter your name and contact details					
Mr Mrs Ms Miss Dr					
First name*	Last name				
John	Wilson				
Street address*				- Hant & and	
B Maybury Way	Island B	24	and the second		
Phone/mobile Email					
021-1297-805 Wilse	on-chate	para	idise.	net.	nZ
Mandatory fields	/				
I am making a submission 📈 As an individual 🗌 On beha	lf of an organisation			t descently a trans	
Name of organisation					
Number of people whose views are represented by this submission:					
How have you gathered these people's views?					
How have you gathered these people's views?					
			1		
Please let us know if you would like to make an oral submission. Dat	es and time for this to be a	confirmed	. V Yes	Nc	)
Disclaimer: all submissions [including name and contact details] are publicised and	d made available to elected men	bers and th	e public. Persona	al informatio	n will be
used for the administration of the consultation process. All information will be hel access and correct personal information.	d by Wellington City Council, Wa	akefield Stre	et and submitter	rs have the ri	ight to
		-			
Section two - questions		1	1120	- Antonio	
The Council has identified five options to resolve the damage to the	Island Bay Seawall. Please	indicate	how you feel a	about each	1
option below:					
	Strongly agree				Strongly disagree
Option 1	(1)	2	3	4	5
Option 2	1	2	3	4	5
Option 3	1	2	3	4	5
Option 4	1	2	3	4	5
Option 5	1	2	3	4	5

Do you have any feedback or comments on the five options that have been identified?

(\*please indicate which option you are referring to)

The road is a public road and should not be allowed to

by "hijacked" by those with a lack of common sense and/or an excessive attraction to sand

If the road is closed completely That will divert regular Traffic by Toursts, locals and heavy vehicles encoute to landfill, around difficult intersections with resulting

increase in hazards

Do you have a preferred option and can you tell us more about why you chose your preferred option?

What are the things that are important to you in making your decision?

· Maintaining existing public rights

· Adodny hattic conjection pazards

Do you have any alternative ideas about how to manage long-term coastal hazards in the area of the Island Bay Esplanade between Brighton Street and the southern end of Shorland Park?

lo. Leave us in peace!

Do you have any other comments you would like to make?

NIN

1st fald here - fasten here ance folded

32

# Thank you for your comments. Please return this submission form by 10 November 2014.

2nd fold here D3 NOV 1 CARRIED BY NEW ZEALAND POST 610-13 FreePost Authority Number 2199 >>> GOT я QUESTION? VISIT WWW.A n NZ Absolutely Positively Wellington City Council Me Heke Kî Pôneke FreePost Island Bay Seawall (COP001) Wellington City Council PO Box 2199 Wellington 6140

### 3<mark>28</mark>

#### **Sharon Bennett**

From:
Sent:
To:
Subject:

Sarah Bicknell <sarahsmaller@icloud.com> Sunday, 9 November 2014 10:16 p.m. BUS: Policy Submission Sea wall upgrade

My name is Sarah Bicknell, I live at 285 The Parade, Island Bay. I support option 4 for the island Bay seawall: <u>http://wellington.govt.nz/~/media/your-</u>council/projects/files/island-bay-seawall/island-bay-seawall-option-4.pdf

Thanks Sarah Bicknell

Sent from my iPhone

## **Island Bay Seawall: SUBMISSION FORM**

-

			In Tax being Strike	The second second	
Section one - your details					321
We are keen to get your views on the options for the Island Bay se	awall.				
You can have your say by:					
<ul> <li>submitting online at Wellington.govt.nz</li> </ul>	<ul> <li>phoning us on 499 4</li> </ul>				
<ul> <li>emailing a submission to islandbayseawall@wcc.govt.nz</li> </ul>	Submissions close at 5pm, Monday 10 November 2014.				
<ul> <li>completing this form and posting it using the FreePost form at the back of this booklet</li> </ul>					
Enter your name and contact details					
Mr Mrs Ms Miss Dr					
First name*	Last name				
Rose	Nawalowalo				
Street address*		*)-)/*			
11 milnetce Islandbau	1				
Phone/mobile Email		100	-	A	
021 020 1.1.1	rtsavah@	XTC	asc	OoNZ	
* Mandatory fields	alf of an organisation				
I am making a submission 🔍 As an individual 🔤 On beh	ati ol all'organisation				
Name of organisation	1				
Number of people whose views are represented by this submission					
How have you gathered these people's views?					
	1				
	Hand Just				
	Value			1	
Please let us know if you would like to make an oral submission. Da	tes and time for this to be	confirmed.	Yes	No No	
Disclosure all submissions finducting same and contact details) are publicised at	nd made available to elected men	nbers and the	public. Perso	nal information	will be
used for the administration of the consultation process. All information will be he access and correct personal information.	eld by Wellington City Council, W	akefield Stree	et and submitt	ers have the rig	int to
Section two - questions	State and State		a strange		- Interna
		indicato h	ow you fool	about each	
The Council has identified five options to resolve the damage to the option below:	e Island Bay Seawall. Please	emulater	low you reel	about each	
	Strongly agree				Strongly disagree
Option 1		2	3	4	5
Option 2	1	2	3	4	5
Option 3	1	2	3	4	5
Option 4	1	2	3	4	5
Option 5	1	2	3	4	5

Do you have any other comments you would like to make? You should leave it as it is because IF you change the road it will 15 visey and someone make lled ) by will a carcrash

1st fold here - fasten here once folded

# Thank you for your comments. Please return this submission form by 10 November 2014.

2nd fold here FreePost Authority Number 2199 CARRIED BY NEW ZEALAND POST 610-13 Absolutely Positively >>> GOT A QUESTION? FIGGO Wellington City Council Me Heke Ki Pôneke

FreePost Island Bay Seawall (COPO01) Wellington City Council PO Box 2199 Wellington 6140

## Island Bay Seawall: SUBMISSION FORM

Section one - your details		HUR			
We are keen to get your views on the options for the Island Bay sea	wall.	100			112 N. 1
You can have your say by:					
submitting online at Wellington.govt.nz	• phoning us on 499 4	4444.			
<ul> <li>emailing a submission to islandbayseawall@wcc.govt.nz</li> </ul>	Submissions close at 5p	om, Monda	y 10 Novem	ber 2014.	
completing this form and posting it using the FreePost form at					
the back of this booklet					
Enter your name and contact details					
Mr Mrs Ms Miss Dr					
First name*	Last name				
The	Green	<b>.</b>			
Street address*		, 			
25 Welland Plane	Lisland	12	2y		
Phone/mobile Email	0		0		
021 532218 Ju	in. Green a	2×1	NG.	(0	SC
* Mandatory fields					
I am making a submission 🛛 As an individual 🗌 On beha	lf of an organisation				
Name of organisation					
Number of people whose views are represented by this submission:					
How have you gathered these people's views?					
now have you gamered these people's views:					
				/	
Please let us know if you would like to make an oral submission. Date	es and time for this to be	confirmed.	Yes	No	>
Disclaimer: all submissions [including name and contact details] are publicised and	made available to elected mer	nbers and the	e public. Persoi	nal informatio	n will be
used for the administration of the consultation process. All information will be held access and correct personal information.	I by Wellington City Council, W	akefield Stree	et and submitte	ers have the ri	ight to
		-		1	States and the
Section two - questions					2445
The Council has identified five options to resolve the damage to the option below:	Island Bay Seawall. Please	e indicate h	ow you feel	about each	1
option betow:	Strongly				Strongly
	agree				disagree
Option 1	$\overline{1}$	2	3	4	5
Option 2	1	2	3	4	5
Option 3	$\bigcirc$	2	3	4	5
Option 4	1	2	3	4	5
Option 5	1	2	3	4	5

Do you have any feedback or comments on the five options that have been identified?

(\*please indicate which option you are referring to)

\$

.

.

.

Do you have a preferred option and can you tell us more about why you chose your preferred option?

What are the things that are important to you in making your decision?

Do you have any alternative ideas about how to manage long-term coastal hazards in the area of the Island Bay Esplanade between Brighton Street and the southern end of Shorland Park?

ł

ŧ

Do you have any other comments you would like to make?

1st fold here - fasten here once folded

# Thank you for your comments. Please return this submission form by 10 November 2014.

2nd fold here

FreePost Authority Number 2199

Absolutely Positively Wellington City Council Me Heke Ki Pöncke CARRIED BY NEW ZEAL AND S

>>> GOT A QUESTION? VISIT WWW.NZPOST.CO.NZ~HELP <<<<

FreePost Island Bay Seawall (COPO01) Wellington City Council PO Box 2199 Wellington 6140

#### **Sharon Bennett**

From:	frith@paradise.net.nz
Sent:	Sunday, 9 November 2014 10:27 p.m.
То:	BUS: Policy Submission
Subject:	Island Bay seawall - public input

Wellington City Council, Councillors

I'm definitely behind the suggestion to create a more family-friendly Island Bay by re-establishing the dune system, removing a section of the damaged seawall, and closing a part of The Esplanade.

I think by doing this, we could make Island Bay a real beach destination. Love the idea of a cafe (Maranui-style) - think how many people make a special trip over to Lyall Bay to go there - and being able to let my kids roam more freely between park and beach. This just makes sense.

With improved cycle paths to and from the city - these should be a priority too - we'd be onto a winner. It's a no brainer. Let's take this opportunity not to look backwards at what the seawall and Island Bay once were, but forwards, to what makes sense for the Wellington community today. If we do this right, we could also be an inspiration to other communities, not just locally/nationally but overseas as well.

Sincerely Frith Williams 0211 789 765

#### **Sharon Bennett**

From:	Smithann <smithann@xtra.co.nz></smithann@xtra.co.nz>
Sent:	Sunday, 9 November 2014 11:42 p.m.
То:	BUS: Policy Submission
Subject:	Reinstate the seawall!

I wish to express my concern at a couple of the options that have been presented to address the loss of a portion of the seawall .

I find the suggestion of closing this section of the road in order to run the park to the sea quite incomprehensible .

That section of road is a major part of the marine drive for all forms of transport as well as walkers, & for traffic to be diverted around this is simply nonsense. heavy traffic would have to circumnavigate the children's play area, & congest narrow intersection at the southern end of Derwent Street which is already a slightly hazardous area having limited visibility for turning traffic.

For this reason alone, I would implore the decision makers to see common sense prevail & maintain the status quo..i.e. a continuous road around the waterfront & the re establishment of a sea wall.

Regards,

Ann Smith 2 Maybury Way, Island Bay.

## Island Bay Seawall: SUBMISSION FORM

333

Section one - your details	
We are keen to get your views on the options for the Island Bay sea	wall.
You can have your say by:	
<ul> <li>submitting online at Wellington.govt.nz</li> </ul>	• phoning us on 499 4444.
<ul> <li>emailing a submission to islandbayseawall@wcc.govt.nz</li> </ul>	Submissions close at 5pm, Monday 10 November 2014.
<ul> <li>completing this form and posting it using the FreePost form at the back of this booklet</li> </ul>	
Enter your name and contact details	
Mr Mrs Ms Miss Dr	
First name*	Last name
Lisa	Maywood.
Street address*	
72 Melrose Road, So	onthogate
Phone/mobile Email	•
* Mandatory fields	
I am making a submission As an individual On beha	lf of an organisation
Name of organisation	
Number of people whose views are represented by this submission:	
How have you gathered these people's views?	
Please let us know if you would like to make an oral submission. Date	es and time for this to be confirmed. 🗌 Yes 🗹 No
Disclaimer: all submissions [including name and contact details] are publicised and used for the administration of the consultation process. All information will be held	
access and correct personal information.	
Section two - questions	
The Council has identified five options to resolve the damage to the I	lsland Bay Seawall. Please indicate how you feel about each
option below:	
	Strongly Strongly agree disagree
Option 1	1 2 3 4 (5)
Option 2	1 2 3 4 (5)
Option 3	
· · · · · · · · · · · · · · · · · · ·	
Option 4	
Option 5	

•

## 333

Ð

#### Section two - questions (continued)

Do you have any feedback or comments on the five options that have been identified?

.

.

(\*please indicate which option you are referring to)

.

#### Section two - questions (continued)

Do you have a preferred option and can you tell us more about why you chose your preferred option?

What are the things that are important to you in making your decision?

Do you have any alternative ideas about how to manage long-term coastal hazards in the area of the Island Bay Esplanade between Brighton Street and the southern end of Shorland Park?

.

.

.

.

Do you have any other comments you would like to make?

### 1st fold here - fasten here once folded

## Thank you for your comments. Please return this submission form by 10 November 2014.

2nd fold here

FreePost Authority Number 2199

Absolutely Positively Wellington City Council Me Heke Ki Pôneke





33

>>> GOT A QUESTION? VISIT WWW.NZPOST.CO.NZ-HELP - < < < <

FreePost Island Bay Seawall (COP001) Wellington City Council PO Box 2199 Wellington 6140

#### **Sharon Bennett**

From:	Shayne Storey <shaynestorey@aol.com></shaynestorey@aol.com>
Sent:	Monday, 10 November 2014 6:08 a.m.
То:	BUS: Policy Submission
Subject:	Please do not rebuild the seawall

To whom it may concern,

The Island Bay seawall should not be rebuilt. It would be a waste of ratepayers money, in my opinion. According to the latest Intergovernmental Panel on Climate Change report (IPCC, 2014), climate change is predicted to not only cause sea levels to rise, but to produce storms that are more frequent and more intense. The scale of the seawall that would need to be erected to prevent further damage to the road in the future would be cost prohibitive and not guaranteed to hold back the sea.

Let nature take its course. A large park would be a lovely addition to what is already a popular spot in Island Bay. The road closure would only be an inconvenience to a small minority, and future scenarios do not bode well for a seawall that will be successful in holding back the ocean.

Sincerely, Shayne Storey 42a Rhine Street Island Bay

## Island Bay Seawall: SUBMISSION FORM

-

335

Section one - your details	
We are keen to get your views on the options for the Island Bay sea	awall.
You can have your say by:	
<ul> <li>submitting online at Wellington.govt.nz</li> </ul>	• phoning us on 499 4444.
<ul> <li>emailing a submission to islandbayseawall@wcc.govt.nz</li> </ul>	Submissions close at 5pm, Monday 10 November 2014.
<ul> <li>completing this form and posting it using the FreePost form at the back of this booklet</li> </ul>	
Enter your name and contact details	·
Mr Mrs Ms Miss Dr	
First name*	Last name
Therese	Bartlett
Street address*	
10 Quetta 5º Ngaio	
Phone/mobile Email	
0212113544	
• Mandatory fields	
I am making a submission 🗹 As an individual 🗌 On beha	alf of an organisation
Name of organisation	
Number of people whose views are represented by this submission:	
How have you gathered these people's views?	
Please let us know if you would like to make an oral submission. Dat	es and time for this to be confirmed. 🗌 Yes 🗌 No
Disclaimer: all submissions [including name and contact details] are publicised and	a made available to elected members and the public. Personal information will be
used for the administration of the consultation process. All information will be hele access and correct personal information.	
Section two - questions	
The Council has identified five options to resolve the damage to the	Island Bay Seawall, Please indicate how you feel about each
option below:	
	Strongly Strongly
	agree disagree
Option 1	
Option 2	
Option 3	
Option 4	1 2 3 4 5
Option 5	1 2 3 4 5
	—

٠

k

4

#### Section two - questions (continued)

Do you have any feedback or comments on the five options that have been identified?

(\*please indicate which option you are referring to)

•

· · .

. . . .

Do vou have a or	questions (continued) eferred option and can you tell us more about why you chose your preferred option?	
	ngs that are important to you in making your decision?	
	r i	
	· · · ·	
Do you have any	alternative ideas about how to manage long-term coastal hazards in the area of the Island Bay Esplar	ade between
	alternative ideas about how to manage long-term coastal hazards in the area of the Island Bay Esplar nd the southern end of Shorland Park?	ade between
		ade between
Brighton Street a	nd the southern end of Shorland Park?	ade between
Brighton Street a	nd the southern end of Shorland Park?	ade between
Brighton Street a	nd the southern end of Shorland Park?	ade between
Brighton Street a	nd the southern end of Shorland Park?	ade between
Brighton Street a	nd the southern end of Shorland Park?	ade between
Brighton Street a	nd the southern end of Shorland Park?	ade between

k

Do you have any other comments you would like to make	
bo you have any other comments you would use to make	=:
	· · · ·
1st fol	ld here - fasten here once folded
	or your comments. Please sion form by 10 November 2014.
	sion form by 10 November 2014.
return this submiss	Sion form by 10 November 2014.
return this submiss	Sion form by 10 November 2014.
return this submiss FreePost Authority Number 2199 Absolutely Positively Wellington City Council	Sion form by 10 November 2014.
return this submiss FreePost Authority Number 2199 Absolutely Positively Wellington City Council	Sion form by 10 November 2014.
return this submiss	Sion form by 10 November 2014.
return this submiss	Sion form by 10 November 2014.
return this submiss	Sion form by 10 November 2014.
return this submiss	Sion form by 10 November 2014.

## 336

# Island Bay Seawall: SUBMISSION FORM

Section one - your details			and the second	153	
We are keen to get your views on the options for the Island Bay sea	wall.		1.00		
You can have your say by:					
submitting online at Wellington.govt.nz	• phoning us on 499	9 4444.			
<ul> <li>emailing a submission to islandbayseawall@wcc.govt.nz</li> </ul>	Submissions close at !	5pm, Monda	y 10 Novem	ber 2014.	
<ul> <li>completing this form and posting it using the FreePost form at the back of this booklet</li> </ul>					
, Enter your name and contact details					
Mr Mrs Ms Miss Dr First name*	Last name				
1 1	Nuky				
Street address* I Minerva St New	1				
1 Minerva st New	stown				
Phone/mobile Email ·	1				
* Mandatory fields	15 F				
I am making a submission As an individual On beha	lf of an organisation				
Name of organisation					
Number of popula whose views are represented by this submission.					
Number of people whose views are represented by this submission:					
How have you gathered these people's views?					
Please let us know if you would like to make an oral submission. Date	es and time for this to b	e confirmed.	Yes		D
Disclaimer: all submissions [including name and contact details] are publicised and	made available to elected m	embers and the	public. Perso	nal informatic	on will be
used for the administration of the consultation process. All information will be hele access and correct personal information.					
Section two questions		State of the local diversion			
Section two - questions				A. C. C.	
The Council has identified five options to resolve the damage to the option below:	Island Bay Seawall. Plea	se indicate h	ow you feel	about each	ı
	Strongly agree				Strongly disagree
Option 1	1	(2)	3	4	5
Option 2	1	2	3	4	5
Option 3	(1)	2	3	4	5
Option 4	1	2	3	4	5
Option 5	1	2	3	4	Ī
					V

, 1152

Do you have any feedback or comments on the five options that have been identified?

3

(\*please indicate which option you are referring to)

J,

Do you have a preferred option and can you tell us more about why you chose your preferred option?

What are the things that are important to you in making your decision?

Do you have any alternative ideas about how to manage long-term coastal hazards in the area of the Island Bay Esplanade between Brighton Street and the southern end of Shorland Park?

.

ŧ

.

L

Do you have any other com	ments you would like to mak	e?		 
	·			
		i.	ž	

# Thank you for your comments. Please return this submission form by 10 November 2014.

2nd fold here

FreePost Authority Number 2199

Absolutely Positively Wellington City Council Me Heke Ki Pôneke

> FreePost Island Bay Seawall (COP001) Wellington City Council PO Box 2199 Wellington 6140



#### **Sharon Bennett**

From: Sent: To: Cc: Subject: Frances De Gregorio <francesdg@icloud.com> Monday, 10 November 2014 9:27 a.m. BUS: Policy Submission GRP: Councillors Seawall

Good morning councillors,

I am writing in regard's to the Island Bay Seawall.

I am 64 years of age from Italian Immigrate parents. Born, raised and live in Island Bay. Grew up on the Esplanade, with a strong family fishing heritage.

**1.** It's really not good enough that it has taken this long to get action on a broken Seawall which happened in June 2013. Over a year on and we still have no wall and an eye saw – people who live along Trent Street whom have never had sand in there properties are now finding that they are clearing away sand weekly.

**2.** First public Meeting Councillor Iona Pannett stated that money was not a issue for this project. Questions were not answered when asked and we were told to talk with experts at the end to get answers to our questions - which meant that not everyone got to hear the answers. This was disappointing as this meeting had the biggest turn out.

**3**. Second Public meeting - Questions about rising sea levels were asked, in particular to building concerts for commercial or residential development on water fronts around Wellington was still being issued by council. We were told that it was because this global issue is yet to trickle down into the building and concerts department of WCC.

**4.** The traffic expert was unable to answer many questions which were put to him and it was concerning that he knew very little about our streets, areas and how public currently access these areas. He suggested to put around about at the Reef Street, The Parade intersection if option 5 was to proceed yet we are about to have the Dee St round about removed for safe cycle ways as council state that round-a-bouts are not the best practice for safe cycle ways, and just to point that Reef St The Parade intersection is also on the proposed safe cycle way. The Cycle way was proposed to the Island Bay public by its advocates, that the cycle way would connect Wakefield Park to Shorland Park mainly for the Young Children of Island Bay. We heard from the Traffic expert that if the road on the Esplanade was closed that all current traffic mostly heavy vehicles (4000-5000 weekly) would be diverted onto this proposed SAFE cycle way, also effecting Many being children crossing to get to the play ground area as per the proposed options 4 and 5. Note he also made comment to add traffic lights.

**5.** Meeting three we were told that if the beach wall was to be replaced as is, it would last only 10-15 years, yet our fore fathers were able to build a wall for 78 years, with no or little maintenance. As a child the beach was groomed before every summer. Council staff also stated that they would not build any structure that would not withstand 25 years. It's surprising with todays technology that we cannot rebuild this wall better and for longer than our fore fathers.

**6.** Also at this meeting we were informed by WCC staff that local primary aged school children had submitted a submission for this Seawall project. It raised the question of whether children were able to write in submissions for the Seawall project. Its was later that the question was put to WCC and the response was that a submission is not a vote. Children were able to submit but only when WCC consult?

#### WCC staff state:

#### Councils response to can children make submissions.

Councils formal response I wanted to confirm that our advice/position Sent from my iPad

1. A submission is not a vote – A submission is not counted as a vote. Some submissions provide a great amount of detail and information. Some submissions are critical in influencing advice and decision making. Other submissions contain very little or have little or no impact. Staff and councillors take-out the important and relevant bits of information from submissions to help guide advice and decision making respectively.

2. Accepting/declining submissions – We accept submissions from a very wide range of people and organisations when we consult. This includes people of all ages, organisations, businesses and also people/groups who may live outside of Wellington (i.e. who are not ratepayers or residents). I think it this point is very important. It is quite rare for us to decline a submission and when we do it is usually because key details are missing (i.e. submitter name) or the submission is offensive/threatening. Weighting – Most importantly, staff and Councillors will of course put the appropriate weighting and consideration from a submission from a young person. We would not expect primary-age students and young people do not have the same level of understanding of issues as adults (particularly a complex project like the Island Bay Seawall project).

If this is the case I feel that this council needs to make this point known from the outset at public meetings also clearly stated on submission forms as to not mislead the public and clearly stating rules and guidelines which have not been mentioned at any meeting nor on the WCC website and on no advertising. This council is not really interested in the majority of public opinion. There are councilors with agendas that they are pushing and when the numbers don't stack up to the desired outcome they want, then the game changes. I feel that this whole consultation is just for show for council to be seen to be doing the right thing and engaging, however bottom line is that this is **mis-leading** and that in fact public opinion is not in this councils best interest. It's a contradiction above to first state that young children can vote when WCC consult yet then state "We would not expect primary-age students and young people do not have the same level of understanding of issues as adults (particularly a complex project like the Island Bay Seawall project)."

So my question then is: How does this council destingish between a child, young person, middle aged and old. Amazing when no age is specified on the submissions forms. Immigrates who have limited english (second language) at times print not to dissimilar to that of a young child. So council, when weighting its submissions puts these submitter's at a disadvantage? How do council syphon such submissions from children, adults and Immigrates? Why is it that council spoke at a Public Meeting about a young primary school class putting in a submission for the seawall project?

I would like to see some sort or transparency around this so called weighting of submissions. Maybe if we could be privy to the guidelines in which council staff councillors use in weighting such submissions.

Its seems that this council have forgotten that they are there to represent the PUBLIC. AND PUBLIC opinion does count.

I have lost all faith and trust in this council and therefore I am firmly sticking to repairing the existing Seawall Option One and will encourage as many people I know to do they same. Island Bay has one of the best foreshores in Wellington it's a shame we are not developing as other suburbs are with cafes and beautiful clean beach. Shorland Park playground and equipment is in need of a desperate upgrade for our growing young community family. I am sure our children and young people will love to have a say in their playground.

Concerned rate payer

Frances De Gregorio

## Island Bay Seawall: SUBMISSION FORM

Section one - your details						
We are keen to get your views on the options for the Island Bay sea	iwall.					
You can have your say by:						
<ul> <li>submitting online at Wellington.govt.nz</li> </ul>	• phoning us on 499 4444.					
<ul> <li>emailing a submission to islandbayseawall@wcc.govt.nz</li> </ul>	Submissions close at 5pm, Monday 10 November 2014.					
<ul> <li>completing this form and posting it using the FreePost form at the back of this booklet</li> </ul>						
Enter your name and contact details	•					
Mr Mrs Ms Miss Dr						
First name*	Last name					
JOHN Street address*	MCARTHUR.					
	SCHWD BAM					
Phone/mobile Email	_3(7)-3					
	in Mcarthuroul @ Smail - Com					
* Mandatory fields						
I am making a submission 🗹 As an individual 🗌 On beha	alf of an organisation					
Name of organisation						
Number of people whose views are represented by this submission:						
······································						
How have you gathered these people's views?						
Please let us know if you would like to make an oral submission. Dat	es and time for this to be confirmed. 🗌 Yes 🗌 No					
Disclaimer: all submissions [including name and contact details] are publicised and used for the administration of the consultation process. All information will be held						
access and correct personal information.						
Section two - questions						
The Council has identified five options to resolve the damage to the option below:	Island Bay Seawall. Please indicate how you feel about each					
	Strongly Strongly					
	agree disagree					
Option 1	1 2 3 4 5					
Option 2	1 2 3 4 5					
Option 3						
Option 4	$ \begin{array}{cccccccccccccccccccccccccccccccccccc$					
Option 5	1 2 3 4 5					

•

Do you have any feedback or comments on the five options that have been identified?

(\*please indicate which option you are referring to)

٠

4

.

.

.

Do you have a preferred option and can you tell us more about why you chose your preferred option?

What are the things that are important to you in making your decision?

Do you have any alternative ideas about how to manage long-term coastal hazards in the area of the Island Bay Esplanade between Brighton Street and the southern end of Shorland Park?

.

5

.

+ \*

,

.

	-			
Do you have any other comments you would like to make	:e?			
	¥			
	www.u.u.u.u.u.u.u.u.u.u.u.u.u.u.u.u.u.u			
	old here – fasten here once fola		147. 94. 99. 94. 94. 94. 14. 14. 14. 14. 14. 14.	موس مرد موس مرد مرد
	* <sub>1</sub>			
Thank you for return this submise	or your comme sion form by 10			
				4** }**;
return this submiss	sion form by 10			
return this submiss	sion form by 10	) Novembei	<b>2014.</b>	
return this submiss	sion form by 10		<b>2014.</b>	
return this submise FreePost Authority Number 2199 Absolutely Positively Wellington City Council Me Heke Ki Pöneke FreePost Island Bay Seawall (COPO01)	sion form by 10	) Novembei	<b>2014.</b>	
FreePost Authority Number 2199 Absolutely Positively Wellington City Council Me Heke Ki Pöneke FreePost Island Bay Seawall (COPO01) Wellington City Council	sion form by 10	) Novembei	<b>2014.</b>	
return this submise FreePost Authority Number 2199 Absolutely Positively Wellington City Council Me Heke Ki Pöneke FreePost Island Bay Seawall (COPO01)	sion form by 10	) Novembei	<b>2014.</b>	
return this submise FreePost Authority Number 2199 Absolutely Positively Wellington City Council Me Heke Ki Pöneke FreePost Island Bay Seawall (COPO01) Wellington City Council PO Box 2199	sion form by 10	) Novembei	<b>2014.</b>	
return this submise FreePost Authority Number 2199 Absolutely Positively Wellington City Council Me Heke Ki Pöneke FreePost Island Bay Seawall (COPO01) Wellington City Council PO Box 2199	sion form by 10	) Novembei	<b>2014.</b>	
return this submise FreePost Authority Number 2199 Absolutely Positively Wellington City Council Me Heke Ki Pöneke FreePost Island Bay Seawall (COPO01) Wellington City Council PO Box 2199	sion form by 10	) Novembei	<b>2014.</b>	

## Island Bay Seawall: SUBMISSION FORM

Section one - your details					
We are keen to get your views on the options for the Island Bay sea	wall.				
You can have your say by:					
<ul> <li>submitting online at Wellington.govt.nz</li> </ul>	phoning us on 499	4444.			
<ul> <li>emailing a submission to islandbayseawall@wcc.govt.nz</li> </ul>	Submissions close at 5	om, Monda	y 10 Novemi	ber 2014.	
<ul> <li>completing this form and posting it using the FreePost form at the back of this booklet</li> </ul>					
Enter your name and contact details					
Mr Mrs Miss Dr					
First name*	Last name				
Rosemany	David				-
Street address*					
26 Waikato St. Island	of Bay				
Phone/mobile Email	/				
021024 19459					
* Mandatory fields					
I am making a submission 🗹 As an individual 🗌 On beha	lf of an organisation				
Name of organisation					
Number of people whose views are represented by this submission:					
the design of the second state of the second s					
How have you gathered these people's views?					
Please let us know if you would like to make an oral submission. Dat	es and time for this to be	confirmed	. 🗌 Yes	No	
Disclaimer: all submissions [including name and contact details] are publicised and	made available to elected me	mbers and th	e public Persor	al informatio	n will be
used for the administration of the consultation process. All information will be held access and correct personal information.					
Section two - questions			ء جون ال		
The Council has identified five options to resolve the damage to the option below:	Island Bay Seawall. Pleas	e indicate	how you feel	about each	
	Strongly agree				Strongly disagree
Option 1	1	2	3	4	(5)
Option 2	1	2	(3)	4	5
Option 3	(1)	2	3	4	5
Option 4	1	2	3	4	(5)
Option 5	1	2	3	4	(5)
					U

Do you have any feedback or comments on the five options that have been identified?

(\*please indicate which option you are referring to)

Maintains the road link along Option 3: the coast without the need to divert traffic, pedestrans a cyclists Maintains a barner between the park and beach. Keeping park and beach activities sperate and safe. The new road would any encroach on land that isn't utilised at the present time. Option 2+3: If the road was movied back there would be more room to initiate beach nourishment. Could these two options work together?

Do you have any other comments you would like to make?

1st fold here - fasten here once folded

339

Thank you for your comments. Please return this submission form by 10 November 2014.

. <u> </u>	, w w w w w w w w w w w w w w w w w w w	۲۰۰۰ ا ۱
FreePost Authority Number 2199	CARRIED BY NEW ZEALAND POST	DV 14
Absolutely Positively Wellington City Council Me Heke Ki Põneke	SOT A QUESTION? FUST COUNTRY CO. NOTHING	<<< <b>{</b>
FreePost Island Bay Seawall (CCPO01) Wellington City Council POBox 2199 Wellington 6140		



# Island Bay Seawall: SUBMISSION FORM

Section one - your details				and a	1
We are keen to get your views on the options for the Island Bay se	awall.		-	11111	-9°
You can have your say by:					
submitting online at Wellington.govt.nz	• phoning us on 499	94444.			
<ul> <li>emailing a submission to islandbayseawall@wcc.govt.nz</li> </ul>	Submissions close at 5	5pm, Monday	10 Novem	iber 2014.	
<ul> <li>completing this form and posting it using the FreePost form at the back of this booklet</li> </ul>					
Enter your name and contact details					
Mr Mrs Ms Miss Dr					
First name*	Last name				
MARCOL	Titoms	a			
Street address*	THOMS	.0			
12 MELROSE KD	LSCAND.	Ba	)		
Phone/mobile Email					
* Mandatory fields					
	alf of an organisation				
Name of organisation	· · · · · · · · · · · · · · · · · · ·				
Number of people whose views are represented by this submission:					
How have you gathered these people's views?					
					-
Please let us know if you would like to make an oral submission. Dat	tes and time for this to be	e confirmed.	Yes	No	
Disclaimer: all submissions [including name and contact details] are publicised and used for the administration of the consultation process. All information will be hel					
access and correct personal information.	a by Wettington city council,	Wakeneta Street		ers have the fi	giit to
Section two - questions		10 - V	10	1	PI STATION
The Council has identified five options to resolve the damage to the	Island Bay Seawall. Plea	se indicate ho	w you feel	about each	
option below:					
	Strongly agree				Strongly disagree
Option 1	1	2	3	4	5
Option 2	1	2	3	4	5)
Option 3		2	3	4	5
Option 4	1	2	3	4	5
Option 5	1	2	3	4	(5)

Do you have any feedback or comments on the five options that have been identified?

.

.

1

÷.

(\*please indicate which option you are referring to)

÷

Do you have a preferred option and can you tell us more about why you chose your preferred option?

What are the things that are important to you in making your decision?

Do you have any alternative ideas about how to manage long-term coastal hazards in the area of the Island Bay Esplanade between Brighton Street and the southern end of Shorland Park?


,

.

ı,

.

÷



### Thank you for your comments. Please return this submission form by 10 November 2014.

. .

2nd fold here

PRIVATE BOXES |

1169

FreePost Authority Number 2199

Absolutely Positively Wellington City Council Me Heke Ki Pōneke





>>> GOT A QUESTION? VISIT WWW. NZPOST. CO.

FreePost Island Bay Seawall (COP001) Wellington City Council PO Box 2199 Wellington 6140

## 341

#### **Sharon Bennett**

From:	Dean Beavis <beavis@paradise.net.nz></beavis@paradise.net.nz>
Sent:	Monday, 10 November 2014 10:09 a.m.
То:	BUS: Policy Submission
Subject:	ISLAND BAY SEAWALL SUBMISSION - WELLINGTON CITY COUNCIL OPTIONS -
	CLOSING DATE AND TIME 10 NOVEMBER AT 5PM

#### ISLAND BAY SEAWALL - WELLINGTON CITY COUNCIL OPTIONS.:

I was previously a Resident of Island Bay Wellington from 1946 (I was born 16<sup>th</sup> June 1946) until 5<sup>th</sup> February 1966, when I became Married to My Husband, Dean Beavis. I have not lived in Island Bay since 1966, but I have very Happy Memories of Island Bay and the time that I spent with My Parents and My Six Siblings and My Paternal Grandparents and other extended Family Members and Friends who also lived in Island Bay. The Italian Community and Fishing Community were a very important part of Island Bay as was Island Bay Beach with its Seawall. I also remember many strong Southerlies during that time but the Island Bay Seawall was never affected and so it was a huge shock when in June 2013, a large part of the Island Bay Seawall was damaged.

I personally attended the Meeting in Island Bay Wellington on 10/04/2014 and there was much discussion as well as many views and opinions made known (by those present), to the Wellington City Council Representatives. From what I remember, an important fact for Myself was the explanation from a Representative of the Wellington City Council that in the future there may well be higher sea levels and that at High Tide, there was the possibility that seawater at Island Bay Beach could reach the existing Seawall.

I AM DEFINITELY IN FAVOUR OF OPTION C (OPTION 3) (I refer to the Document by Tonkin & Taylor ENVIRONMENTAL AND ENGINEERING CONSULTANTS - EXECUTIVE SUMMARY - Island Bay Seawall Alternatives Analysis: Coastal Processes Assessment Wellington City Council T&T Ref. 29595 May 2014.

#### "Option C (Option 3)

"Relocate wall to stable beach planform The straight seawall between the outfalls and surf club would be realigned to the natural beach planform and the road and pavement realigned fully or partially behind the wall. Estimated cost: \$1,900,000 to \$2,200,000". (I wish to comment that the word "platform" has been used on the Wellington City Council photo: "Option 3 : Relocate Wall to Stable Beach Platform" ,(not "planform") ?

#### ALSO on the following page:

"Option C is technically feasible although also high cost due to the costs of removing and rebuilding a long section of seawall. The option is sustainable in the long-term as the replacement wall can be built to withstand wave forces and higher sea levels if recession back to the wall ever occurs (potentially after 2065)"

Kind Regards Josephine (Nee Barnao) Beavis (Mrs) 6 Tralee Place, Johnsonville Wellington 6037 Phone (04) 4785639

## Island Bay Seawall: SUBMISSION FORM

Section one - your details	The State of the		a and a second	a la pici	a la sela	A PROPERTY OF
We are keen to get your views on the options for the	Island Bay sea	wall.				- SP
You can have your say by:						
<ul> <li>submitting online at Wellington.govt.nz</li> </ul>		• phoning us on 49	9 4444.			
• emailing a submission to islandbayseawall@wcc.g	ovt.nz	Submissions close at	5pm, Monday	10 Noven	nber 2014.	
<ul> <li>completing this form and posting it using the Free the back of this booklet</li> </ul>	Post form at					
Enter your name and contact details				11		
Mr Mrs Ms Miss	Dr					
First name*		Last name	10	_		
TERRY		COLLIN	19			
Street address*	_					
2 CHATHAM SI		1				
Phone/mobile E	Email					
* Mandatory fields						
I am making a submission 📝 As an individual	🗌 On beha	lf of an organisation				
Name of organisation						
Number of people whose views are represented by thi	s submission:					
How have you gathered these people's views?						
, , , , , , , , , , , , , , , , , , ,						
					1	
Please let us know if you would like to make an oral su	Ibmission. Date	es and time for this to b	e confirmed.	Yes	s 🗹 No	)
Disclaimer: all submissions [including name and contact details] a used for the administration of the consultation process. All inform	re publicised and nation will be held	made available to elected m by Wellington City Council.	embers and the Wakefield Street	public. Perso	nal informatio	n will be ight to
access and correct personal information.		-,,,,				ight to
Section two - questions		and the second second		Non all		STAR AGE
The Council has identified five options to resolve the d	amage to the l	sland Bay Seawall. Plea	se indicate ho	w you feel	l about each	i
option below:						burge server
		Strongly agree				Strongly disagree
Option 1		1	2	3	4	5
Option 2		1	2	3	4	5
Option 3		$\bigcirc$	2	3	4	5
Option 4		1	2	3	4	5
Option 5		1	2	3	4	5

\$

#### Section two - questions (continued)

Do you have any feedback or comments on the five options that have been identified?

ï

.

(\*please indicate which option you are referring to)

Do you have a preferred option and can you tell us more about why you chose your preferred option?

What are the things that are important to you in making your decision?

Do you have any alternative ideas about how to manage long-term coastal hazards in the area of the Island Bay Esplanade between Brighton Street and the southern end of Shorland Park?

.

• •

.

.

í

Do you have any other comments you would like to make?

1st fold here - fasten here once folded

,

## Thank you for your comments. Please return this submission form by 10 November 2014.

2nd fold here

FreePost Authority Number 2199

Absolutely Positively Wellington City Council Me Heke Ki Pöncke >>> GOT A QUESTION? VISIT WWW.NZPOST.CO.NZ/HELP <<<<

FreePost Island Bay Seawall (COP001) Wellington City Council PO Box 2199 Wellington 6140

Section one - your details					
We are keen to get your views on the options for the Island Bay seawall.					
You can have your say by:					
submitting online at Wellington.govt.nz	phoning us on 499 4	444.			
emailing a submission to islandbayseawall@wcc.govt.nz     Sub	missions close at 5p	m, Monday	10 Novem	ber 2014.	
<ul> <li>completing this form and posting it using the FreePost form at the back of this backlet</li> </ul>					
the back of this booklet	242404274 2017		ceastantse		
Enter your name and contact details					
Mr Mrs Ms Dr					
	name	- [			
KEITH	ROBINSO				
25 WITHAM ST., ISLAN	DBAY				
Phone/mobile Email					
	soxnet.	CO. N	2		
* Mandatory fields					
I am making a submission 🛛 As an individual 🗌 On behalf of a	an organisation				
Nume of any signification				<u>, , , , , , , , , , , , , , , , , , , </u>	
Name of organisation					
Number of people whose views are represented by this submission:	2				
How have you gathered these people's views?					
DISCUSSION					
D(200-Store					
Please let us know if you would like to make an oral submission. Dates an	d time for this to be	confirmed.	Yes	🗹 No	
Disclaimer: all submissions [including name and contact details] are publicised and made used for the administration of the consultation process. All information will be held by W	e available to elected mer /ellington City Council, W	nbers and the akefield Street	oublic. Perso and submitt	nal information ers have the rig	ו will be ght to
access and correct personal information.					
Section two - questions					
The Council has identified five options to resolve the damage to the Island	d Bay Seawall. Please	e indicate ho	w you feel	l about each	
option below:					
	Strongly agree				Strongly disagree
Option 1		2	3	4	5
Option 2	1	2	3	4	5
Option 3	1	2	3	4	5
Option 4	1	2	3	4	5
Option 5	1	2	3	4	5

Section two - questions (continued)

So you have aver teedback or comments on the five options that have been identified?

(of price which option you are referring to)

. Hi tourstri OPTION 1: AS part of a very long & lovely Coastal walk / drive, we see no reason to

is fooligh at best, chiminal at works. Parade 15 conterting difficult à dangerous d'us to poor visibility & a ranow road. Adding to nere (induding heavy trucks) OPTION 4/5 The intersection at Reef St Mine

shops sabus tumaseund area. heavy traffic average through a subudan sold trow ton ob su 24 ratio

Moñ ses shord a solition to restaring the esplande Different ogender & have noplace in

#### Section two - questions (continued)

Do you have a preferred option and can you tell us more about why you chose your preferred option?

What are the things that are important to you in making your decision?

The Esplande is currently adjrect traffic route (and no, traffic Does not need to be slowed or 'calmed' along here!) Redestrians, nour experience, have no afficulty crossing the Esplanade, it they sey trackic safety roles & use common Parking options would be greatly reduced in options 4/5 - to we want people to visit our beach or not? Safe access from the suburb to shorland out would re reduced in options 425.

Do you have any alternative ideas about how to manage long-term coastal hazards in the area of the Island Bay Esplanade between Brighton Street and the southern end of Shorland Park?

Wastal hazards? Or to you mean imagined traffic hazards? If coastal hazards, just maintain the seawall properly.

FreePost Authority Number 2499 zuq told here return this submission form by 10 November 2014. Thank you for your comments. Please 1st fold here – fasten here once folded here sond and to broot in Short sys sould and to broot ton si JULY " some ant notrion Clean our beach & Keep it clean. Do you have any other comments you would like to make?

Free 😒

Absolutely Positively Wellington City Council Me Heke Ki Pôneke

FreePost Island Bay Seawall (COP001) Wellington City Council PO Box 2199 Wellington 6140

### 344

## Island Bay Seawall: SUBMISSION FORM

Section one - your details		ana tang sarat			
We are keen to get your views on the options for the Island Bay sea	iwall.				
You can have your say by:					
<ul> <li>submitting online at Wellington.govt.nz</li> </ul>	<ul> <li>phoning us on 499</li> </ul>	4444			
<ul> <li>submitting online at weating ton.govt.nz</li> <li>emailing a submission to islandbayseawall@wcc.govt.nz</li> </ul>	Submissions close at 5		10 Novemi	ber 2014.	
<ul> <li>completing this form and posting it using the FreePost form at</li> </ul>		pint monacy	10 110 101		
the back of this booklet					
Enter your name and contact details					
Mr Mrs Ms Miss Dr					
First name*	Last name				
RAFFAELE	MUOLL	_0			
Street address*				/	
314 LIFFEY ST. TS	LAND BA	97	NZ	TON	
Phone/mobile Email					
04 3838762					
Mandatory fields					
I am making a submission 🛛 🗸 As an individual 🗌 On beha	alf of an organisation				
Name of organisation					
Number of people whose views are represented by this submission:					
How have you gathered these people's views?					
·					
Please let us know if you would like to make an oral submission. Dat	tes and time for this to be	e confirmed.	🗌 Yes	🗌 No	
			-ublig Dorso	aal information	uil bo
Disclaimer: all submissions [including name and contact details] are publicised an used for the administration of the consultation process. All information will be he access and correct personal information.	d made available to elected mo d by Wellington City Council, "	embers and the Wakefield Stree	t and submitt	ers have the rig	ght to
Eastion two cuestions					
Section two - questions					
The Council has identified five options to resolve the damage to the option below:	Island Bay Seawall. Plea	se indicate h	ow you feel	l about each	
	Strongly				Strongly
	agree				disagree
Option 1	1	2	3	4	5
Option 2	1	2	3	4	5
Option 3		2	3	4	5
Option 4	1	2	3	4	(5)
Option 5	1	2	3	4	(5)

·...

Do you have any feedback or comments on the five options that have been identified?

344

-

(\*please indicate which option you are referring to)

	344
54	

### Section two - questions (continued)

æ

ŕ

s h

Do you have a preferred option and can you tell us more about why you chose your preferred option?

What are the things that are important to you in making your decision?

Do you have any alternative ideas about how to manage long-term coastal hazards in the area of the Island Bay Esplanade between Brighton Street and the southern end of Shorland Park?

Do you have any other comments you would like to make?

1st fold here – fasten here once folded

# Thank you for your comments. Please return this submission form by 10 November 2014.

2nd fold here

d by

06.NOV

P

Free

FreePost Authority Number 2199

Absolutely Positively Wellington City Council Me Heke Ki Põneke

> FreePost Island Bay Seawall (COP001) Wellington City Council PO Box 2199 Wellington 6140

		L. Branks		The Martine	
Section one - your details				11-1-1-1-1-1-1-1-1-1-1-1-1-1-1-1-1-1-1	
We are keen to get your views on the options for the Island Bay sea	iwall.				
You can have your say by:					
submitting online at Wellington.govt.nz	phoning us on 499 4	444.			
<ul> <li>emailing a submission to islandbayseawall@wcc.govt.nz</li> </ul>	Submissions close at 5p	m, Monday	10 Novemb	er 2014.	
<ul> <li>completing this form and posting it using the FreePost form at the back of this booklet</li> </ul>					
Enter your name and contact details				A.	
Mr Mrs Ms Miss Dr					
First name*	Last name				
GORDON	MEHLI	101	05		
Street address*		-			
18 BRIGHTON ST I	-SLAND	BE	Y		
Phone/mobile Email			/		
0212169696 goro	onmehlho	pta	gma	il. Co	m
* Mandatory fields		/	0		
I am making a submission As an individual On beha	If of an organisation				
Name of organisation					
	0.15				
Number of people whose views are represented by this submission:	ONE				
How have you gathered these people's views?					
now have you guinered these people's views.					
					/
Please let us know if you would like to make an oral submission. Dat	es and time for this to be	confirmed.	Yes	No	5
Disclaimer: all submissions [including name and contact details] are publicised and					
used for the administration of the consultation process. All information will be hele access and correct personal information.	d by Wellington City Council, W	akefield Stree	t and submitter	s have the ri	ight to
Continue to a station of			COLUMN DE		and the second second
Section two - questions		1000	a fail in the second		Contraction of the second
The Council has identified five options to resolve the damage to the option below:	Island Bay Seawall. Please	indicate h	ow you feel a	bout each	r.
option below.	Strongly				Strongly
	agree		0		disagree
Option 1	1	2	(3)	4	5
Option 2	1	2	3	4	5
Option 3	$\bigcirc$	2	3	4	5
Option 4	1	2	3	4	5
Option 5	1	2	3	4	5
			1.0		-



ş

### Section two - questions (continued)

Do you have any feedback or comments on the five options that have been identified?

(\*please indicate which option you are referring to)

### Section two - questions (continued)

Do you have a preferred option and can you tell us more about why you chose your preferred option?

What are the things that are important to you in making your decision?

OPTION 3 it is the only 11 COMMON SENSE OPTION !! Do you have any alternative ideas about how to manage long-term coastal hazards in the area of the Island Bay Esplanade between Brighton Street and the southern end of Shorland Park? -

		34
Do you have any other comments y	u would like to make?	
e •		 
,	,	
	1st fold here – fasten here once folded	

# Thank you for your comments. Please return this submission form by 10 November 2014.

ا ا این ما سور می است. این می است	2nd fold here	। च्राच्य क्यूं इ.
FreePost Authority Number 2199	CARRIED BY NEW ZEALAND POST 610-13	, 外, 小
Absolutely Positively Wellington City Council Me Heke Ki Põneke	>>> GOT A QUESTION? FIGE WILL CO. P. 24 ELI	۲ ۲ ۲ ۲ ۲ ۲
FreePost Island Bay Seawall (C	OP001)	
Wellington City Council PO Box 2199		1
Wellington 6140		
		1
I		■ i 1 1

Section one - your details		1515 45			
We are keen to get your views on the options for the Island Bay sea	awall.				
<ul> <li>You can have your say by:</li> <li>submitting online at Wellington.govt.nz</li> <li>emailing a submission to islandbayseawall@wcc.govt.nz</li> <li>completing this form and posting it using the FreePost form at the back of this booklet</li> </ul>	<ul> <li>phoning us on 499 4</li> <li>Submissions close at 5p</li> </ul>		0 Novembe	er 2014.	
Enter your name and contact details					
Mr       Mrs       Ms       Miss       Dr         First name*       Mtomethe         Street address*       Mtomethe         Phone/mobile       Email         Ø21       SB       18         * Mandatory fields       As an individual       On beha         Name of organisation       As an individual       On beha         Number of people whose views are represented by this submission:       Name submission	Last name Action Wellington Ma. ama If of an organisation	> Mu	o//o - mai/.	- AK	12.
How have you gathered these people's views?					
Please let us know if you would like to make an oral submission. Data Disclaimer: all submissions [including name and contact details] are publicised and used for the administration of the consultation process. All information will be held access and correct personal information.	made available to elected men	nbers and the pu	Yes Yes	informatio have the ri	n will be
Section two - questions			100	1.	
The Council has identified five options to resolve the damage to the option below:	Island Bay Seawall. Please Strongly agree	indicate how	ı you feel at	oout each	Strongly disagree
Option 1	1	2	3	4	5
Option 2	1	2	3	4	5
Option 3	1	2	3	4	5
Option 4	1	2	3	4	5
Option 5	1	2	3	4	(5)

Do you have any feedback or comments on the five options that have been identified?

34

(\*please indicate which option you are referring to)

Don't lose the road.

Section two - questions (continued) Do you have a preferred option and can you tell us more about why you chose your preferred option? What are the things that are important to you in making your decision? (marine Drive) Keep the "Parade" - a Varade 11 allow drive enjoy it weather here doesn't The a beach wall walk though option. Elderly and young driving by on a cold it. Do you have any alternative ideas about how to manage long-term coastal hazards in the area of the Island Bay Esplanade between Brighton Street and the southern end of Shorland Park?

	340
Do you have any other comments you would like to make?	

### 1st fold here - fasten here once folded

# Thank you for your comments. Please return this submission form by 10 November 2014.

2nd fold here

FreePost Authority Number 2199

Absolutely Positively Wellington City Council Me Heke Ki Põneke Firee 6 Carried b

σ

FreePost Island Bay Seawall (COPO01) Wellington City Council PO Box 2199 Wellington 6140

Section one - your details	
We are keen to get your views on the options for the Island Bay sea	awall.
You can have your say by:	
<ul> <li>submitting online at Wellington.govt.nz</li> </ul>	• phoning us on 499 4444.
<ul> <li>emailing a submission to islandbayseawall@wcc.govt.nz</li> </ul>	Submissions close at 5pm, Monday 10 November 2014.
<ul> <li>completing this form and posting it using the FreePost form at the back of this booklet</li> </ul>	
Enter your name and contact details	
Mr Mrs Ms Miss Dr	
First name*	Last name
Keryn Movie	Johnston - Dixon
12 Welland Place	Island R fraz
Phone/mobile Email	Astand Day 0025
021 607 745	
* Mandatory fields	
I am making a submission 🛛 As an individual 🗌 On beha	lf of an organisation
Name of organisation	
Number of people whose views are represented by this submission:	
How have you gathered these people's views?	- 2 childan
	12 years +
General experience. Livit in Lilad ha to	7 Jene uh
Living in Lisland Bay to	15 years, use beach.
Please let us know if you would like to make an oral submission. Date	
<b>Disclaimer:</b> all submissions [including name and contact details] are publicised and used for the administration of the consultation process. All information will be held access and correct personal information.	made available to elected members and the public. Personal information will be by Wellington City Council, Wakefield Street and submitters have the right to
Section two - questions	and the state of the second second
The Council has identified five options to resolve the damage to the Is option below:	sland Bay Seawall. Please indicate how you feel about each

	Strongly agree				Strongly disagree
Option 1	(1)	2	3	4	5
Option 2	1	2	3	4	5
Option 3	1	2	3	4	5
Option 4	1	2	3	4	5
Option 5	1	2	3	4	5

# Section two – questions (continued) Do you have any feedback or comments on the five options that have been (\*please indicate which option you are referring to) Option 1 Z Ful that the cheapest + option is all that can be Simplest warranted at this stage. Definitately Z do not think that monty should be spent on traving down any part of the wall that is increatly third. I think the wall is important. From now with that small station missing extra sand is blowing onto the dwing adverse V weather. road

I have not attended the public meetings because of 2 children + time commitments

### Section two – questions (continued)

Do you have a preferred option and can you tell us more about why you chose your preferred option?

What are the things that are important to you in making your decision?

Jes. Option one. Status gro is the I believe the Most lost effective. Lets work with what we still have I think the rocks + "replacement " wall or Finie are a good 2013, modern option, and an acceptable substitute. It is a good start ". It is nice to maintain culture Do you have any alternative ideas about how to manage long-term coastal hazards in the area of the Island Bay Esplanade between by Brighton Street and the southern end of Shorland Park? of remaining wall. No. A good job was done on the section of tootpath undermined by the server storm, which occurred over a year year go with all those nocks it will nor under min tol in that Same way again. which have been placed where of stawall Fell, art solid and The nocks the Section start to dealin constal hazard good dealing with long the

Do you have any other comments you would like to make?

Not really I think a smsible construction approach is what i want to go with. Limiting expenditure + retaining the history and worth of the wall that

### Thank you for your comments. Please return this submission form by 10 November 2014.

2nd fold here

CARRIED BY NEW ZEALAND POST 610-13 FreePost Authority Number 2199 >>> GOT A QUESTI Absolutely Positively

FreePost Island Bay Seawall (COP001) Wellington City Council PO Box 2199

Wellington City Council

Wellington 6140

Me Heke Ki Pöneke

348

Section one - your details	115 - 10 P = 1   1	Se l'a			
We are keen to get your views on the options for the Island Bay seav	vall.				
You can have your say by:					
<ul> <li>submitting online at Wellington.govt.nz</li> </ul>	• phoning us on 499	4444.			
<ul> <li>emailing a submission to islandbayseawall@wcc.govt.nz</li> </ul>	Submissions close at 5		v 10 Novem	ber 2014.	
<ul> <li>completing this form and posting it using the FreePost form at</li> </ul>			,		
the back of this booklet					
Enter your name and contact details					
Mr Mrs Ms Miss Dr					
	ast name				
RAPPATE	DE GREZORI	D			
Street address*	DE OFEGURI	U			
52 Eden Sheet Island Bay					
Phone/mobile Email					
021 1394 Jug raffaele	de gregorio 776	gmai	1. com		
* Mandatory fields	al le de	June			
I am making a submission 🛛 As an individual 🗌 On behalf	of an organisation				
Name of organisation					
Number of people whose views are represented by this submission:					
Have been used and the second states of the second					
How have you gathered these people's views?					
Please let us know if you would like to make an oral submission. Dates	and time for this to be	confirmed.	Yes	No	6
Disclaimer: all submissions [including name and contact details] are publicised and m	nade available to elected mer	nbers and the	public. Persor	nal information	n will be
used for the administration of the consultation process. All information will be held b access and correct personal information.	y Wellington City Council, W	akefield Stree	t and submitte	ers have the ri	ght to
Faction two exactions			No.	-	
Section two - questions					
The Council has identified five options to resolve the damage to the Isl option below:	and Bay Seawall. Please	e indicate h	ow you feel	about each	
Spilon Below.	Strongly				Strongly
	agree				disagree
Option 1	(1)	2	3	4	5
Option 2	1	2	3	4	5
Option 3	1	2	3	4	(5)
Option 4	1	2	3	4	5
Option 5	1	2	3	4	5

.

Do you have any feedback or comments on the five options that have been identified?

(\*please indicate which option you are referring to)

I am and have been an Island Bay resident my entrie life, I have children and the options outlined linking the park with the beach create a very scary child risk hazard. looleing at these options they seem to be made by people in offices long distances from the site with little understanding Br the Usage and history of Island Bay. 348

I suggest let the residents, users and community decide on its surroundings. Do you have a preferred option and can you tell us more about why you chose your preferred option?

What are the things that are important to you in making your decision?

and the second second

Do you have any alternative ideas about how to manage long-term coastal hazards in the area of the Island Bay Esplanade between Brighton Street and the southern end of Shorland Park?

Do you have any other comments	you would like to make?
--------------------------------	-------------------------

1st fold here - fasten here once folded

34

# Thank you for your comments. Please return this submission form by 10 November 2014.

2nd fold here CARRIED BY NEW ZEALAND POST 610-13 DT NON 14 FreePost Authority Number 2199 Absolutely Positively >>> GOT A QUESTION? Wellington City Council Me Heke Ki Põneke FreePost Island Bay Seawall (COP001) Wellington City Council PO Box 2199 Wellington 6140

Section one - your details		4	6-1 <sup></sup>		
We are keen to get your views on the options for the Island Bay sea	wall.				
You can have your say by:					
<ul> <li>submitting online at Wellington.govt.nz</li> </ul>	<ul> <li>phoning us on 499</li> </ul>	1111			
<ul> <li>emailing a submission to islandbayseawall@wcc.govt.nz</li> </ul>	Submissions close at 5		v 10 Novomi	or 2014	
<ul> <li>completing this form and posting it using the FreePost form at</li> </ul>	Submissions close at 3	pin, wonda	y to Novelin	Jei 2014.	
the back of this booklet					
Enter your name and contact details					
Mr Mrs Ms Miss Dr					
	Last name				
0	BASILE				
glovanni Street address*	IOHDILE				
Day 51 F	2 11-	11 1			
	Bay, We	lling	102		
Phone/mobile Email					
3838649 mare	John basil	e ax	rei, Co	,nz	
* Mandatory fields					
I am making a submission As an individual On beha	lf of an organisation		annie traine		
Name of organisation					
	1		********		
Number of people whose views are represented by this submission:					
How have you gathered these people's views?					
Please let us know if you would like to make an oral submission. Date	as and time for this to be	confirmed	Yes	NO	
rease ter us know if you would like to make an oral submission. Date		commed.	L res		)
<b>Disclaimer:</b> all submissions [including name and contact details] are publicised and used for the administration of the consultation process. All information will be held	made available to elected me	mbers and the	public. Person	al informatio	on will be
access and correct personal information.	by freangeon eity council, t	function of the		is have the i	ight to
Section two - questions			5	-	
			200 AN 1921		
The Council has identified five options to resolve the damage to the I option below:	sland Bay Seawall. Pleas	e indicate h	ow you feel	about each	n
	Strongly				Strongly
	agree				Strongly disagree
Option 1	1	(2)	3	4	5
Option 2	1	2	3	4	5
		_			
Option 3	((1))	2	3	4	5

Option 5

Do you have any feedback or comments on the five options that have been identified?

349

(\*please indicate which option you are referring to)

Do you have a preferred option and can you tell us more about why you chose your preferred option?

349

What are the things that are important to you in making your decision?

Do you have any alternative ideas about how to manage long-term coastal hazards in the area of the Island Bay Esplanade between Brighton Street and the southern end of Shorland Park?

Do you have any other comments you would like to make?

1st fold here - fasten here once folded

349

# Thank you for your comments. Please return this submission form by 10 November 2014.

 PreePost Authority Number 2199

 Absolutely Positively Wellington City Council Me Heke Ki Poneke

 FreePost Island Bay Seawall (COPO01) Wellington City Council PO Box 2199 Wellington 6140

Section one - your details			and a state	- 21	
We are keen to get your views on the options for the Island Bay sea	wall.				
You can have your say by:					
<ul> <li>submitting online at Wellington.govt.nz</li> </ul>	• phoning us on 499	4444			
<ul> <li>emailing a submission to islandbayseawall@wcc.govt.nz</li> </ul>	Submissions close at 5		av 10 Novem	her 2014	
<ul> <li>completing this form and posting it using the FreePost form at</li> </ul>		pin, mona	ay to novem	001 2014.	
the back of this booklet					
Enter your name and contact details					
Mr Mrs Ms Miss Dr					
First name*	_ast name				
Margaret	BASILI				-
Street address*	-1.016	~			
226 The Esplanade, Isla.	al Bau	Well.	nator		
Phone/mobile Email			9	`	
383 8649 margie	hn. basile as	Arra	Co .07		
* Mandatory fields			2	Temper-	
I am making a submission 🛛 🗹 As an individual 🗌 On behal	f of an organisation				
Name of organisation					
Number of people whose views are represented by this submission:					
How have you gathered these people's views?					
Please let us know if you would like to make an oral submission. Date	s and time for this to be	confirmed	. 🗌 Yes	No	C
Disclaimer: all submissions [including name and contact details] are publicised and n	nade available to elected mer	nbers and th	e public. Person	al informatic	on will be
used for the administration of the consultation process. All information will be held l access and correct personal information.	by Wellington City Council, W	akefield Stre	et and submitte	rs have the r	ight to
Faction two availant					-
Section two - questions					
The Council has identified five options to resolve the damage to the Is option below:	land Bay Seawall. Please	e indicate l	now you feel	about each	ı
option below:	Chronoliu				
	Strongly agree				Strongly disagree
Option 1	1	2	3	4	5
Option 2	1	2	3	4	5
Option 3		2	3	4	5
Option 4	1	2	3	4	5
Option 5	1	2	3	4	5

Do you have any feedback or comments on the five options that have been identified?

(\*please indicate which option you are referring to)

Options 4+5 - Do not agree with Closing The Esplanade -12 maanne drive is 12 Marine Drive and thes not mean a dedays pround suburban streets

Do you have a preferred option and can you tell us more about why you chose your preferred option?

What are the things that are important to you in making your decision?

Do you have any alternative ideas about how to manage long-term coastal hazards in the area of the Island Bay Esplanade between Brighton Street and the southern end of Shorland Park?

	35
Do you have any other comments you would like to make?	

# Thank you for your comments. Please return this submission form by 10 November 2014.

2nd fold here

Win L

FreePost Authority Number 2199

Absolutely Positively Wellington City Council Me Heke Ki Põneke

> FreePost Island Bay Seawall (COP001) Wellington City Council PO Box 2199 Wellington 6140



### 351

### **Sharon Bennett**

From:	Alastair Smith <agsmith37@gmail.com></agsmith37@gmail.com>
Sent:	Monday, 10 November 2014 10:39 a.m.
То:	BUS: Policy Submission
Subject:	Island Bay Seawall submission

Thank you for the opportunity to submit on the proposals to restore the Island Bay seawall.

Great Harbour Way/ Te Aranui o Pōneke has the aim of establishing a cycling and walking route around Wellington Harbour, extending along the south coast to Red Rocks.

The Island Bay seawall project provides an opportunity to establish a separated cycling and walking route through this section of the Great Harbour Way. This appears to be best achieved through Options 4 and 5.

- These options provide an opportunity for people following the Great Harbour Way route to experience a natural dune environment.
- The short diversion for motor traffic (particularly for option 4) will only affect traffic touring the south coast, and for these users the extra time and distance will not be significant.
- These options are more resilient to climate change.

### Regards

\_\_\_

Alastair Smith Great Harbour Way/ Te Aranui o Pōneke Trust Ph +64 21 036 4443 (M) http://www.greatharbourway.org.nz/

### **Sharon Bennett**

From: Sent: To: Subject: The Play Press <stuff@playpress.co.nz> Monday, 10 November 2014 11:53 a.m. BUS: Policy Submission Option 5

Dear WCC

I've lived in Island Bay for 25 years and all that time I've longed for someone to see the sense of what is basically your OPTION 5 (especially when my children were small) - close the street from the Bait House to the jetty - brilliant.

Though I don't see why you have to remove any sea wall - it could remain as shelter and maybe a boundary for small children.

All the seafront would then need is a decent café!! AND a water feature in Shorland Park for the children.

(Though if all this was accomplished the Bay would be so welcoming it might attract too many people...)

**OPTION FIVE!** 

Cheers

Jean Betts

221 Clyde Street, Island Bay 027 383 6058

ť.

Ż

353

Section one - your details We are keen to get your views on the options for the Island Bay sea	wall.			
You can have your say by: <ul> <li>submitting online at Wellington.govt.nz</li> </ul>				
<ul> <li>submitting online at wettington.govt.nz</li> <li>emailing a submission to islandbayseawall@wcc.govt.nz</li> </ul>	<ul> <li>phoning us on 499 4444.</li> <li>Submissions close at 5pm, Mo</li> </ul>	nday 10 Novemb	or 2014	
<ul> <li>completing this form and posting it using the FreePost form at</li> </ul>	כנטאין און און און און און און און און און או	nday to Novello	ei 2014.	
the back of this booklet				
- Enter your name and contact details	•			
Mr Mrs Ms Miss Dr				
First name*				· · · · · ~ 1
Dia	FUSEIN			
Stréet address*		-		
Phone/mobile Email	LAND SHI	1		
Phone/mobile Email	en nor	0 15 10		]
• Mandatory fields	~ @ Miguinr	ess a	·NZ	
	If of an organisation			
Name of organisation				
Number of people whose views are represented by this submission:				
How have you gathered these people's views?				
				/
Please let us know if you would like to make an oral submission. Date	es and time for this to be confirm	ned. 🗌 Yes		
Disclaimer: all submissions [including name and contact details] are publicised and				
used for the administration of the consultation process. All information will be held access and correct personal information.	by Wellington City Council, Wakefield	Street and submitter	s have the ri	ght to
Section two - questions				
The Council has identified five options to resolve the damage to the I	sland Bay Seawall. Please indic	ite how you feel a	bout each	
option below:				
	Strongly agree			Strongly disagree
Option 1	1 2	3	4	(5)
Option 2	1 2	3	4	Ğ
Option 3	(1) 2	3	4	$\sim$
Option 4	1 2	3	4	5
Option 5	· 1 2	3	4	5
		-	-	Ċ

Do you have any feedback or comments on the five options that have been identified?

3

2

(\*please indicate which option you are referring to)

ŝ

5

Do you have a preferred option and can you tell us more about why you chose your preferred option?

What are the things that are important to you in making your decision?

Do you have any alternative ideas about how to manage long-term coastal hazards in the area of the Island Bay Esplanade between Brighton Street and the southern end of Shorland Park?

.

Do you have any othe	r comments you	would like to make?
----------------------	----------------	---------------------

1st fold here – fasten here once folded

.

÷

# Thank you for your comments. Please return this submission form by 10 November 2014.

2nd fold here

FreePost Authority Number 2199

Absolutely Positively Wellington City Council Me Heke Ki Poneke CARRIED BY NEW ZEALAFINE CON A

35

FreePost Island Bay Seawall (COPO01) Wellington City Council PO Box 2199 Wellington 6140

. . . . . . .

### 

# Island Bay Seawall: SUBMISSION FORM

We are keen to get your views on the options for the Island Bay seawall.         You can have your say by:       • phoning us on 499 4444.         • emailing a submission to Islandbayseawall@wcc.govt.nz       • submissions close at 5pm, Monday 10 November 2014.         • completing this form and posting it using the FreePost form at the back of this booklet.       • submissions close at 5pm, Monday 10 November 2014.         • completing this form and posting it using the FreePost form at the back of this booklet.       • submissions close at 5pm, Monday 10 November 2014.         • completing this form and posting it using the FreePost form at the back of this booklet.       • submission close at 5pm, Monday 10 November 2014.         • completing this form and posting it using the FreePost form at the back of this booklet.       • submission close at 5pm, Monday 10 November 2014.         • first name*       Last name       • first name*       • first name*         • first name*       Last name       • phoning a submission       • As an individual       0 no behalf of an organisation         • waater wiekds       • making a submission       • As an individual       0 no behalf of an organisation       • making a submission posts. All information will be held by Wellington City Cound, Wakefield Street and submittes have the right to access and correct personal information of the constation process. All information will be held by Wellington City Cound, Wakefield Street and submittes have the right to access and correct personal information.       • making a submister for the scitage and aduamitt	Section one - your details		The second second	States and		
<ul> <li>submitting online at Wellington.govt.nz</li> <li>phoning us on 499 4444.</li> <li>emailing a submission to islandbayseawall@wcc.govt.nz</li> <li>submissions close at 5pm, Monday 10 November 2014.</li> <li>completing this form and posting it using the FreePost form at the back of this booklet</li> <li>mer your name and contact details</li> <li>Mr</li> <li>Mrs</li> <li>Ms</li> <li>Miss</li> <li>Or</li> <li>First name</li> <li>MrGAP</li> <li>First name</li> <li>MrGAP</li> <li>First Author</li> <li>Author</li> <li>Appl Appl Appl Appl Appl Appl Appl Appl</li></ul>	We are keen to get your views on the options for the Island Bay sea	wall.				
• completing this form and posting it using the FreePost form at the back of this booklet   Enter your name and contact details    Image: Mrs		<ul> <li>phoning us on 499</li> </ul>	4444.			
the back of this booklet     Enter your name and contact details <ul> <li>Mr</li> <li>Mrs</li> <li>Ms</li> <li>Ms<td>emailing a submission to islandbayseawall@wcc.govt.nz</td><td>Submissions close at 5</td><td>pm, Monday</td><td>10 Novem</td><td>ber 2014.</td><td></td></li></ul>	emailing a submission to islandbayseawall@wcc.govt.nz	Submissions close at 5	pm, Monday	10 Novem	ber 2014.	
Image: Mrs Mrs Mrs Miss Dr   First name* Last name   MGAP MIL MGPSC2   Street address*   PD-FDOS/SHEP ST.   Phone/mobile Email   OPA GADAGOQ A palo paradise. ACt.N2   * Madatory fields   I am making a submission As an individual   On behalf of an organisation   Number of people whose views are represented by this submission:   How have you gathered these people's views?   Please let us know if you would like to make an oral submission. Dates and time for this to be confirmed.   Ves No   Distributing name and contact details) are publicised and made available to elected members and the public. Personal information will be used for the administration of the consultation process. All information will be held by Wellington City Council, Wakefield Street and submitters have the right to access and correct personal information.   Section two - questions   The Council has identified five options to resolve the damage to the Island Bay Seawall. Please indicate how you feel about each option below:   Strongly   agree   Option 1   1   2   3   4   5   Option 2   1   2   3   4   5   Option 2   1   2   3   4   5   Option 2						
First name*       Last name         MIGAP       MIL         Street address*       MIL         Phone/mobile       Email         OD_ALLABOQ2       A pall Opar adjsc. Net N2         * Mindstory fields       I am making a submission         I am making a submission       As an individual       On behalf of an organisation         Number of people whose views are represented by this submission:       Image: Comparisation         Number of people whose views are represented by this submission:       Image: Comparisation         Number of people whose views are represented by this submission. Dates and time for this to be confirmed.       Yes       No         Disclaimer: all submissions (including name and contact details) are publicled and made available to elected members and the public. Personal information will be used for the administration process. All information will be held by Wellington City Council, Wakefield Street and submitters have the right to access and correct personal information.         Section two - questions       The Council has identified five options to resolve the damage to the Island Bay Seawall. Please indicate how you feel about each option below:         Strongly agree       Strongly agree         Option 1       1       2       3       4       5         Option 2       1       2       3       4       5	Enter your name and contact details	and the second	un nation			
HEGR       HIL       MGREGR         Street address*       92       FDORJSHER ST          Phone/mobile       Email       OPALABOQ2       9 pal @ par adjsec.nct.nz         * Madatory fields       I am making a submission       As an individual       On behalf of an organisation         Name of organisation            Number of people whose views are represented by this submission:          How have you gathered these people's views?          Please let us know if you would like to make an oral submission. Dates and time for this to be confirmed.       Yes       No         Disclaimer: all submissions (including name and contact details) are publicised and made available to elected members and the public. Personal information will be used for the administration process. All information will be held by Wellington City Council, Wakefield Street and submitters have the right to access and correct genomal information.         Section two - questions       The Council has identified five options to resolve the damage to the Island Bay Seawall. Please indicate how you feel about each option below:         Strongly agree       Strongly agree       Strongly agree         Option 1       1       2       3       4       5         Option 2       1       2       3       4       5						
Street address*     Phone/mobile   Email   Omataboog   Phone/mobile   Email   Omataboog   Addatory fields   I am making a submission   As an individual   On behalf of an organisation   Name of organisation   Number of people whose views are represented by this submission:   How have you gathered these people's views?   Please let us know if you would like to make an oral submission. Dates and time for this to be confirmed.   Yes   No Disclaimer: all submissions [Including name and contact details] are publicised and made available to elected members and the public. Personal information will be used for the administration or the consultation process. All information will be held by Wellington City Council, Wakefield Street and submitters have the right to access and correct personal information. Section two - questions The Council has identified five options to resolve the damage to the Island Bay Seawall. Please indicate how you feel about each option below:   Strongly Strongly   gree Strongly   Option 1 1   1 2   3 4   5   Option 2 1   2 3   3 4   5   Option 2 1   2 3   3 4   5	Hirst name*	1110	201			
Omagaze       Apple paradise . A.C. M.         • Madatory fields       I am making a submission As an individual On behalf of an organisation         Name of organisation       Name of organisation         Number of people whose views are represented by this submission:       Image: Comparison of the submission of the sequence of the sequence of the sequence of the sequence of the administration of the consultation process. All information will be held by Wellington City Council, Wakefield Street and submitters have the right to access and correct personal information.         Section two - questions       Strongly agree       Strongly disagree         Option 1       1       2       3       4       5         Option 2       1       2       3       4       5	Street address*	192	5			
Omagaze       Apple paradise . A.C. M.         • Madatory fields       I am making a submission As an individual On behalf of an organisation         Name of organisation       Name of organisation         Number of people whose views are represented by this submission:       Image: Comparison of the submission of the sequence of the sequence of the sequence of the sequence of the administration of the consultation process. All information will be held by Wellington City Council, Wakefield Street and submitters have the right to access and correct personal information.         Section two - questions       Strongly agree       Strongly disagree         Option 1       1       2       3       4       5         Option 2       1       2       3       4       5	92 FRORISHER ST	1				
• Mandatory fields   I am making a submission As an individual On behalf of an organisation   Name of organisation	Phone/mobile Email					
I am making a submission As an individual On behalf of an organisation   Name of organisation	C2)4448092 9pc	na parad	ise.r	et.n	2	
Number of people whose views are represented by this submission:   How have you gathered these people's views?   Please let us know if you would like to make an oral submission. Dates and time for this to be confirmed.   Yes   No   Disclaimer: all submissions [including name and contact details] are publicised and made available to elected members and the public. Personal information will be used for the administration of the consultation process. All information will be held by Wellington City Council, Wakefield Street and submitters have the right to access and correct personal information.   Section two - questions   The Council has identified five options to resolve the damage to the Island Bay Seawall. Please indicate how you feel about each option below:   Strongly agree   Option 1   1   2   3   4   5   Option 2   1   2   3   4   5		f of an organisation				
How have you gathered these people's views?         Please let us know if you would like to make an oral submission. Dates and time for this to be confirmed.       Yes       No         Disclaimer: all submissions [including name and contact details] are publicised and made available to elected members and the public. Personal information will be used for the administration of the consultation process. All information will be held by Wellington City Council, Wakefield Street and submitters have the right to access and correct personal information.         Section two - questions	Name of organisation					
Please let us know if you would like to make an oral submission. Dates and time for this to be confirmed.       Yes       No         Disclaimer: all submissions [including name and contact details] are publicised and made available to elected members and the public. Personal information will be used for the administration of the consultation process. All information will be held by Wellington City Council, Wakefield Street and submitters have the right to access and correct personal information.         Section two - questions       The Council has identified five options to resolve the damage to the Island Bay Seawall. Please indicate how you feel about each option below:         Strongly agree       Strongly disagree         Option 1       1       2       3       4       5         Option 2       1       2       3       4       5	Number of people whose views are represented by this submission:					
Disclaimer: all submissions [including name and contact details] are publicised and made available to elected members and the public. Personal information will be used for the administration of the consultation process. All information will be held by Wellington City Council, Wakefield Street and submitters have the right to access and correct personal information.   Section two - questions   The Council has identified five options to resolve the damage to the Island Bay Seawall. Please indicate how you feel about each option below:   Strongly agree   Option 1   0ption 2   1   2   3   4   5   0ption 2	How have you gathered these people's views?					
Disclaimer: all submissions [including name and contact details] are publicised and made available to elected members and the public. Personal information will be used for the administration of the consultation process. All information will be held by Wellington City Council, Wakefield Street and submitters have the right to access and correct personal information.   Section two - questions   The Council has identified five options to resolve the damage to the Island Bay Seawall. Please indicate how you feel about each option below:   Strongly agree   Option 1   0ption 2   1   2   3   4   5   0ption 2						
Disclaimer: all submissions [including name and contact details] are publicised and made available to elected members and the public. Personal information will be used for the administration of the consultation process. All information will be held by Wellington City Council, Wakefield Street and submitters have the right to access and correct personal information.   Section two - questions   The Council has identified five options to resolve the damage to the Island Bay Seawall. Please indicate how you feel about each option below:   Strongly agree   Option 1   0ption 2   1   2   3   4   5   0ption 2						
Disclaimer: all submissions [including name and contact details] are publicised and made available to elected members and the public. Personal information will be used for the administration of the consultation process. All information will be held by Wellington City Council, Wakefield Street and submitters have the right to access and correct personal information.   Section two - questions   The Council has identified five options to resolve the damage to the Island Bay Seawall. Please indicate how you feel about each option below:   Strongly agree   Option 1   0ption 2   1   2   3   4   5   0ption 2						
used for the administration of the consultation process. All information will be held by Wellington City Council, Wakefield Street and submitters have the right to access and correct personal information.  Section two – questions The Council has identified five options to resolve the damage to the Island Bay Seawall. Please indicate how you feel about each option below:    Strongly agree Strongly disagree   Option 1 1 2 3 4 5   Option 2 1 2 3 4 5	Please let us know if you would like to make an oral submission. Date	s and time for this to be	confirmed.	Yes	No	)
Strongly agree         Option 1       2       3       4       5         Option 2       1       2       3       4       5	used for the administration of the consultation process. All information will be held	nade available to elected me by Wellington City Council, V	mbers and the Vakefield Stree	public. Persor t and submitte	nal informatio ers have the ri	n will be ight to
Strongly agreeStrongly disagreeOption 112345Option 212345	Section two - questions					
agree         disagree           Option 1         1         2         3         4         5           Option 2         1         2         3         4         5		iland Bay Seawall. Pleas	e indicate ho	ow you feel	about each	-
Option 2 1 2 3 4 5						
	Option 1	1	2	3	4	5
Option 3 (1) 2 3 4 5	Option 2	1	2	3	4	5
	Option 3		2	3	4	5
Option 4 1 2 3 4 5	Option 4	1	2	3	4	5
Option 5 1 2 3 4 5	Option 5	1	2	3	4	5

Do you have any feedback or comments on the five options that have been identified?

(\*please indicate which option you are referring to)

.

ŀ

· · ,

. .

Do you have a preferred option and can you tell us more about why you chose your preferred option?

What are the things that are important to you in making your decision?

Do you have any alternative ideas about how to manage long-term coastal hazards in the area of the Island Bay Esplanade between Brighton Street and the southern end of Shorland Park?

۰.

,

1 · · · ·

Ł

L.

	1 1
	1 1 1
	1
	1 1 1
· · · ·	1
	, 1 1
ere - fasten here once folded	ן ייי 1 י
	1 1 1
· · · ·	1
	ł
vour comments. Please	1
on form by 10 November 2014.	1 1 1
	: ; ; ;
	1 1 1
2nd fold here	       
- 111	
CARRIED BY NEW ZEALA Prese (E)	/ 14
>>> GOT A QUESTION? VISIT WWW.NZPUST.CO. > 2/ ELA	ן   
	- ! !
	1
	1
	your comments. Please on form by 10 November 2014.

ŀ

## Island Bay Seawall: SUBMISSION FORM

.

Section one - your details		
We are keen to get your views on the options for the Island Bay sea	awall.	
You can have your say b <b>y</b> :		
<ul> <li>submitting online at Wellington.govt.nz</li> </ul>	• phoning us on 499 4444.	
<ul> <li>emailing a submission to islandbayseawall@wcc.govt.nz</li> </ul>	Submissions close at 5pm, Monday 10 November 2014.	
<ul> <li>completing this form and posting it using the FreePost form at the back of this booklet</li> </ul>		
Enter your name and contact details	and a second	
Mr Mrs Ms Miss Dr		
First name*	Last name	
LIGA	FALLEN	
Street address*	TOFET STRATH	TAPE
Phone/mobile Email	PIACE JOINTH	"hy c
• Mandatory fields		
l am making a submission 🛛 🗹 As an individual 🗌 On beha	alf of an organisation	
Name of organisation		
Number of people whose views are represented by this submission:		
How have you gathered these people's views?		
Please let us know if you would like to make an oral submission. Dat	tes and time for this to be confirmed. 🗌 Yes 🗌 No	
Disclaimer: all submissions {including name and contact details] are publicised and		e
used for the administration of the consultation process. All information will be hele access and correct personal information.	ld by Wellington City Council, Wakefield Street and submitters have the right to	
Section two - questions		
The Council has identified five options to resolve the damage to the option below:	Island Bay Seawall. Please indicate how you feel about each	
		ongly gree
Option 1	1 2 3 4	5
Option 2	1 2 3 4	5
Option 3		5
Option 4	1 2 3 4	5
Option 5	1 2 3 4	5)
	<u> </u>	

Do you have any feedback or comments on the five options that have been identified?

(\*please indicate which option you are referring to)

1

.

Do you have a preferred option and can you tell us more about why you chose your preferred option?

What are the things that are important to you in making your decision?

Do you have any alternative ideas about how to manage long-term coastal hazards in the area of the Island Bay Esplanade between Brighton Street and the southern end of Shorland Park?

f

		Ĵ
Do you have any other comments you would like to mak	e?	
	· · · ·	
		~
ist fo	ld here – fasten here once folded	
	·	
return this submiss	sion form by 10 November 2014.	
~ ~ ~ ~ ~ ~ ~ ~ ~ ~ ~ ~ ~ ~ ~ ~ ~ ~ ~ ~	2nd fold here	_
FreePost Authority Number 2199		
Absolutely Positively <b>Wellington</b> City Council	CARRIED BY NEW ZEALA Pree	
wenington City Council		į
Wellington City Council Me Heke Ki Pöneke	>>> GOT A QUESTION? VISIT WWW.NZPOST.CO.N是小匙)	ز نر
	>>> GOT A QUESTION? VISIT WWW.NZPOST.CO.NECHEI	ز لر
Me Heke Ki Pôneke FreePost Island Bay Seawall (COP001)	>>> GOT A QUESTION? VISIT WWW.NZPOST.CO.NE/HE	.) ЦА
Me Heke Ki Pôneke FreePost Island Bay Seawall (COP001) Wellington City Council	>>> GOT A QUESTION? VISIT WWW.NZPOST.CO.NE/HE	ر 1
Me Heke Ki Pôneke FreePost Island Bay Seawall (COPO01) Wellington City Council PO Box 2199	>>> GOT A QUESTION? VISIT WWW.NZPOST.CO.NE/HE	.) ЦА
Me Heke Ki Pôneke FreePost Island Bay Seawall (COP001) Wellington City Council	>>> GOT A QUESTION? VISIT WWW.NZPOST.CO.NE/HE	) []A
Me Heke Ki Pôneke FreePost Island Bay Seawall (COPO01) Wellington City Council PO Box 2199	>>> GOT A QUESTION? VISIT WWW.NZPOST.CO.N∎∠HE	ز تر <u>ا</u>

### 

## Island Bay Seawall: SUBMISSION FORM

Section one - your details		N. F. S. R.			
We are keen to get your views on the options for the Island Bay so	eawall.		S.P.S.K		Mark Cost
You can have your say by:					
<ul> <li>submitting online at Wellington.govt.nz</li> </ul>	• phoning us on 499	4444.			
<ul> <li>emailing a submission to islandbayseawall@wcc.govt.nz</li> </ul>	Submissions close at 5	ipm, Monda	y 10 Novem	ber 2014.	
completing this form and posting it using the FreePost form at					
the back of this booklet					
Enter your name and contact details	S. S. S. S. S. S. S.				
Mr Mrs Ms Miss Dr					
First name*	Last name				
STAN	SZALKO	ows	KI		
Street address*					
25 Southern cross	GRES				
Phone/mobile Email			1		
Cau	vard@sli-	gsho	t. Ce	».nz	-
* Mandatory fields					
I am making a submission 🛛 🕅 As an individual 🗌 On bel	nalf of an organisation				
and a second					
Name of organisation					
Number of people whose views are represented by this submission	. (				
How have you gathered these people's views?					
				/	
Please let us know if you would like to make an oral submission. Da	ites and time for this to be	e confirmed.	Yes	No	)
Disclaimer: all submissions [including name and contact details] are publicised ar	nd made available to elected me	embers and the	public. Perso	nal informatic	n will be
used for the administration of the consultation process. All information will be he access and correct personal information.					
	Contract of the second s				
Section two - questions			a hann a she		No Sale Pro
The Council has identified five options to resolve the damage to the	e Island Bay Seawall. Pleas	se indicate h	ow you feel	about each	n
option below:					
	Strongly agree				Strongly disagree
Option 1	1	$(\mathcal{D})$	3	4	5
Option 2	1	2	3	4	5
Option 3	(T)	2	3	4	5
Option 4	1	2	3	4	5
					~
Option 5	1	2	3	4	(5)

Do you have any feedback or comments on the five options that have been identified?

· ·

. •

.

(\*please indicate which option you are referring to)

•

. . . . . . .

.

Do you have a preferred option and can you tell us more about why you chose your preferred option?

What are the things that are important to you in making your decision?

Do you have any alternative ideas about how to manage long-term coastal hazards in the area of the Island Bay Esplanade between Brighton Street and the southern end of Shorland Park?

1

\* \* \* \*

.

Do you have any other comments you would like to	o make?
******	1st fold here - fasten here once folded
Thank yo	u for your comments. Please
return this Subli	nission form by 10 November 2014.
return this Subi	nission form by 10 November 2014.
return this Subh	nission form by 10 November 2014.
	nission form by 10 November 2014.
	nission form by 10 November 2014.
	2nd fold here
FreePost Authority Number 2199	
FreePost Authority Number 2199	
	2nd fold here
FreePost Authority Number 2199 Absolutely Positively <b>Wellington</b> City Council	2nd fold here CARR J.ED BY NEW ZEAL THE CONTACT STATES 3
FreePost Authority Number 2199 Absolutely Positively <b>Wellington</b> City Council Me Heke Ki Põneke FreePost Island Bay Seawall (COPO	2nd fold here CARR J.E.D. BY NEW ZEAL THE BY SOLE TO 3 >>> GOT A QUEST JON? VISIT WWW. NZPOST. CD. Z
FreePost Authority Number 2199 Absolutely Positively Wellington City Council Me Heke Ki Pöneke FreePost Island Bay Seawall (COPO Wellington City Council	2nd fold here CARR J.E.D. BY NEW ZEAL THE BY SOLE TO 3 >>> GOT A QUEST JON? VISIT WWW. NZPOST. CD. Z
FreePost Authority Number 2199 Absolutely Positively <b>Wellington</b> City Council Me Heke Ki Põneke FreePost Island Bay Seawall (COPO	2nd fold here CARR J.E.D. BY NEW ZEAL THE BY SOLE TO 3 >>> GOT A QUEST JON? VISIT WWW. NZPOST. CD. Z
FreePost Authority Number 2199 Absolutely Positively <b>Wellington</b> City Council Me Heke Ki Pöneke FreePost Island Bay Seawall (COPO Wellington City Council PO Box 2199	2nd fold here CARR J.E.D. BY NEW ZEAL THE BY SOLE TO 3 >>> GOT A QUEST JON? VISIT WWW. NZPOST. CD. Z

### Island Bay Seawall: SUBMISSION FORM

357

Section one - your details					
We are keen to get your views on the options for the Island Bay seaw	all.				
You can have your say by:					
submitting online at Wellington.govt.nz	phoning us on 499	4444.			
emailing a submission to islandbayseawall@wcc.govt.nz	Submissions close at 5	pm, Monda	y 10 Noven	1be <b>r 2014</b> ,	
<ul> <li>completing this form and posting it using the FreePost form at the back of this booklet</li> </ul>					
Enter your name and contact details					
Mr Mrs Ms Miss Dr					
First name*	st name				
Douglas	Jan Bohe	eme	Λ		
Street address#	······································				·····
/	Whive Bag	<i>f</i>			
Phone/mobile Email	· · · ·				]
027 4450033 doug.	Ub QXKg	. (0.	12		
* Mandatory fields	e				
I am making a submission 🛛 As an individual 🗌 On behalf	of an organisation		*****		]
Name of organisation					
Number of people whose views are represented by this submission:	1				
How have you gathered these people's views?					
Please let us know if you would like to make an oral submission. Dates	and time for this to be	confirmed.	Yes	: CNO	
Disclaimer: all submissions [including name and contact details] are publicised and ma used for the administration of the consultation process. All information will be held by	ade available to elected me Wellington City Council M	mbers and the Jakefield Stree	e public. Perso	nal information	ı will be
access and correct personal information.	recting to in city council, i				Jur to
Section two - questions					
The Council has identified five options to resolve the damage to the Isla	and Bay Seawall, Pleas	e indicate h	ow <b>v</b> ou feel	l about each	
option below:	·····, ·····		··· j · · ·		
	Strongly agree				Strongly disagree
Option 1	1	2	3	6	5
Option 2	1	2	3	4	5
Option 3	$\bigcirc$	2	3	4	5
Option 4	1	2	3	4	Ð
Option 5	1	2	3	4	G
				•	

.

Do you have any feedback or comments on the five options that have been identified?

35

(\*please indicate which option you are referring to)

Do you have a preferred option and can you tell us more about why you chose your preferred option?

What are the things that are important to you in making your decision?

Theferred oftion 3. - It's the best Compromise between cating with heavy traffic on the Parade and preserving the current Character if the Esplande. I It has minimal import on existing residents of Reef and Treat Stre. Do you have any alternative ideas about how to manage long-term coastal hazards in the area of the Island Bay Esplanade between Brighton Street and the southern end of Shorland Park?

Do you have any other comments yo	ou would like to make?
-----------------------------------	------------------------

Thank you for your comments. Please return this submission form by 10 November 2014.

1st fold here - fasten here ance folded

2nd fald here CARRIED BY NEW ZEALAND POST 610-13 FreePost Authority Number 2199 Absolutely Positively >>> GOT A QUESTION? FITCO. << Wellington City Council Me Heke Ki Pôneke

FreePost Island Bay Seawall (COPO01) Wellington City Council PO Box 2199 Wellington 6140

Å

# Island Bay Seawall: SUBMISSION FORM

Section one - your details					
We are keen to get your views on the options for the Island Bay sea	wall.				
<ul> <li>You can have your say by:</li> <li>submitting online at Wellington.govt.nz</li> <li>emailing a submission to islandbayseawall@wcc.govt.nz</li> <li>completing this form and posting it using the FreePost form at the back of this booklet</li> </ul>	• phoning us on 499 Submissions close at 5		10 Novem	ber 2014.	
Enter your name and contact details					
JIII Street address* 18 DERWENT STREET ISL Phone/mobile Email 04 3936729 JIIIg * Mandatory fields	Last name O'BRIEN AND BAY rae 1807 a ow lami If of an organisation	<u> </u>	ill	com	
Please let us know if you would like to make an oral submission. Data Disclaimer: all submissions [including name and contact details] are publicised and used for the administration of the consultation process. All information will be held access and correct personal information. Section two - questions The Council has identified five options to resolve the damage to the lo option below:	I made available to elected mo d by Wellington City Council, ' Island Bay Seawall. Plea	embers and the Wakefield Stree	t and submitt	nal informatic ers have the r	n will be ight to
	Strongly agree				Strongly disagree
Option 1	1	2	3	4	5
Option 2	1	2	3	4	5
Option 3	1	2	3	4	5
Option 4	1	2	3	4	5
Option 5	1	2	3	4	(5)

Do you have any feedback or comments on the five options that have been identified?

(\*please indicate which option you are referring to)

Opt 3. is my preferred option even though it doesn't take into account the predicted ioo year waterize. It does newere improve the curve of the beach, Keeps the scenic coantal road intact, has room for a sea wall (see spin and also removes the tolet block which has been allewed to be redained by send. It requires less sand. I is expected to last many decades.

a huge amount al additional Sond - this can't be good for the existing sea bed.

opt 4 does give the best solution to the locyear pedicted rise of the water buil diverts traffic away from the scenic rate, reduces parking ensiderably directs traffic to a t interreaction where it is difficult to see cars coming an parked cars of the park mess screen cars coming dum the Daraded from the Esplanadie through the cutting of Remaining the park wees in not ion option to the this problem. Do you have a preferred option and can you tell us more about why you chose your preferred option?

What are the things that are important to you in making your decision?

the wall. From my here / driving around the coastal suburbs I have observed that people congregate along the wide cerved arginal worth ( Island Bay, Lyan By) They donot do this by the centrete block walls or where there is no wall of Sectar. Thy lean on, sit on use a atisk, I walk on there original walk. The wall-gives, in Island Bay (& hyall Buy) Shelter Irom the Norhelies - when this after were I surry, on the beach side. They are on asset to the community, a part Associal gathery building, bands. I think I is really important to in a similar or the original wall.

358

Do you have any alternative ideas about how to manage long-term coastal hazards in the area of the Island Bay Esplanade between Brighton Street and the southern end of Shorland Park?

Filmer Standard Filmer Web Landard Standard

une en la calenda par classica da Tinan S. S.

Do you have any other comments you would like to make?

Thanks for taking the time, expense to seek art people's views/give information.

358

### Thank you for your comments. Please return this submission form by 10 November 2014.

1st fold here - fasten here once folded

2nd fold here CARRIED BY NEW ZEALAND POST 610-13 FreePost Authority Number 2199 >>> GOT A QUESTION? VFFC Absolutely Positively Wellington City Council Me Heke Ki Pôneke

FreePost Island Bay Seawall (COP001) Wellington City Council PO Box 2199 Wellington 6140

### Island Bay Seawall: SUBMISSION FORM

i.

359

Section one – your details	
We are keen to get your views on the options for the Island Bay sea	invall. Invall.
You can have your say by:	
<ul> <li>submitting online at Wellington.govt.nz</li> </ul>	• phoning us on 499 4444.
<ul> <li>emailing a submission to islandbayseawall@wcc.govt.nz</li> </ul>	Submissions close at 5pm, Monday 10 November 2014.
• completing this form and posting it using the FreePost form at	
the back of this booklet	
Enter your name and contact details	<u>in nahada na transmisi na sana na na na hara sa ta tao na sina s</u>
Mr Mrs Ms Miss Dr	
First name*	
Kay	14th
Street address*	
L'LA Melvose Kol	Southgate,
Phone/mobile Email	
• Mandatory fields	If of an organisation
Name of organisation	
Number of people whose views are represented by this submission:	
How have you gathered these people's views?	
Please let us know if you would like to make an oral submission. Dat	es and time for this to be confirmed. 🗌 Yes 🛛 No
Disclaimer: all submissions [including name and contact details] are publicised and	i made available to elected members and the public. Personal information will be
used for the administration of the consultation process. All information will be held access and correct personal information.	d by Wellington City Council, Wakefield Street and submitters have the right to
Section two – questions	
The Council has identified five options to resolve the damage to the option below:	Island Bay Seawall. Please indicate how you feel about each
	Strongly Strongly
Outline 1	agree disagree
Option 1	
Option 2	1 2 3 4 (5)
Option 3	$\begin{pmatrix} 1 \\ 2 \\ 1 \\ 2 \\ 3 \\ 4 \\ 5 \\ 6 \\ 6 \\ 6 \\ 6 \\ 6 \\ 6 \\ 6 \\ 6 \\ 6$
Option 4	
Option 5	1 2 3 4 5

Do you have any feedback or comments on the five options that have been identified?

(\*please indicate which option you are referring to)

.

. .

.

ų.

Do you have a preferred option and can you tell us more about why you chose your preferred option?

What are the things that are important to you in making your decision?

Do you have any alternative ideas about how to manage long-term coastal hazards in the area of the Island Bay Esplanade between Brighton Street and the southern end of Shorland Park?

÷

.

• • •

¥

35 Do you have any other comments you would like to make? 1st fold here - fasten here once folded . . . Thank you for your comments. Please return this submission form by 10 November 2014. 2nd fold here ~ ~ ~ ~ ~ ~ ~ ~ ~ ~ FreePost Authority Number 2199 **Absolutely Positively** CARRIED BY NEW ZEALF Wellington City Council Me Heke Ki Pôneke >>> GOT A QUESTION? VISIT WWW.NZPOST.CO.N FreePost Island Bay Seawall (COP001) Wellington City Council PO Box 2199 Wellington 6140

Option 4

Option 5

ection one - your details	
Ve are keen to get your views on the options for the Island Bay se	eawall.
'ou can have your say by:	
submitting online at Wellington.govt.nz	• phoning us on 499 4444.
emailing a submission to islandbayseawall@wcc.govt.nz	Submissions close at 5pm, Monday 10 November 2014.
completing this form and posting it using the FreePost form at the back of this booklet	
nter your name and contact details	
Mr Mrs Ms Miss Tr	
irst name*	Last name
Geoff	TOMLIN
treet address*	T-0
54 Fobisher Street,	Island Bay, WELLINGTONGO omlin@xtra.co.nz
hone/mobile Email	1: O t
04 383 5143 gt	omlin@xTTa.co.nZ
Mandatory fields	
am making a submission 🗹 As an individual 🗌 On beh	half of an organisation
lame of organisation	
	ONE
lumber of people whose views are represented by this submission	ONE
low have you gathered these people's views?	
lease let us know if you would like to make an oral submission. Da	ates and time for this to be confirmed. 🗌 Yes 🗹 No
<b>isclaimer:</b> all submissions [including name and contact details] are publicised an sed for the administration of the consultation process. All information will be he ccess and correct personal information.	nd made available to elected members and the public. Personal information will be eld by Wellington City Council, Wakefield Street and submitters have the right to
ection two - questions	
he Council has identified five options to resolve the damage to the ption below:	e Island Bay Seawall. Please indicate how you feel about each
	Strongly Strongly agree disagree
Option 1	1 2 3 4 5
Option 2	1 2 3 4 5
Detion 3	

360

n.

-1

-1

3

3

5

5

2

end.

Do you have any feedback or comments on the five options that have been identified?

(\*please indicate which option you are referring to)

Of the five options shown, the only viable one 15 option 3: relocate the wall and The Esplanade further inland - following the natural contour of the beach. Option I will not work, supply because at sometime in the next 100 years, it is very likely the wall would again be under mined by storm wave-action. option 2 is impractical. A few mild storms will soon erade all the introduced sand and by 2025 we will be back to the present beach contours. Never try to fight the lows of nature o option 4 15 not practical. Redirecting all The Egplanade traffic on to Reef Street on a permanent basis has the following hazards; 1. It would then have to make another tum at The Parade/Reef Speet intersection, which is also used as a bus turning area, and: 2. It would also have to negotiate the nerrow part of The Parade at its intersection with mene Tenace. Option 5 15 again not practical. This takes The Esplanade traffic through the quiet residential streets (Trent Sheet or Brighton Steet) and would have the same problems as option 4. There is also a considerable narrowing of Brighton Speet at its north

Do you have a preferred option and can you tell us more about why you chose your preferred option?

What are the things that are important to you in making your decision?

There are other options - such as sheet-piling, etc - which would almost guarantee the permanence of the seawall against storm wave-action, but these would compromise the visual and amenity aspects of Island Bay beach, and should not be considered. My preferred option 15 3, supply so that we would be going along with the forces of nature, and not fighting them (which is what the present sea well has done for many years, quibe successfully, intel it finally geve up in Jame 2013).

Do you have any alternative ideas about how to manage long-term coastal hazards in the area of the Island Bay Esplanade between Brighton Street and the southern end of Shorland Park?

No.

적 이야지 한 것 같은 것 같은 환자님께도 이렇게 이상 전문을 주셨다.

ALEN CALLER LARGE AND ALEN AND ALEN AND ALENCE ALENCE

Do you have any other comments you would like to make?

1st fold here - fasten here once folded

# Thank you for your comments. Please return this submission form by 10 November 2014.

2nd fold here

FreePost Authority Number 2199

Absolutely Positively Wellington City Council Me Heke Ki Põneke

36

ď

FreePost Island Bay Seawall (COP001) Wellington City Council PO Box 2199 Wellington 6140

\_\_\_\_\_

## Island Bay Seawall: SUBMISSION FORM

Y

	Sur may code				)	
Section one - your details	a for a second to					
We are keen to get your views on the options for the Island	l Bay seawall.					
You can have your say by:						
submitting online at Wellington.govt.nz	<ul> <li>phoning us on 499</li> </ul>	4444.				
emailing a submission to islandbayseawall@wcc.govt.nz	Submissions close at 5	Submissions close at 5pm, Monday 10 November 2014.				
<ul> <li>completing this form and posting it using the FreePost f the back of this booklet</li> </ul>	orm at					
Enter your name and contact details						
Mr Mrs Ms Miss	Dr					
First name*	Last name					
Demetra	De Curo	ono				
Street address*	Se Mg	Jus				
52 Eden Street Taked	Rey Maller	aton	602	2		
Phone/mobile Email	Jung, V Verm	gian	002	0		
0212920944						
* Mandatory fields						
I am making a submission As an individual	On behalf of an organisation					
Name of organisation						
Number of people whose views are represented by this subr	nission:					
How have you gathered these people's views?						
			_	_	/	
Please let us know if you would like to make an oral submiss	ion. Dates and time for this to be	confirmed	Yes		0	
Disclaimer: all submissions [including name and contact details] are publ	icised and made available to elected me	mbers and th	e public. Perso	nal information	on will be	
used for the administration of the consultation process. All information w access and correct personal information.	vill be held by Wellington City Council, V	Vakefield Stre	et and submitt	ers have the	right to	
Section two - questions			1	18 50	10000	
The Council has identified five options to resolve the damage option below:	e to the Island Bay Seawall. Pleas	e indicate h	now you fee	l about eac	h	
	Strongly				Strongly	
	agree	and of a straight			disagree	
Option 1	1	2	3	4	5	
Option 2	1	2	3	4	5	
Option 3	1	2	3	4	5	
Option 4	1	2	3	4	5	
Option 5	1	2	3	4	(5)	

Do you have any feedback or comments on the five options that have been identified?

362

(\*please indicate which option you are referring to)

5. F.

Do you have a preferred option and can you tell us more about why you chose your preferred option?

362

What are the things that are important to you in making your decision?

Do you have any alternative ideas about how to manage long-term coastal hazards in the area of the Island Bay Esplanade between Brighton Street and the southern end of Shorland Park?

362 Do you have any other comments you would like to make? road GOSUTO Park to make more user friendly do stathmore parts (behind Scotts College) is exe especial then one child. More have toddler sections in close proximite into joint 13 a bad idea ecase childre aron 1st fold here - fasten here once folded

# Thank you for your comments. Please return this submission form by 10 November 2014.

2nd fold here

FreePost Authority Number 2199

Absolutely Positively Wellington City Council Me Heke Ki Pôneke CARRIED BY NEW ZEALAND POST 610-13 07 NOV 14

d

FreePost Island Bay Seawall (COP001) Wellington City Council PO Box 2199 Wellington 6140

### Island Bay Seawall: SUBMISSION FORM

Section one - your details					
We are keen to get your views on the options for the Island Bay seawal	L.				
You can have your say by:					
submitting online at Wellington.govt.nz	phoning us on 499	4444.			
emailing a submission to islandbayseawall@wcc.govt.nz	bmissions close at 5	pm, Monday	/ 10 Novem	ber 2014.	
<ul> <li>completing this form and posting it using the FreePost form at the back of this booklet</li> </ul>					
Enter your name and contact details					
🗌 Mr 🛄 Mrs 🗌 Ms 🛄 Miss 🔂 Dr					
First name*	name				
STRA	nor (té	-			
Street address*					
NO NIMPE OFFICE					
Phone/mobile Email	Maria -	$\gamma_{ab}$		1 00	
	ilochec	UGR	$(\alpha)$	rcc	m
* Mandatory fields		Ŷ			
I am making a submission 🗹 As an individual 🗌 On behalf of	an organisation				
Name of organisation				<b></b>	
Number of people whose views are represented by this submission:	3				
How have you gathered these people's views?					
Ru aparte la la Decia	4				
by spearing to their					
<b>y</b>					
Please let us know if you would like to make an oral submission. Dates an	id time for this to be	<b>co</b> nfirmed.	🗌 Yes		)
Disclaimer: all submissions [including name and contact details] are publicised and made	e available to elected me	nbers and the	public. Persor	al informatio	n will he
used for the administration of the consultation process. All information will be held by W access and correct personal information.	/ellington City Council, W	akefield Stree	and submitte	ers have the ri	ight to
Section two - questions		16 A. A.			
The Council has identified five options to resolve the damage to the Island option below:	d Bay Seawall. Pleas	e indicate ho	ow you feel	about each	1
	Strongly agree				Strongly disagree
Option 1	(1)	2	3	4	5
Option 2	1	2	3	4	<u>(</u> )
Option 3	(Ť)	2	3	4	5
Option 4	1	$\overline{(2)}$	3	4	5
Option 5	1	2	3	4	$\overline{(5)}$

(5)

Do you have any feedback or comments on the five options that have been identified?

(\*please indicate which option you are referring to)

Option & appears like a good ited. reservations include increased ongo? das especially heavy duby lane) up past eef street where children play. Also knock on effect of arting man daw up Trent and Brighten Steet - streets which de already used by people as a 'cut. Unough ' option. Also lunderstand that the pits of money to execute aption came and apperent sames - has well misk managed and what mpact mil and have an Gneliness for completion? loss of puncing arrived this plan/ area nicy care problemes, periculary for unediate residents.

36 Section two - questions (continued) Do you have a preferred option and can you tell us more about why you chose your preferred option? What are the things that are important to you in making your decision? Traffic safety for pedesmans/families. Trapic plan, and speed around play areas and in small read, eg Brighton Street. Enjouring that there is enough space fer apoils and pedestrians (option 4). Do you have any alternative ideas about how to manage long-term coastal hazards in the area of the Island Bay Esplanade between Brighton Street and the southern end of Shorland Park? More prection for sand duches. (a) (() × 5) · 학교에 등 · 기만, 후 한 주 운영한 나는 한 나중 가격 바라지? 10 考望的10.00 m 10.1 一, 128, 200

363

ø

Do you have any other comments you would like to make?

It's a posible experience to be consulted and have a say in the prozess 1st fold here - fasten here once folded

## Thank you for your comments. Please return this submission form by 10 November 2014.

2nd fold here CARRIED BY NEW ZEALAND POST 610-13 FreePost Authority Number 2199 >>> GOT A RUESTION? FICE Absolutely Positively Wellington City Council Me Heke Ki Pôneke FreePost Island Bay Seawall (COP001) Wellington City Council PO Box 2199 Wellington 6140

Section one - your details		1.24		Sect 2	
We are keen to get your views on the options for the Island Bay se	awall.				
<ul> <li>You can have your say by:</li> <li>submitting online at Wellington.govt.nz</li> <li>emailing a submission to islandbayseawall@wcc.govt.nz</li> <li>completing this form and posting it using the FreePost form at</li> </ul>	<ul> <li>phoning us on 499</li> <li>Submissions close at 5</li> </ul>		ny 10 Novem	ber 2014.	
the back of this booklet					
Enter your name and contact details					
Mr Mrs Ms Miss Dr					
First name*	Last name				
Grant	Steaver				
Street address*	00000				
15 Valley St, Island Bay					
Phone/mobile Email		in manufalini s			
grant	shearer 56@	hotm	41.000	m	
* Mandatory fields					
I am making a submission 🛛 🖾 As an individual 🗌 On beh	alf of an organisation				
Name of organization					
Name of organisation	· · · · · · · · · · · · · · · · · · ·				
Number of people whose views are represented by this submission:					
How have you gathered these people's views?					
Please let us know if you would like to make an oral submission. Dat	tes and time for this to be	confirmed.	Yes	No	
Disclaimer: all submissions [including name and contact details] are publicised an	d made available to elected me	mbers and the	e public. Perso	nal information	will be
used for the administration of the consultation process. All information will be hel access and correct personal information.	d by Wellington City Council, W	/akefield Stre	et and submitt	ers have the rig	jht to
Continue questions	and the second second	-	-	10	
Section two - questions		NC 1			
The Council has identified five options to resolve the damage to the option below:	Island Bay Seawall. Pleas	e indicate h	iow you feel	about each	
option below:	Strongly				Strongly
	agree				Strongly disagree
Option 1	1	2	3	(4)	5
Option 2	1	(2)	3	4	5
Option 3	(1)	2	3	4	5
Option 4	1	2	3	4	5
Option 5	1	2	3	4	5

Do you have any feedback or comments on the five options that have been identified?

(\*please indicate which option you are referring to)

I believe waintaining some kind of thorough fare abygnde the beach is important and wainstains trafficiable options for vebicles, as per options 1-3. I believe Option 5 will beduce accessibility to the beach on one level by reducing particing tess vehicle access. I also believe option 5 will introduce a bazard

I also believe option of will introduce a bazard to gwall children by allowing access to the say via the parts.

Option of I believe is also less desivable for the versions stated above

Option 3 provides some resilience with regard to road wantenerse with the seawall worked back. I also think access to the beach is wantened Via the Busting road and this option also wantand easy thoroughture to other costal area

Do you have a preferred option and can you tell us more about why you chose your preferred option?

What are the things that are important to you in making your decision?

Option 3 -· Marotanos existing voal · Provides wore lead

\* Hoves wall back to provide more vesilence in the aven

364

· accounts for climate change

Do you have any alternative ideas about how to manage long-term coastal hazards in the area of the Island Bay Esplanade between Brighton Street and the southern end of Shorland Park?

CREATED BY NEW JERLAND PIST 610-13 07 160

(123) TA BALLAND PLANT WAY TRANSPORT OF NOT DECK.

Do you have any other comments you would like to make?

Samalso concerved about the ground state of the coastal void vound Island Bay, Owno Bay, Hargetton Ba What is in the Annual Plans to address resilvence of the coastal voud around the south coast? 1st fold here - fasten here once folded

36

## Thank you for your comments. Please return this submission form by 10 November 2014.

2nd fold here CARRIED BY NEW ZEALAND POST 610-13 07 NOV 14 FreePost Authority Number 2199 Absolutely Positively >>> GOT A QUESTION? Wellington City Council Me Heke Ki Põneke

FreePost Island Bay Seawall (COP001) Wellington City Council PO Box 2199 Wellington 6140

3	65

Section one - your details					
We are keen to get your views on the options for the Island Bay sea	wall.				
You can have your say by:					
<ul> <li>submitting online at Wellington.govt.nz</li> </ul>	<ul> <li>phoning us on 499 4</li> </ul>	444.			
<ul> <li>emailing a submission to islandbayseawall@wcc.govt.nz</li> </ul>	Submissions close at 5p	n, Monday 1	0 Novemb	er 2014.	
<ul> <li>completing this form and posting it using the FreePost form at</li> </ul>					
the back of this booklet					
Enter your name and contact details					
🗌 Mr 📝 Mrs 🗌 Ms 🗌 Miss 🗌 Dr					
First name*	Last name				
LUISA	RHOCCO	7		1	
Street address*					/
341 THE PARADE 1	SLAND	BAY	Wa	2701	
Phone/mobile Email					
04 3837531					
* Mandatory fields					
I am making a submission 🛛 As an individual 🗌 On beha	alf of an organisation				
Name of organisation					
Number of people whose views are represented by this submission:					
How have you gathered these people's views?					
Please let us know if you would like to make an oral submission. Da	tes and time for this to be	confirme <b>d</b> .	🗌 Yes	L No	
Disclaimer: all submissions [including name and contact details] are publicised an	d made available to elected men	nbers and the p	ublic. Person	al informatio	n will be
used for the administration of the consultation process. All information will be he access and correct personal information.	ום של איפונותקנטה כונא כסטווכוג, אי	akenetu street		a si nave the h	gint to
Continue qualitant					
Section two - questions					
The Council has identified five options to resolve the damage to the	Island Bay Seawall. Please	e indicate ho	w you feel	about each	l
option below:	Strongly				Strongly
	agree				disagree
Option 1	1	2	3	4	5
Option 2	1	2	3	4	5
Option 3	(1)	2	3	4	
Option 4	1	2	3	4	5
Option 5	1	2	3	4	(5)

Do you have any feedback or comments on the five options that have been identified?

365

(\*please indicate which option you are referring to)

Do you have a preferred option and can you tell us more about why you chose your preferred option?

What are the things that are important to you in making your decision?

Do you have any alternative ideas about how to manage long-term coastal hazards in the area of the Island Bay Esplanade between Brighton Street and the southern end of Shorland Park?

	36
Do you have any other comments you would like to make?	

#### 1st fold here - fasten here once folded

# Thank you for your comments. Please return this submission form by 10 November 2014.

	2nd fold here
FreePost Authority Number 2199	CARRIED BY NEW ZEALAND POST 610-13 D6 NOV 14
Absolutely Positively Wellington City Council Me Heke Ki Põneke	>>> GOT A QUESTION? SFICE IN TO NZALEL (K(
FreePost Island Bay Seawall (COPO01) Wellington City Council PO Box 2199	

Wellington 6140

Г

Section one - your details				HO I	
We are keen to get your views on the options for the Island Bay se	eawall.				
You can have your say by:					
<ul> <li>submitting online at Wellington.govt.nz</li> </ul>	<ul> <li>phoning us on 499 4</li> </ul>	1444.			
<ul> <li>emailing a submission to islandbayseawall@wcc.govt.nz</li> </ul>	Submissions close at 5p	m, Mond	ay 10 Novemi	ber 2014.	
<ul> <li>completing this form and posting it using the FreePost form at</li> </ul>					
the back of this booklet					
Enter your name and contact details					3
Mr Mrs Ms Miss Dr					
First name*	Last name				
DANIBL	NERT	1			
Street address*	INFFF	/			
2 SEVERN & ISLAND	BAY IN	BUIL	leton	L	
Phone/mobile / Email	- ( / V	r or			
021 420 338 DANIE	- PNEELY G	Gr	letor Iail· ca	om	
* Mandatory fields					
I am making a submission 🛛 🕅 As an individual 🛛 🗌 On beh	half of an organisation			-	
Name of organization					
Name of organisation					
Number of people whose views are represented by this submission	. 4				
	S				
How have you gathered these people's views?	ob unit.				
Please let us know if you would like to make an oral submission. Da	ates and time for this to be	confirmed	d. 🕅 Yes	No.	)
Disclaimer: all submissions [including name and contact details] are publicised ar	nd made available to elected men	nbers and t	he public. Persor	nal informatio	n will be
used for the administration of the consultation process. All information will be he access and correct personal information.	eld by Wellington City Council, W	akefield Str	eet and submitte	ers have the r	ight to
		1 - 1 - 1	3-21-7-		100
Section two - questions			31-37 A.	1	
The Council has identified five options to resolve the damage to the	e Island Bay Seawall. Please	e indicate	how you feel	about each	12
option below:	Strongly				Strongly
	agree				disagree
		2	3	(4)	
Option 1	1	-	3	0	5
Option 1 Option 2	1	2	3	4	5
					4-
Option 2	1	2	3	4	5

Do you have any feedback or comments on the five options that have been identified?

(\*please indicate which option you are referring to)

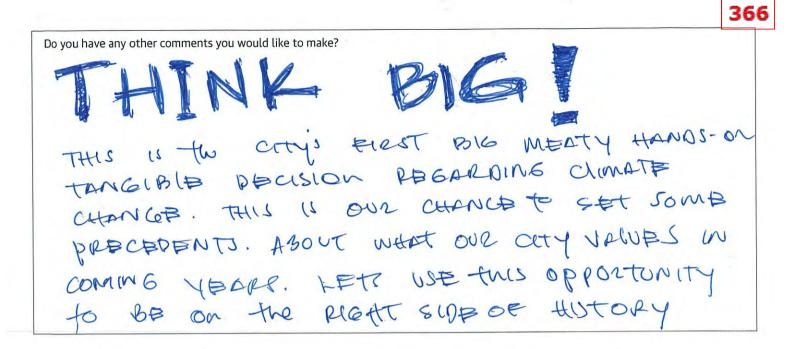
WE ARE IN Support OF option Four AU It Will provide the communities of WELLINGTON City - AND the WIDER PEGION-A UNIQUE AND PUNAMIC ANEA ON the south coest. Further, option 4 Is the RETTER LONG-TERM INVESTMENT For the city.

366

Although option 3 How MERIT, it bots not superclently abortous the challoward posto by climate and AND the NEW coastal legislation possed in 2010. Further, it DOES Not align as WELL as option 4 with REGARD to the city's growing Emphasis on PESILIENCE.

WE BELIEVE options 1 & 2 AZE ONBETLY SHOZT SIGHTED FROM AN ASSET MANAGEMENT point OF VIEW WHILE OPTION 5 (MIHILE APPEDING IN MONY WEYS) HAS THE POTENTIEL TO CAUSE TOO BIG & DURUPTION TO THE NELGHBOULHOOD AND TEAMSPORT USERS.

9NIZTW# 366 inadat · 919 JNITL anott 4M 220 Section two - questions (continued) 500 Do you have a preferred option and can you tell us more about why you chose your preferred option? What are the things that are important to you in making your decision? PROVIDES & GOOD BALANCE option 4 BETWEEN community impacts in the 7 present and Euture while Also OPENING UP & SCOPE OF POSSIBILITY THAT COULD TRANSFORM the south CODIT. A part that SEAMLEUSLY CONNECTT to the WATER COULD HAVE ANY NUMBER OF NATURAL & MON-MADE metaj ATTRACTIONS Boilt into it. LETS DECISIONS ABOUT WHAT COULD BB IN the EUTURE AND WHET DECISION IS BEST BASED ON the HAZELOS THIS ASSET Do you have any alternative ideas about how to manage long-term coastal hazards in the area of the Island Bay Esplanade between Brighton Street and the southern end of Shorland Park? WHAT ARE OTHER PROGRESSIVE -CITIES POING IN THIS SPACE? < 1 SEE Excraples FROM NEW 2 York south to FLORIDA. OF artifs \* C LEVERGING the Built in RESilience < ( MOTHER NATURE PROVIDEJ. LETS BE A CITY that MAKES BOD AND SOLID DECISIONS ON EXIDENCE AND INSPIRATION COMPONE PATHER THAN MOINTAINING & TIME CAPJUEL. ç DID WELLWGTON RENEW ITSELF = WHY the Gois & To's MI259the 1st PICCE ??



1st fold here - fasten here once folded

## Thank you for your comments. Please return this submission form by 10 November 2014.

2nd fold here

FreePost Authority Number 2199

Absolutely Positively Wellington City Council Me Heke Ki Pöneke CARRIED BY NEW ZEALAND POST

FreePost Island Bay Seawall (COP001) Wellington City Council PO Box 2199 Wellington 6140

Section one - your details		1.1.4			
We are keen to get your views on the options for the Island Bay sea	awall.				
<ul> <li>You can have your say by:</li> <li>submitting online at Wellington.govt.nz</li> <li>emailing a submission to islandbayseawall@wcc.govt.nz</li> <li>completing this form and posting it using the FreePost form at the back of this booklet</li> </ul>	<ul> <li>phoning us on 499 4</li> <li>Submissions close at 5p</li> </ul>		0 Novemb	er 2014.	
Enter your name and contact details					
Phone/mobile Email O4 801 8722 * Mandatory fields	Last name MU VICTORIA	OLL ( WEL	2	570~	
Please let us know if you would like to make an oral submission. Dat <b>Disclaimer:</b> all submissions [including name and contact details] are publicised and used for the administration of the consultation process. All information will be hel access and correct personal information.	I made available to elected mer	nbers and the pu			n will be
Section two - questions	WEAR Y REAL	and an	di		2-1-2
The Council has identified five options to resolve the damage to the option below:	Island Bay Seawall. Please Strongly agree	e indicate how	v you feel a	about each	Strongly disagree
Option 1		2	3	4	5
Option 2	1	2	3	4	5
Option 3		2	3	4	5
Option 4	1	2	3	4	5
Option 5	1	2	3	٨	(5)

Do you have any feedback or comments on the five options that have been identified?

367

(\*please indicate which option you are referring to)

Do you have a preferred option and can you tell us more about why you chose your preferred option?

What are the things that are important to you in making your decision?

Do you have any alternative ideas about how to manage long-term coastal hazards in the area of the Island Bay Esplanade between Brighton Street and the southern end of Shorland Park?

	367
Do you have any other comments you would like to make?	

1st fold here - fasten here once folded

# Thank you for your comments. Please return this submission form by 10 November 2014.

2nd fold here CARRIED BY NEW ZEALAND POST 610-13 06 NOV 15

FreePost Authority Number 2199

>>> GOT A QUESTION? VISIT WWW.NZPOST.CO.NZ/ EL

Free

α



FreePost Island Bay Seawall (COPO01) Wellington City Council PO Box 2199 Wellington 6140

Section one - your details		A CONTRACTOR	and the second	-	
We are keen to get your views on the options for the Island Bay s	eawall.				
You can have your say by:					
<ul> <li>submitting online at Wellington.govt.nz</li> </ul>	• phoning us on 499	4444.			
<ul> <li>emailing a submission to islandbayseawall@wcc.govt.nz</li> </ul>	Submissions close at 5	pm, Mond	ay 10 Noveml	ber 2014.	
<ul> <li>completing this form and posting it using the FreePost form at the back of this booklet</li> </ul>					
Enter your name and contact details					
Mr Mrs Ms Miss Dr					
First name*	Last name				
CYNTHIA	COOMBER				
Street address*					
179 THE PARAJE ISLAND	BAY				
Phone/mobile Email					
383 9202 63-	bri Dixla.co	. ~2			
* Mandatory fields					
I am making a submission 🗹 As an individual 🗌 On be	half of an organisation				
Name of organisation					
Number of people whose views are represented by this submission	n:				
How have you gathered these people's views?					
Please let us know if you would like to make an oral submission. D	ates and time for this to be	confirmed	l. 🗌 Yes	No	
<b>Disclaimer:</b> all submissions [including name and contact details] are publicised a used for the administration of the consultation process. All information will be h					
access and correct personal information.					
Section two - questions			1.2	and the	
The Council has identified five options to resolve the damage to th	e Island Bay Seawall, Pleas	se indicate	how you feel	about each	
option below:			lion you leet		
	Strongly agree				Strongly disagree
Option 1	1	2	3	(4)	5
Option 2	1	2	3	(4)	5
Option 3	(1)	2	(3	4	5
Option 4	1	2	(3)	4	5
Option 5	1	2	(3)	4	5
			$\sim$		

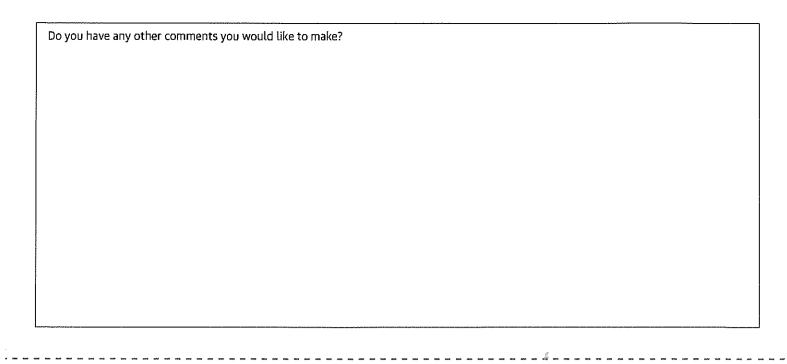
Do you have any feedback or comments on the five options that have been identified?

(\*please indicate which option you are referring to)

Do you have a preferred option and can you tell us more about why you chose your preferred option?

What are the things that are important to you in making your decision?

Do you have any alternative ideas about how to manage long-term coastal hazards in the area of the Island Bay Esplanade between Brighton Street and the southern end of Shorland Park?



#### 1st fold here - fasten here once folded

# Thank you for your comments. Please return this submission form by 10 November 2014.

	2nd fold here
FreePost Authority Number 2199 Absolutely Positively <b>Wellington</b> City Council Me Heke Ki Pôneke	CARRIED BY NEW ZEALAND POST 610-13 07 NOV 14 >>> GOT A QUESTION? WFITCE AND A REPORT OF A QUESTION?
FreePost Island Bay Seawall (COP001) Wellington City Council PO Box 2199 Wellington 6140	
÷	1268

### 369

### Island Bay Seawall: SUBMISSION FORM

easter and sharle			
Section one – your details			
We are keen to get your views on the options for the Island Bay se	awall.		
You can have your say by:			
<ul> <li>submitting online at Wellington.govt.nz</li> </ul>	phoning us on 499 4444.		
<ul> <li>emailing a submission to islandbayseawall@wcc.govt.nz</li> </ul>	Submissions close at 5pm, Monday 10 November 2014.		
<ul> <li>completing this form and posting it using the FreePost form at the back of this booklet</li> </ul>			
Enter your name and contact details			
Mr Mrs Ms Miss Dr			
First name*	Last name		
Lewis	ROBINSON QS'M		
Street address*			
197 DERWENT STREET, ISLAND BAY, 1	Newmaton 6023.		
Phone/mo <del>bile</del> Email			
04) 38362(7 seas	harpo paradise. net - nz		
* Mandatory fields			
l am making a submission 📝 As an individual 📋 On beh	alf of an organisation		
Name of organisation			
Number of people whose views are represented by this submission	130 - (ADPROX.)		
How have you gathered these people's views? ピイ ルイエミット いつ	C VARIOUS PUBLIC MEETINGS. IN MARTICULAR THAT		
ATTENDED BY APPROX. 150 LOCAL RESIDENTS IN THE BAPTIST CHURCH ON THURS. 9TH OCT. A FREE MICH			
DISCUSSION CR. PAUL EAGLE CALLED FOR A SHO	W OF HANDS IN FAVOUR OF EACH OF 5 OPTIONS.		
ד was בודדואק אד דעב Back of דעב מע אפכנו ל Please let us know if you would like to make an oral submission. Da	The SSED WHAT APPEARED YNANIMOUS SUPPORT tes and time for this to be confirmed, Yes No		
FOR OPTION 1. SUPPORT FOR 3 EQUALED 5 OR 6	AND FOR OFTION 4, APPROX. GORT THERE WAS NO		
used for the administration of the consultation process. All information will be he	Id made available to elected members and the public. Personal information will be Id by Wellington City Council, Wakefield Street and submitters have the right to		
access and correct personal information. SUPPORT AT ALL FOR	OPTIONS 2 AND 5.		
Section two - questions			
The Council has identified five options to resolve the damage to the option below:	e Island Bay Seawall. Please indicate how you feel about each		
	Strongly Strongly		
	agree disagree		
Option 1	$\begin{pmatrix} 1 \end{pmatrix} -2 -3 -45 -$		
Option 2	+12345		
Option 3	- <del>1</del> <del>5</del>		

-1-

-1-

3

3

2

2

Option 4

Option 5

5-



Do you have any feedback or comments on the five options that have been identified? PLEASE REFER TO PARE 1. (\*please indicate which option you are referring to) THE FOLLOWING NOTES ARE OBSERVATIONS:

#### OPTION L. (5. ALSO REFERS)

WITH TOURISM BECOMING MORE AND MORE CRUCIAL TO THE REGIONAL AND LOCAL ECONOMY ANY DETOUR IS GOING TO BE DETRIMENTAL TO THE WELL GARNT REPUTATION OF WHAT WE UNDERSTAND TO BE THE LONGEST MARINE DRIVE IN THE SOUTHERN HEMI -SPRERE. OF INTEREST, MANY COUNCILS OVER SEAS TREASURE AND NUTURE THEIR COASTAL ENVIRONMENTS. MANY OF COURSE DEPEND FOR THEIR WELL -BEING ON THE COVES, INLETS AND RAYS THAT PROVIDE A HAVEN FOR BOTH RECREATIONAL AND COMMERCIAL SMALL CRAFT AND, THE MACNETIC LIKE ATTRACTION THESE HAVE FOR VISITORS. THE SOUTH COAST OF ENCLAND COMES TO MIND WHERE LOCALS, VISITORS AND TOURISTS ALLIKE ENJOY LEANING ON A SEA WALL SHARING THEIR LUNCH WITH SEA BIRDS AND GENERALLY GETTING A FIX FROM THE SMELL OF THE SEA.

IN THIS CONTEXT THE IMPORTANCE RESTORING THE SEA WALL CAN NOT BE OVER STATED ..

Do you have a preferred option and can you tell us more about why you chose your preferred option? (LEASE REFER TO What are the things that are important to you in making your decision? PAGE 1., (OPT. 1.) IMPORTANTLY THE BREACH IN THE SER WALL ALLOWS WIND FROM THE NORTHERLY QUARTER TO SURFACE FURTUER IN SHORE THAN IT DOES WHEN SPILLING OVER THE TOP. THIS INCREASES STRESS LEVELS ON THE MOD RINGS OF BOATS IN THE BAY AND FURTHER ON THE OARS / ROWLOCKS OF SOMETIMES HEAVILY LADEN DINCHIES MAKING TO AND FROM THE BOAT RAMP CLOSE NORTH OF THE BAIT HOUSE'. INFLATABLE BOATS AND OTHERS USED FOR RECREATION BY PERSONS OF ALL AGES ALSO REFER.

THE BREACH ALSO PROVIDES EASY ACCESS TO THE MARINE RESERVE FOR WIND BORNE RUBBISH. IT HAS ALSO BEEN NOTED THE BREACH IN THE WALL HAS DEPRIVED FLOCKS OF VARIOUS BREEDS OF SEA BIRDS THE AREA OF LEE USED FOR ROOSTING IN THE EVENINGS.

Do you have any alternative ideas about how to manage long-term coastal hazards in the area of the Island Bay Esplanade between Brighton Street and the southern end of Shorland Park? TO COMPLIMENT OPTION (. THERE IS A PROPOSAL TO CONSTRUCT A FENCE HIGH STONE WALL ALONG THE BOUNDARY BETWEEN SHORLAND PARK AND THE ESPLANADE. THIS AT SOME TIME IN THE FUTURE AND THEN AT SOME TIME LATER ALAIN AND, SHOULD THE NEED ARISE, THEN, SPECIAL TRAFFIC LIGHTS COULD BE ESTABLISHED ABOUT THE SURF CLUB AND AT THE INTERSECTION OF BEACH STREET AND THE ESPLANADE. THAT IS IN THE ADVENT OF AN EXTREME WEATHER EVENT RED LIGHTS.

FINALLY WE ARE OF THE OPINION THAT WHATEVER MEASURES ARE PUT IN PLACE AT THIS TIME WILL NOT WITH STAND THE EFFECTS OF RISING SEA LEVELS, CLEARLY NATURE WILL INEVITABLY TAKE IT'S COURSE.

Do you have any other comments you would like to make?
A FURTHER OBSERVATION : SAND DUNES ( IT IS DIFFICULT TO UNDERSTAND WHY THE
BAY NEEDS MORE OF THESE WHEN THE ACTUAL BAY AND SOUTH COAST ALREADY TENSOY
THE PARTICULAR CHARACTER THEY BRING TO THE ENVIRONMENT. IF IN FACT MORE DUNES
ARE ALQUIRED THEN TWO QUESTIONS ARISE. THE FIRST IS WHERE WILL THE SAND
COME FROM AND THE SECOND RELATES TO ASCERTAINING THE COST OF IT. THAT IS AS
THE FREQUENCY AND INTENSITY OF GALES CONTINUE TO DIMINISH IT IS UNLIKELY
TO MATERZIALIZE NATURALLY FROM THE BEACH, THE STILL EXPOSED TOP HALF OF THE
DERELICT OLD PUBLIC TOILET BLOCK ON THE ESPLANADE IS TESTIMONY TO THIS.
PACE 4.

36

1st fold here - fasten here once folded

# Thank you for your comments. Please return this submission form by 10 November 2014.

~ ~ ~ ~ ~ ~ ~ ~ ~ ~ ~ ~ ~ ~ ~ ~ ~ ~ ~ ~	2nd fold here
FreePost Authority Number 2199 Absolutely Positively Wellington City Council Me Heke Ki Põneke	CARRIED BY NEW ZEALAND POST 610-13
FreePost Island Bay Seawall (COPO01) Wellington City Council PO Box 2199	

Wellington 6140

Section one - your details		. 19		Ser. March	
We are keen to get your views on the options for the Island Bay sea	awall.				
<ul> <li>You can have your say by:</li> <li>submitting online at Wellington.govt.nz</li> <li>emailing a submission to islandbayseawall@wcc.govt.nz</li> <li>completing this form and posting it using the FreePost form at the back of this booklet</li> </ul>	• phoning us on 499 Submissions close at 5		ay 10 Novem	ber 2014.	
Enter your name and contact details					
Mr Mrs Ms Miss Dr First name*	Last name GORDON				
Street address*					
1/310 The ESPLANADE ISLAND	Bay				
Phone/mobile Email		and the second			
04 3838122					
* Mandatory fields		elouinente (			
I am making a submission 🛛 📝 As an individual 🗌 On beha	lf of an organisation				
Name of organisation Number of people whose views are represented by this submission:					
How have you gathered these people's views?					
Please let us know if you would like to make an oral submission. Data <b>Disclaimer:</b> all submissions [including name and contact details] are publicised and used for the administration of the consultation process. All information will be held access and correct personal information.	made available to elected me	mbers and th	e public. Persor	No nal informatic	on will be
Section two - questions	Sale and				
The Council has identified five options to resolve the damage to the option below:	Island Bay Seawall. Pleas	e indicate l	now you feel	about eacl	1
5	Strongly agree				Strongly disagree
Option 1	1	2	3	* 4	5
Option 2	1	2	3	4	5
Option 3	(1)	2	3	4	5
Option 4	1	2	3	4	5
Option 5	1	2	3	4	G

Do you have any feedback or comments on the five options that have been identified?

(\*please indicate which option you are referring to)

for 30 years! Having lived on the Esplanade and very aware of the amount of traffic I.C. buses, large trucks going to the tip I am very much against diverting it on to the parade & through the Dervent It cutting to regain the Espeanade

Options that infringe on Shorland Park will destroy an area that has proved, over the years, a safe and enjoyable for hundreds of families, If there became a possibility where children could end up, unsupervised, on the beach it would be a worrying situation

Do you have a preferred option and can you tell us more about why you chose your preferred option?

What are the things that are important to you in making your decision?

That the area remains a safe & injoyable area as it is now The biggist problem is the traffic being diverted onto the Parade. There is just too much of it.

370

Do you have any alternative ideas about how to manage long-term coastal hazards in the area of the Island Bay Esplanade between Brighton Street and the southern end of Shorland Park?

CARPIED BY NEW ZERLAND POST 610-10 05 NOV 14

NY FOR A DUESTIONS VISIT WILL KERGER CO. NE NELL'

Do you have any other comments you would like to make?

Thank you for your comments. Please return this submission form by 10 November 2014.

1st fold here - fasten here once folded

. .....

37

2nd fold here CARRIED BY NEW ZEALAND POST 610-13 05 NOV 14 FreePost Authority Number 2199 >>> GOT A QUESTION? VISIT WWW.T CD. NZZ Absolutely Positively Wellington City Council Me Heke Ki Põneke FreePost Island Bay Seawall (COP001) Wellington City Council PO Box 2199 Wellington 6140

### 371

#### **Sharon Bennett**

From:	Michael McCormack <michael@michaelmccormack.co.nz></michael@michaelmccormack.co.nz>
Sent:	Monday, 10 November 2014 1:50 p.m.
То:	BUS: Policy Submission
Subject:	submission for Island Bay Sea Wall Proposal Option 4

Hi,

I have been unable to make an online submission as it keeps rejecting my login attempts. Please can you accept this email as my submission in favour of Option 4. This is the option whereby you close the road immediately adjacent to Shorland Park so that the park extends to the sea.

I note that the map supplied by WCC for option 4 shows *projected* traffic counts of 5350 for Derwent Street or The Parade. Yet in WCC actual traffic counts in May 2009 and May 2011, the traffic travelling on the Espanade from Owhiro Bay direction was 1461. The traffic count for Derwent/Parade was 1187. If the 1461 cars are diverted, then the combined count will be 2648 not 5350. It's a very important distinction.

The reasons I support Option 4:

- Re-instatement and extension of the sand dune. For years I have seen sand blowing away from the beach, never to be replaced. Sand dunes slow the errosion of sand. Even the seaweed on the beach prevents the sand under it from moving. Sand Dunes are a valuable coastal defense against errosion. They look good too. Rope ladders/steps and purpose paths through the dunes would enable people to reach the beach.
- Shorland park is a terrific amenity for Wellington and the kids of Island Bay. To see it extend to the sea would be very exciting. It's a change from the past, but a positive one. Not everything from the past is sacred. The seawall which was knocked over can be recreated within Shorland Park. It can become part of the next chapter of Island Bay.
- Society perhaps needs to stop be so car-centric. If we focus on cars and traffic problems then that is how we shape our vision and our city. I drive, like everyone else, but do not see it as my 'right' to go unhindered from A to B. It's okay to focus on the environment, parks and kids etc and put traffic second.
- Wouldn't it be so nice to have Shorland Park extend to the sea for no other reason than our inherent appreciation of parks and the ocean!

Concerns:

- While I subscribe to the vision of a walking, cycle and people friendly city I appreciate that traffic flow will be the biggest worry for residents on the affected streets. I recommend a trial period of closing the road.
- I also suggest traffic calming measures, regardless of outcome, to slow traffic down as it merges from The Esplanade on to Derwent Street. Reduction of speed limit, speed bumps and/or other measures. I suggest a pedestrian crossing on the Esplanade, just before Beach St/Derwent St. turnoff and another pedestrian crossing further up the Parade.

Thanks for considering my submission.

Best Regards,

Michael McCormack

McCormack Studio Gallery | 355 The Parade, Island Bay, Wgtn 6023 Ph: ++ 64 4 939 9620 | web: <u>www.michaelmccormack.co.nz</u>

#### **Sharon Bennett**

From:	Lynda Griggs <lynda.tuxie@gmail.com></lynda.tuxie@gmail.com>
Sent:	Monday, 10 November 2014 1:57 p.m.
То:	BUS: Policy Submission
Subject:	Submission on Island Bay seawall

Submission on Island Bay seawall

I live in Owhiro Bay and I work at NIWA in Evans Bay (Greta Point). I travel along the Esplanade every day.

I favour Option 1, where the seawall is strengthened and rebuilt in the current position. This would be the most cost effective option and appropriate strengthening should protect the wall from future damage. The June 2013 storm was an unusual occurrence, although we are likely to get more extreme weather due to climate change.

Adding more sand to the beach makes no sense as it will just be washed out. Moving the wall and making the beach bigger appears to be an unnecessary expense. If option 3 would significantly reduce pressure on the wall to an extent that would justify the cost, it might be an acceptable option.

I am VERY opposed to closing off any part of the Esplanade.

I consider retaining the Esplanade for vehicles and cyclists is essential.

Diverting the traffic to adjacent narrow streets (particularly Derwent St) would be bad for traffic flow and for residents in these adjacent streets. I live in Robertson St and there are enough problems already with increased traffic flow, which would undoubtedly increase if part of the Esplanade were closed. Speed bumps have already been added to Robertson St to address traffic problems.

Shorland park, the newly created areas, and houses in Reef St would be more exposed to the elements. Storms would make a big mess of it all

Please please don't do Option 4 or 5.

Spend the money on rebuilding and strengthening the wall itself.

Lynda Griggs 25 Robertson St Owhiro Bay

Section one - your details		100 m 2	1 1. 13		
We are keen to get your views on the options for the Island Bay sea	wall.	-			
<ul> <li>You can have your say by:</li> <li>submitting online at Wellington.govt.nz</li> <li>emailing a submission to islandbayseawall@wcc.govt.nz</li> <li>completing this form and posting it using the FreePost form at the back of this booklet</li> </ul>	• phoning us on 499 Submissions close at 5		ay 10 Novemi	ber 2014.	
Enter your name and contact details					
Mr Mrs Ms Miss Dr First name* TERESA Street address* 21 LIFFEY ST. FSLAN	Last name CUCCO			,	
Phone/mobile 3837142, Email					
<ul> <li>* Mandatory fields</li> <li>I am making a submission As an individual On beha</li> <li>Name of organisation</li> <li>Number of people whose views are represented by this submission:</li> <li>How have you gathered these people's views?</li> <li>Please let us know if you would like to make an oral submission. Date</li> <li>Disclaimer: all submissions [including name and contact details] are publicised and used for the administration of the consultation process. All information will be held</li> </ul>	made available to elected men	nbers and th	e public. Person	al informatio	on will be
access and correct personal information.  Section two - questions	by weaking ton city councit, w			is have the h	ight to
The Council has identified five options to resolve the damage to the I option below:		e indicate l	how you feel	about each	
	Strongly agree				Strongly disagree
Option 1 Preferred but not practical		2	3	4	5
Option 1 Prefered but not practical Option 2 Option 3 Best of five options.	1	2	3	4	5
Option 3 Best of five aptions.	1	2	3	4	5
Option 4	1	2	3	4	5
Option 5	1	2	3	4	5

Do you have any feedback or comments on the five options that have been identified?

(\*please indicate which option you are referring to)

Do you have a preferred option and can you tell us more about why you chose your preferred option?

What are the things that are important to you in making your decision?

Do you have any alternative ideas about how to manage long-term coastal hazards in the area of the Island Bay Esplanade between Brighton Street and the southern end of Shorland Park?

I don't think it a good idea to join Shorland park to the beach as it would angerous for younger children who maybe run off to the water, as it attracts them so easily. I've lived in Island Bay for most of my life and I liked the beach wall, and was very distressed when the storm caused it to collapse. Please do your best.!

Do you have any other comments	you would like to make?
--------------------------------	-------------------------

1st fold here - fasten here once folded

373

ο

### Thank you for your comments. Please return this submission form by 10 November 2014.

	2nd fold here
	CARRIED BY NEW ZEALAND POST 610-13 05 NOV 14
FreePost Authority Number 2199	>>> GOT A QUESTION? VISIT WWW.NZPORT CO.NZ/HELA (
Absolutely Positively <b>Wellington</b> City Council	>>> GOT A QUESTION? VISIT WWW.NZPOST CO.NZ/YELA ((() Free

Absolutely Positively Wellington City Council Me Heke Kî Pôneke

\_\_\_

FreePost Island Bay Seawall (COP001) Wellington City Council PO Box 2199 Wellington 6140

## Island Bay Seawall: SUBMISSION FORM

Section one - your details					
We are keen to get your views on the options for the Island Bay sea	wall.				
<ul> <li>You can have your say by:</li> <li>submitting online at Wellington.govt.nz</li> <li>emailing a submission to islandbayseawall@wcc.govt.nz</li> <li>completing this form and posting it using the FreePost form at the back of this booklet</li> </ul>	• phoning us on 499 4 Submissions close at 5p		10 Novem	ber 2014.	
Enter your name and contact details					
Mr Mrs Ms Miss Dr First name* Street address* 53 Mersey St Island Bay Phone/mobile Email	Last name Pe	tage	101		
5857212			-10000000000000000000000000000000000000		
* Mandatory fields I am making a submission As an individual On beha	alf of an organisation				
Name of organisation Number of people whose views are represented by this submission: How have you gathered these people's views? Please let us know if you would like to make an oral submission. Date Disclaimer: all submissions [including name and contact details] are publicised and used for the administration of the consultation process. All information will be hele access and correct personal information.	d made available to elected mer	nbers and the	Ves public. Person t and submitt	nal informatic	on will be
Section two - questions					harest and a
The Council has identified five options to resolve the damage to the option below:	Island Bay Seawall. Please Strongly agree	e indicate ho	ow you feel	about each	1 Strongly disagree
Option 1	1	2	3	4	5
Option 2	1	2	3	4	5
Option 3	1	2	3	4	5
Option 4	1	2	3	4	(5)
Option 5	1	2	3	4	(5)

Do you have any feedback or comments on the five options that have been identified?

374

(\*please indicate which option you are referring to)

### Section two - questions (continued)

Do you have a preferred option and can you tell us more about why you chose your preferred option?

What are the things that are important to you in making your decision?

Do you have any alternative ideas about how to manage long-term coastal hazards in the area of the Island Bay Esplanade between Brighton Street and the southern end of Shorland Park?



	374
Do you have any other comments you would like to make?	

1st fold here - fasten here once folded

# Thank you for your comments. Please return this submission form by 10 November 2014.

	2nd fold here
FreePost Authority Number 2199	CARRIED BY NEW ZEALAND POST 610-13 05 NOV 14
Absolutely Positively <b>Wellington</b> City Council <sup>Me Heke Ki Põneke</sup>	STREED BY NEW ZEHLAND PUSI 6 TU-13 US YOU 14
3	

FreePost Island Bay Seawall (COP001) Wellington City Council PO Box 2199 Wellington 6140

С

### 375

### **Sharon Bennett**

From:	Geotechnical Engineer <engineer.geotechnical@gmail.com></engineer.geotechnical@gmail.com>
Sent:	Monday, 10 November 2014 2:06 p.m.
To:	BUS: Policy Submission
Subject:	Seawall submission
Follow Up Flag:	Follow up
Flag Status:	Flagged

Hi Zach, I am contacting you because the WCC webpage will not let people login and make submissions. In that regard please find below my submission which you are required to accept and appropriately administer on WCC behalf. My submission is as follows:

10 November 2014

Wellington City Council 101 Wakefield Street PO Box 2199 Wellington

Submission – Island Bay Seawall.

My submission is for Wellington City Council to repair only the existing damaged/broken section of the seawall with a strengthened section of wall that is the same configuration as the existing concrete seawall.

My name is Michael Fleming, I became a Registered Engineer in 1999 and remain MIPENZ. I have over thirty years' experience with geotechnical, coastal and river engineering. As Wellington City Council is well aware, I currently am the chief engineer and managing director of my engineering firm, which undertakes geotechnical, coastal and river engineering projects throughout New Zealand and Australia.

In my view the most cost effective and pragmatic option for Wellington City Council, concerning the seawall damage on the Island Bay water front/road verge, is to repair only the existing broken section of the seawall with a strengthened section of wall that is the same physical configuration as the existing concrete seawall. It is considered that the existing seawall has stood the test of time and functions adequately. However it is considered that the damaged section of seawall has in the past been overstressed by the additional kinetic action of sea turbulence caused by adverse hydraulic effects of the adjacent stormwater sea outfall pipe structure. In that regard it is concluded that a newly strengthened section of seawall (to replace and repair the old broken section of seawall) constructed in the same physical shape as the existing concrete seawall on either side would suffice. Wellington City Council must commission us to professionally assess the engineering basis for the engineering assumptions made by us, that form the basis for this submission, before using any ideas or information contained in this/our submission on the Island Bay seawall to Wellington City Council, as the basis or part thereof to design or build or repair a seawall associated with our concerned submission. Regards Mike Fleming 9 Standen Street


9 Standen Street Karori Wellington 6012 0274343296 Engineer.geotechnical@gmail.com

### Island Bay Seawall: SUBMISSION FORM

Section one - your details	118 115
We are keen to get your views on the options for the Island Bay seawall.	
You can have your say by:	
<ul> <li>submitting online at Wellington.govt.nz</li> <li>phoning us on 499 4444.</li> </ul>	
• emailing a submission to islandbayseawall@wcc.govt.nz Submissions close at 5pm, Monday 10 November 2014.	
completing this form and posting it using the FreePost form at	
the back of this booklet	
Enter your name and contact details	
Mr Mrs Ms Miss Dr	=
First name*	
Michaela Marian	
Street address*	
Itta ligae siveel	
Phone/mobile Email	
* Mandatory fields	
I am making a submission As an individual On behalf of an organisation	
Name of organisation	
Number of people whose views are represented by this submission:	
How have you gathered these people's views?	
Please let us know if you would like to make an oral submission. Dates and time for this to be confirmed.	1
Please let us know if you would like to make an oral submission. Dates and time for this to be confirmed. 🗌 Yes	0
Disclaimer: all submissions [including name and contact details] are publicised and made available to elected members and the public. Personal information used for the administration of the consultation process. All information will be held by Wellington City Council, Wakefield Street and submitters have the	
access and correct personal information.	
Section two - questions	
The Council has identified five options to resolve the damage to the Island Bay Seawall. Please indicate how you feel about ea option below:	h
Strongly agree	Strongly disagree
Option 1 2 3 4	5
Option 2 (1) 2 3 4	5
Option 3 1 2 3 4	(5)
Option 4 1 2 3 4	
	(5)

Do you have any feedback or comments on the five options that have been identified?

(\*please indicate which option you are referring to)



Do you have any other comments you would like to make?

1st fold here - fasten here once folded

# Thank you for your comments. Please return this submission form by 10 November 2014.

2nd fold here CARRIED BY NEW ZEALAND POST 610-13 05 NOV 14 FreePost Authority Number 2199 >>> GOT A QUESTION? VISIT WWW. NZ CO.NZ-// Absolutely Positively Free Wellington City Council Me Heke Ki Pôneke FreePost Island Bay Seawall (COP001) Wellington City Council PO Box 2199 Wellington 6140

c

### Wellington City Youth Council Submission on the Island Bay Seawall Project

Contact: Sebastian Klinkum, Member, Wellington City Youth Council E: <u>s.klinkum@gmail.com</u> I M: 027 979 0216

The Wellington City Youth Council welcomes the opportunity to present a submission on the Island Bay Seawall project. We are pleased to see the high level of community consultation which has taken place for this project and the extensiveness of the various options which have been developed for the project.

We support Option Four for the project, as we believe this option will derive the most benefits for the local community and area, by increasing the cultural and ecological value of the Island Bay beach, whilst limiting any adverse effects caused by the development.

We believe that this option will improve the cultural and ecological value of both Shorland Park and the Island Bay beach, as linking these two areas will result in better accessibility for the recreational user, and will make both of these assets more appealing without a busy road separating the beach and park.

The sand dune development, combined with the construction of a new, realigned seawall as Option Four proposes, is a more sustainable and long term solution in our opinion, which will go a long way to mitigating the original problem of protecting the local area from storm surges and rising sea levels.

Climate change is an important factor to consider in this issue, so we believe that in order to best adapt to the future challenges of rising sea levels and more frequent storm surges, this option represents the approach we must take – a future-focused solution, in comparison to Option One for example, which the Coastal Processes Assessment report prepared for Council suggests will require repair or replacement in the future.

The cycleway/walkway which is included in this option is an added benefit in our view, and ensures that pedestrians and cyclists will not be adversely affected in any way by the plan.

In regard to the traffic diversion created by the closing of the section of The Esplanade parallel to Shorland Park, the effect this will have on road users is minimal as the added distance of the detour along Reef Street and Derwent Street is very minimal compared to the existing route travelling south past the beach along The Esplanade. In fact, this option is somewhat of a compromise for road users as it allows the Reef St intersection to remain open, decreasing the length of the detour which road users will take compared to if that intersection was closed under Option Five, which would result in an additional block of The Esplanade closing to traffic.

One concern we have with this option is that the high amount of traffic permanently diverted along Reef Street and the southern end of Derwent Street will result in noise and visual pollution from high traffic volumes in two built up, residential streets. This is likely to have a particularly large effect on the southern end of Derwent Street from where it intersects The Esplanade, as this section of the street is narrow compared to surrounding streets and could cause problems with two lanes of busy traffic including large vehicles. Whilst this is the only detriment of this option in our opinion, we believe that thorough and direct consultation with residents in these streets is important, as they will be the people affected by the permanent traffic diversion.

On a brief note, the estimated cost of Option Four, between \$850,000 and \$1,500,000 is notably less expensive than some of the other proposed options, and still results in significant improvements to the beach and park, in addition to solving the original problem of the seawall replacement. It's also worth noting that this project creates a long term solution and may not need further investment for a significant period of time. Therefore we believe that developing this option is a reasonable use of ratepayer funds and provides a good return on the potential investment from Council.

In conclusion, we support Option Four as a sustainable and long term solution which directly solves the problem created by the seawall damage in 2013 and takes the opportunity to improve the value of both Shorland Park and the Island Bay beach. Overall, we regard this option as a development which would add ecological and cultural value to two existing community assets and holistically improve the local area.

### 3**78**

### **Sharon Bennett**

From:	Sarena Syphers <sarena@bewellchiro.co.nz></sarena@bewellchiro.co.nz>
Sent:	Monday, 10 November 2014 2:36 p.m.
То:	BUS: Policy Submission
Subject:	Island bay wall

I think combining the beach and shoreland park is a great idea! It will really boost island bay and create a welcoming environment for families. It would be very cool if some cafés could open up near the beach.

I vote for option 4 or 5 depending in the consensus.

http://wellington.govt.nz/~/media/your-council/projects/files/island-bay-seawall/island-bay-seawall-option-4.pdf

Cheers, Sarena Syphers Houghton bay resident

121 houghton bay rd 043884512

Sent from my iPhone

My name is Joe Bleakley and I'm making this submission as an individual. (See contact details below)

I would like the park to connect with the beach, so a version of options 5 and or 4 would be my preference.

I was a member of the Wellington City Council/Community Taskforce (1995), chaired by Roger Shand, City Architect. We worked for over a year with various community representatives developing a plan for The Future of Shorland Park and the Bay. Closing the road was one of the main features of the plan we developed. After the presentation of the plan to council, the Taskforce continued on for more than 10 years regularly presenting submissions to the WCC for the enhancement of Shorland Park and the bay.

Does the WCC have a record of the work the Taskforce did?

### THOUGHTS ON OPTIONS

### Option 1:

Will not cope with sea-level rise predictions

It was the bay with its boats, the promenade along the Esplanade and things like fish and chips on the seawall that attracted me and my family here in the early 80's.

I love Island Bay and especially the seawall but I accept that the status quo will not cope with sea-level rise predictions.

### Option 2:

Expensive and risky – where will sand go?

An interesting idea... but potentially a very expensive experiment. Who knows if the sand will stay. Essentially the 'dune' on the seaward side of the wall will need to be as high or higher that the seawall... will the sand blow over the wall? Will a big storm drag the sand into the bay... making the bay shallower? Who knows???

### Option 3:

Don't lose old Toilet Block; move road and seawall behind it. Esplanade as a one way cobbled road.

Some aspects I don't like... the new alignment of the road proposed appears to suggest the old 'buried' toilets will be destroyed.

The old toilets are part of Island Bay's history... I love the old buried toilet block, a wonderful little folly in the dunes. It makes our dunes different from those on another bay. A great little lookout for kids. Unfortunately, a lack of planting and basic maintenance means it is a bit of an eyesore. The council's lack of commitment to the maintainance of this little wonder is one of the reasons some might have a lack of trust in the council. It was clear from the beginning that the council would prefer to remove the toilet block, and letting it become an eyesore could be seen as being in the council's interest.

If option 3 became the preferred solution I prefer the road alignment suggested in the Stage 2 Concept of The Shorland Park Integration Project below... where the roadway goes behind the old toilet block, putting it on the seaward side of the seawall allowing it to function as a dune foundation, amongst other things.

There are some other good ideas in The Shorland Park Integration Project.

http://wellington.govt.nz/~/media/yourcouncil/projects/files/island-bay-seawall/shorland-park-stage2concept-plan-file4c.pdf



One idea with this option could be to make the Esplanade one way... possibly with speed humps. An option we had considered in the Wellington City Council/Community Taskforce was to have a one lane cobblestoned 'roadway'. This would reduce the total amount of traffic on the park section of the Esplanade and slow down the traffic while discouraging the use of it by those in a hurry.

#### Option 4:

One way road system with Reef and Trent Streets Option 4 is not my preferred option... although with changes it could be.

Has a one way option been considered? E.G. Reef St one way and Trent St the opposite way. The width of Reef St could be reduced

with an avenue of trees lining each side and the spare land used by the park.

The section of the Esplanade between the Surf Club and where it meets Reef St would be one way also, allowing the sea wall to move further inland.

The footpaths on Trent St could be widened allowing an avenue of trees either side, beautifying the street while helping to block the traffic noise from the houses.

Option 5:

My current preferred option – but do we need to lose wall?

NB:- For many who love our heritage wall, this adaptation to option 5 might help them with accepting a change.

Is it absolutely necessary to remove the wall in this option? What if the damaged section of the wall was repaired and put back to its original position with it's connections to the foundations made stronger and then the dunes were built behind them.

I imagine if the sand that has blown over the wall onto the road over the years had not been swept up, dunes would have formed around and behind the wall.

The seawall would form some sort of protection for the dunes from big storms.

Island Bay will keep its heritage wall and give something for generations to sit and muse upon, as they look out to the bay eating their fish and chips... as generations have done before. Also the 'well maintained' buried old toilet block should remain... a great dune foundation and a lookout.

GENERAL THOUGHTS: -

### Keep all our history

My preference with any of these options is to incorporate our history (seawall, old toilet block, maori history etc) into the changes, rather than remove them... these things are a part of us, why we like being here and they are what makes this place unique.

Some sort of replacement for the jewel we might lose In the options that have the seawall removed has enough been made of the loss of the beautiful promenade that exists now? Anywhere in the world it would be seen as a jewel. People may be more open to change if they felt that the people driving it, specifically the WCC, appreciated what was being lost and tried to compensate for the loss in the new development. At the moment this beautiful promenade with its seawall will be replaced with... sand dunes?

More facilities in the expanded park. E.g. a splash pool for kids etc.

I feel if more was made of what potentially could happen with an expanded park people may be more open to a change. What facilities could be added E.G. a water feature 'splash' pool to replace the one that was removed when the stormwater pipe was put through the park.... etc

Re participation in Seawall Action Group meetings... I was keen to be a member of the group but unfortunately their weekly Wednesday 6.30 meetings clashed with another weekly meeting of mine.

Yours sincerely Joe Bleakley

PS: Keen to have an ongoing involvement in the process whatever option gets chosen. Please keep me on the email list

Joe Bleakley 223 Clyde St, Island Bay, Wellington 6023, New Zealand Hm Ph/Fax: +64 4 383 5461 Mob: +64 27 448 1990 joe.bleakley@paradise.net.nz

## Island Bay Seawall: SUBMISSION FORM

Section one - your details					181
We are keen to get your views on the options for the Island Bay seawall.					
	g us on 499 Is close at 5	4444. Spm, Monday	10 Novem	ber 2014.	
Enter your name and contact details					
Mr Mrs Mrs Ms Miss Dr First name* Last name ANDRCW ROT ROTC Street address* 46 DCRUCAT ST Phone/mobile Email 021 201 2500 a a pAte * Mandatory fields I am making a submission As an individual On behalf of an organ Name of organisation Number of people whose views are represented by this submission: How have you gathered these people's views?		otun	a.1.	Com	
Please let us know if you would like to make an oral submission. Dates and time for <b>Disclaimer</b> : all submissions [including name and contact details] are publicised and made available used for the administration of the consultation process. All information will be held by Wellington 6 access and correct personal information.  Section two – questions The Council has identified five options to resolve the damage to the Island Bay Sea option below:	to elected me City Council, Y	embers and the p Nakefield Street	and submitt	nal information ers have the rig	will be ht to Strongly disagree
Option 1	1	(2)	3	4	5
Option 2	1	2	3	(4)	5
Option 3	(1)	2	3	4	5
Option 4	1	. 2	3	4	5
Option 5	1	2	3	4	(5)

Do you have any feedback or comments on the five options that have been identified?

(\*please indicate which option you are referring to)

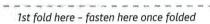
Option 5. 15 DUMB TO PUT TRAFFIC INTO SMALL STREET WITH CHILDREN. LARGER VECHILLES USE THIS ROAD TO ACCRESS OF THE TIP. Option 4. is Not AS DUMB

Do you have a preferred option and can you tell us more about why you chose your preferred option?

What are the things that are important to you in making your decision?

Option 3 out of the options you HAVE GIVEN ME. (THINK LONG TERM UP KEEP WILL BE THE AND KEEPING THE FEEL THAT ISLAND BAY HAS HAD FOR A LONG TIME. Do you have any alternative ideas about how to manage long-term coastal hazards in the area of the Island Bay Esplanade between Brighton Street and the southern end of Shorland Park? 1 THINK THIS IS BEST COVERED WITH OPTION 3. EPERFECT 31 AET 25.8. PC 1897 311+ 19 FLER LALL TRUEST WILL THERE SUBTRESS A TOO WILL

Do you have any other comments you would like to make?



GOD SAVE THE MAYOR

## Thank you for your comments. Please return this submission form by 10 November 2014.

07 NOV 14 CARRIED BY NEW ZEALAND POST 610-13 FreePost Authority Number 2199 >>> GOT A QUESTION? Y Absolutely Positively Wellington City Council Me Heke Ki Põneke FreePost Island Bay Seawall (COP001) Wellington City Council

2nd fold here

PO Box 2199 Wellington 6140

### **Island Bay Seawall: SUBMISSION FORM**

Section one - your details			
We are keen to get your views on the options for the Island Bay sea	wall.		
You can have your say by:			
<ul> <li>submitting online at Wellington.govt.nz</li> </ul>	• phoning us on 499 4444.		
<ul> <li>emailing a submission to islandbayseawall@wcc.govt.nz</li> </ul>	Submissions close at 5pm, Monday 10 Nover	nber 2014.	
<ul> <li>completing this form and posting it using the FreePost form at the back of this booklet</li> </ul>			
Enter your name and contact details	the second s		
Mr Mrs Ms Dr			
First name*	Last name		
Chussie Rotter			
Street address*	Eler a Rey 1		
46 Dernant ST, 1	Janabag		
Phone/mobile Email			
* Mandatory fields	epotter @ Clear · Co. NZ	2.	
I am making a submission As an individual On beha	f of an organisation		
Name of organisation			
Number of people whose views are represented by this submission:			
How have you gathered these people's views?			
Please let us know if you would like to make an oral submission. Dat	es and time for this to be confirmed.	es 🗌 No	
		anal information	will be
Disclaimer: all submissions [including name and contact details] are publicised and used for the administration of the consultation process. All information will be hell access and correct personal information.	by Wellington City Council, Wakefield Street and submi	tters have the rig	iht to
access and correct personal mormation.		1. 10 11 11 11.	
Section two - questions		and the second	
The Council has identified five options to resolve the damage to the option below:	sland Bay Seawall. Please indicate how you fe	el about each	
	Strongly		Strongly
	agree		disagree
Option 1		4	5
Option 2	1 2 3	4	5
Option 3	1 2 3	4	5
Option 4	1 2 3	4	5
Option 5	1 2 3	4	5

Do you have any feedback or comments on the five options that have been identified?

(\*please indicate which option you are referring to)

Option 1. I use the Island Bay beach work most days in all weathers To me to change a beautiful Un complicated Bay, which has So much History and is So Safe & pratical, thick many people apoy on a daily basis 15, just so wong the traffic froms to well. The cyclists Seem to have a wonderful ride through the area - its all So easywhy Change ??

Do you have a preferred option and can you tell us more about why you chose your preferred option?

381

What are the things that are important to you in making your decision?

As answered & dealt with In Question 1. I will say option 4+5 are So far unrealistic-putting all the traffic throught avound the end of the childrens day area - 7?? A Distastor in Do you have any alternative ideas about how to manage long-term coastal hazards in the area of the Island Bay Esplanade between Brighton Street and the southern end of Shorland Park? I'm not so sure about allemative but some good maintaince in the future should really be Considered!

381 se moregain the cupeway to improve, and Same our Castine - much better investi Do you have any other comments you would like to make?

1st fold here - fasten here once folded

## Thank you for your comments. Please return this submission form by 10 November 2014.

2nd fold here 07 NOV 14 CARRIED BY NEW ZEALAND POST 610-13 FreePost Authority Number 2199 >>> GOT A QUESTION? YISIT WWW. Absolutely Positively Wellington City Council Me Heke Ki Põneke

FreePost Island Bay Seawall (COP001) Wellington City Council PO Box 2199 Wellington 6140

## Island Bay Seawall: SUBMISSION FORM

Section one – your details					
We are keen to get your views on the options for the Island Bay seaw	all.	y de la composition Al composition de la composition de la Al composition de la c	રા છે. ક્લાન્ટ જે જેવ	996.015	
You can have your say by:					
<ul> <li>submitting online at Wellington.govt.nz</li> </ul>	• phoning us on 499	4444.			
<ul> <li>emailing a submission to islandbayseawall@wcc.govt.nz</li> </ul>	Submissions close at 5	pm, Monday	/ 10 Novem	iber 2014.	
<ul> <li>completing this form and posting it using the FreePost form at</li> </ul>					
the back of this booklet					
Enter your name and contact details		area de tras de la Arríanas teo regimente			in) da si ing na Si si ng ng ng
🗌 Mr 🗌 Mrs 🚺 Ms 🗌 Miss 🗌 Dr					
First name*	ast name				
Rosalind	Moore				
Street address*				·····	
12 Emerson Street Berha	mpore	Welli	ngt	sn.	
Phone/mobile Email	4		~		
043897164 haslet	tmooredqu	nail.	Com		
* Mandatory fields	J				Lana,
। am making a submission 🛛 As an individual 🗌 On behalf	of an organisation		*••*••••		
Name of organisation					
Number of people whose views are represented by this submission:					
How have you gathered these people's views?					
Please let us know if you would like to make an oral submission. Dates	and time for this to be	confirmed	🗌 Yes		
<b>Disclaimer:</b> all submissions [including name and contact details] are publicised and m used for the administration of the consultation process. All information will be held b access and correct personal information.	iade available to elected me by Wellington City Council, V	mbers and the /akefield Stree	public. Perso t and submitt	nal informatio ers have the ri	n will be ght to
			5 - 2 - 10 <b>-</b> 6 - 15 - 15 -		
Section two - questions					
The Council has identified five options to resolve the damage to the Isl option below:	and Bay Seawall. Pleas	e indicate ho	ow you feel	l about each	
	Strongly agree				Strongly disagree
Option 1	1	2	3	4	5
Option 2	1	2	3	4	5
Option 3	1	2	3	4	5
Option 4	1	2	3	4	5
Option 5	1	2	3	4	5

#### Section two - questions (continued)

Do you have any feedback or comments on the five options that have been identified?

(\*please indicate which option you are referring to)

#### Section two - questions (continued)

Do you have a preferred option and can you tell us more about why you chose your preferred option?

What are the things that are important to you in making your decision?

Do you have any alternative ideas about how to manage long-term coastal hazards in the area of the Island Bay Esplanade between Brighton Street and the southern end of Shorland Park?

Do you have any other comments you would like to make?

1st fold here - fasten here once folded

382

ŧ

# Thank you for your comments. Please return this submission form by 10 November 2014.

	2nd fold here
FreePost Autharity Number 2199 Absolutely Positively Wellington City Council Me Heke Ki Põneke	CARRIED BY NEW ZEALAND POST 610-13 05 NOV 14 >>> GOT A QUESTION? WHAT MUN. NOT ON NZ-FELA ( ( (
FreePost Island Bay Seawall.(COPO01) Wellington City Council PO Box 2199 Wellington 6140	

### Island Bay Seawall: SUBMISSION FORM

Section one - your details		1	1. 1	11-1-1	
We are keen to get your views on the options for the Island Bay sea	wall.				
You can have your say by:					
<ul> <li>submitting online at Wellington.govt.nz</li> </ul>	• phoning us on 499 4	444.			
<ul> <li>emailing a submission to islandbayseawall@wcc.govt.nz</li> </ul>	Submissions close at 5p		10 Novemi	ber 2014.	
<ul> <li>completing this form and posting it using the FreePost form at</li> </ul>					
the back of this booklet					
Enter your name and contact details					
Mr Mrs Ms Miss Dr					
First name*	Last name				
PAULA	01.1	0			
Street address*	MUOLL	-0			
APARTMENT YOI, 120 CO	URTENAY	PLA	Œ	WG	on
Phone/mobile Email					
3842 411			distributed -		
* Mandatory fields					
I am making a submission 🛛 As an individual 🗌 On beha	lf of an organisation				
Name of organisation					
Number of people whose views are represented by this submission:					
	hammen and				
How have you gathered these people's views?					
	and the second second second second	5.36.2 B			
Please let us know if you would like to make an oral submission. Dat	es and time for this to be o	confirmed.	Yes	L No	
Disclaimer: all submissions [including name and contact details] are publicised and					
used for the administration of the consultation process. All information will be hele access and correct personal information.	by Wellington City Council, Wi	akeneld Street	and submitte	ers have the rig	gnt to
Section two - questions	17 - 21 - 5 1 - 5 - 1 - 5 - 1 - 5 - 5 - 1 - 5 - 5				
			1000		CM CHI I
The Council has identified five options to resolve the damage to the option below:	Island Bay Seawall. Please	indicate ho	w you feel	about each	
	Strongly				Strongly
	agree				disagree
Option 1	(1)	2	3	4	5
Option 2	1	2	3	4	5
Option 3	(1)	2	3	4	5
Option 4	1	2	3	4	5
Option 5	1	2	3	4	5

### Section two - questions (continued)

Do you have any feedback or comments on the five options that have been identified?

(\*please indicate which option you are referring to)

#### Section two – questions (continued)

Do you have a preferred option and can you tell us more about why you chose your preferred option?

What are the things that are important to you in making your decision?

Do you have any alternative ideas about how to manage long-term coastal hazards in the area of the Island Bay Esplanade between Brighton Street and the southern end of Shorland Park?

	38
Do you have any other comments you would like to make?	a da an an an ann an an an an an an an an a

•			-						-				-	-	-	-		
	1	st	fo	ld	he	re	-	fas	te	n I	hei	re	оп	ce	fo	ld	ed	

# Thank you for your comments. Please return this submission form by 10 November 2014.

	2nd fold here
FreePost Authority Number 2199	CARRIED BY NEW ZEALAND POST 610-13 06 NOV 14
Absolutely Positively <b>Wellington</b> City Council Me Heke Ki Põneke	>>> GOT A QUESTION? YFIT WWW. I POT D. NZALELA (*((
FreePost Island Bay Seawall (COPO01) Wellington City Council	
PO Box 2199 Wellington 6140	

С

### 

## Island Bay Seawall: SUBMISSION FORM

Section one - your details				
We are keen to get your views on the options for the Island Bay sea	wall.			
You can have your say by:				
<ul> <li>submitting online at Wellington.govt.nz</li> </ul>	<ul> <li>phoning us on 499 44</li> </ul>	44.		
<ul> <li>emailing a submission to islandbayseawall@wcc.govt.nz</li> </ul>	Submissions close at 5pn		lovember 2014.	
<ul> <li>completing this form and posting it using the FreePost form at</li> </ul>		-		
the back of this booklet				
Enter your name and contact details				
Mr Mrs Ms Miss Dr				
First name*	Last name			
ANTONINO	MUDLL	0		
Street address*			·	-/
196 THE PARADE IS	SLANI) BA	N L	VG-TOA	
Phone/mobile Email				
0274433380				
* Mandatory fields I am making a submission 🔽 As an individual 🗌 On beha	lf of an organisation			
		******		]
Name of organisation				]
Number of people whose views are represented by this submission:				
How have you gathered these people's views?				
Please let us know if you would like to make an oral submission. Date	es and time for this to be co	nfirmed	] Yes 🔲 No	
<b>Disclaimer:</b> all submissions [including name and contact details] are publicised and used for the administration of the consultation process. All information will be held access and correct personal information.	made available to elected membe by Wellington City Council, Wake	ers and the public. efield Street and s	Personal information ubmitters have the rig	1 will be ght to
Section two - questions				
The Council has identified five options to resolve the damage to the k option below:	sland Ba <mark>y Se</mark> awall. Please ir	ndicate how yo	u feel about each	
	Strongly			Strongly
Option 1	agree			disagree
Option 1	1	2 3	-	5
Option 2	1	2 3	······	5
Option 3		2 3	-	S
Option 4	1	2 3		5
Option 5	1	2 3	4	5

#### Section two - questions (continued)

Do you have any feedback or comments on the five options that have been identified?

(\*please indicate which option you are referring to)

Do you have a preferred option and can you tell us more about why you chose your preferred option?

384

What are the things that are important to you in making your decision?

Do you have any alternative ideas about how to manage long-term coastal hazards in the area of the Island Bay Esplanade between Brighton Street and the southern end of Shorland Park?

1st fold here – fasten here once folded

384

## Thank you for your comments. Please return this submission form by 10 November 2014.

	2nd fold here	
FreePost Authority Number 2199 Absolutely Positively Wellington City Council Me Heke Ki Põneke	CARRIED BY NEW ZEALAND POST 610-13 D5 NOV 14	
FreePost Island Bay Seawall (COPO01) Wellington City Council PO Box 2199 Wellington 6140		

### Island Bay Seawall: SUBMISSION FORM

Section one - your details					1
We are keen to get your views on the options for the Island Bay sea	awall.				
<ul> <li>You can have your say by:</li> <li>submitting online at Wellington.govt.nz</li> <li>emailing a submission to islandbayseawall@wcc.govt.nz</li> <li>completing this form and posting it using the FreePost form at the back of this booklet</li> </ul>	<ul> <li>phoning us on 499 4</li> <li>Submissions close at 5p</li> </ul>		10 Novemb	er 2014.	
Enter your name and contact details					
Mr Mrs Ms Miss Dr   First name*   Street address*   Work Robies Solution   Work Robies Solution   Phone/mobile   Email   OPI 477679   * Mandatory fields   I am making a submission   Name of organisation   Number of people whose views are represented by this submission: How have you gathered these people's views?	Last name MNDLLC ROSENEA		WE		67021
Please let us know if you would like to make an oral submission. Dat Disclaimer: all submissions [including name and contact details] are publicised and used for the administration of the consultation process. All information will be hel access and correct personal information. Section two – questions The Council has identified five options to resolve the damage to the option below: Option 1	d made available to elected men d by Wellington City Council, Wa Island Bay Seawall. Please Strongly agree	abers and the akefield Stree e indicate ho 2	t and submitte	about each	on will be ight to 1 Strongly disagree
Option 2	1	2	3	4	5
Option 3	$\begin{pmatrix} 1 \end{pmatrix}$	2	3	4	5
Option 4	1	2	3	4	5
Option 5	1	2	3	4	(5)

Do you have any feedback or comments on the five options that have been identified?

(\*please indicate which option you are referring to)

Do you have a preferred option and can you tell us more about why you chose your preferred option?

What are the things that are important to you in making your decision?

Do you have any alternative ideas about how to manage long-term coastal hazards in the area of the Island Bay Esplanade between Brighton Street and the southern end of Shorland Park?

## Thank you for your comments. Please return this submission form by 10 November 2014.

FreePost Authority Number 2199

>>> GOT A QUESTION? VISIT WWW.NZPOST.CO.NZ/HELP ((((

Free 🖻

с

Absolutely Positively Wellington City Council Me Heke Ki Pöneke

> FreePost Island Bay Seawall (COP001) Wellington City Council PO Box 2199 Wellington 6140

### Island Bay Seawall: SUBMISSION FORM

Section one - your details		1			
We are keen to get your views on the options for the Island Bay sea	wall.				
You can have your say by:					
<ul> <li>submitting online at Wellington.govt.nz</li> </ul>	• phoning us on 499 4	444.			
<ul> <li>emailing a submission to islandbayseawall@wcc.govt.nz</li> </ul>	Submissions close at 5p	m, Monday	10 Novem	ber 2014.	
• completing this form and posting it using the FreePost form at					
the back of this booklet					
Enter your name and contact details					
Mr Mrs Ms Miss Dr					
First name*	Last name				
LINA	VOLPIC	FLL	1		
Street address*			1	,	
SEVERN ST. IS	LAND BA	)	WG	NOT	
SEVERN ST. IS Phone/mobile Email 043838708		/			
043838708					
* Mandatory fields					
I am making a submission 📝 As an individual 🗌 On beha	lf of an organisation				
Name of organisation	1				
Number of people whose views are represented by this submission:					
How have you gathered these people's views?					
Please let us know if you would like to make an oral submission. Date	as and time for this to be	confirmed	Yes		
rease let us know if you would like to make an oral submission. Date		commed.			
<b>Disclaimer:</b> all submissions [including name and contact details] are publicised and used for the administration of the consultation process. All information will be held	made available to elected men by Wellington City Council, Wa	nbers and the akefield Street	public. Perso and submitt	nal information ers have the rig	n will be ght to
access and correct personal information.					
Section two - questions	181.24-25-540	Wie will			Ste Marth
The Council has identified five options to resolve the damage to the	Island Bay Seawall, Please	indicate bo	w you feel	about each	
option below:	Istanti Day Seawatt. Flease	e maicate no	w you reet	about each	
	Strongly				Strongly
	agree				disagree
Option 1	(1)	2	3	4	5
Option 2	1	2	3	4	5
Option 3		2	3	4	5
Option 4	1	2	3	4	5
Option 5	1	2	3	4	5

### Section two - questions (continued)

Do you have any feedback or comments on the five options that have been identified?

(\*please indicate which option you are referring to)

### Section two - questions (continued)

Do you have a preferred option and can you tell us more about why you chose your preferred option?

What are the things that are important to you in making your decision?

Do you have any alternative ideas about how to manage long-term coastal hazards in the area of the Island Bay Esplanade between Brighton Street and the southern end of Shorland Park?

Do you have any other comments you would like to make?

1st fold here - fasten here once folded

# Thank you for your comments. Please return this submission form by 10 November 2014.

	2nd fold here
FreePost Authority Number 2199 Absolutely Positively Wellington City Council Me Heke Ki Põneke	CARRIED BY NEW ZEALAND POST 610-13 06 NOW 14 >>> GOT A QUESTION? YEGIT WWW. ICON 00. NZ-VEL (((
FreePost Island Bay Seawall (COPO01) Wellington City Council PO Box 2199 Wellington 6140	

¢

### Island Bay Seawall: SUBMISSION FORM

Section one - your details					
We are keen to get your views on the options for the Island Bay sea	wall.				
<ul> <li>You can have your say by:</li> <li>submitting online at Wellington.govt.nz</li> <li>emailing a submission to islandbayseawall@wcc.govt.nz</li> <li>completing this form and posting it using the FreePost form at the back of this booklet</li> </ul>	• phoning us on 499 4 Submissions close at 5p		10 Novemb	er 2014.	
Enter your name and contact details					
STUSTINE Street address* 40 ROBIESON ST. Phone/mobile Email 021477679 * Mandatory fields	Last name MNDLLC ROSENEA If of an organisation		WEL	LIN	67021
Please let us know if you would like to make an oral submission. Data Disclaimer: all submissions [including name and contact details] are publicised and used for the administration of the consultation process. All information will be held access and correct personal information. Section two - questions	made available to elected men	nbers and the p	Yes Yes	No N	n will be
The Council has identified five options to resolve the damage to the option below:	Island Bay Seawall. Please	e indicate ho	w you feel a	about each	
	Strongly agree				Strongly disagree
Option 1	1	2	3	4	5
Option 2	1	2	3	4	5
Option 3	(1)	2	3	4	5
Option 4	1	2	3	4	5
Option 5	1	2	3	4	(5)

### Section two - questions (continued)

Do you have any feedback or comments on the five options that have been identified?

(\*please indicate which option you are referring to)

#### Section two - questions (continued)

Do you have a preferred option and can you tell us more about why you chose your preferred option?

What are the things that are important to you in making your decision?

Do you have any alternative ideas about how to manage long-term coastal hazards in the area of the Island Bay Esplanade between Brighton Street and the southern end of Shorland Park?

	38
o you have any other comments you would like to make?	anna ann an Anna Anna Anna Anna Anna An

#### 1st fold here - fasten here once folded

## Thank you for your comments. Please return this submission form by 10 November 2014.

2nd fold here -----CARRIED- BY-NEW-ZEALAND -POST\_\_610-13\_\_\_\_\_06\_NOV\_14

FreePost Authority Number 2199

>>> GOT A QUESTION? VISIT WWW.NZPOST.CO.NZ/HELP ((((

Free 🖻

с

Absolutely Positively Wellington City Council Me Heke Ki Pöneke

> FreePost Island Bay Seawall (COP001) Wellington City Council PO Box 2199 Wellington 6140

### 

### Island Bay Seawall: SUBMISSION FORM

Section one - your details			
We are keen to get your views on the options for the Island Bay seawall.			01204508-02
You can have your say by:			
submitting online at Wellington.govt.nz     phoning us on 499 4444.			
emailing a submission to islandbayseawall@wcc.govt.nz     Submissions close at 5pm, Mond	ay 10 Nove	mber 2014.	
<ul> <li>completing this form and posting it using the FreePost form at the back of this booklet</li> </ul>			
Enter your name and contact details	i i insenti Northeanna		
🗌 Mr 🗌 Mrs 🗌 Ms 🗹 Miss 🗌 Dr			
First name Last name	<del></del>		
Fina Weight		*****	
9 Trent Street, Island Bay, Wellington			
Phone/mobile Email			
(14)3839721 fina. Weight@live.com			
* Mandatory fields			
I am making a submission 🛛 🖌 As an individual 🔄 On behalf of an organisation			
Name of organisation			
Number of people whose views are represented by this submission:			
How have you gathered these people's views?			
		/	,
Please let us know if you would like to make an oral submission. Dates and time for this to be confirmed	I. 🗌 Ye	es 🗹 No	)
<b>Disclaimer:</b> all submissions [including name and contact details] are publicised and made available to elected members and the used for the administration of the consultation process. All information will be held by Wellington City Council, Wakefield Structure access and correct personal information.	ne public. Pers eet and submi	ional informatic tters have the r	n will be ight to
Section two - questions			
The Council has identified five options to resolve the damage to the Island Bay Seawall. Please indicate option below:	how you fe	el about each	1
Strongly			Strongly
agree			disagree
Option 1 (1) 2	3	4	5
Option 2 1 (2)	3	4	5
Option 3 1 2	3	4	5
Option 4 1 2	3	4	(5)
Option 5 1 2	3	4	5

Do you have any feedback or comments on the five options that have been identified?

(\*please indicate which option you are referring to)

As a resident to of Trent st, the amount of traffic that will pass through if option 4 or 5 are decided upon will be horrible. It is already such a dangerous road that cars speed along & either of those options will only make it worse.
Adding sand seems a bit ridiculous as we live in Wellington so it will just blow everywhere but ultimately this is not the worst option (2).
As it stands all options bar the first seem like a waste 06 money that will just cause more problems for those who live by the beach and park.

#### Section two - questions (continued)

Do you have a preferred option and can you tell us more about why you chose your preferred option?

388

What are the things that are important to you in making your decision?

Option 1--Cheapest -Won't change traffic -We know it works - Not annoying for those who live near by Do you have any alternative ideas about how to manage long-term coastal hazards in the area of the Island Bay Esplanade between Brighton Street and the southern end of Shorland Park?

Do you have any other comments you would like to make?

1st fold here - fasten here once folded

388

ο

## Thank you for your comments. Please return this submission form by 10 November 2014.

	2nd fold here
FreePost Authority Number 2199 Absolutely Positively	CHRRIED BY NEW ZEALAND POST 610-13 06 NOV 14
Wellington City Council Me Heke Ki Pôneke	
FreePost Island Bay Seawall (COPO01) Wellington City Council PO Box 2199 Wellington 6140	

### Island Bay Seawall: SUBMISSION FORM

Section one - your details	121 - 24		12 7 1	1000	STILL S
We are keen to get your views on the options for the Island Bay sea	awall.				
<ul> <li>You can have your say by:</li> <li>submitting online at Wellington.govt.nz</li> <li>emailing a submission to islandbayseawall@wcc.govt.nz</li> <li>completing this form and posting it using the FreePost form at the back of this booklet</li> </ul>	<ul> <li>phoning us on 499 4</li> <li>Submissions close at 5p</li> </ul>		y 10 Noveml	oer 2014.	
Enter your name and contact details					
Mr Mrs Ms Miss Dr First name* Glen Street address* 17 Dee St, Island Bay, Phone/mobile Email	Last name Wong Wellington				
* Mandatory fields I am making a submission As an individual On behavior of organisation Number of people whose views are represented by this submission: How have you gathered these people's views?	alf of an organisation				
Please let us know if you would like to make an oral submission. Data Disclaimer: all submissions [including name and contact details] are publicised and used for the administration of the consultation process. All information will be hele access and correct personal information. Section two – questions	d made available to elected mer	nbers and the	e public. Persor	nal informatic	n will be
The Council has identified five options to resolve the damage to the option below:	Island Bay Seawall. Please Strongly agree	e indicate h	iow you feel	about each	n Strongly disagree
Option 1	1	2	3	4	5
Option 2	1	2	3	4	5
Option 3	1	2	3	4	5
Option 4		2	3	4	5
Option 5	Õ	2	3	4	5

### Section two - questions (continued)

Do you have any feedback or comments on the five options that have been identified?

(\*please indicate which option you are referring to)

Preter option 5 the most



#### Section two - questions (continued)

Do you have a preferred option and can you tell us more about why you chose your preferred option?

What are the things that are important to you in making your decision? Most preferred is option 5 Integrates beach, Shorland Park and Integrates beach, Shorland Park and Small regime g. Fars area into a single Space -

Do you have any alternative ideas about how to manage long-term coastal hazards in the area of the Island Bay Esplanade between Brighton Street and the southern end of Shorland Park?

No

No

1st fold here - fasten here once folded

### Thank you for your comments. Please return this submission form by 10 November 2014.

2nd fold here

FreePost Authority Number 2199

Absolutely Positively Wellington City Council Me Heke Ki Póneke Free 室

389

FreePost Island Bay Seawall (COPO01) Wellington City Council PO Box 2199 Wellington 6140

### Island Bay Seawall: SUBMISSION FORM

Section one - your details					
We are keen to get your views on the options for the Island Bay sea	awall.				
You can have your say by:					
<ul> <li>submitting online at Wellington.govt.nz</li> </ul>	• phoning us on 499	4444.			
<ul> <li>emailing a submission to islandbayseawall@wcc.govt.nz</li> </ul>	Submissions close at 5	om, Monda	ay <b>10 Novem</b>	ber 2014.	
<ul> <li>completing this form and posting it using the FreePost form at the back of this booklet</li> </ul>					
Enter your name and contact details					
🗌 Mr 🗹 Mrs 🗌 Ms 🗌 Miss 🗌 Dr					
First name*	Last name				
Maree	GREEN	1			
Street address*					
140 The Esplanade,	Island 1	zay			
Phone/mobile Email					
976-0399	······				
* Mandatory fields					
I am making a submission 🗹 As an individual 🗌 On beha	alf of an organisation				
Name of organisation	·				
Number of people whose views are represented by this submission:	1				
How have you gathered these people's views?					
Please let us know if you would like to make an oral submission. Dat	es and time for this to be	confirmed	I. 🗌 Yes	No No	
Disclaimer: all submissions [including name and contact details] are publicised and	I made available to elected mer	nbers and th	ie public. Perso	nal information	n will be
used for the administration of the consultation process. All information will be hele access and correct personal information.					
Section two – questions					
The Council has identified five options to resolve the damage to the option below:	Island Bay Seawall. Pleas	eindicate	now you teel	. adout each	
	Strongly agree				Strongly disagree
Option 1	1	2	3	4	S
Option 2	1	2	3	4	5
Option 3	1	2	3	4	5
Option 4	1	2	3	4	5
Option 5	1	2	3	4	(5)

Do you have any feedback or comments on the five options that have been identified?

(\*please indicate which option you are referring to)

Option 3: This is my preferred choice because it presents a minimum disruption to traffic flow + parking. it is a solution to the likely rising shoreline / high tide problem into the foresceable future. B the seawall may need to be higher to contain windblown sand as well as storm-sea swells but its style could be copied to keep its historical character. Options 4+5: blocking off the road roads to make a continuity between shoreland Park + the seashore makes it hazardous for families eg a mother trying to supervise several young children - drowning is a possibility. At present the Park is self contained & safely fenced so the road between the Parks the beach is not problematic. They are more safely supervised as discrete areas. The scenic drive around the Bays for tourists + visitors is a continuity + would be disrupted by these detours away from the scenic béauty + iconic status de Taputeranga Island

#### Section two – questions (continued)

Do you have a preferred option and can you tell us more about why you chose your preferred option?

What are the things that are important to you in making your decision?

Option 3 preferred: minum disruption to traffic flow + parking. (Ì) ) good solution to the rising shoreline / high tide problem for foreseeable future. (Ē) 3 keeps historic character while being adapted to cope with current changed environment.

Do you have any alternative ideas about how to manage long-term coastal hazards in the area of the Island Bay Esplanade between Brighton Street and the southern end of Shorland Park?

not a solution but a question -Can the sand be returned to the beach from the roads after a storm? - minimal debris removal is needed tit would seem more cost effective t efficient.



1st fold here - fasten here once folded

## Thank you for your comments. Please return this submission form by 10 November 2014.

	2nd fold here
FreePost Authority Number 2199	CARRIED BY NEW ZEALAND POST 610-13
Absolutely Positively <b>Wellington</b> City Council Me Heke Ki Põneke	>>> GOT A RUESTION? YEARCE INTO NZAYELA (((
FreePost Island Bay Seawall (COP001) Wellington City Council PO Box 2199 Wellington 6140	

To: Wellington City Council

From: Malcolm Moore 172 Derwent Street Island Bay Wellington 6023 10 November 2014

#### Submission on The Island Bay Seawall

1: Effects of traffic changes if Option 4 or Option 5 are implemented.

The published historical traffic data provides figures based on a full 7 days. The projected figures are based on a full 24 hours. As such they do not provide information about traffic flows at times when Shorland Park is being used by children i.e. during the day. I have done two counts during weekdays and provide the following data.

Method: I sat at the intersection of Derwent Street, The Esplanade, and Beach Street and counted the vehicles that travelled along Derwent Street and along The Esplanade. The count for heavy vehicles was decided by whether the vehicle had dual wheels on the rear axle.

Wednesday 28 May 2014 3:15pm - 3:52pm

	The Esplanade	Derwent Street
Light Vehicles	130	92
Heavy Vehicles	9	3
Total Vehicles	139	 95
Total vehicles	139	93

If the flows are combined, this gives an increase of total traffic flowing along the south section of Derwent Street at this time of **146%** and an increase in heavy vehicles of **300%** 

Friday 30 May 2014 10:30am - 11:15am

	The Esplanade	Derwent Street
Light Vehicles	126	82
Heavy Vehicles	22	5
Total Vehicles	 148	87

If the flows are combined, this gives an increase of total traffic flowing along the south section of Derwent Street at this time of **170%** and an increase in heavy vehicles of **440%** 

The discrepancy between my data and the Council's is probably due to the Council's raw data being based on a full 7 days. The Esplanade is the main thoroughfare to the landfill for the Eastern Suburbs. There is very little heavy traffic along The Esplanade during night time and on weekends. The Council's raw data could be re-analysed to provide data at different times of day.

.....

Routing the extra traffic along Trent or Reef Street, and then along The Parade and the south section of Derwent Street will cause people walking to Shorland Park to have to cross roads that have a significant increase in traffic. Shorland Park is Island Bay's local playground and making access more difficult should not be done

Additionally, every 12 minutes during weekdays a No1 bus has to turn at the intersection of Reef Street and The Parade. This often requires the driver to do a reversing operation to be able to get around. Increased traffic through this intersection will exacerbate the resulting traffic hold ups that occur.

The south section of Derwent Street is quite narrow, significantly increasing the traffic flowing through it, especially of heavy vehicles, will inevitably cause problems.

From 2002 to 2004 this section of Derwent Street was closed for a period of about two years while sewer drainage work was carried out. It caused little inconvenience because traffic could flow via The Esplanade. If The Esplanade is closed and further work needs to be undertaken in the future there will be no alternative route.

Because of all the above I oppose the closing of The Esplanade.

2: General Comments.

I have been a user of Shorland Park for over 25 years, firstly with my own children, and now with grandchildren. I've been pleased that there was the distinct barrier of The Esplanade between the park and the beach. As the children have grown they knew that they were allowed to play at the park, but if they were going to the beach they needed increased supervision.

Option 1 The removed sections of seawall show that the seawall is in poor condition, with reinforcing steel having corroded. Rebuilding the damaged section will leave the other original sections still in a weakened state.

Both Option 2 and Option 3 are possibly merely trying to solve a problem that has been caused by the storm water outlets preventing sand from replenishing the beach at its narrowest point. The 1930s photo on the WCC website shows the beach being much wider at this point. Another option would be to move the storm water outlets to a rocky section of shoreline.

The future: As sea levels rise the south end of Island Bay will be susceptible to damage. Additionally the road around the South Coast will become unusable. The Island Bay valley itself could be saved by building a dyke between the cliff by the Baithouse and the high land south of Shorland Park. Any decision should bear this eventuality in mind.

Thank you for the opportunity to make a submission.

Yours faithfully Malcolm Moore

### **Sharon Bennett**

From: Sent: To: Subject: Hanne Jostensen <jostensh@gmail.com> Monday, 10 November 2014 6:52 p.m. BUS: Policy Submission submission

Hi there

I support the idea of connecting the park with the beach, and if you are to close off any residential streets, then please consider making them one way streets to reduce the traffic, and also put down speed bumps, large enough speed bumps to force vehicles to slow down, not just small ones that are a nuisance but that you can race over.

Also please ensure that there are lots of crossings to make it safer for pedestrians. The current crossing options around the surf club area are insufficient.

Hanne Jostensen 43 Brighton Street Island Bay

Section one - your details					
We are keen to get your views on the options for the Island Bay sea	wall.				
You can have your say by:					
<ul> <li>submitting online at Wellington.govt.nz</li> </ul>	• phoning us on 499 4	444.			
<ul> <li>emailing a submission to islandbayseawall@wcc.govt.nz</li> </ul>	Submissions close at 5pi	n, Monda	y 10 Novemb	er 2014.	
<ul> <li>completing this form and posting it using the FreePost form at the back of this booklet</li> </ul>					
Enter your name and contact details					
Mr Mrs Ms Miss Dr					
First name*	Last name				
Heater + Graham	- 1				
Street address*	Campbell.				
16 Reef St. Island Bau	,				
Phone/mobile Email					
0224062005 Pinea	onlehuma	CCA	.net.r	12	
* Mandatory fields	ppcicity	101	en	5	
I am making a submission 🛛 As an individual 🗌 On beha	alf of an organisation				
Name of organisation					
Number of people whose views are represented by this submission:	2				
How have you gathered these people's views?					
Husband , will low low	au dia		+		
HUSBONO + Myc - Neh	ave asons	500	this ,	ssine	
Husband + info - we h and given it much that	ught.				
Please let us know if you would like to make an oral submission. Dat	'		_	No	
				11.6	
<b>Disclaimer:</b> all submissions [including name and contact details] are publicised and used for the administration of the consultation process. All information will be hel access and correct personal information.	d made available to elected men d by Wellington City Council, Wa	akefield Stre	e public. Person et and submitte	at information rs have the ri	ght to
Section two - questions	1990				
The Council has identified five options to resolve the damage to the option below:	Island Bay Seawall. Please	indicate l	now you feel	about each	
	Strongly				Strongly
	agree		5		disagree
Option 1	1	2	3	4	5
Option 2	1	2	3	4	5
Option 3		2	3	4	5

Option 5

Option 4

õ

Graham and Heather Campbell 16 reef St Island Bay

ĩ

### Our preferred option is no 3.

This improves what is already there by allowing the natural contour of the beach to prevail but without drastically altering what has worked well for the Island Bay community for many many years.

This would maintain the special character of the seafront Esplanade for all to enjoy – beach visitors, pedestrians, cyclists and vehicle traffic, even people parked in cars who can still enjoy the view and closeness of the sea. Some people can no longer walk on a beach but The Esplanade provides the perfect place to enjoy one of Wellington's most special places.

**Option 1** is also acceptable but doesn't address the problem of further high sea surges hitting the most vulnerable and narrow part of the beach.

**Option 2** may be acceptable if the extra sand wouldn't harm the bay marine ecosystem.

Options 4 and 5 radically alter the character of Island Bay beach and surrounding streets. They stop direct access to part of the beach from the road. Both options decrease the number of car parks close to the beach, limiting access for people who can't walk far. Option 4 concentrates traffic to Reef St. Option 5 concentrates all traffic to Brighton St and Trent Street. This traffic includes large numbers of heavy trucks that currently head to and from Owhiro Bay area.

#### **Options 4 and 5**

The intersection of Reef St and The Parade already requires special attention and care as there is a busy pedestrian crossing on the corner used by many children and adults going and coming from Shorland Park. The buses also turn around at this junction despite very little room to spare. Visability when turning right from Reef Street, north into The Parade is poor because of the Shorland park foliage and the angle of the southern end of The parade. Other buses not in service frequently park further along Reef St, beside the park taking up multiple park places.

I am unaware of any specific official traffic analysis but from my recent observations (walking The Esplanade daily and living in Reef St) I believe the traffic is about evenly divided. Nearly half the traffic uses The Esplanade by travelling to/from Owhiro Bay direction and to/from Lyall Bay direction.

The other half either turns off The Esplanade into Reef St (to The Parade) at the Reef St/Esplanade junction or joins the Esplanade from Reef St.

A small percentage of traffic uses the junction of the Esplanade/Brighton St to leave or join the Esplanade. (They either continue along Brighton St or Trent St)

With Option 4 and doubling the traffic along Reef St including the addition of large heavy trucks (travelling to and from Owhiro Rd using the WCC dumping station,) there will be a significant traffic load which will make all activity in Reef St more hazardous. In particular the angle parking and parallel parking for beach and park users, crossing the road, using the pedestrian crossing at The Parade corner, vehicle traffic at this corner turning in any direction, and buses turning around at the end of their route or parked at 'rest' in Reef St.

The southern end of The Parade/Derwent St will also experience double the traffic volume with the diversion of traffic wanting to head towards or from Owhiro Bay. In particular the intersection of Derwent St with The Esplanade is ill suited for increased traffic as Beach St intersects here as well.

By closing part of The Esplanade parking for both Shorland Park and the beach will be reduced.

The increased traffic along two sides of Shorland park will create greater risks for people, especially children crossing these adjacent roads.

Currently Shorland Park has specific boundaries with roads on three sides and houses on one side. This means the park is clearly visible from all sides. Parents and children feel safe here.

I am concerned that by extending the southern boundary towards the beach by dunes – the park loses some visibility. People can drift into the area and disappear again via the beach. I am not sure this will make the park as safe for children as it is at present.

Supervising adults are well aware of the road boundaries of the park as are older children. People are vigilant for this. By extending the park to dunes to the sea – the defined boundary becomes less clear. I would be concerned that children could be at risk of wandering unsupervised near water.

If option 4 closes part of The Esplanade and the area become dunes there will be a vast area of new sand. At present in strong southerlies, walking on the beach is nigh impossible because of swirling sand storms. Sand hitting the skin and being blown into eyes is painful and most unpleasant. Although the beach is well below the level of the road and has a significant protective beach wall front most of it - sand still blows 100s of meters inland. The Esplanade is frequently covered in sand. Our vehicles, house, garden and lawns in Reef St get covered in sand. By establishing large dunes of sand, at a higher level than the existing beach and by removing the sea front wall, the sand storms will be far more significant and irritating for all houses in the immediate neighbourhood, as well as creating even greater sand deposits on roads and footpaths. Whilst planting will eventually help this problem, sand is still blown despite ground cover. In Option 5 the creation of even larger dunes here would provide even more sand to be blow around in southerlies causing this problem to extend over a far greater area.

Trent Street and Brighton Street would significantly change from being quiet streets to very busy thoroughfares.

The Esplanade running though Island Bay is one of New Zealand's most beautiful coastal drives. As part of a coastal road that stretches from the far south west near the Red Rocks walkway and winds around the coast all the way to Lyall Bay and beyond, there are few roads that offer such extensive and beautiful coastal views for walkers, cyclists and vehicles. I travel this road most days and never cease to admire the ever changing seascape. I am extremely grateful to the intelligent foresight of past Wellingtonians who created this amazing coastal route for everyone to enjoy. I hope that The Esplanade continues to be part of Island Bay community without being fragmented and altered changing its iconic character and function.

Allamphell Johanno beec

#### **Sharon Bennett**

From:
Sent:
To:
Subject:

Francesca De Gregorio <unsey@xtra.co.nz> Monday, 10 November 2014 10:58 p.m. BUS: Policy Submission Island Bay SeaWall

Hello there, I would like to submit a submission for the Island Bay Seawall.

I am in favor of option 1 keep the wall as it is.

Kind Regards Francesca De Gregorio 169 The Parade Island Bay Wellington.

# Island Bay Seawall: SUBMISSION FORM

395

Section one - your details				
We are keen to get your views on the options for the Isla	nd Bay seawall.			
<ul> <li>You can have your say by:</li> <li>submitting online at Wellington.govt.nz</li> <li>emailing a submission to islandbayseawall@wcc.govt</li> <li>completing this form and posting it using the FreePost the back of this booklet</li> </ul>			ber 2014.	
Enter your name and contact details				
Mr Mrs Ms Miss First name* MARGARET Street address* 218 THE ESPLANADE	Dr Last name CHARLES , ISLAND BAY,	LIE (LIA	IC. TON	6077
Phone/mobile Em	and the second sec	needin	9	0023
	311			
* Mandatory fields				
I am making a submission 🗹 As an individual	On behalf of an organisation		- degaration	
Name of organisation				11
How have you gathered these people's views?	niscion. Datas and time for this to be see	firmed. Yes	N	
Please let us know if you would like to make an oral subr Disclaimer: all submissions [including name and contact details] are used for the administration of the consultation process. All information access and correct personal information.	publicised and made available to elected member	s and the public. Perso	nal informatio	on will be
Section two - questions				
The Council has identified five options to resolve the dan option below:	nage to the Island Bay Seawall. Please ind Strongly	licate how you feel	l about eacl	h
	agree			disagree
Option 1		2 3	4	5
Option 2	1	2 3	4	5
Option 3	1	2 3	4	5
Option 4	1	2 3	4	5
Option 5	1	2 3	4	(5)

Do you have any feedback or comments on the five options that have been identified?

(\*please indicate which option you are referring to)

Option 2. Looks good on paper, but the mighty ocean Shifts sand overnight, and in big quantities, so any man made additions would be unlikely to last without constant maintenence - I question the purpose. Our home has a direct view of all the Esplanade traffic. It's considerable. My objections to options 4 and 5 are solely to do with the traffic flow on the Esplanade; and the safety of all road users.

395

Option 3, 4, 5,

These both re-route the heavy traffic load on Esplan (especially those enroute to Owhiro Valley - the tip, and a main access to the city) causing extra road junctions and traffic hazards, absolutely unnecessarily in my ories. Option 4.

Diversion of traffic along Reef St will cause a major intersection of tip traffic with twing trolley buses then a few youds down the road, the junction of Milne Terrace with end of Dewent St will be made very difficult to exist with heavy traffic from both directions, and poor do exist with heavy traffic from both directions, and poor driver visibility of or the north board traffice.

To finish this diversion, one faces the 'road calming' mess at the juction of Beach Sizer with the Esplanade please leave the road as it is presently laid out.

Option 5, Surely it cannot be an option, to reroute heavy traffic through Warrow Trent St! or even worse, to take it up Brighton St (eneway in) down Liffey to Humber to a left hand turn. on the Pavade. From a heavy traffic point of view this is ridiculous. I am not a road planner, but as a local resident and mature driver, please use wisdomin plannin

Section two - questions (continued) Do you have a preferred option and can you tell us more about why you chose your preferred option? What are the things that are important to you in making your decision? preferred option (1) Status quo. Most Simplest, cheapest, least invasive, and heffective, Do you have any alternative ideas about how to manage long-term coastal hazards in the area of the Island Bay Esplanade between Brighton Street and the southern end of Shorland Park? Deal with long term costal hazards as they arise. assist by 1) regular clearing of sand from footpaths + drains 2) remove, by bulldozer, and redistribute over beach, the wind blown sand dunes that form against the eastern side of bay, before gales from the South blow the lot up Buginton Street, Maybe needed twice a year.

39!

Do you have any other comments you would like to make?

1355

Jat fold here – fasten here once folded

Thank you for your comments. Please return this submission form by 10 November 2014.



Absolutely Positively Wellington City Council <sup>Me Heke Ki Fõneke</sup>

0012 redmuN ythorttuA teo9ee13

FreePost Island Bay Seawall (COP001) Wellington City Council PO Box 2199 Wellington 6140



## **Island Bay Seawall: SUBMISSION FORM**

	Section one - your details					
	We are keen to get your views on the options for the Island Bay seawall.					
	You can have your say by:					
	submitting online at Wellington.govt.nz	phoning us on 499 44	44.			
	emailing a submission to islandbayseawall@wcc.govt.nz	missions close at 5pm	, Monday 10	) Novembo	er 2014.	
	<ul> <li>completing this form and posting it using the FreePost form at the back of this booklet</li> </ul>					
	Enter your name and contact details					
	Mr     Mrs     Ms     Miss     Dr       First name*     Barsy     Last r	name Charl	Se S			
	Street address # 248 The Esplande, Island B	ay, Wgtor	2 - 14 - 14 <b>2</b> - 14	- ··· ·		· · · · ·
	Phone/mobile 9346468 Email banc	tm. c.herl	CS (P)	clear	. tan .	rz
	* Mandatory fields	. <u> </u>			1 ant 141 1	- *** * *
	I am making a submission 🗹 As an individual 📋 On behalf of a	an organisation				
	Name of organisation	• • • • • •			,	:
	Number of people whose views are represented by this submission:					
	How have you gathered these people's views?					
	Please let us know if you would like to make an oral submission. Dates an	d time for this to be co	onfirmed.	Yes	No	
	<b>Disclaimer:</b> all submissions [including name and contact details] are publicised and made used for the administration of the consultation process. All information will be held by W access and correct personal information.	available to elected memb	ers and the p	iblic. Person Ind submitte	al informatio rs have the ri	n will be ght to
Construction of the local division of the lo	Section two - questions					
	The Council has identified five options to resolve the damage to the Islam option below:	d Bay Seawall. Please	indicate how	v you feel	about each	
		Strongly				Strongly disagree
		agree	2	3	4	5
	Option 1	<u> </u>	-	~	-	-

Option 1	(1)	2	3	4	5
Option 2	1	2	3	4	5
Option 3	1	2	3	4	5
Option 4	1	2	3	4	5
Option 5	1	2	3	4	5
1356					

Do you have any other comments you would like to make?	39
· · · · · · · · · · · · · · · · · · ·	

#### 1st fold here - fasten here once folded

# Thank you for your comments. Please return this submission form by 10 November 2014.

		2nd fold here	
Fr	cePost Authority Number 2199	CARRIED BY NEW ZEALAND POST 610-13 04	4 NOV 14
	bsolutely Positively Vellington City Council <sup>e Heke Ki Põneke</sup>	>>> GOT A QUESTION? WEST WWW. ?	ELP < <<
	FreePost Island Bay Seawall (COPO01) Wellington City Council PO Box 2199 Wellington 6140		
		1357	

## **Island Bay Seawall: SUBN**

sland Bay Seawall: SUBMISSION FORM				
brand Day beatrain bebin				
Section one - your details				
We are keen to get your views on the options for the Island Bay	seawall.			
You can have your say by:				
<ul> <li>submitting online at Wellington.govt.nz</li> </ul>	• phoning us on 499 4444.			
<ul> <li>emailing a submission to islandbayseawall@wcc.govt.nz</li> </ul>	Submissions close at 5pm, Monday 10 November 2014.			
<ul> <li>completing this form and posting it using the FreePost form a the back of this booklet</li> </ul>	t			
Enter your name and contact details				

<ul> <li>completing this form and posting it using the FreePost form at the back of this booklet</li> </ul>
Enter your name and contact details
☐ Mr ✓ Mrs ☐ Ms ☐ Miss ☐ Dr
First name* TANYA Last name
TANYA DRAWBRIDGE (ASHKEN)
302 THE ESPLANADE, ISLAND BAY, WATN 6023
Phone/mobile Email
04 9718151 tanya. ashten equail.com
* Mandatory fields
I am making a submission 🗹 As an individual 🗌 On behalf of an organisation
Name of organisation
Number of people whose views are represented by this submission:
How have you gathered these people's views?
Please let us know if you would like to make an oral submission. Dates and time for this to be confirmed. 🗹 Yes 🗌 No
Disclaimer: all submissions [including name and contact details] are publicised and made available to elected members and the public. Personal information will be used for the administration of the consultation process. All information will be held by Wellington City Council, Wakefield Street and submitters have the right to

access and correct personal information.

#### Section two – questions

The Council has identified five options to resolve the damage to the Island Bay Seawall. Please indicate how you feel about each option below:

	Strongly agree	1			Strongly disagree
Option 1	1	2	3	4	5
Option 2	1	2	3	4	5
Option 3	1	$\left( 2 \right)$	3	4	S
Option 4	1	2	3	4	5
Option S	1	2	3	4	5

Do you have any feedback or comments on the five options that have been identified?

(\*please indicate which option you are referring to)

In reference to Option 4; it's a vice idea to connect the Pank with the beach, & I know Where this has been dore: Westport, conveticut, near New York. But, it wouldn't work here because the traffic would have to be diverted along Derwent St, which is very narrow + residentual People have no gavages & have to Park on the road. Merefor L opt for eption 3, with reservations listed overleaf.

.

Do you have a preferred option and can you tell us more about why you chose your preferred option?

39

What are the things that are important to you in making your decision?

Do you have any alternative ideas about how to manage long-term coastal hazards in the area of the Island Bay Esplanade between Brighton Street and the southern end of Shorland Park?

Do you have any other comments you would like to make?

There may be no need to realign the road too much, as it's very wide. The powerment would need to be realigned, taking in part of the existing road.

#### 1st fold here – fasten here once folded

## Thank you for your comments. Please return this submission form by 10 November 2014.

2nd fold here

FreePost Authority Number 2199

Absolutely Positively Wellington City Council Me Heke Ki Põneke CARRIED BY NEW ZEALAND POST 610-13 4 XOW

397

FreePost Island Bay Seawall (COPO01) Wellington City Council PO Box 2199 Wellington 6140

### 3<mark>98</mark>

## Island Bay Seawall: SUBMISSION FORM

Section one - your details					
We are keen to get your views on the options for the Island Bay sea	vall.				
You can have your say by:					
<ul> <li>submitting online at Wellington.govt.nz</li> </ul>	<ul> <li>phoning us on 499 4</li> </ul>	1444			
<ul> <li>emailing a submission to islandbayseawall@wcc.govt.nz</li> </ul>	Submissions close at 5p		10 Novem	ber 2014.	
<ul> <li>completing this form and posting it using the FreePost form at</li> </ul>	·				
the back of this booklet					
Enter your name and contact details					
Mr Mrs Ms Miss Dr	alan ya kuta kuta kuta kuta kuta kuta kuta kut	nigengegeliker (of self) egitet (di	en geriger of factoria and a second second		on an
	.ast name				
MARCUS	WEIGHT				
Street address*					
9. TRENT ST					
Phone/mobile Email					
383 9721 Weight	. Marcus @ g	mail.c	ion		
* Mandatory fields					
l am making a submission 🗹 As an individual 🗌 On behal	f of an organisation				
Name of organisation					
Number of people whose views are represented by this submission: L					
How have you gathered these people's views?					
Please let us know if you would like to make an oral submission. Date	s and time for this to be	confirmed	🗌 Yes	🗹 No	
Disclaimer: all submissions [including name and contact details] are publicised and used for the administration of the consultation process. All information will be held					
access and correct personal information.					
Section two - questions					
The Council has identified five options to resolve the damage to the Is	sland Bay Seawall. Please	indicate ho	ow you feel	about each	
option below:					
	Strongly agree				Strongly disagree
Option 1	(1)	2	3	4	5
Option 2	1	2	3	Â	5
Option 3	1	2	3	4	5
Option 4	1	2	3	4	5

Option 5

Do you have any feedback or comments on the five options that have been identified?

(\*please indicate which option you are referring to)

OPTIONS 1 AND 3 ARE THE BEST SOLUTIONS - JUST BECAUSE THE WALL NEEDS FIXING THERE IS NO NEED TO CHIANGE THE TRAFFIC FLOW.

Do you have a preferred option and can you tell us more about why you chose your preferred option?

What are the things that are important to you in making your decision?

SEE MY PREVIOUS COMMENT

Do you have any alternative ideas about how to manage long-term coastal hazards in the area of the Island Bay Esplanade between Brighton Street and the southern end of Shorland Park?

THE WHOLE OF THE SOUTH COAST WILL NEED ATTENTION NO COASTAL MAZARDS - FOLUS ON THE BIG PICTURE.



	39
Do you have any other comments you would like to make?	

#### 1st fold here - fasten here once folded

# Thank you for your comments. Please return this submission form by 10 November 2014.

	2nd fold here
FreePost Authority Number 2199	CARRIED BY NEW ZEALAND POST 610-12
Absolutely Positively <b>Wellington</b> City Council Me Heke Ki Pöneke	SAN BY NEW ZEALAND PUST 610-12 4 704 14 SAN 50T A QUESTION? TIME AND NZAJELA (***
FreePost Island Bay Seawall (COP001) Wellington City Council	

PO Box 2199 Wellington 6140

## Island Bay Seawall: SUBMISSION FORM

Ý

Section one - your details	State of the				
We are keen to get your views on the options for the Island Bay sea	wall.				
You can have your say by: <ul> <li>submitting online at Wellington.govt.nz</li> </ul>	• phoning us on 499	1444.			
<ul> <li>emailing a submission to islandbayseawall@wcc.govt.nz</li> <li>completing this form and posting it using the FreePost form at the back of this booklet</li> </ul>	Submissions close at 5	om, Monda <u>y</u>	y 10 Novem	ber 2014.	
Enter your name and contact details					
Mr Mrs Ms Miss Dr					
First name*	Last name				
Allison MARGARET. Street address*	GRECO				
	birNie -	Kive	d in ,	Is Bay	, for
Phone/mobile Email		- 70	) $y(c)$	RS	
976 - 2231			/		
* Mandatory fields					
I am making a submission 🛛 🗹 As an individual 🗌 On beha	f of an organisation				
Name of organisation	*			-	
Number of people whose views are represented by this submission:	/				
How have you gathered these people's views?					
	*				
Please let us know if you would like to make an oral submission. Date	s and time for this to be	confirmed.	Yes	No	
<b>Disclaimer:</b> all submissions [including name and contact details] are publicised and used for the administration of the consultation process. All information will be held access and correct personal information.	made available to elected mer by Wellington City Council, W	nbers and the akefield Stree	public. Persor t and submitte	hal information ars have the rig	n will be ght to
Section two - questions	A STATE OF A				14-17-2
The Council has identified five options to resolve the damage to the le option below:	sland Bay Seawall. Please	indicate h	ow you feel	about each	
	Strongly agree				Strongly disagree
Option 1	1	2	3	4	5
Option 2	1	2	3	4	5
Option 3	1	2	3	4	5
Option 4	1	2	3	4	5
Option 5	1	2	3	4	5

Do you have any feedback or comments on the five options that have been identified?

(\*please indicate which option you are referring to)

ø.

Do you have a preferred option and can you tell us more about why you chose your preferred option?

What are the things that are important to you in making your decision?

Do you have any alternative ideas about how to manage long-term coastal hazards in the area of the Island Bay Esplanade between Brighton Street and the southern end of Shorland Park?

		399
Do you have any other comments you would like to r	nake?	
	ŗ	

#### 1st fold here - fasten here once folded

**1** a

# Thank you for your comments. Please return this submission form by 10 November 2014.

. We mer talk or (L) 36 37 mer mer mer mer mit sit mer men mer mer mer tal ver mer mer mer mer mer mer mer mer	2nd fold here	
FreePost Authority Number 2199	CARRIED BY NEW ZEALAND POST 610-13	05 XOV 14
Absolutely Positively Wellington City Council Me Heke Ki Põneke	>>> GOT A QUESTION? YISIT WWW. A CONCO. N	12 / JEL 1 4 ( ( (
FreePost Island Bay Seawall (COP001) Wellington City Council PO Box 2199 Wellington 6140	*	

d




## Island Bay Seawall: SUBMISSION FORM

Section one - your details			1 . 1	n-assig	THE P
We are keen to get your views on the options for the Island Bay sea	wall.				
<ul> <li>You can have your say by:</li> <li>submitting online at Wellington.govt.nz</li> <li>emailing a submission to islandbayseawall@wcc.govt.nz</li> <li>completing this form and posting it using the FreePost form at the back of this booklet</li> </ul>	• phoning us on 499 Submissions close at 5		y 10 Novem	ber 2014.	
Enter your name and contact details		-			
Mr Mrs Ms Miss Dr   First name*   Fardinando   Fardinando   Street address*   53 Mersey   Phone/mobile   Email   3037212   * Mandatory fields   I am making a submission   Name of organisation   Number of people whose views are represented by this submission: How have you gathered these people's views?	Last name Ret	294 Is	laua	13	
Please let us know if you would like to make an oral submission. Data <b>Disclaimer:</b> all submissions [including name and contact details] are publicised and used for the administration of the consultation process. All information will be held access and correct personal information. <b>Section two – questions</b> The Council has identified five options to resolve the damage to the option below:	made available to elected men d by Wellington City Council, W	nbers and the /akefield Stree	et and submitte	nal informatio ers have the ri	ight to
Option 1	1	2	3	4	5
Option 2	(1)	2	3	4	5
Option 3	1	2	3	4	(5)
Option 4	1	2	3	4	5
Option 5	1	2	3	4	6

Do you have any feedback or comments on the five options that have been identified?

(\*please indicate which option you are referring to)

N.



Do you have a preferred option and can you tell us more about why you chose your preferred option?

What are the things that are important to you in making your decision?

Do you have any alternative ideas about how to manage long-term coastal hazards in the area of the Island Bay Esplanade between Brighton Street and the southern end of Shorland Park?

CARRIED BY HEN ZERLAND POST PICTS PARAMENT

THE REPART OF TRACT WAN FIRTH AND TRACT OF A TOP (CC)

Do you have any	other comments	you would like to make?
-----------------	----------------	-------------------------

1st fold here - fasten here once folded

400

d

## Thank you for your comments. Please return this submission form by 10 November 2014.

2nd fold here CARRIED BY NEW ZEALAND POST 610-13 FreePost Authority Number 2199 Absolutely Positively Wellington City Council >>> GOT A QUESTION? VFre Me Heke Ki Põneke FreePost Island Bay Seawall (COP001) Wellington City Council P0 Box 2199 Wellington 6140



## **Island Bay Seawall: SUBMISSION FORM**

.

.

Section one - your details					
We are keen to get your views on the options for the Island Bay seawall.					
You can have your say by:					
submitting online at Wellington.govt.nz	phoning us on 499 4	444.			
emailing a submission to islandbayseawall@wcc.govt.nz     Sub	missions close at 5p	m, Monday	10 Noveml	ber 2014.	
<ul> <li>completing this form and posting it using the FreePost form at the back of this booklet</li> </ul>					
Enter your name and contact details					
Mr Mrs Ms Miss Dr		· · · · ·			
First name* Last r	name				
David	irahaw	l			
Street address*				,	
4 Silverpine Ave, Wood	dridge				
Phone/mobile Email					
0276670581 classicpe	nel@clea	arnet	12		
* Mandatory fields					
I am making a submission 🗹 As an individual 🗌 On behalf of a	n organisation	و ورو و و و و و و و و و و و و و و و و و			
Name of organisation					
Number of people whose views are represented by this submission:					
How have you gathered these people's views?					
Please let us know if you would like to make an oral submission. Dates and	time for this to be	confirmed	🗌 Yes		1
Disclaimer: all submissions [including name and contact details] are publicised and made used for the administration of the consultation process. All information will be held by We access and correct personal information.	available to elected mer ellington City Council, W	nbers and the akefield Stree	public, Persor at and submitte	nal informatio ers have the ri	л will be ght to
Section two - questions					
The Council has identified five options to resolve the damage to the Island option below:	l Bay Seawall. Pleas	e indicate h	ow you feel	about each	
	Strongly agree				Strongly disagree
Option 1	1	2	3	4	5
Option 2	1	2	3	4	5
Option 3	1	2	3	4	5
Option 4	1	2	3	4	5
Option 5		2	3	4	Ī

	401
Do you have any other comments you would like to make?	

#### 1st fold here - fasten here once folded

# Thank you for your comments. Please return this submission form by 10 November 2014.

	2nd fold here
	CARRIED BY NEW ZEALAND POST 610-13 04 NOV .
FreePost Authority Number 2199	SSS FOR A DUESTION? VISIT WWW NZ CD NZ FL
Absolutely Positively Wellington City Council Me Heke Ki Põneke	>>> GOT A QUESTION? VISIT WWW.NTECO.NZAEL (

FreePost Island Bay Seawall (COPO01) Wellington City Council PO Box 2199 Wellington 6140

### 

## Island Bay Seawall: SUBMISSION FORM

Current Direction Constraints         You can have your say by:         • submitting online at Wellington.govt.nz         • emailing a submission to islandbayseawall@wcc.govt.nz         • submitting online at Wellington.govt.nz         • ompleting this form and posting it using the FreePost form at the back of this booklet         Inter your name and control details         Mr       Mrs         Mrs       Mss         Phone/mobile       East name         Mr:       Associations         Phone/mobile       Email         Oct	Section one - your details					
You can have your say by:       • phoning us on 499 4444.         • emailing a submission to islandbayeeawall@wcc.govt.nz       Submissions close at Spm, Monday 10 November 2014.         • completing this form and posting it using the FreePost form at the back of this booklet       Submissions close at Spm, Monday 10 November 2014.         • completing this form and posting it using the FreePost form at the back of this booklet       Enter your name and contact details:         • Mr       Mrs       Miss       Dr         First name*       Last name       Image: Submission I Game Contact details         • Control of the Societ       Image: Submission I Game Contact details       Image: Submission I Game Contact details         • Street address*       Image: Submission I Game Contact details       Image: Submission I Game Contact details         • A Treet S I		Mall				
<ul> <li>subnitting online at Wellington.govt.nz <ul> <li>phoning us on 499 4444.</li> </ul> </li> <li>emailing a subnission to islandbayseawall@wcc.govt.nz <ul> <li>subnissions close at Spm, Monday 10 November 2014.</li> </ul> </li> <li>Subnissions close at Spm, Monday 10 November 2014.</li> </ul> <li>Enter your name and contact details <ul> <li>Mr</li> <li>Mrs</li> <li>Mr</li> <li>Mrs</li> <li>Mrs</li> <li>Mrs</li> <li>Mrs</li> <li>Mr</li> <li>Contact details</li> <li>Contact details</li> <li>Street address* <ul> <li>Grift name</li> <li>A Treet SF</li> <li>Issa n individual</li> <li>On behalt of an organisation</li> </ul> </li> </ul> </li> <li>Number of people whose views are represented by this submission: <ul> <li>I</li> </ul> </li> <li>How have you gathered these people's views?</li> <li>Please let us know if you would like to make an oral submission. Dates and time for this to be confirmed. <ul> <li>Yes</li> <li>No</li> </ul> </li> <li>Detained and encortation process. All information will be deted by wellington cup Contact, watched Street and upintters have the spith to a sprese <ul> <li>Street information</li> <li>Number of people whose views to resolve the damage to the island Bay Seawall. Please indicate how you feel about each option below:</li> <li>Street in the sidentified five options to resolve the damage to the island Bay Seawall. Please indicate how you feel about each option below:</li> <li>Streetly</li> </ul></li>						Maria Caralia (Cr
Submissions close at Spm, Monday 10 November 2014. completing this form and posting it using the FreePost form at the back of this booklet   Image: Start Spm, Monday 10 November 2014.   First name and contact details:   Image: Spm, Monday 10 November 2014.    First name and contact details:   Image: Spm, Monday 10 November 2014.    First name and contact details:   Image: Spm, Monday 10 November 2014.    First name and contact details:   Image: Spm, Monday 10 November 2014.    First name and contact details:   Image: Spm, Monday 10 November 2014.   First name and contact details:   Image: Spm, Monday 10 November 2014.   First name and contact details:   Image: Spm, Monday 10 November 2014.   First name and contact details:   Image: Spm, Monday 10 November 2014.   First name and contact details:   Image: Spm, Monday 10 November 2014.   First name and contact details:   Image: Spm, Monday 10 November 2014.   First name and contact details:   Image: Spm, Monday 10 November 2014.   First name and contact details:   Image: Spm, Monday 10 November 2014.   First name and contact details:   Image: Spm, Monday 10 November 2014.   Please let us know if you would like to make an oral submission. Dates and time for this to be confirmed.   Image: Spm, Monday 10 November 2014.   Please let us know if you would like to make an oral submission. Dates and time for this to be confirmed.   Image: Spm, Monday 10 November 2014.   Please let us know if you would like to ma						
• completing this form and posting it using the FreePost form at the back of this booklet   Enter your name and contact details   Mr   Mr   Mr   Mrs   Mrs <						
the back of this booklet   Enter your name and contact details   Mr    Mr   Mr <t< td=""><td></td><td>Submissions close at 5</td><td>om, Monda</td><td>ay 10 Novemb</td><td>er 2014.</td><td></td></t<>		Submissions close at 5	om, Monda	ay 10 Novemb	er 2014.	
Mr       Mrs       Mrs       Miss       Dr         First name*       Last name         Kirsken       Bartens         Street address*       Bartens         Phone/mobile       Email         O2-1 77799704       Kirsken. portcons & gmail.con         *Modatory fields       I'am making a submission       As an individual       On behalf of an organisation         Name of organisation						
Mr       Mrs       Mrs       Miss       Dr         First name*       Last name         Kirsken       Bartens         Street address*       Bartens         Phone/mobile       Email         O2-1 77799704       Kirsken. portcons & gmail.con         *Modatory fields       I'am making a submission       As an individual       On behalf of an organisation         Name of organisation	Enter your name and contact details					
First name*       Last name         KivSkn       Gr-Cons         Street address*       Gr-Cons         Phone/mobile       Email         O2-1 7779707       kivSkn. portcons @ gmail.com         * Mandatory fields       Iam making a submission         I am making a submission       As an individual       On behalf of an organisation         Name of organisation						
Kirsden       Gr-tcons         Street address*       Groteuns         Phone/mobile       Email         0217779974       kirsden. porteons egmail.con         * Mandatory fields       I am making a submission         I am making a submission       I As an individual On behalf of an organisation         Name of organisation       Image: Street address         Number of people whose views are represented by this submission:       Image: Street address         Please let us know if you would like to make an oral submission. Dates and time for this to be confirmed.       Ves         Disclaimer: all submissions finduding name and contect details) are publicised and made available to elected members and the public. Personal information will be used for the administration of the consultation process. All information will be held by Wellington City Council, Wakeheld Street and submitters have the right to access and correct personal information.         Section two - questions         The Council has identified five options to resolve the damage to the Island Bay Seawall. Please indicate how you feel about each option below:         Strongly agree       Strongly diagree         Option 1       1       2       3       4       5		ast name				
Street address*     A Trent St      Phone/mobile   Email   Option 1   0217777979704   kirsten. porteons egmail.con   * Mandatory fields   I am making a submission   I As an individual On behalf of an organisation   Name of organisation   Number of people whose views are represented by this submission:   Please let us know if you would like to make an oral submission. Dates and time for this to be confirmed.   Ves   Please let us know if you would like to make an oral submission. Dates and time for this to be confirmed.   Ves   Please let us know if you would like to make an oral submission. Dates and time for this to be confirmed.   Ves   Please let us know if you would like to make an oral submission. Dates and time for this to be confirmed.   Ves   No Disclaimer: all submissions [including name and contact dealis] are publicised and made available to elected members and the public. Personal information will be used for the admission to consultation process. All information will be held by Wellington City Council, Wakefield Street and submitters have the right to access and correct personal information. Section two-questions The Council has identified five options to resolve the damage to the Island Bay Seawall. Please indicate how you feel about each option below:   Strongly   agree   Option 1   1   2   3   4   5			<	*****		
Phone/mobile Email   O2-1 777 G704 kirsten. porteons egmail : con   * Mandatory fields   I am making a submission As an individual On behalf of an organisation   Name of organisation Name of organisation Number of people whose views are represented by this submission:   I   Please let us know if you would like to make an oral submission. Dates and time for this to be confirmed.    Please let us know if you would like to make an oral submission. Dates and time for this to be confirmed.    Please let us know if you would like to make an oral submission. Dates and time for this to be confirmed.    Please let us know if you would like to make an oral submission. Dates and time for this to be confirmed.    Please let us know if you would like to make an oral submission. Dates and time for this to be confirmed.    Please let us know if you would like to make an oral submission. Dates and time for this to be confirmed.    Please let us know if you would like to make an oral submission. Dates and time for this to be confirmed.    Please let us know if you would like to make an oral submission. Dates and time for this to be confirmed.    Please let us know if you would like to make an oral submission. Dates and time for this to be confirmed.    Please let us know if you would like to make an oral submission. Dates and time for this to be confirmed.    Please let us know if you would like to make an oral submission will be held by Wellington Cluc Council, Wakefield Street and submitters have the right to access and correct personal information.    Section two - questions   The Council has identified five options to resolve the damage to the Island Bay Seawall. Please indicate how you		101-100	->			
021 777 97 97 94       kivsken. porteons @gmail.com         * Mandatory fields       I am making a submission       I As an individual       On behalf of an organisation         Name of organisation	9 Trent St Island	Becj				
• Mandatory fields   I am making a submission As an individual   I am making a submission As an individual   On behalf of an organisation   Number of organisation   Number of people whose views are represented by this submission:   1   How have you gathered these people's views?   Please let us know if you would like to make an oral submission. Dates and time for this to be confirmed.   Ves   Vo   Disclaimer: all submissions [including name and contact details] are publicised and made available to elected members and the public. Personal information will be used for the administration of the consultation process. All information will be held by Wellington City Council, Wakefield Street and submitters have the right to access and correct personal information. Section two-questions The Council has identified five options to resolve the damage to the Island Bay Seawall. Please indicate how you feel about each option below:   Strongly Strongly   agree 0ption 1   1 2 3   4 5	Phone/mobile Email					
• Mandatory fields   I am making a submission As an individual   I am making a submission As an individual   On behalf of an organisation   Number of organisation   Number of people whose views are represented by this submission:   1   How have you gathered these people's views?   Please let us know if you would like to make an oral submission. Dates and time for this to be confirmed.   Ves   Vo   Disclaimer: all submissions [including name and contact details] are publicised and made available to elected members and the public. Personal information will be used for the administration of the consultation process. All information will be held by Wellington City Council, Wakefield Street and submitters have the right to access and correct personal information. Section two-questions The Council has identified five options to resolve the damage to the Island Bay Seawall. Please indicate how you feel about each option below:   Strongly Strongly   agree 0ption 1   1 2 3   4 5	027 777 9704 Kirste	n. porteon	sea	quail	· ca ~	
Name of organisation     Number of people whose views are represented by this submission:     1      How have you gathered these people's views?   Please let us know if you would like to make an oral submission. Dates and time for this to be confirmed.   Yes No   Disclaimer: all submissions [including name and contact details] are publicised and made available to elected members and the public. Personal information will be used for the administration of the consultation process. All information will be held by Wellington City Council, Wakefield Street and submitters have the right to access and correct personal information.   Section two - questions   The Council has identified five options to resolve the damage to the Island Bay Seawall. Please indicate how you feel about each option below:   Strongly agree   0ption 1   1   2   3   4				/		]
Number of people whose views are represented by this submission:       1         How have you gathered these people's views?         Please let us know if you would like to make an oral submission. Dates and time for this to be confirmed.       Yes       No         Disclaimer: all submissions [including name and contact details] are publicised and made available to elected members and the public. Personal information will be used for the administration of the consultation process. All information will be held by Wellington City Council, Wakefield Street and submitters have the right to access and correct personal information.         Section two – questions       The Council has identified five options to resolve the damage to the Island Bay Seawall. Please indicate how you feel about each option below:       Strongly agree       Strongly disagree         Option 1       1       2       3       4       5	I am making a submission I As an individual 🗌 On behal	f of an organisation				
Number of people whose views are represented by this submission: 1   How have you gathered these people's views?   Please let us know if you would like to make an oral submission. Dates and time for this to be confirmed. Yes   No   Disclaimer: all submissions [including name and contact details] are publicised and made available to elected members and the public. Personal information will be used for the administration of the consultation process. All information will be held by Wellington City Council, Wakefield Street and submitters have the right to access and correct personal information. Section two - questions The Council has identified five options to resolve the damage to the Island Bay Seawall. Please indicate how you feel about each option below:   Strongly Strongly   agree Qitsagree   Option 1 1 2 3 4	Name of organisation					
How have you gathered these people's views?         Please let us know if you would like to make an oral submission. Dates and time for this to be confirmed.       Yes       Yes       Yes         Disclaimer: all submissions [including name and contact details] are publicised and made available to elected members and the public. Personal information will be used for the administration of the consultation process. All information will be held by Wellington City Council, Wakefield Street and submitters have the right to access and correct personal information.         Section two - questions       The Council has identified five options to resolve the damage to the Island Bay Seawall. Please indicate how you feel about each option below:						
Please let us know if you would like to make an oral submission. Dates and time for this to be confirmed. Yes   Disclaimer: all submissions [including name and contact details] are publicised and made available to elected members and the public. Personal information will be used for the administration of the consultation process. All information will be held by Wellington City Council, Wakefield Street and submitters have the right to access and correct personal information.   Section two - questions   The Council has identified five options to resolve the damage to the Island Bay Seawall. Please indicate how you feel about each option below:   Strongly   agree   Option 1   1 2 3 4 5	Number of people whose views are represented by this submission: $ig\lfloor$					
Please let us know if you would like to make an oral submission. Dates and time for this to be confirmed. Yes   Disclaimer: all submissions [including name and contact details] are publicised and made available to elected members and the public. Personal information will be used for the administration of the consultation process. All information will be held by Wellington City Council, Wakefield Street and submitters have the right to access and correct personal information.   Section two - questions   The Council has identified five options to resolve the damage to the Island Bay Seawall. Please indicate how you feel about each option below:   Strongly   agree   Option 1   1 2 3 4 5	How have you gathered these people's views?					
Disclaimer: all submissions [including name and contact details] are publicised and made available to elected members and the public. Personal information will be used for the administration of the consultation process. All information will be held by Wellington City Council, Wakefield Street and submitters have the right to access and correct personal information.         Section two ~ questions         The Council has identified five options to resolve the damage to the Island Bay Seawall. Please indicate how you feel about each option below:         Strongly agree       Strongly disagree         Option 1       1       2       3       4       5						
Disclaimer: all submissions [including name and contact details] are publicised and made available to elected members and the public. Personal information will be used for the administration of the consultation process. All information will be held by Wellington City Council, Wakefield Street and submitters have the right to access and correct personal information.         Section two ~ questions         The Council has identified five options to resolve the damage to the Island Bay Seawall. Please indicate how you feel about each option below:         Strongly agree       Strongly disagree         Option 1       2       3       4       5						
Disclaimer: all submissions [including name and contact details] are publicised and made available to elected members and the public. Personal information will be used for the administration of the consultation process. All information will be held by Wellington City Council, Wakefield Street and submitters have the right to access and correct personal information.         Section two ~ questions         The Council has identified five options to resolve the damage to the Island Bay Seawall. Please indicate how you feel about each option below:         Strongly agree       Strongly disagree         Option 1       2       3       4       5						
Disclaimer: all submissions [including name and contact details] are publicised and made available to elected members and the public. Personal information will be used for the administration of the consultation process. All information will be held by Wellington City Council, Wakefield Street and submitters have the right to access and correct personal information.         Section two ~ questions         The Council has identified five options to resolve the damage to the Island Bay Seawall. Please indicate how you feel about each option below:         Strongly agree       Strongly disagree         Option 1       2       3       4       5				_	_/	
used for the administration of the consultation process. All information will be held by Wellington City Council, Wakefield Street and submitters have the right to access and correct personal information.         Section two - questions         The Council has identified five options to resolve the damage to the Island Bay Seawall. Please indicate how you feel about each option below:         Strongly agree       Strongly disagree         Option 1       1       2       3       4       5	Please let us know if you would like to make an oral submission. Date	s and time for this to be	confirmed	. 🗌 Yes	L No	
Access and correct personal information.  Section two ~ questions  The Council has identified five options to resolve the damage to the Island Bay Seawall. Please indicate how you feel about each option below:  Strongly agree  Option 1  1 2 3 4 5	<b>Disclaimer:</b> all submissions [including name and contact details] are publicised and r used for the administration of the consultation process. All information will be held	nade available to elected mer	bers and th	e public. Persona	al informatio	n will be
The Council has identified five options to resolve the damage to the Island Bay Seawall. Please indicate how you feel about each option below:          Strongly agree       Strongly disagree         Option 1       1       2       3       4       5	access and correct personal information.	by weangton city councit, w	akenetu sue	et and submitte	s nave the n	gnt to
The Council has identified five options to resolve the damage to the Island Bay Seawall. Please indicate how you feel about each option below:          Strongly agree       Strongly disagree         Option 1       1       2       3       4       5	Section two - questions					
option below: Strongly agree Strongly disagree Option 1 1 2 3 4 5		and Ray Segural Place	undicato k	nou vou fool :		
agree     disagree       Option 1     1     2     3     4     5		and buy Jeowall, Fiedst		Jow you leet a		
Option 1 1 2 3 4 5						
	Option 1		2	3	4	
	Option 2	1				
Option 3 1 2 (3) 4 5	Option 3	1		$\sim$		
Option 4 1 2 3 4 5	•					
Option 5 1 2 3 4 (5)	·			-		$\overline{\bigcirc}$



Do you have any feedback or comments on the five options that have been identified?

(\*please indicate which option you are referring to)

Option 2 is ill-founded for two reasons. Firstly any sand that is added will quickly be either washed away or blown away. Secondly, what are the riles regarding marine reserves? Swely if nothing remarel from a reserve, adding sand would also be wrong. 1 live in Trent st Options 4 and 5 and already the trattic is noisy and and army " Closing any part of often speeding. Closing any part of the Esplanade would make this even the Esplanade would make this even worse. Please don't do this.

Do you have a preferred option and can you tell us more about why you chose your preferred option?

What are the things that are important to you in making your decision?

Option 1 - Just put the wall back as it was . It lasted a long time with last year's storm, and is still time in the rest of the bay. Option 2 is pressectionly the same but would just waste money on sand as well. Option 3 is my next preferred option, but I think would be expensive, and takes away the historic aspect of the existing wall.

Do you have any alternative ideas about how to manage long-term coastal hazards in the area of the Island Bay Esplanade between Brighton Street and the southern end of Shorland Park?

Why worry about this stretch of the coast they other areas also are being afected (Owhiro Bay where the fout path is being propped up ) and between Houghton Bay and Princess Bay (umenty being fixed): Just repair it without meddling - it faels like the V.C. is taking advantage of the storm to push though radical change without a mandate.

Do you have any other comments you would like to make?

1st fold here - fasten here once folded

Thank you for your comments. Please return this submission form by 10 November 2014.

2nd fold here

FreePost Authority Number 2199

Absolutely Positively Wellington City Council Me Heke Ki Põneke CARRIED BY NEW ZEALAND POST 610-12 4 OW 14 >>> 50T A QUESTION? FILTER

\_ \_ \_ \_ \_ \_ \_ \_ \_ \_ \_ \_ \_ \_ \_ \_

đ

40

FreePost Island Bay Seawall (COP001) Wellington City Council PO Box 2199 Wellington 6140

**R8** Island Bay School **6** Thames Street **Island Bay** Wellington 6023

10 November 2014

Attention: Lisa McLaren

**Island Bay Seawall** 

Wellington City Council

PO Box 2199

Wellington 6140

Dear Lisa,

The children really understood your talk and have had a lot to say about it. We drew pictures and wrote letters concerning our view on what should happen to the seawall and Shorland Park.

Please find enclosed a few of these letters from the Rimu Syndicate who are the children aged between six and eight years. I don't think these children could make an oral submission however I did talk to the other syndicate about this as well so maybe they will respond.

Yours sincerely,

Alyson McRae Thena Lourantos R8 R8

sland bay, school hames street Island bay Wellington 6023 6 November 2014 Dear Wellington city condi-I agree with option number three be cause L still want to go through the middle of the park and the beach also can re pleeease have a little paddiling pool. so can you please choose option three yours sincerely Ben Luey Gae 7 1381

R8Island Bag School 6 Thames Street Island Bay Wellington 6023 6 November 2014 Dear Wellington City Council, Option 4 is the best because we can go from the park to the beach without crossing the road, and I think it would be safer too. Also about th park, I would like you to please to do a mini train track, and and water slide with warm and sortrof hot water. Back to the train track I wanted it to go from the park over the Sand dures to the beach. But you can walk over if you don't want to go on the train. Yours Sincerelys Meredith Banks 8 years old 1382

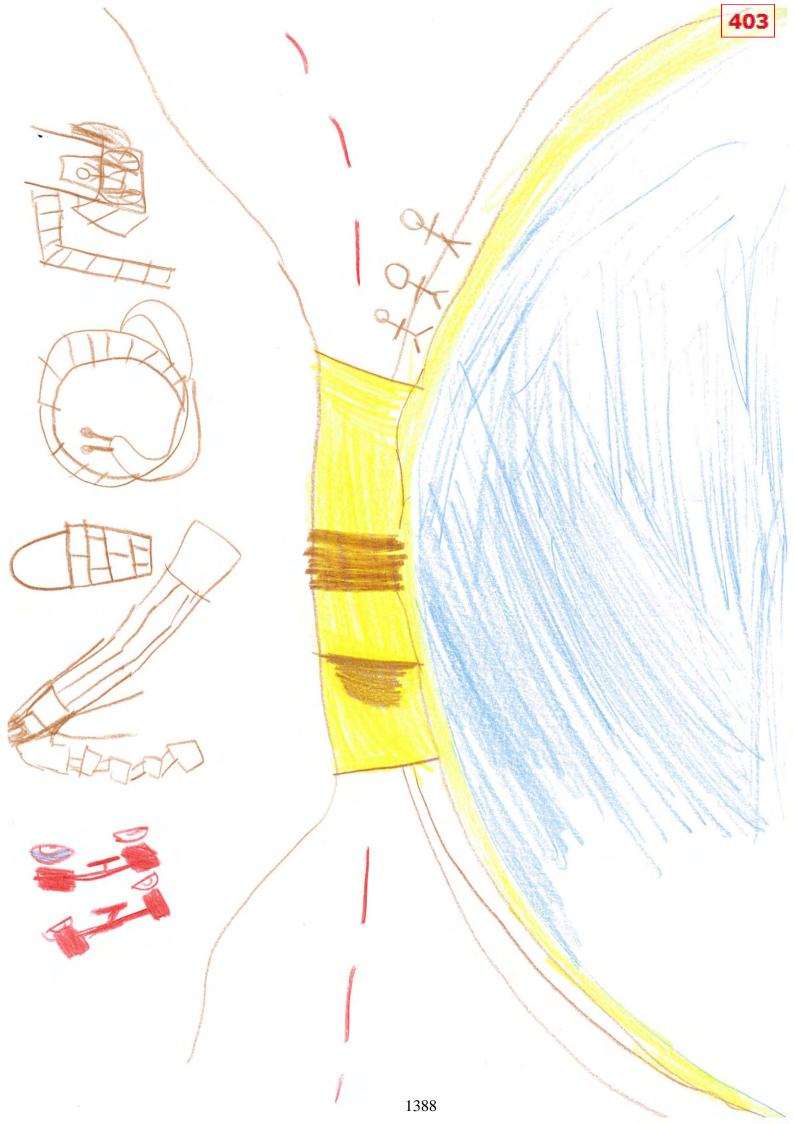
5 ear Wellington (ity Council tion agree Op. Ih 5 an go TO Par WO WO 9 0 1 96 ea  $(\alpha n)$ lay pa sand re sure the seaw Jeryours sincerely arcus lerum years of 1383 )

403 R8 Island bay School 6 Thames Street Island bay Wellington 6023 6 november 2014 Dear wellington city council, I believe that the best one is the four option. I think you can be able to go and cross the road from the park to the beach or from the beach to the park. When I want to be able to just go and cross to the other side AO I want to be able to walk to the beach and back to the park with out crossing a road. If I have to cross a load I have to take my family with me all the time. I want to just go all the wa just to get to the beach or part It is good for Kids so we can go and be safe with out being ran and be safe with out being ran

Sland Bay School hames - Street Sland Bay Tellington 6023 November 201 Dear wellington city council option four because twelve people in my class like option four and that is quite alot of people this why it is a good option of It is closerent is better that it is close and you don't get tired. 2. Because when the park is connected to the beach because it is safer because you don't have to cross the road and 3. It is a bigger place for Kids to play and also for some adults. 4. And last of all people get a bigger place to run/Jog/sprint/bike/scoot/play/walk. yours sincerely, shaq-ista sayed, 7 years 13851 d.

rame street Island bay Wellington 6023 Vovember 2014 Dear welling on city Councily indicate the beach to Shor Between the part and the lappol-po The beach Can there please be a gate and sand dunes. I want the gate, sand dunes, and a wall be cause if those things weren't there sea water could made everything muddy. The park will have more space. So please do option 4. elyo meodore

403 Strop bar Wellin 0 e Se Koh d. sincerely Archer T 1387















## Island Bay Seawall: SUBMISSION FORM

P

Section one - your details				
We are keen to get your views on the options for the Island Bay seawall.				- Enclosed
You can have your say by:				
submitting online at Wellington.govt.nz	phoning us on 499 4	444.		
emailing a submission to islandbayseawall@wcc.govt.nz	omissions close at 5p	m, Monday 10 N	ovember 2014.	
<ul> <li>completing this form and posting it using the FreePost form at the back of this booklet</li> </ul>				
Enter your name and contact details				
Mr Mrs Ms Miss Dr				
	name			
MATTHEW Street address*	AITKEN	$\sim$	1	r.
41 High St, Island Bay	welling	m, 6	0 23	
Phone/mobile Email	0			
021344852 Matta	o aitke	n-mcra	e.co.nz	
* Mandatory fields				14
I am making a submission As an individual On behalf of a	an organisation			
Name of organisation				
Number of people whose views are represented by this submission:				
How have you gathered these people's views?				
Please let us know if you would like to make an oral submission. Dates and	d time for this to be c	onfirmed.	Yes No	
Disclaimer: all submissions [including name and contact details] are publicised and made a	available to elected mem	pers and the public	Porconal information	will be
used for the administration of the consultation process. All information will be held by We access and correct personal information.	ellington City Council, Wa	kefield Street and su	bmitters have the rig	int to
Continue anotion				
Section two - questions	1 - Transcart - 71			
The Council has identified five options to resolve the damage to the Island option below:	Bay Seawall. Please	indicate how you	feel about each	
	Strongly			Charles I.
	agree			Strongly disagree
Option 1	1	2 3	4	(5)
Option 2	1	2 3	(4)*	5
Option 3	1	2 3	4	(5)
Option 4	(1)	2 3	4	5
Option 5	1	2 3	(4)	5
			$\bigcirc$	



Do you have any feedback or comments on the five options that have been identified?

(\*please indicate which option you are referring to)

. . K


I support option 4



Do you have a preferred option and can you tell us more about why you chose your preferred option?

What are the things that are important to you in making your decision?

Do you have any alternative ideas about how to manage long-term coastal hazards in the area of the Island Bay Esplanade between Brighton Street and the southern end of Shorland Park?



Thank you for your comments. Please return this submission form by 10 November 2014.

2nd fold here FreePost Authority Number 2199 Absolutely Positively Wellington City Council Free 🗹 Me Heke Ki Põneke FreePost Island Bay Seawall (COP001) Wellington City Council PO Box 2199 Wellington 6140

• 5

### 

## **Island Bay Seawall: SUBMISSION FORM**

Faction one - your details		C CONTRACTOR	1000		
Section one – your details We are keen to get your views on the options for the Island Bay seawa	0.				
You can have your say by:					
submitting online at Wellington.govt.nz	phoning us on 499 4				
emailing a submission to islandbayseawall@wcc.govt.nz	ubmissions close at 5pi	n, Monday 1	0 Novemb	er 2014.	
<ul> <li>completing this form and posting it using the FreePost form at the back of this booklet</li> </ul>					
the back of this booklet					
Enter your name and contact details					
Mr Mrs Ms Miss Dr					
First name* . La	st name				
Annee	Haytan				
Street address*	J				
140 Derwhit St, Island Bay					
Phone/mobile Email					
043836124		- China da c			
* Mandatory fields					
I am making a submission 🗋 As an individual 🗌 On behalf	of an organisation			- Constitu	
Name of organisation					
Number of people whose views are represented by this submission:					
the second stress and the second stress is used					
How have you gathered these people's views?					
Please let us know if you would like to make an oral submission. Dates	and time for this to be a	confirmed.	Yes		D
Disclaimer: all submissions [including name and contact details] are publicised and m	ade available to elected men	nbers and the p	ublic. Persor	nal informatio	on will be
used for the administration of the consultation process. All information will be held b access and correct personal information.	y Wellington City Council, Wa	akefield Street	and submitte	ers have the r	ight to
				-	12 12
Section two - questions	Sector Martin			a trad	
The Council has identified five options to resolve the damage to the Isl	and Bay Seawall. Please	indicate hov	w you feel	about each	n
option below:					Changed
	Strongly agree				Strongly disagree
Option 1	1)	2	3	4	5
Option 2	A	2	3	4	5
Option 3	1	2	3	4	5
Option 4	1	2	3	4	15
Option 5	1	2	3	4	45

Do you have any feedback or comments on the five options that have been identified?

(\*please indicate which option you are referring to)

.

Do you have a preferred option and can you tell us more about why you chose your preferred option?

What are the things that are important to you in making your decision?

Do you have any alternative ideas about how to manage long-term coastal hazards in the area of the Island Bay Esplanade between Brighton Street and the southern end of Shorland Park?

.

		40
Do you have any other comments you would like to ma	ke?	 
	, ,	
	1 ,	

### 1st fold here - fasten here once folded

# Thank you for your comments. Please return this submission form by 10 November 2014.

	2nd fold here
	CARRIED BY NEW ZEALAND POST 610-13 04 NOV 14
FreePost Authority Number 2199 Absolutely Positively Wellington City Council Me Heke Ki Põneke	>>> GOT A QUESTION? VISIT WWW.NZ CO.NZ-AELA (* (* Free States)
FreePost Island Bay Seawall (COPO01) Wellington City Council PO Box 2199	

Wellington 6140



## Island Bay Seawall: SUBMISSION FORM

ì

ŕ

You can have your say by:       • phoning us on 499 4444.         • emailing a submission to islandbayseaval@vec.govt.nz       • submissions close at \$pm, Monday 10 November 2014.         • completing this form and possing it using the FreePost form at the back of this bookiet       • submissions close at \$pm, Monday 10 November 2014.         • mailing a submission to islandbayseaval@vec.govt.nz       • submissions close at \$pm, Monday 10 November 2014.         • mage and contact details       • satt name         ✓ Mr       Mr       Mrs         ✓ Mr       Mrs       Miss         ✓ Street address?       Submissions close at \$pm, Monday 10 November 2014.         ✓ Mrs       Mrs       Miss         ✓ Mrs       Mrs       Miss       Or         First name*       Last name       Submission       Submission         ✓ Mrs       Mrs       Miss       Or         First name*       Earall       Option/mobile       Earall         ✓ Mrs       As an individual       On behalf of an organisation       Name of organisation         Number of poople whose views are represented by this submission.       Dates and time for this to be confirmed.       Yes         Mrs       Jac       Jac       Jac       Jac         Datestaine at submission of the contact details are publicities of rd an organisation	Section one - your details	
<ul> <li>submitting online at Wellington.govt.nz</li> <li>phoning us on 499 4444.</li> <li>emailing a submission to islandbayseawall@wcc.govt.nz</li> <li>submissions close at Spm, Monday 10 November 2014.</li> <li>completing this form and posting it using the FreePost form at the back of this bookiet</li> </ul> Enter your name and contact details <ul> <li>Mr</li> <li></li></ul>	We are keen to get your views on the options for the Island Bay sea	wall.
emoliting a submission to islandbayseewall@wcc.govt.nz     Submissions close at 5pm, Monday 10 November 2014.     completing this form and posting it using the FreePost form at     the back of this booklet  Enter your name and contact details  Mr      Mr      Mr      Mr      Mr      Mr      Mr      Submissions Close at 5pm, Monday 10 November 2014.  Enter your name and contact details  Mr      Submission:  First name:  Ferry occ      Brick dates:  First name:  Mr      So Jf  For Corcs      Cre S · Js/cl      Bady  Phone/mobile  Enail  O_1      So at midvidual     On behalf of an organisation Name of organisation Number of people whose views are represented by this submission:  How have you gathered these people's views?  Please let us know if you would like to make an oral submission. Dates and time for this to be confirmed.  Yes  No  Declationers, all submissions (privating name and contact detail) are publiched and made available to elected members and the public. Personal information will be atters and correct personal information will be hed by Weilingtor Cly Council, Walehed Street and submission will be atters and correct personal information will be hed by Weilingtor Cly Council, Walehed Street and submission will be atters and correct personal information will be hed by Weilingtor Cly Council, Walehed Street and submission will be atters and correct personal information will be hed by Weilingtor Cly Council, Walehed Street and submission will be atters and correct personal information will be hed by Weilingtor Cly Council, Walehed Street and submission will be atters and correct personal information	You can have your say by:	
<ul> <li>completing this form and posting it using the FreePost form at the back of this booklet</li> <li>Enter your name and contact details</li> <li>Mr □ Mr □ Mr □ Ms □ Mis □ Dr</li> <li>First name*</li> <li>Last name</li> <li>Ferruccio</li> <li>Sorthun Crocs Cress: Island</li> <li>Phone/mobile</li> <li>Email</li> <li>O</li></ul>	<ul> <li>submitting online at Wellington.govt.nz</li> </ul>	<ul> <li>phoning us on 499 4444.</li> </ul>
The back of this booklet   Enter your name and contact details   Mr Mr   Mr Mr   Isst name   First name*   Last name   For UCC C   Street address*   Prone/mobile   Email   O21   778231   **Andersoy felds   Iam making a submission   Mas an individual On behalf of an organisation   Number of people whose views are represented by this submission:   Please let us know if you would like to make an oral submission. Dates and time for this to be confirmed.   Yes   Please let us know if you would like to make an oral submission. Dates and time for this to be confirmed.   Yes   Please let us know if you would like to make an oral submission. Dates and time for this to be confirmed.   Yes   Please let us know if you would like to make an oral submission. Dates and time for this to be confirmed.   Yes   Please let us know if you would like to make an oral submission. Dates and time for this to be confirmed.   Yes   Please let us know if you would like to make an oral submission. Dates and time for this to be confirmed.   Yes   Please indicate how you feel about each option to resolve the damage to the Island Bay Seawall. Please indicate how you feel about each option blow:   Strongly   Strongly   Strongly   Option 1 1   1 2   3 4   5   Option 2 1   1 2   3 4	<ul> <li>emailing a submission to islandbayseawall@wcc.govt.nz</li> </ul>	Submissions close at 5pm, Monday 10 November 2014.
Mr Mrs Mrs Miss Dr   First name* Last name   Learnuccia Bidladas   Street address*   Street address*   Street address*   I So JAm Crooss Crcs : Jefloul bay   Phone/mobile   D_1 77 82 31   * waddeeny fields   Iam making a submission   As an individual   On behalf of an organisation   Name of organisation   Number of people whose views are represented by this submission.   How have you gathered these people's views?   Please let us know if you would like to make an oral submission. Dates and time for this to be confirmed. Yes   Isclammation will be understore of people whose views are represented by this submission. Dates and time for this to be confirmed. Name of organisation will be used for the administration of the contact dratisi are publiced and made available to elected members and the public. Peesonal information will be used for the administration of the contact dratisi are publiced and made available to elected members and the public. Peesonal information will be used for the administration of the contact dratisi are publiced and made available to elected members and the public. Peesonal information will be used for the administration of the contact dratisi are publiced and made available to elected members and the public. Peesonal information will be access and correct personal information.   Strengty Strengty   agree Strongly   agree Strongly   agree Strongly   agree Strongly   option 1 1   1 2   0ption 3 2 <td></td> <td></td>		
First name       Last name         Genruccia       Buildbas         Street address*       Image: Street address*         Image: Street address*       Image: Street address*         Number of people whose views are represented by this submission. Dates and time for this to be confirmed.       Ves         Now have you gathered these people's views?       Image: Street address*         Please let us know if you would like to make an oral submission. Dates and time for this to be confirmed.       Ves       No         Disclaimer: all submissions (Including name and contact details) are publicised and made available to elected members and the public. Personal information will be address*       No	Enter your name and contact details	* '
Ferry Cocie Braildbacks   Street address* I So Sthun Crooss Cress: Isile bay   Phone/mobile Email   ©21, 77,8231   **Mediatory fields   1 am making a submission   Mare of organisation   Number of people whose views are represented by this submission:   How have you gathered these people's views?   Please let us know if you would like to make an oral submission. Dates and time for this to be confirmed.   Yes   No   Disclaimer all submissions [Including name and contact details] are publicised and made available to elected members and the public. Personal information will be held by Weilington City Council, Wakefield Street and submitters have the right to access and correct personal information modes. All information will be held by Weilington City Council, Wakefield Street and submitters have the right to access and correct personal information states provide the damage to the Island Bay Seawall. Please indicate how you feel about each option below:   Strongly sgree   Option 1 1   1 2   3 4   5   Option 3 2   0 ption 4 1	Mr Mrs Ms Miss Dr	
Street address*   Phone/mobile   Email   Old   Old   * Mandatory fields   I am making a submission   As an individual   On behalf of an organisation   Name of organisation Number of people whose views are represented by this submission: How have you gathered these people's views? Please let us know if you would like to make an oral submission. Dates and time for this to be confirmed. Yes No Disclaimer: all submissions (including name and contact details) are publicised and made available to elected members and the public. Personal information will be used for the administration of the consultation process. All information will be held by Weilington City Council, Wakefield Street and submitters have the right to access and correct personal information process. All information will be held by Weilington City Council, Wakefield Street and submitters have the right to access and correct personal information. <b>Strongly agree</b> Strongly agree Option 1 1 2 3 4 5 Option 2 1 2 3 4 5 Option 3 0ption 4 1 2 3 4 5 Option 4 1 2 3 4 5 Option 4 1 2 3 4 5 0ption 4 1 2 3 4 5 0ption 4 1 2 3 4 5 0ption 4 3 4 5 1 2 3 4 5 0ption 4 1 2 3 4 5 0ption 4 1 2 3 4 5 0ption 4 3 4 5 0ption 4 3 4 5 0ption 4 3 4 5 1 2 3 4 5 1 2 3 4 5 <p< td=""><td>First name*</td><td>*·····································</td></p<>	First name*	*·····································
Phone/mobile Email <td< td=""><td></td><td>Baldors</td></td<>		Baldors
• Windstory fields          I am making a submission          ✓ As an individual          On behalf of an organisation         Name of organisation         Number of people whose views are represented by this submission:         How have you gathered these people's views?         Please let us know if you would like to make an oral submission. Dates and time for this to be confirmed.       Yes         Please let us know if you would like to make an oral submission. Dates and time for this to be confirmed.       Yes         Disclaimer all submissions (including name and contact details) are publicised and made available to elected members and the public. Personal information will be used for the administration of the consultation process. All information will be held by Weilington City Council, Wakefield Street and submitters have the right to access and correct personal information.         Section two – questions         The Council has identified five options to resolve the damage to the Island Bay Seawall. Please indicate how you feel about each option below:         Strongly agree         Option 1       2       3       4       5         Option 3       1       2       3       4       5         Option 4       1       2       3       4       5	17 Souther Cross Cres: I	Fland bay
• Mandatory fields         I am making a submission       As an individual       On behalf of an organisation         Name of organisation	Phone/mobile Email	
I am making a submission As an individual On behalf of an organisation   Name of organisation   Number of people whose views are represented by this submission:   How have you gathered these people's views?   Please let us know if you would like to make an oral submission. Dates and time for this to be confirmed. Yes No Disclaimer: all submissions (including name and contact details) are publicled and made available to elected members and the public. Personal information will be used for the administration of the consultation process. All information will be held by Wellington City Council, Wakefield Street and submitters have the right to access and correct personal information. Section two - questions The Council has identified five options to resolve the damage to the Island Bay Seawall. Please indicate how you feel about each option below:   Strongly Strongly   Option 1 1 2   1 2 3 4   5 Option 3 0   0 2 3 4   5 0ption 4 1 2	021 778231	
Name of organisation   Number of people whose views are represented by this submission:   How have you gathered these people's views?   Please let us know if you would like to make an oral submission. Dates and time for this to be confirmed.   Yes   Please let us know if you would like to make an oral submission. Dates and time for this to be confirmed.   Ves   Disclaimer: all submissions (including name and contact details) are publicised and made available to elected members and the public. Personal information will be used for the administration of the consultation process. All information will be held by Wellington City Council, Wakefield Street and submitters have the right to access and correct personal information.   Section two- questions   The Council has identified five options to resolve the damage to the Island Bay Seawall. Please indicate how you feel about each option below:   Strongly agree   Option 1   1   2   3   4   5   Option 1   1   2   3   4   5   Option 3   0   1   2   3   4   5   0ption 4   1   2   3   4   5   0ption 3   1   2   3   4   5   0ption 4   1   2   3   4   5   0ption 3   1   2 <td>* Mandatory fields</td> <td></td>	* Mandatory fields	
Number of people whose views are represented by this submission:         How have you gathered these people's views?         Please let us know if you would like to make an oral submission. Dates and time for this to be confirmed.       Yes       No         Disclaimer: all submissions (including name and contact details) are publicked and made available to elected members and the public. Personal information will be used for the administration of the consultation process. All information will be held by Wellington City Council, Wakefield Street and submitters have the right to access and correct personal information.         Section two – questions       Strongly agree       Strongly disagree         Option 1       1       2       3       4       5         Option 2       1       2       3       4       5         Option 3       Image: City City City City City City City City	I am making a submission 🗹 As an individual 🗌 On beha	If of an organisation
How have you gathered these people's views?     Please let us know if you would like to make an oral submission. Dates and time for this to be confirmed.   Disclaimer: all submissions [including name and contact details] are publicised and made available to elected members and the public. Personal information will be used for the administration process. All information will be held by Wellington City Council, Wakefield Street and submitters have the right to access and correct personal information.   Section two – questions   The Council has identified five options to resolve the damage to the Island Bay Seawall. Please indicate how you feel about each option below:   Strongly agree   Option 1   1   2   3   4   5   Option 3   0   1   2   3   4   5   Option 3   0   1   2   3   4   5   0ption 3   1   2   3   4   5   0ption 1   1   2   3   4   5   0ption 3   1   2   3   4   5   0ption 4   1   2   3   4   5   0ption 3   1   2   3   4   5   0ption 4   1   2	Name of organisation	
Please let us know if you would like to make an oral submission. Dates and time for this to be confirmed.       Yes       No         Disclaimer: all submissions [including name and contact details] are public(ised and made available to elected members and the public. Personal information will be used for the administration of the consultation process. All information will be held by Wellington City Council, Wakefield Street and submitters have the right to access and correct personal information.         Section two - questions         Strongly agree         Strongly agree         Option 1       1       2       3       4       5         Option 3       0       2       3       4       5         Option 4       1       2       3       4       5	Number of people whose views are represented by this submission:	
Disclaimer: all submissions [including name and contact details] are publicised and made available to elected members and the public. Personal information will be used for the administration of the consultation process. All information will be held by Wellington City Council, Wakefield Street and submitters have the right to access and correct personal information.         Section two – questions         Strongly agree         Option 1         1       2       3       4       5         Option 2       1       2       3       4       5         Option 3       1       2       3       4       5         Option 4       1       2       3       4       5	How have you gathered these people's views?	
Disclaimer: all submissions [including name and contact details] are publicised and made available to elected members and the public. Personal information will be used for the administration of the consultation process. All information will be held by Wellington City Council, Wakefield Street and submitters have the right to access and correct personal information.         Section two – questions         Strongly agree         Option 1         1       2       3       4       5         Option 2       1       2       3       4       5         Option 3       1       2       3       4       5         Option 4       1       2       3       4       5		
Disclaimer: all submissions [including name and contact details] are publicised and made available to elected members and the public. Personal information will be used for the administration of the consultation process. All information will be held by Wellington City Council, Wakefield Street and submitters have the right to access and correct personal information.         Section two – questions         Strongly agree         Option 1         1       2       3       4       5         Option 2       1       2       3       4       5         Option 3       1       2       3       4       5         Option 4       1       2       3       4       5		
Disclaimer: all submissions [including name and contact details] are publicised and made available to elected members and the public. Personal information will be used for the administration of the consultation process. All information will be held by Wellington City Council, Wakefield Street and submitters have the right to access and correct personal information.         Section two - questions         Strongly agree         Strongly agree         Option 1       2       3       4       5         Option 2       1       2       3       4       5         Option 3       1       2       3       4       5         Option 4       1       2       3       4       5		
Disclaimer: all submissions [including name and contact details] are publicised and made available to elected members and the public. Personal information will be had by Wellington City Council, Wakefield Street and submitters have the right to access and correct personal information.         Section two - questions         Strongly agree         Option 1         0 ption 2       1       2       3       4       5         0 ption 3       1       2       3       4       5         0 ption 4       1       2       3       4       5	Please let us know if you would like to make an oral submission. Dat	es and time for this to be confirmed $\Box$ Yes $\Box$ No
used for the administration of the consultation process. All information will be held by Wellington City Council, Wakefield Street and submitters have the right to access and correct personal information.          Section two – questions         Strongly agree         Strongly agree         Option 1       2       3       4       5         Option 2       1       2       3       4       5         Option 3       1       2       3       4       5         Option 4       1       2       3       4       5	•	
The Council has identified five options to resolve the damage to the Island Bay Seawall. Please indicate how you feel about each option below:Strongly agreeStrongly disagreeOption 12345Option 212345Option 312345Option 412345	used for the administration of the consultation process. All information will be held	
Strongly agree       Strongly disagree         Option 1       2       3       4       5         Option 2       1       2       3       4       5         Option 3       1       2       3       4       5         Option 4       1       2       3       4       5	Section two - questions	
agree     disagree       Option 1     1     2     3     4     5       Option 2     1     2     3     4     5       Option 3     1     2     3     4     5       Option 4     1     2     3     4     5		Island Bay Seawall. Please indicate how you feel about each
Option 1       1       2       3       4       5         Option 2       1       2       3       4       5         Option 3       1       2       3       4       5         Option 4       1       2       3       4       5		
Option 2       1       2       3       4       5         Option 3       1       2       3       4       5         Option 4       1       2       3       4       5		
Option 3     1     2     3     4     5       Option 4     1     2     3     4     5		
Option 4 1 2 3 4 5		
	Option 3	(1) 2 3 4 5
Option 5 1 2 3 4 5	Option 4	
	Option 5	1 2 3 4 5

÷



Do you have any feedback or comments on the five options that have been identified?

(\*please indicate which option you are referring to)

.•

.

, t

. . . ·

`.,**`.** 



Do you have a preferred option and can you tell us more about why you chose your preferred option?

What are the things that are important to you in making your decision?

Do you have any alternative ideas about how to manage long-term coastal hazards in the area of the Island Bay Esplanade between Brighton Street and the southern end of Shorland Park?

•, •,

\***`.**```

and the second second

٠,

· · ·		
· · ·		
sten here once folded		
5		
fold hare		
		a, an
>>> digit at contestinger,	2 VARSET WALK MERTY	
	ir comments. P orm by 10 Nove fold here	r comments. Please orm by 10 November 2014.

. 1405

### 

## Island Bay Seawall: SUBMISSION FORM

Section one - your details		SN - 10		AL DADA	
We are keen to get your views on the options for the Island Bay sea	wall.				
	watt.				
You can have your say by:					
<ul> <li>submitting online at Wellington.govt.nz</li> </ul>	<ul> <li>phoning us on 499</li> </ul>				
<ul> <li>emailing a submission to islandbayseawall@wcc.govt.nz</li> </ul>	Submissions close at 5	pm, Monday	y 10 Novem	ber 2014.	
<ul> <li>completing this form and posting it using the FreePost form at the back of this booklet</li> </ul>					
Enter your name and contact details					
Mr Mrs Ms Miss Dr					
First name*	Last name				
MELANIE	BALDAS				
Street address*					
17 SOUTHERN CROSS CRESCE	NT I	SLAN	OBA	Y	
Phone/mobile Email					
0211585333					
• Mandatory fields					
I am making a submission 🗹 As an individual 🗌 On beha	lf of an organisation				
Name of organisation					
Number of people whose views are represented by this submission:	•				
How have you gathered these people's views?					
				1	
Please let us know if you would like to make an oral submission. Dat	es and time for this to be	e confirmed.	Yes	No.	þ
Disclaimer: all submissions [including name and contact details] are publicised and					
used for the administration of the consultation process. All information will be hele access and correct personal information.	d by Wellington City Council, 1	Wakefield Stree	et and submitt	ers have the r	ight to
Section two - questions			1 3 2 2 2	No.	
The Council has identified five options to resolve the damage to the option below:	Island Bay Seawall. Pleas	se indicate h	iow you feel	about each	1
	Strongly				Strongly
	agree				disagree
Option 1	$\bigcirc$	2	3	4	5
Option 2	1	2	3	4	5
Option 3	1	2	3	4	5
Option 4	1	2	3	4	5
Option 5	1	2	3	4	5



Do you have any feedback or comments on the five options that have been identified?

(\*please indicate which option you are referring to)

Do you have a preferred option and can you tell us more about why you chose your preferred option?

What are the things that are important to you in making your decision?

Do you have any alternative ideas about how to manage long-term coastal hazards in the area of the Island Bay Esplanade between Brighton Street and the southern end of Shorland Park?

Ongoing removal of washed up sea debrin. It is an eyesore and can be foul smelling making much of the beach unusable.

이 한 것이 이 이 아이가 아이가 한 것이 않는 것이 같아.

Do you have any other comments you would like to make?

1st fold here - fasten here once folded

40

# Thank you for your comments. Please return this submission form by 10 November 2014.

FreePost Authority Number 2199	CARRIED BY NEW ZEALAND POST 610-13
Absolutely Positively Wellington City Council <sup>Me Heke Ki Põneke</sup>	>>> GOT A QUESTION? FREEM Pro- CO. 24
FreePost Island Bay Seawall (COP001)	
Wellington City Council	
PO Box 2199	
Wellington 6140	



## Island Bay Seawall: SUBMISSION FORM

ŧ

Ŷ

Section one - your details					
We are keen to get your views on the options for the Island Bay seawall.					
You can have your say by:					
submitting online at Wellington.govt.nz     phoning	j us on 499	4444.			
emailing a submission to islandbayseawall@wcc.govt.nz     Submission	s close at 9	Spm, Monday	10 Noveml	ber 2014.	
<ul> <li>completing this form and posting it using the FreePost form at the back of this booklet</li> </ul>					
Enter your name and contact details			· · .	•••••	
Mr Mrs Ms Miss Dr					
First name* Last name					
	-1-53	~			
Street address*	······	19 - 19 W 19 - 19 - 19 - 19 - 19 - 19 -			
130 The Osplanade, Marghan	. <i>6a</i>	1		1 1 Jun 100 1 1 1 July 2000 Press, 1 Party 2000	
Phone/mobile Email	~ ~	•			[
	~~9	marti	Co~		
• Mandatory fields I am making a submission TAs an individual On behalf of an organ	leation				
	lisation			1999 - Talan I	
Name of organisation					]
Number of people whose views are represented by this submission:	]				
New being one with an electric constants of the second					
How have you gathered these people's views?					
Please let us know if you would like to make an oral submission. Dates and time fe	or this to b	e confirmed.	Yes	🗌 No	
Disclaimer: all submissions [including name and contact details] are publicised and made available used for the administration of the consultation process. All information will be held by Wellington access and correct personal information.					
- -					
Section two - questions					
The Council has identified five options to resolve the damage to the Island Bay Se option below:	awall. Plea	se indicate ho	w you feel	about each	
	Strongly agree				Strongly disagree
Option 1	1	$(\tilde{z})$	3	4	5
Option 2	1	2	3	4	۔ ق
	(Å				—
Option 3	$\bigcirc$	2	3	4	5
Option 4	-	2	3	4	
Option 5	1	2	3	4	G

ł

Do you have any feedback or comments on the five options that have been identified?

4

.

. .

Ł

(\*please indicate which option you are referring to)

Do you have a preferred option and can you tell us more about why you chose your preferred option?

What are the things that are important to you in making your decision?

Do you have any alternative ideas about how to manage long-term coastal hazards in the area of the Island Bay Esplanade between Brighton Street and the southern end of Shorland Park?

ŝ

.

. . . .

ŝ

Do you have any other comments you would like to	o make?
	· · · ·
l	
	1st fold here – fasten here once folded
	·
	u for your comments. Please nission form by 10 November 2014.
	nission form by 10 November 2014.
return this subn	nission form by 10 November 2014. ヨロロ ビ ユロ의 くくく 2nd fold bere
return this subn איז אנצרא יואר בויט יואראפרי נט אביא אוני	nission form by 10 November 2014. ヨロロ ビ ユロ의 くくく 2nd fold bere
return this subn לידאר 2010 בייע אומר בייע א בייע בער 100 בייע אומר בייע FreePost Authority Number 2199	nission form by 10 November 2014. 300 & 109 <<< 2nd fold here 3N A& U3.T deb3 CARRIED BY NEW ZEALAND POST
return this subn פרונסי אבארציע נסי אברא אפרע ה בפשרשאת הספר בני-נו און אינטע בי הי	nission form by 10 November 2014. ヨロロ ビ ユロ의 くくく 2nd fold bere
return this subn א בין איז	nission form by 10 November 2014. 200 & 109 <<< 2nd fold here 2nd fold here
return this subn א בין איז	nission form by 10 November 2014. END & 109 <<< 2nd fold here ENT AE TELTERED BY NEW ZEALAND POST CARRIED BY NEW ZEALAND POST Son A QUEST 10N? VISIT WWW. New St. CO. NoveL
return this subn         d 73H~2N '00 '1S0d2N 'MMM 1.ISIA 2N0.1353         N E0       E1 -019 '1S0d UNB 1832' M3         FreePost Authority Number 2199         Absolutely Positively         Wellington City Council         Me Heke Ki Pôneke         FreePost Island Bay Seawall (COPO)         Wellington City Council	nission form by 10 November 2014. END & 109 <<< 2nd fold here ENT AE TELTERED BY NEW ZEALAND POST CARRIED BY NEW ZEALAND POST Son A QUEST 10N? VISIT WWW. New St. CO. NoveL
return this subn א בסינו א נוסד בואס ה בסינו א נוסד בואס FreePost Authority Number 2199 Absolutely Positively Wellington City Council Me Heke Ki Póneke FreePost Island Bay Seawall (COPO	nission form by 10 November 2014. END & 109 <<< 2nd fold here ENT AE TELTERED BY NEW ZEALAND POST CARRIED BY NEW ZEALAND POST Son A QUEST 10N? VISIT WWW. New St. CO. NoveL
return this subn         d 13H ~ 2N 100 1 SO dZN 1MM LISIA CHOILISS         A DO 1 SO dZN 1MM LISIA CHOILISS         N E0       EI -019 1 SO d UNB 1B32 1MS         FreePost Authority Number 2199         Absolutely Positively         Wellington City Council         Me Heke Ki Pôneke         FreePost Island Bay Seawall (COPO)         Wellington City Council         PO Box 2199	nission form by 10 November 2014. END & 109 <<< 2nd fold here ENT AE TELTERED BY NEW ZEALAND POST CARRIED BY NEW ZEALAND POST Son A QUEST 10N? VISIT WWW. New St. CO. NoveL
return this subn         d 13H ~ 2N 100 1 SO dZN 1MM LISIA CHOILISS         A DO 1 SO dZN 1MM LISIA CHOILISS         N E0       EI -019 1 SO d UNB 1B32 1MS         FreePost Authority Number 2199         Absolutely Positively         Wellington City Council         Me Heke Ki Pôneke         FreePost Island Bay Seawall (COPO)         Wellington City Council         PO Box 2199	nission form by 10 November 2014. END & 109 <<< 2nd fold here ENT AE TELTERED BY NEW ZEALAND POST CARRIED BY NEW ZEALAND POST Son A QUEST 10N? VISIT WWW. New St. CO. NoveL

## Island Bay Seawall: SUBMISSION FORM

Section one - your details		Si A		110 20	
We are keen to get your views on the options for the Island Bay sea	wall.				
You can have your say by:					
<ul> <li>submitting online at Wellington.govt.nz</li> </ul>	<ul> <li>phoning us on 499</li> </ul>	4444.			
<ul> <li>emailing a submission to islandbayseawall@wcc.govt.nz</li> </ul>	Submissions close at 5	pm, Monda	ay 10 Noven	nber 2014.	
<ul> <li>completing this form and posting it using the FreePost form at the back of this booklet</li> </ul>					
Enter your name and contact details					
Mr Mrs Ms Miss Dr					
First name* ANNETTE	Last name Ma	CAN	N.		
Street address*					
155 SEVERN ST. ISLAM	BAY WE	LING	ton		
Phone/mobile Email					
9728964					
* Mandatory fields			- 1 / M. C.		
I am making a submission 🛛 🖌 As an individual 🗌 On beha	lf of an organisation				
Name of annual state					
Name of organisation					
Number of people whose views are represented by this submission:	1				
How have you gathered these people's views?					
Please let us know if you would like to make an oral submission. Date	es and time for this to be	confirmed	Yes	No	
<b>Disclaimer:</b> all submissions [including name and contact details] are publicised and used for the administration of the consultation process. All information will be held	made available to elected mer by Wellington City Council, W	mbers and the akefield Stree	e public. Perso et and submitt	nal information	n will be aht to
access and correct personal information.					
Section two - questions		1			1000 10
The Council has identified five options to resolve the damage to the I option below:	sland Bay Seawall. Please	e indicate h	ow you fee	l about each	
	Strongly agree				Strongly disagree
Option 1	1	2	3	4	5
Option 2	(1)	2	3	4	5
Option 3	ĩ	2	3	(4)	5
Option 4	1	2	3	4	5
Option 5	1	2	3	4	5

Do you have any feedback or comments on the five options that have been identified?

409

(\*please indicate which option you are referring to)

Do you have a preferred option and can you tell us more about why you chose your preferred option?

What are the things that are important to you in making your decision?

Keeping the road as it is for the through Tropic and fix wall I think the chappent option is Option 2.

40

Do you have any alternative ideas about how to manage long-term coastal hazards in the area of the Island Bay Esplanade between Brighton Street and the southern end of Shorland Park?

Constant of the state of the st

人名哈克 带流动的 编辑 建剂 化外的路道 医加强力

i have any other comments you would like to make?	

### 1st fold here - fasten here once folded

### Thank you for your comments. Please return this submission form by 10 November 2014.

	2nd fold here
FreePost Authority Number 2199	CARRIED BY NEW ZEALAND POST 610-13 04 NOV 14
Absolutely Positively <b>Wellington</b> City Council <sup>Me Heke Ki Põneke</sup>	
FreePost Island Bay Seawall (COPO01) Wellington City Council PO Box 2199 Wellington 6140	

Ç

## Island Bay Seawall: SUBMISSION FORM

<i>N</i> e are keen to get your views on the options for the Island Bay se	awall.				
	awatt.				120
/ou can have your say by:					ĵ.
submitting online at Wellington.govt.nz	<ul> <li>phoning us on 499</li> </ul>				
emailing a submission to islandbayseawall@wcc.govt.nz	Submissions close at 5	pm, Monda	y 10 Novemb	per 2014.	
completing this form and posting it using the FreePost form at the back of this booklet					
Enter your name and contact details					-
🚺 Mr 🗌 Mrs 🗌 Ms 🗌 Miss 🗌 Dr					
irst name*	Last name		*		
AND SADAN JOHN	MCCANA	1			
itreet of the					
155, SEVERN ST, ISLAND BAY.	1				
Phone/mobile Email					
04 9728964 Jon	ICCANN) CLEPR,	NET. NO	2		
Mandatory fields					
am making a submission 📝 As an individual 🗌 On beh	alf of an organisation				
					13
lame of organisation	]				1
lumber of people whose views are represented by this submission:					
low have you gathered these needed views?					
iow nave you gathered these people's views?					
iow nave you gathered these people's views?					
iow have you gathered these people's views?					
iow nave you gamered these people's views?					
	tos and time for this to be	confirmed	Var		
	tes and time for this to be	confirmed.	Yes	No	
lease let us know if you would like to make an oral submission. Da i <b>sclaimer:</b> all submissions [including name and contact details] are publicised an	d made available to elected me	mbers and the	public. Person		
lease let us know if you would like to make an oral submission. Dat isclaimer: all submissions [including name and contact details] are publicised an sed for the administration of the consultation process. All information will be hel	d made available to elected me	mbers and the	public. Person		
How have you gathered these people's views? Please let us know if you would like to make an oral submission. Dat <b>Disclaimer:</b> all submissions [including name and contact details] are publicised an sed for the administration of the consultation process. All information will be hel ccess and correct personal information.	d made available to elected me	mbers and the	public. Person		
lease let us know if you would like to make an oral submission. Dat isclaimer: all submissions [including name and contact details] are publicised an sed for the administration of the consultation process. All information will be hel ccess and correct personal information. ection two – questions	d made available to elected me ld by Wellington City Council, V	mbers and the /akefield Stree	public. Person t and submitte	rs have the ri	ght to
lease let us know if you would like to make an oral submission. Dat isclaimer: all submissions [including name and contact details] are publicised an sed for the administration of the consultation process. All information will be hel ccess and correct personal information. ection two – questions he Council has identified five options to resolve the damage to the	d made available to elected me ld by Wellington City Council, V	mbers and the /akefield Stree	public. Person t and submitte	rs have the ri	ght to
ease let us know if you would like to make an oral submission. Dat sclaimer: all submissions [including name and contact details] are publicised an ed for the administration of the consultation process. All information will be hel cess and correct personal information. ection two – questions ne Council has identified five options to resolve the damage to the	d made available to elected me ld by Wellington City Council, V	mbers and the /akefield Stree	public. Person t and submitte	rs have the ri	ght to
lease let us know if you would like to make an oral submission. Dat isclaimer: all submissions [including name and contact details] are publicised an sed for the administration of the consultation process. All information will be hel ccess and correct personal information. ection two – questions ne Council has identified five options to resolve the damage to the	d made available to elected me ld by Wellington City Council, V e Island Bay Seawall. Pleas	mbers and the /akefield Stree	public. Person t and submitte	rs have the ri	ght to
ease let us know if you would like to make an oral submission. Dat sclaimer: all submissions [including name and contact details] are publicised an ed for the administration of the consultation process. All information will be hel cess and correct personal information. ection two – questions ne Council has identified five options to resolve the damage to the option below:	d made available to elected me ld by Wellington City Council, V e Island Bay Seawall. Pleas Strongly	mbers and the /akefield Stree	public. Person t and submitte	rs have the ri	ght to Strongl
lease let us know if you would like to make an oral submission. Dat isclaimer: all submissions [including name and contact details] are publicised an sed for the administration of the consultation process. All information will be hel ccess and correct personal information. ection two – questions he Council has identified five options to resolve the damage to the ption below:	d made available to elected me ld by Wellington City Council, V e Island Bay Seawall. Pleas Strongly agree	mbers and the /akefield Stree e indicate h	public. Person t and submitte ow you feel a	rs have the ri	ght to Strongl disagre
lease let us know if you would like to make an oral submission. Dat isclaimer: all submissions [including name and contact details] are publicised an sed for the administration of the consultation process. All information will be hel ccess and correct personal information. ection two – questions he Council has identified five options to resolve the damage to the ption below: Dption 1 Dption 2	d made available to elected me ld by Wellington City Council, V e Island Bay Seawall. Pleas Strongly agree 1	mbers and the /akefield Stree e indicate h	public. Person t and submitte ow you feel a	about each	ght to Strongl disagre 5
lease let us know if you would like to make an oral submission. Dat isclaimer: all submissions [including name and contact details] are publicised an sed for the administration of the consultation process. All information will be hel ccess and correct personal information.	d made available to elected me ld by Wellington City Council, V e Island Bay Seawall. Pleas Strongly agree 1	mbers and the /akefield Stree e indicate h 2 2	public. Person t and submitte ow you feel a 3 3	about each	ght to Strongl disagre 5 5 5

Do you have any feedback or comments on the five options that have been identified?

(\*please indicate which option you are referring to)

Do you have a preferred option and can you tell us more about why you chose your preferred option?

41

What are the things that are important to you in making your decision?

My Preferred option is 2) as road would stay as it is AND Hopefully the extra sand would have a coloning effect on the waves.! Do you have any alternative ideas about how to manage long-term coastal hazards in the area of the Island Bay Esplanade between Brighton Street and the southern end of Shorland Park? Maybe a wall along Shorbard Part to recluce Sand drift, and a metallicity of the second of the

Do you have any other comments you would like to make?

1st fold here - fasten here once folded

410

ð



~ ~ ~ ~ ~ ~ ~ ~ ~ ~ ~ ~ ~ ~ ~ ~ ~ ~ ~ ~	
FreePost Authority Number 2199	CARRIED BY NEW ZEALAND POST 610-13 04 NOV 14
Absolutely Positively <b>Wellington</b> City Council Me Heke Ki Põncke	CHRRIED BY NEW ZEHLAND POST & TU-13
FreePost Island Bay Seawall (COPO01) Wellington City Council	

2nd fold here

PO Box 2199 Wellington 6140

## Island Bay Seawall: SUBMISSION FORM

Section one - your details			× 1		
We are keen to get your views on the options for the Island Bay s	eawall.				
You can have your say by:					
<ul> <li>submitting online at Wellington.govt.nz</li> </ul>	• phoning us on 499	4444.			
<ul> <li>emailing a submission to islandbayseawall@wcc.govt.nz</li> </ul>	Submissions close at 5	pm, Monday '	IO Novem	ber 2014.	
<ul> <li>completing this form and posting it using the FreePost form at the back of this booklet</li> </ul>					
Enter your name and contact details					
Mr Mrs Ms Miss Dr					
First name*	Last name	1	(		
Carnela		lowise	en		
Street address*	A	- 1	/	0	
14 Ta Clyde S	weet 1	Slau	0	Ba	4
Phone/mobile J Email					
02+3224680					
* Mandatory fields					
I am making a submission As an individual On be	half of an organisation				
Name of organisation					
Number of people whose views are represented by this submission	h:				
How have you gathered these people's views?					
-					
					5.
					/
Please let us know if you would like to make an oral submission. D	ates and time for this to be	confirmed.	Yes	CN	C
<b>Disclaimer:</b> all submissions [including name and contact details] are publicised a used for the administration of the consultation process. All information will be h access and correct personal information.					
Section two - questions		al and all			
The Council has identified five options to resolve the damage to the	e Island Bay Seawall. Pleas	e indicate hov	w you feel	about eacl	1
option below:					
	Strongly agree				Strongly disagree
Option 1	1	2	3	4	(5)
Option 2	(1)	2	3	4	5
Option 3	1	2	3	4	(5)
Option 4	1	2	3	4	G
Option 5	1	2	3	4	(5)

Do you have any feedback or comments on the five options that have been identified?

(\*please indicate which option you are referring to)

Do you have a preferred option and can you tell us more about why you chose your preferred option?

41

What are the things that are important to you in making your decision?



Do you have any alternative ideas about how to manage long-term coastal hazards in the area of the Island Bay Esplanade between Brighton Street and the southern end of Shorland Park?



一方 人名法布尔 医乙酰乙酰胺 网络普洛尔

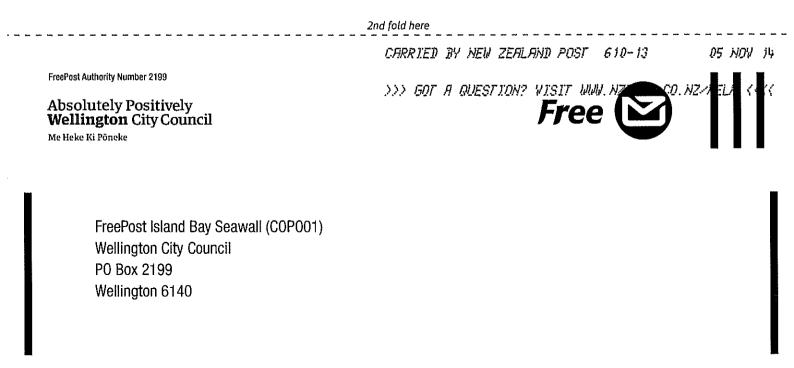
a sugar the state of provide sugar short of the state of the state

Do you have any other comments you would like to make?

1st fold here - fasten here once folded

411

# Thank you for your comments.-Please return this submission form by 10 November 2014.



Section one - your details					EN ILE
We are keen to get your views on the options for the Island Bay se	awall.				
You can have your say by:					
<ul> <li>submitting online at Wellington.govt.nz</li> </ul>	<ul> <li>phoning us on 499 4</li> </ul>	1444.			
<ul> <li>emailing a submission to islandbayseawall@wcc.govt.nz</li> </ul>	Submissions close at 5p	m, Monday	10 Novem	ber 2014.	
• completing this form and posting it using the FreePost form at					
the back of this booklet					
Enter your name and contact details					
Mr Mrs Ms Miss Dr					
First name*	Last name				
Elisa	Ale	MIS	pur		
Street address*	,,,,,,,,,,,,,,,,,,,,,,,,,,,,,,,,,,,,,,,			0	
1490 Clyde St	veet 1	slau	id 1	Sac	1
Phone/mobile Email					
04 3836227					
* Mandatory fields					
I am making a submission As an individual On beh	alf of an organisation				
Name of organisation					
Number of people whose views are represented by this submission:					
How have you gathered these people's views?					
					/
Please let us know if you would like to make an oral submission. Da	tes and time for this to be	confirmed.	Yes	ANC	5
Disclaimer: all submissions [including name and contact details] are publicised an	d made available to elected mer	nbers and the	public. Perso	nal informatio	on will be
used for the administration of the consultation process. All information will be hel access and correct personal information.					
		-			-
Section two - questions					
The Council has identified five options to resolve the damage to the	Island Bay Seawall. Please	e indicate h	ow you feel	about each	ı
option below:	Strongly				Strongly
	agree				disagree
Option 1	1	2	3	4	5
Option 2	1	2	3	4	5
Option 3	1	2	3	4	5
Option 4	1	2	3	4	(5)
Option 5	1	2	3	4	(5)
	•				9

41

### Section two - questions (continued)

Do you have any feedback or comments on the five options that have been identified?

(\*please indicate which option you are referring to)

Do you have a preferred option and can you tell us more about why you chose your preferred option?

What are the things that are important to you in making your decision?



Do you have any alternative ideas about how to manage long-term coastal hazards in the area of the Island Bay Esplanade between Brighton Street and the southern end of Shorland Park?

an 15 - 1

Do you have any other comments you would like to make?

# Thank you for your comments. Please return this submission form by 10 November 2014.

2nd fold here CARRIED BY NEW ZEALAND POST 610-13 05 NOV 14 FreePost Authority Number 2199 >>> GOT A QUESTION? VISIT WWW.N **Absolutely Positively** Free Wellington City Council Me Heke Ki Põneke FreePost Island Bay Seawall (COP001) Wellington City Council P0 Box 2199 Wellington 6140

С

Section one - your details					
We are keen to get your views on the options for the Island Bay sea	wall.				
You can have your say by:					
<ul> <li>submitting online at Wellington.govt.nz</li> </ul>	<ul> <li>phoning us on 499 4</li> </ul>	444.			
<ul> <li>emailing a submission to islandbayseawall@wcc.govt.nz</li> </ul>	Submissions close at 5p	m, Monday	10 Novem	ber 2014.	
<ul> <li>completing this form and posting it using the FreePost form at the back of this booklet</li> </ul>					
Enter your name and contact details					
Mr Mrs Ms Miss Dr					
First name*	Last name				
Healter	Campbell				
Street address*					
16 Reef St					
Phone/mobile Email					
0224062005 pineap	plelump @ ora	on.ne	t, nz		
* Mandatory fields					
I am making a submission 🗹 As an individual 🗌 On beha	lf of an organisation				-
Name of organisation					
Number of people whose views are represented by this submission:					
How have you gathered these people's views?					
Please let us know if you would like to make an oral submission. Dat	es and time for this to be	confirmed.	Yes	s 🗌 No	
<b>Disclaimer:</b> all submissions [including name and contact details] are publicised and used for the administration of the consultation process. All information will be held	I made available to elected men	nbers and the	public. Perso	nal information	will be
access and correct personal information.	a by wellington city councit, w	akenetu street		lers have the fig	
Section two - questions					
The Council has identified five options to resolve the damage to the option below:	Island Bay Seawall. Pleas	e indicate no	w you tee	t about each	
	Strongly				Strongly
	agree	0			disagree
Option 1	1	(2)	3	4	5
Option 2	1	2	3	4	(5)
Option 3		2	3	4	5
Option 4	1	2	3	4	5
Option 5	1	2	3	4	(A)

.4 ...

413

1st fold here – fasten here once folded

ų

# Thank you for your comments. Please return this submission form by 10 November 2014.

	2nd fold here
FreePost Authority Number 2199 Absolutely Positively Wellington City Council Me Heke Ki Pöncke	CARRIED BY NEW ZEALAND POST 610-12 7 204 14
FreePost Island Bay Seawall (COPO01) Wellington City Council PO Box 2199 Wellington 6140	

Section one - your details	North Andrews			14	
We are keen to get your views on the options for the Island Bay sea	wall.				
You can have your say by:					
<ul> <li>submitting online at Wellington.govt.nz</li> </ul>	<ul> <li>phoning us on 4</li> </ul>	199 4444.			
<ul> <li>emailing a submission to islandbayseawall@wcc.govt.nz</li> </ul>	Submissions close	at 5pm, Mond	ay 10 Novem	ber 2014.	
<ul> <li>completing this form and posting it using the FreePost form at the back of this booklet</li> </ul>					
Enter your name and contact details					
Mr Mrs Ms Miss Dr					
First name*	Last name				
ANNE - MAREC	MICH	Afc			
Street address*	T	0			
32 HUMBER ST 3 Phone/mobile Email	SCAND	BAY			
	-marce f	Deces	0.00	n/7	
* Mandatory fields	-THECEOF	KULTIK	0.00	inc.	
	If of an organisation		- A		
	-			10 (14)-	
Name of organisation					
Number of people whose views are represented by this submission:	1				
How have you gathered these people's views?					
-					
Please let us know if you would like to make an oral submission. Dat	es and time for this to	o be confirme	d. 🗌 Yes	No	
<b>Disclaimer:</b> all submissions [including name and contact details] are publicised and used for the administration of the consultation process. All information will be held					
access and correct personal information.					
Section two - questions	20月14日11	and h		- Maria	
The Council has identified five options to resolve the damage to the option below:	Island Bay Seawall. P	lease indicate	how you fee	l about each	
	Strongly agree				Strongly disagree
Option 1	1	2	3	4	5
Option 2	1	2	3	4	5
Option 3	1	2	3	4	5
Option 4	0	2	3	4	5
Option 5	1	2	3	4	5

Do you have any feedback or comments on the five options that have been identified?

(\*please indicate which option you are referring to)

option 4. Preferred option would like the roading/traffic to be locked at more closely slowing it down and avoiding too much impact on the involved streets. can we incorporated the dog paper internation the road ton avoid stclosing the strand se on feet sheet, 027-356-6515 Arme-masee PRO

Do you have a preferred option and can you tell us more about why you chose your preferred option?

What are the things that are important to you in making your decision?

Option 4 I Think its a great oportunity to make the beach, park area into a really great public space. I really like how they landscape around Fe Paper Waitangi Park and Depath the mate incorporated the natural resource into the area. (the stream) would like to see the sand dunes / rock pods incorporated into the design.

41

Do you have any alternative ideas about how to manage long-term coastal hazards in the area of the Island Bay Esplanade between Brighton Street and the southern end of Shorland Park?

(an we use the dog park for the road diversion.

CARRIED BY HEV ZERLAND FORT \$10-14

	41
Do you have any other comments you would like to make?	······································
1st fold here – fasten here once folded	

# Thank you for your comments. Please return this submission form by 10 November 2014.

•

	2nd fold here
FreePost Authority Number 2199	CARRIED BY NEW ZEALAND POST 610-13 05 NOV 14
Absolutely Positively Wellington City Council Me Heke Ki Põneke	>>> GOT A QUESTION? FICE WW. I COO NZ-YEL (((
FreePost Island Bay Seawall (COP001) Wellington City Council PO Box 2199 Wellington 6140	

¢

Section one - your details					
We are keen to get your views on the options for the Island Bay seaw	all.				
You can have your say by:					
<ul> <li>submitting online at Wellington.govt.nz</li> </ul>	• phoning us on 499	4444.			
<ul> <li>emailing a submission to islandbayseawall@wcc.govt.nz</li> </ul>	Submissions close at S	om, Monda	y 10 Novem	ber 2014.	
<ul> <li>completing this form and posting it using the FreePost form at the back of this booklet</li> </ul>					
Enter your name and contact details					
Mr Mrs Ms Miss Dr					
	ast name				
GAETANINA (NINA)	CUCCUR	ИLLC	>		
Street address*					
21 LIPPEY ST, ISLAND BAY,	WELLIN	'G			
Phone/mobile Email					
0210707474 Mina cu	iccurullo	a x	tra.(	0. N Z	
* Mandatory fields					
I am making a submission 🛛 As an individual 🗌 On behalf	of an organisation				
Name of organisation					
Number of people whose views are represented by this submission:	/				
How have you gathered these people's views?					
Please let us know if you would like to make an oral submission. Dates	and time for this to be	confirmed.	🗌 Yes		5
<b>Disclaimer:</b> all submissions [including name and contact details] are publicised and ma used for the administration of the consultation process. All information will be held by access and correct personal information.	ade available to elected mer v Wellington City Council, W	ibers and the akefield Stree	public. Persor t and submitte	hal information ars have the r	n will be ight to
Section two - questions					
The Council has identified five options to resolve the damage to the Isla option below:	and Bay Seawall. Please	indicate h	ow you feel	about each	1
	Strongly agree				Strongly disagree
Option 1	1	2	3	4	5
Option 2	1	2	3	4	5
Option 3	1	2	3	4	5
Option 4	1	2	3	4	(5)
Option 5	1	2	3	4	(5)

Do you have any feedback or comments on the five options that have been identified?

(\*please indicate which option you are referring to)

Approxin 1 - Status quo. If wall had been maintained the collapse may hot have resulted. The wall has been there for hot have resulted. The wall has been there for many years and has detoriated over the years due to lock of mainten ance

415

Option 3-To account for the mising sea levels this seems to be the best option and a win win situation for all. There is a minimal amount of area taken off park which is already in a bad state There would still be space for the dog exercise part too. Extending the wall back would mean more space on the beach for everyone to enjoy.

Councillors & those who have not lived in Island Bay should acknowledge that locals of longstanding know the beach area well. Do you have a preferred option and can you tell us more about why you chose your preferred option?

What are the things that are important to you in making your decision?

The preserving of a wall that is part of Island Bay's heritage The Esplanade to remain an Esplanade for people to walk, drive and cycle around. ALSO I think the park should be tolled up and the complete area enclosed so it is safer. The idea of putting the fencing around where one can still see through. The park and sea wall are two separate aveas to look at and should not be combined

41

Do you have any alternative ideas about how to manage long-term coastal hazards in the area of the Island Bay Esplanade between Brighton Street and the southern end of Shorland Park?

RAND IN ALL IPAL NO ALL STATE STATE OF M

BINNE DE RESTA VIN TURN NORDENG E DE L'H

Do you have any other comments you would like to make?

"I am concerned that if dunes go shead there is no enclosed are a for children and they could wonder down to the beah. "I am concerned about the now of traffic in the area and the impact on all.

415

1st fold here - fasten here once folded

## Thank you for your comments. Please return this submission form by 10 November 2014.

2nd fold here 05 NOV 14 CARRIED BY NEW ZEALAND POST 610-13 FreePost Authority Number 2199 >>> GOT A QUESTION? VISIT WWW.NZ CO. NZ/

Free

Absolutely Positively Wellington City Council Me Heke Ki Põneke

> FreePost Island Bay Seawall (COPO01) Wellington City Council PO Box 2199 Wellington 6140

Section one - your details		Constant State	-			
We are keen to get your views on the opt	ions for the Island Bay se	awall.		1. 1-		
<ul> <li>You can have your say by:</li> <li>submitting online at Wellington.govt.</li> <li>emailing a submission to islandbaysea</li> <li>completing this form and posting it us the back of this booklet</li> </ul>	wall@wcc.govt.nz	• phoning us on 499 Submissions close at 9		y 10 Noven	nber 2014.	
Enter your name and contact details	1					
Mr Mrs Ms First name* CKARE Street address* SS MERSE/ ST	Miss Dr	Last name MILANOHLIN				
Phone/mobile	Email					
04 3837 837		5				
* Mandatory fields	idividual 🗌 On beha	alf of an organisation				
Name of organisation						
Number of people whose views are represe How have you gathered these people's vie						
Please let us know if you would like to mak Disclaimer: all submissions [including name and cor used for the administration of the consultation proc access and correct personal information. Section two – questions	tact details] are publicised and ess. All information will be helo	made available to elected me I by Wellington City Council, V	mbers and the Vakefield Stree	t and submitte	nal informatic ers have the r	ight to
The Council has identified five options to re option below:	solve the damage to the	sland Bay Seawall. Pleas Strongly	e indicate ho	ow you feel	about each	1 Strongly
Option 1		agree	(2			disagree
Option 2		1	2	3	4	5
		1	(2)	3	4	5
Option 3		(1)	2	3	4	5
Option 4		1	2	3	4	5
Option 5		1	2	3	4	(5)

Do you have any feedback or comments on the five options that have been identified?

(\*please indicate which option you are referring to)

9 am definibly against options # 15 Reduceting Grothic up Reel ST will cause problems option 4: Al present there is a continuos Now of Haffic coming around the esplanade, especially trucks coming to and from the Wallington Tip. Like it or not the present road gives a continuos route - By diverting frashe through Reef st, down the lower end of the parade and Rewent ST - more traffic problems will be created - Bspecially considering the number of large trucks coming to and from the TIP. There is also a lot of general troffic taking the scenic route around sho, bays troffic taking the scenic route around sho, bays Much as 9 love wellington the climate isn't, always suitable for cycling ! gi seems this council believes that by closing af roads, everyone is going to cycle everywhere. 91 9 ignores that ad that business and industry here roads to transport there goods.

As the in the case of option to this will create Haffic bottlenecks through Frent or Brighton Streets - As traffic coming South will have to Dr divert through these streets in order to get to withe side of the Bsplandle This option ignores the fact that Frucks and other industrial vehicles use the road

Section two - questions (continued)

Do you have a preferred option and can you tell us more about why you chose your preferred option?

41(

What are the things that are important to you in making your decision?

Options 1 13 are preferred because they will cause the least disruption to the orea. Clange of the oreas with chief over more horten dotaposo bottle octo the orea Do you have any alternative ideas about how to manage long-term coastal hazards in the area of the Island Bay Esplanade between Brighton Street and the southern end of Shorland Park?

Do you have any other comments	you would like to make?
--------------------------------	-------------------------

1st fold here - fasten here once folded

41

ø

## Thank you for your comments. Please return this submission form by 10 November 2014.

2nd fold here CARRIED BY NEW ZEALAND POST 610-13 <u>05 MOV \_</u>j4 FreePost Authority Number 2199 >>> GOT A QUESTION? Y**FYCE** Absolutely Positively Wellington City Council Me Heke Ki Pôneke FreePost Island Bay Seawall (COP001) Wellington City Council P0 Box 2199 Wellington 6140

Section one - your details			11.2		19/45	1
We are keen to get your views on the options for the	e Island Bay sea	wall.				
You can have your say by:						
<ul> <li>submitting online at Wellington.govt.nz</li> </ul>		<ul> <li>phoning us on 499 4</li> </ul>	444.			
<ul> <li>emailing a submission to islandbayseawall@wcc.c</li> </ul>	jovt.nz	Submissions close at 5p	om, Monda	ay 10 Novemb	er 2014.	
• completing this form and posting it using the Free	ePost form at			200100000		
the back of this booklet						
Enter your name and contact details	-					
Mr Mrs Ms Miss	Dr					
First name*		Last name				
Marina		Greco				
Street address*						
25 Miro Street	Mire	and				
Phone/mobile	Email					
022 319 37 89	Marin	na and cathe	gno	ail com	÷	
* Mandatory fields	A					
I am making a submission 🛛 🕅 As an individual	🗌 On beha	lf of an organisation				
Name of organization						
Name of organisation						
Number of people whose views are represented by th	is submission:					
How have you gathered these people's views?						
Please let us know if you would like to make an oral s	ubmission. Date	es and time for this to be	confirmed	. Yes	t	
					(	
<b>Disclaimer:</b> all submissions [including name and contact details] used for the administration of the consultation process. All inform	are publicised and mation will be held	made available to elected men by Wellington City Council, W	nbers and th akefield Stre	e public. Persona et and submitter	al informat is have the	ion will be right to
access and correct personal information.						
Section two - questions	1919	0.00000				110
The Council has identified five options to resolve the	damage to the	Island Bay Seawall Please	indicate	how you feel a	bout ear	-h
option below:	aunage to the		. maleater	low you reer u	bout cut	
		Strongly				Strongly
Option 1		agree	•	2		disagree
Option 1		-	2	3	4	5
Option 2		1	2	3	4	5
Option 3		1	2	3	4	5
Option 4		1	2	3	4	5
Option 5		1	2	3	4	5

Do you have any feedback or comments on the five options that have been identified?

41

(\*please indicate which option you are referring to)

Do you have a preferred option and can you tell us more about why you chose your preferred option?

What are the things that are important to you in making your decision?

1 prefer option 7. reasons: should be cheapest option = spend some of the money left over on improvements to the park · Add a water park like the one i- Rowmark. · update equipment. Do you have any alternative ideas about how to manage long-term coastal hazards in the area of the Island Bay Esplanade between Brighton Street and the southern end of Shorland Park?

Do you have any other comments you would like to make?

1st fold here - fasten here once folded

## Thank you for your comments. Please return this submission form by 10 November 2014.

2nd fold here CARRIED BY NEW ZEALAND POST 610-13 29 OCT 14 FreePost Authority Number 2199 >>> GOT A QUESTION? Y Absolutely Positively Wellington City Council Me Heke Ki Põneke FreePost Island Bay Seawall (COP001) Wellington City Council PO Box 2199 Wellington 6140

We are keen to get your views on the options for the Island Bay seawall.         You can have your say by:         • submitting online at Wellington.govt.nz       • phoning us on 499 4444.         • emailing a submission to islandbayseawall@wcc.govt.nz       • Submissions close at 5pm, Monday 10 November 2014.         • completing this form and posting it using the FreePost form at       • Submission to islandbayseawall@wcc.govt.nz	
<ul> <li>submitting online at Wellington.govt.nz</li> <li>emailing a submission to islandbayseawall@wcc.govt.nz</li> <li>phoning us on 499 4444.</li> <li>Submissions close at 5pm, Monday 10 November 2014.</li> </ul>	
• emailing a submission to islandbayseawall@wcc.govt.nz Submissions close at 5pm, Monday 10 November 2014.	
completing this form and posting it using the FreePost form at	
the back of this booklet	
Enter your name and contact details	
Mr Mrs Ms Miss Dr	
First name* Last name	
Rona AA Street address*	
41 High Street	7
Phone/mobile Email	
(04) 3838571 rona@Aitken-mirge.co.nz	
* Mandatory fields	
I am making a submission 📝 As an individual 🗌 On behalf of an organisation	
Name of organisation	
Number of people whose views are represented by this submission:	
How have you gathered these people's views?	
now have you gathered these people's views?	
Please let us know if you would like to make an oral submission. Dates and time for this to be confirmed.	
Disclaimer: all submissions [including name and contact details] are publicised and made available to elected members and the public. Personal information will be	
used for the administration of the consultation process. All information will be held by Wellington City Council, Wakefield Street and submitters have the right to access and correct personal information.	
Section two - questions	
The Council has identified five options to resolve the damage to the Island Bay Seawall. Please indicate how you feel about each option below:	
Strongly Stron agree Adisag	gly
Option 1 2 3 4 5	
Option 2 1 2 3 (4) 5	
Option 3 1 2 3 4 5	)
Option 4 (1) 2 3 4 5	
Option 5 1 2 3 (4) 5	

Do you have any feedback or comments on the five options that have been identified?

(\*please indicate which option you are referring to)

I would prefer option 4 because it creates a large outdoor environment for families to enjoy and spend time in. Directing traffic through Reef Street would be simple and easier than directing it through Trent Street, which is smaller and would be harder to direct large amounts of cars through. Extending the beach will utilise the park and make it safer for small children because they will not have to use the road where cars can be going through at speed. This space would be great for summer picnicking and swimming as the beach and the park would be linked and it would be easy to go between the two.

Do you have a preferred option and can you tell us more about why you chose your preferred option?

What are the things that are important to you in making your decision?

option 4

N/A

I chose this option because replacing the road by extending the beach will create an enjoyable area for families to play and picnic and cars are easily diverted around through (road).

Do you have any alternative ideas about how to manage long-term coastal hazards in the area of the Island Bay Esplanade between Brighton Street and the southern end of Shorland Park?

oo you have any other comment	; you would like to make?	
N/A		
	(P) with	

A

### Thank you for your comments. Please return this submission form by 10 November 2014.

÷0

2nd fold here ------FreePost Authority Number 2199 Free Absolutely Positively Wellington City Council Me Heke Ki Pöneke FreePost Island Bay Seawall (COPO01) Wellington City Council PO Box 2199 Wellington 6140

Section one – your details				N. Large Martin	
We are keen to get your views on the options for the Island Bay se	awall.				
You can have your say by:					
<ul> <li>submitting online at Wellington.govt.nz</li> </ul>	• phoning us on 499	4444.			/
<ul> <li>emailing a submission to islandbayseawall@wcc.govt.nz</li> </ul>	Submissions close at 5	ipm, Mond	ay 10 Nove	mber 2014.	
<ul> <li>completing this form and posting it using the FreePost form at the back of this booklet</li> </ul>					
Enter your name and contact details					
Mr Mrs Ms Miss Dr					
First name*	Last name				
ALYSON	MIRAE				
Street address*	- 1				
41 MGH STREET, ISL					6023
Phone/mobile Email					
0274 45 9901 aly	0 aitken-	mera	2.00.	12	
_/					
I am making a submission As an individual On beha	alf of an organisation				
Name of organisation					
Number of people whose views are represented by this submission:					
How have you gathered these people's views?					
Place lature know if you would like to make an and other in the					
Please let us know if you would like to make an oral submission. Dat	es and time for this to be	confirmed	Ye	s No	
Disclaimer: all submissions [including name and contact details] are publicised and used for the administration of the consultation process. All information will be held	made available to elected me	mbers and th	e public. Perso	onal information	n will be
access and correct personal information.	a by wellington City Council, w	Vakefield Stre	et and submit	ters have the ri	ght to
Section two - questions				10,	
The Council has identified five options to resolve the damage to the option below:	Island Bay Seawall. Pleas	e indicate l	now you fee	l about each	
	Strongly				Strongly
	agree				Strongly disagree
Option 1	1	2	3	4	(5)
Option 2	1	2	3	(4)	5
Option 3	1	2	3	4	(5)
Option 4		2	3	4	5
Option 5	1	2	3	(4)	5
				$\sim$	



Do you have any feedback or comments on the five options that have been identified?

(\*please indicate which option you are referring to)

I prefer option 4. This is a rare opportunity to extend the recreational Facilities in Bland Bay. Linking the park to the beach will improve this recreational space. Families and children will especially benefit from this improvement. The reduce chin of Inffic down Reef street is made easier because it is such a wide road and therefore taming the traffic and still providing parking is possible. I believe any roadily Issnes can be addressed easily. The park is well used by families and community groups, extendity it brands the beach will create extra space so children playing and those pilnicing can enjoy the space together. Creating a more natural beach will ensure The future of the beach as sea levels rise. This exciting possibility gives us a chance to retrink and improve what we have. I believe we have to change the way we regard cars and vehicles and plot people and recreational facilités over the conviencence that he Esplande may be regarded by a few localy.



Do you have a preferred option and can you tell us more about why you chose your preferred option?

What are the things that are important to you in making your decision?

option 4. 1. Link the beach to the park. 2. Improve safety for our children 3. Extend precious recreational fucilities. 4. Provide a natural protection for the seach. 5. Create gand dures with native vegetion. 6. Reef Street can take more Anthi. 7. Bright and Thent Street cannot take an Therease in taffic. 8. An opportuity to plan for the future and make a positive change for the better.

Do you have any alternative ideas about how to manage long-term coastal hazards in the area of the Island Bay Esplanade between Brighton Street and the southern end of Shorland Park?

Create a natural sand due environment that will change and as the sea level rises but will protect the sea hand in a hatral manner.

1454

Do you have any other comments you would like to make?	

#### 1st fold here - fasten here once folded

## Thank you for your comments. Please return this submission form by 10 November 2014.

2nd fold here

FreePost Authority Number 2199

Absolutely Positively Wellington City Council Me Heke Ki Põneke Free 🔄

A

FreePost Island Bay Seawall (COP001) Wellington City Council PO Box 2199 Wellington 6140

.....

Section one - your details				-120	
We are keen to get your views on the options for the Island	d Bay seawall.				
<ul> <li>You can have your say by:</li> <li>submitting online at Wellington.govt.nz</li> <li>emailing a submission to islandbayseawall@wcc.govt.nz</li> <li>completing this form and posting it using the FreePost for the back of this booklet</li> </ul>	<ul> <li>phoning us on 49</li> <li>Submissions close at</li> </ul>		iday 10 Nove	ember 2014	1.
Enter your name and contact details					
Mr Mrs Ms Miss First name* Elizabeth Street address* 304 The Esplanade Phone/mobile Email 029 257 2122 be	Dr Last name NELSOI Island Bau the pelson 002.	) ) ) )	211- (01		
* Mandatory fields		Olin	110 [0]		
am making a submission 🛛 As an individual 🗌 (	On behalf of an organisation				
Name of organisation					
Number of people whose views are represented by this subm How have you gathered these people's views?	nission:				
lease let us know if you would like to make an oral submissic isclaimer: all submissions [including name and contact details] are public sed for the administration of the consultation process. All information wil ccess and correct personal information.	icad and made and 11 to 1 to 1				
ection two - questions	40 - X - X - X - X - X - X - X - X - X -				
ne Council has identified five options to resolve the damage to the below:		e indicate	how you fee	l about eac	
	Strongly agree				Strongly disagree
ption 1	1	2	3	4	5
ption 2	1	2	3	4	5
otion 3	(1)	2	3	4	5
otion 4	1	2	3	4	5
ption 5	1	2	3	4	(5)

Do you have any feedback or comments on the five options that have been identified?

(\*please indicate which option you are referring to)

three could take a wiched Option the curve of Therease Sweep per sea wall + allow for the tooles in the future. 4 might high dog pa the fate and the park, definately the del op te allow for a greated Somo 198 RO. thert but CUSVE on Storeland Pa much 700 inpres

Do you have a preferred option and can you tell us more about why you chose your preferred option?

420

What are the things that are important to you in making your decision?

I Coucil does consider any of the road clarsuses in Option 415 definitely troat first because they one both gross proposals with the trapping 1.4 volumes we have non Do you have any alternative ideas about how to manage long-term coastal hazards in the area of the Island Bay Esplanade between Brighton Street and the southern end of Shorland Park? Take a bigger curve around the forestore. More the road out and round. It may thean of couse loosing abil of the park and taking out the day parte

Do you have any other comments you would like to make?

board walk for cycles & walkers A would be dangerous as egelist harel at great speed around the coas ( and sin packs, children would be in dance

1st fold here - fasten here once folded

### Thank you for your comments. Please return this submission form by 10 November 2014.

2nd fold here

FreePost Authority Number 2199

**Absolutely Positively** Wellington City Council Me Heke Ki Põneke

CARRIED BY NEW ZEA THOMAT >>>>GOT A QUESTION? VISIT WWW.NZPOST.CO.NZ

420

FreePost Island Bay Seawall (COP001) Wellington City Council PO Box 2199 Wellington 6140

Section one - your details	35 Th 12	12 13			4
We are keen to get your views on the options for the Island Bay sea	wall.				
You can have your say by:					
<ul> <li>submitting online at Wellington.govt.nz</li> </ul>	• phoning us on 499	4444.			
<ul> <li>emailing a submission to islandbayseawall@wcc.govt.nz</li> </ul>	Submissions close at 5	pm, Monday	10 Novem	ber 2014.	
• completing this form and posting it using the FreePost form at					
the back of this booklet					
Enter your name and contact details					
Mr Mrs Ms Miss Dr	- 18 B - 1				
First name*	Last name				
Steven	40				
Street address*					
2/67 Manphia Road, Well Phone/mobile Email 021 0382495 Steven	nother				
Phone/mobile Email	1				
0210382495 Steven	ho e wcc.g	out.n 2	_		
* Mandatory fields					
I am making a submission 📝 As an individual 🗌 On beha	alf of an organisation				
Name of organisation					
	- pre	dents	aval	curve	int
Number of people whose views are represented by this submission:	5 vesi	dents	of -	The Po	rade
	Is' Face disc	loval B	cy -	372	
How have you gathered these people's views? Face to	Face disc	~ 0122U	`'		
· · · · · · · · · · · · · · · · · · ·					
Please let us know if you would like to make an oral submission. Dat	es and time for this to be	confirmed	Yes	A	<u></u>
		commuted.	103		
Disclaimer: all submissions [including name and contact details] are publicised and used for the administration of the consultation process. All information will be hel					
access and correct personal information.					
Section two - questions	le l				
The Council has identified five options to resolve the damage to the	Island Bay Seawall Pleas	se indicate br	w vou feel	about each	1
option below:	istand bay seawatt ricu.		Ju jou lee	ubout cut	
	Strongly				Strongly
	agree	0			disagree
Option 1	1	(2)	3	4	5
Option 2	0	2	3	4	5
Option 3	1	2	3	4	5
Option 4	1	2	3	4	(5)
Option 5	1	2	3	4	(5)



Do you have any feedback or comments on the five options that have been identified?

(\*please indicate which option you are referring to)



We support options 1 to 3 or a combination of.

A seawall creates better protection and more permanent barrier against the sea.

Planting of coastal dunes will wash away in another storm or from raising sea level.

Relocating the wall and road inland will increase the size of beach and enhance it conservation status and it use and least disruptive to all.

We 100% oppose options 4 or 5.

We are long term residents of Island Bay and have live in our property for over 40 years. Over this period we have had vehicles drive through our fence 4 times. The latest being last week (16 October 2014) where the front of our garage and a section of our fence were completely damaged by a car speeding and losing control.

Any closure of The Esplanade will divert and channel traffic through a densely populated and narrow area of Reef Street, Brighton Street, The Parade and Derwent Street.

Closure will result in increased traffic volume and noise including heavy and towing vehicles travelling to and from the landfill.

Between Beach and Reef Street the road narrows, rises, dips and bends with multiple blind spots and not-suitable for larger vehicles.

Speed and vehicle volume will increase danger to residents and property.

Cars are parked constantly along both sides of Shorland Park along The Parade increasing danger to park users and pedestrians.

The Parade/Reef St intersection is also used as a turning area for buses (bus terminal).

.

Do you have a preferred option and can you tell us more about why you chose your preferred option?

1 to 3

What are the things that are important to you in making your decision?

Prefer option 2

Do you have any alternative ideas about how to manage long-term coastal hazards in the area of the Island Bay Esplanade between Brighton Street and the southern end of Shorland Park?

Do you have any other comment	s you would like to make?		
		-	
	P		

## Thank you for your comments. Please return this submission form by 10 November 2014.

 PreePost Authority Number 2199

 Absolutely Positively Wellington City Council

 Me Heke Ki Poneke

 FreePost Island Bay Seawall (COP001)

 Wellington City Council

 PO Box 2199

 Wellington 6140

Section one - your details		2			1 2 2 2 2
We are keen to get your views on the options for the Island Bay sea	wall.				
<ul> <li>You can have your say by:</li> <li>submitting online at Wellington.govt.nz</li> <li>emailing a submission to islandbayseawall@wcc.govt.nz</li> <li>completing this form and posting it using the FreePost form at the back of this booklet</li> </ul>	• phoning us on 499 Submissions close at 5		ay 10 Novem	ber 2014.	
Enter your name and contact details					
Mr Mrs Ms Miss Dr   First name*   Acmmail   Street address*   \$120 Trent st   \$20 Trent st   Phone/mobile   Email   022 024   64 8   9   * Mandatory fields   I am making a submission   As an individual   On behave Name of organisation Number of people whose views are represented by this submission: How have you gathered these people's views?	Last name Cronch - and ba hty_delen If of an organisation	Gati 2 y 1 ma	Chof	ing. 1.	cons
Please let us know if you would like to make an oral submission. Date <b>Disclaimer</b> : all submissions [including name and contact details] are publicised and used for the administration of the consultation process. All information will be held access and correct personal information. <b>Section two – questions</b> The Council has identified five options to resolve the damage to the I option below:	made available to elected men by Wellington City Council, W	mbers and th /akefield Stre e indicate l	ne public. Person seet and submitte how you feel	about each	n will be ight to I Strongly disagree
Option 1	1	2	3	4	5
Option 2	1	2	3	4	5
Option 3	1	Q	3	4	5
Option 4	1	2	3	4	5
Option 5	1	2	3	4	5

Do you have any feedback or comments on the five options that have been identified?

NP5 is the Warst for me living on trent street as we will get a huge increase in traffic and thire are abor of Young Children on our street Not to mention pets that it will No longer be safe for. (\*please indicate which option you are referring to)

		422
	Ania a di	-
ose your preferred option?		

Do you have a preferred option and can you tell us more about why you chose your preferred option?

What are the things that are important to you in making your decision?

Do you have any alternative ideas about how to manage long-term coastal hazards in the area of the Island Bay Esplanade between Brighton Street and the southern end of Shorland Park?

er Maintenance.

Do you have any other comments you would like to make?

茶

1st fold here - fasten here once folded

42

0

# Thank you for your comments. Please return this submission form by 10 November 2014.

2nd fold here FreePost Authority Number 2199 Free Absolutely Positively Wellington City Council Me Heke Ki Põneke Wellington City Council RECEIMED 1 0 NOV 2014 FreePost Island Bay Seawall (COP001) Wellington City Council P0 Box 2199 Wellington 6140

Section one - your details			-		
We are keen to get your views on the options for the Island Bay sea	awall.				
<ul> <li>You can have your say by:</li> <li>submitting online at Wellington.govt.nz</li> <li>emailing a submission to islandbayseawall@wcc.govt.nz</li> <li>completing this form and posting it using the FreePost form at the back of this booklet</li> </ul>	• phoning us on 499 44 Submissions close at 5pm		10 Novembe	r 2014.	
Enter your name and contact details					
Mr       Mrs       Ms       Miss       Dr         First name*       Street address*       Street address*       Street address*         286       The Parade, 15bdd       Phone/mobile       Email         OD       240       70       Street address         * Mandatory fields       I am making a submission       As an individual       On beh         Name of organisation       Maxes are represented by this submission       How have you gathered these people's views?	alf of an organisation	ingt	. 13,		
Please let us know if you would like to make an oral submission. Da <b>Disclaimer:</b> all submissions [including name and contact details] are publicised an used for the administration of the consultation process. All information will be he access and correct personal information. <b>Section two – questions</b> The Council has identified five options to resolve the damage to th option below:	nd made available to elected mem eld by Wellington City Council, Wa	bers and the akefield Stree		s have the h	
Option 1	(1)	2	3	4	5
Option 2	1	2	3	4	5
Option 3	1	2	3	4	5
Option 4	1	2	3	4	5
Option 5	1	2	3	4	5

Do you have any feedback or comments on the five options that have been identified?

(\*please indicate which option you are referring to)

Options 4 and 5 which close the Esplanade and redirect traffic through either heef or Theat Streets are going to have major consequences for traffic. This is a main voute for trucks and vehicles accessing the landfill in Owhird bay and diveting all this taffic onto residential streets is dangerous and infair. Also interrupting the scenic coastal route Ground the South Coast simply to allow direct access from a playpround to the beach is unnecessary - this could be achieved with an overbridge over the Esplanade. The playground and beach are mainly used over the warmer months (sept-march), yet the road is used all year round.

Do you have a preferred option and can you tell us more about why you chose your preferred option?

What are the things that are important to you in making your decision?

Option One - Status Quo. - against road closure - keeping traffic away from residential streets (particularly trucks). - spending money when it is not recessary

- wall is historical feature of Island Bay.

Do you have any alternative ideas about how to manage long-term coastal hazards in the area of the Island Bay Esplanade between Brighton Street and the southern end of Shorland Park?

Keinstate the wall using extra strengthening (2014 engineering presumably has dolvanced Since the work was first built). The wall has broke once (to this extent) in the last 75 years and (although anything is possible) reinstating the wall is likely to last at least this long with modern engineering. Build it better to cope with possible "one in a hundred year" event but don't tear it down because of this.

	42
Do you have any other comments you would like to make?	

1st fald here - fasten here once folded

# Thank you for your comments. Please return this submission form by 10 November 2014.

2nd fold here

FreePost Authority Number 2199

Absolutely Positively Wellington City Council Me Heke Ki Pôneke Free 🕑

n

FreePost Island Bay Seawall (COP001) Wellington City Council PO Box 2199 Wellington 6140

We are keen to get your views on the options for the Island Bay seawall.         You can have your say by:         • submitting online at Wellington.govt.nz       • phoning us on 499 4444.         • emailing a submission to islandbayseawall@wcc.govt.nz       • ubmissions close at 5pm, Monday 10 November 2014.         • completing this form and posting it using the FreePost form at the back of this booklet       • submission close at 5pm, Monday 10 November 2014.         Enter your name and contact details       • If FOR         If Mr       Mrs       Ms         If FOR       OWEN         Street address*       If OR         If Wandatory fields       Email         I am making a submission       As an individual       On behalf of an organisation         Number of people whose views are represented by this submission:       Image: Street address
<ul> <li>submitting online at Wellington.govt.nz</li> <li>emailing a submission to islandbayseawall@wcc.govt.nz</li> <li>completing this form and posting it using the FreePost form at the back of this booklet</li> <li>Enter your name and contact details</li> <li>Mr Mrs Ms Miss Dr</li> <li>First name*</li> <li>Last name</li> <li>I FOR</li> <li>Street address*</li> <li>I JAA MEABOURE Read Divided Koot Coot Coot Coot Coot Coot Coot Coot</li></ul>
<ul> <li>submitting online at Wellington.govt.nz</li> <li>emailing a submission to islandbayseawall@wcc.govt.nz</li> <li>completing this form and posting it using the FreePost form at the back of this booklet</li> <li>Enter your name and contact details</li> <li>Mr Mrs Ms Miss Dr</li> <li>First name*</li> <li>Last name</li> <li>I FOR</li> <li>Street address*</li> <li>I Juan MichaBacenee Rando Michael Rando</li></ul>
<ul> <li>completing this form and posting it using the FreePost form at the back of this booklet</li> </ul> Enter your name and contact details   Image:
the back of this booklet     Enter your name and contact details     Mr   Last name   Mr
Mr Mrs Ms     First name*     Last name     IFOR     Street address*     If HARSOURNE     Contend     If HARSOURNE     Contend     If HARSOURNE           If HARSOURNE
First name*       Last name         IFOR       OWEN         Street address*       OWEN         If MELBOURNE ROAD WELLINGTON 60023         Phone/mobile       Email         iforowen.co.ng.         * Mandatory fields         I am making a submission       As an individual         On behalf of an organisation         Name of organisation
IFOR       OWEN         Street address*         If MENBOURNE ROAD WELLNGTON 60023         Phone/mobile         Email         iforowen.co.n.         * Mandatory fields         I am making a submission         Name of organisation
As an individual On behalf of an organisation
As an individual On behalf of an organisation
As an individual On behalf of an organisation
As an individual On behalf of an organisation
* Mandatory fields I am making a submission As an individual On behalf of an organisation Name of organisation
* Mandatory fields I am making a submission As an individual On behalf of an organisation Name of organisation
Name of organisation
Number of people whose views are represented by this submission:
How have you gathered these people's views?
Please let us know if you would like to make an oral submission. Dates and time for this to be confirmed. 🛛 🛛 Xes 🗌 No
Disclaimer: all submissions [including name and contact details] are publicised and made available to elected members and the public. Personal information will be
used for the administration of the consultation process. All information will be held by Wellington City Council, Wakefield Street and submitters have the right to access and correct personal information.
Section two – questions
Section two - questions
The Council has identified five options to resolve the damage to the Island Bay Seawall. Please indicate how you feel about each option below:
Strongly Strongly
agree disagree
Option 1 2 3 4 5
Option 2 1 2 3 4 5
Option 3 1 2 🕢 4 5
Option 4 1 2 3 4 5
Option 5 1 2 3 4 (5)

### 424

#### Section two - questions (continued)

Do you have any feedback or comments on the five options that have been identified?

(\*please indicate which option you are referring to)

OPTION	REPLACE THE WALL IN ITS PRESENT ANGNMENT. PR WHAT ARE THE CURRENT BUILDING CODE SPECIFICATIONS.
CPTON2	THIS IS A MARINE RESERVE AREA. ?? HOW WOULD THIS AMMOUNT OF SAND REACT TO TIDAL FLOW.
OPTION 3	, A COSTLY VERSION OF OPTION 1.
OPTION HU St 5.	HEDE THE THE



Do you have a preferred option and can you tell us more about why you chose your preferred option?

What are the things that are important to you in making your decision?

PREFER OPTION 1 AS IT IS THE MOST COST EFFECTIVE. LEAST DISRUPTIVE TO THE ENVIROMENT.

Do you have any alternative ideas about how to manage long-term coastal hazards in the area of the Island Bay Esplanade between Brighton Street and the southern end of Shorland Park?

IF 100 YR PREDICTION OF RISING SEA LEVIELS ARE CORRECT IT DOKES NOT MATTER WHITT BARRIER IS PUT UP IT WILL NOT PREVIENT INKELINGTON BECOMMONG THE VIENICE OF THE PACIFIC AS MENTIONED IN THE RECENT DOM POST. Do you have any other comments you would like to make?

1st fold here - fasten here once folded

## Thank you for your comments. Please return this submission form by 10 November 2014.

2nd fold here

FreePost Authority Number 2199

Absolutely Positively Wellington City Council Me Heke Ki Poneke

> FreePost Island Bay Seawall (COP001) Wellington City Council PO Box 2199 Wellington 6140



.

Section one - your details		1	1 - 14. 8		100	N.
We are keen to get your views on the options for the Islan	nd Bay seawall.		- 44			
<ul><li>You can have your say by:</li><li>submitting online at Wellington.govt.nz</li></ul>	phoning	us on 499	9 4444.			
<ul> <li>emailing a submission to islandbayseawall@wcc.govt.r</li> <li>completing this form and posting it using the FreePost the back of this booklet</li> </ul>		s close at !	5pm, Monda	y 10 Novem	iber 2014.	
Enter your name and contact details						
Mr Mrs Ms Miss	Dr					
First name*	Last name					
KEINT	ALLAN	1				
Street address*						
286 THE PARADE 1	SLAND B	AY				
Phone/mobile Email	and the second sec	-	-0			
0274472654 0	Ilans @ P	arad	use.r	let.n	3	
* Mandatory fields						
I am making a submission As an individual	On behalf of an organi	sation				
Name of organisation						
Number of people whose views are represented by this sub	omission:					
How have you gathered these people's views?						
Please let us know if you would like to make an oral submis	sion. Dates and time for	this to be	e confirmed.	Yes		)
<b>Disclaimer:</b> all submissions [including name and contact details] are pul used for the administration of the consultation process. All information access and correct personal information.	blicised and made available to will be held by Wellington Ci	elected me ty Council, N	embers and the Wakefield Stree	public. Persor t and submitte	nal informatio ers have the ri	n will be ight to
Section two - questions			165 34	Var	S 2	
The Council has identified five options to resolve the damage option below:	ge to the Island Bay Seav	vall. Pleas	se indicate ho	ow you feel	about each	
	2	Strongly agree				Strongly disagree
Option 1		(i)	2	3	4	5
Option 2		1	(2)	3	4	5
Option 3		1	2	3	4	5
Option 4		1	2	3	4	5
Option 5		1	2	3	4	3

Do you have any feedback or comments on the five options that have been identified?

(\*please indicate which option you are referring to)

OPTION 4 AND S.

CLOSING THE ESPLANADE WILL CAUSE TRAFFIC PROBLEMS AT INTERSECTION OF THE PARADE AND DERWENT ST. ALSO DERWENT ST NARROWS AS IT REJOINS THE ESPLANADE CAUSING MORE PROBLEMS. Do you have a preferred option and can you tell us more about why you chose your preferred option?

What are the things that are important to you in making your decision?

Do you have any alternative ideas about how to manage long-term coastal hazards in the area of the Island Bay Esplanade between Brighton Street and the southern end of Shorland Park?

Do you have any other comments you would like to make?

1st fold here - fasten here once folded

# Thank you for your comments. Please return this submission form by 10 November 2014.

2nd fold here

FreePost Authority Number 2199

Absolutely Positively Wellington City Council Me Heke Ki Pôneke Free 🕑

ď

FreePost Island Bay Seawall (COPO01) Wellington City Council PO Box 2199 Wellington 6140


Section one - your details		and the			1. 2 4 N. 10
We are keen to get your views on the options for the Island	i Bay seawall.				
You can have your say by:					
<ul> <li>submitting online at Wellington.govt.nz</li> </ul>	<ul> <li>phoning us on 499</li> </ul>	4444.			
<ul> <li>emailing a submission to islandbayseawall@wcc.govt.nz</li> </ul>	• • • • • • • • • • • • • • • • • • •		av 10 Novem	ber 2014.	
<ul> <li>completing this form and posting it using the FreePost for the back of this booklet</li> </ul>					
Enter your name and contact details					
Mr Mrs Ms Miss	Dr				
First name*	Last name				
JOHN	J	AMES	ŝ		
Street address*	31.7.A. 1.1.4	1.00			
14 B ONTARIO ST. KING	STON WGTN	602	21		
Phone/mobile Email					
04 9734924					
* Mandatory fields					
I am making a submission 🗹 As an individual 🗌	On behalf of an organisation				
Name of organisation					
Number of people whose views are represented by this subr	mission:				
How have you gathered these people's views?					
Please let us know if you would like to make an oral submiss	sion. Dates and time for this to be	e confirmed	. 🗌 Yes	No	<u> </u>
Disclaimer: all submissions [including name and contact details] are publ used for the administration of the consultation process. All information v					
access and correct personal information.					
Section two - questions			Yes		
The Council has identified five options to resolve the damage option below:	e to the Island Bay Seawall. Plea	se indicate l	how you fee	l about each	
	Strongly				Strongly
	agree				disagree
Option 1	1	2	3	4	5
Option 2	1	2	3	4	5
Option 3	(	2	3	4	5
Option 4	1	2	3	4	5
Option 5	1	2	3	4	5

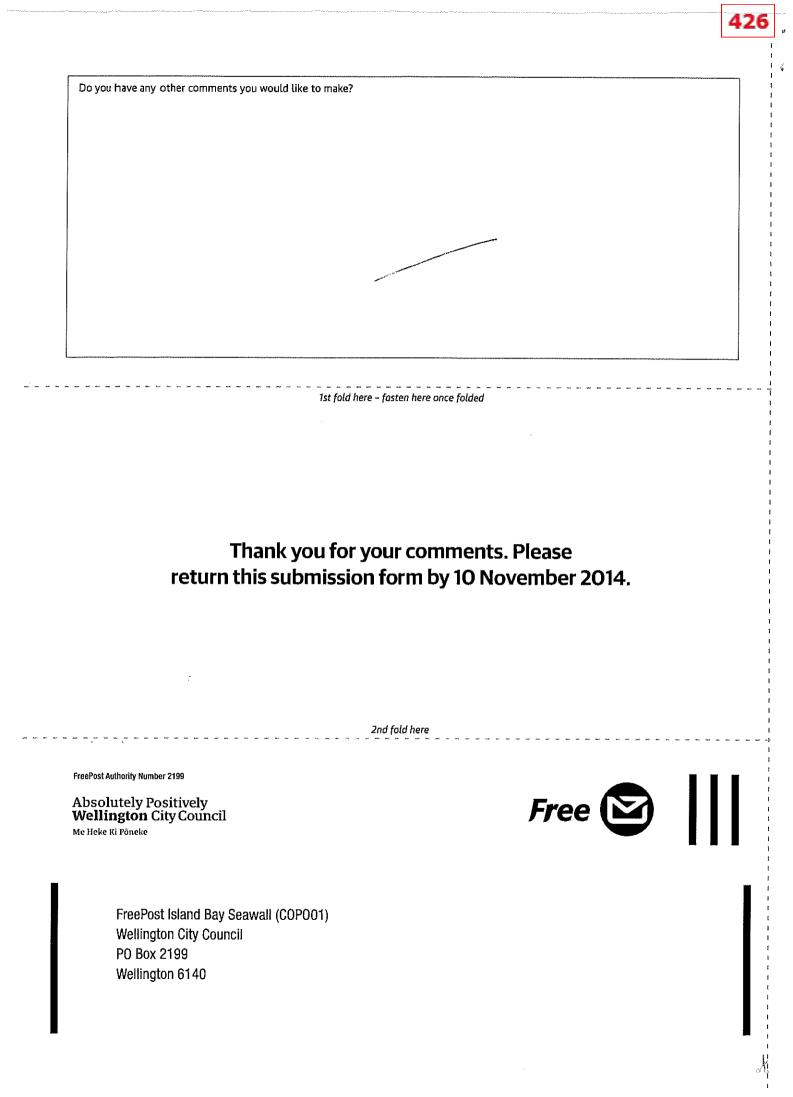


Do you have any feedback or comments on the five options that have been identified?

(\*please indicate which option you are referring to)







### 

### Island Bay Seawall: SUBMISSION FORM

Section one – your details					
We are keen to get your views on the options for the Island Bay sea	wall.				
You can have your say by:					
<ul> <li>submitting online at Wellington.govt.nz</li> </ul>	• phoning us on 499	4444.			
<ul> <li>emailing a submission to islandbayseawall@wcc.govt.nz</li> </ul>	Submissions close at !	5pm, Monda	y 10 Nover	nber 2014.	
<ul> <li>completing this form and posting it using the FreePost form at the back of this booklet</li> </ul>					
Enter your name and contact details					
📝 Mr 🗌 Mrs 🗌 Ms 🗌 Miss 🗌 Dr					
First name*	Last name				
Awa-	Daviso-				
Street address*	/				
8/20 Trent Street, Island	Lbay, Velli	~qto-	<u>602</u>	3	
Phone/mobile Email	<u> </u>	7			
021505595 Belako	- Qq-ail. co	$\sim$			
* Mandatory fields	5				
। am making a submission 🛛 As an individual 🗌 On beha	lf of an organisation				
Name of organisation		<b></b>			
Number of people whose views are represented by this submission:					
How have you gathered these people's views?					
Please let us know if you would like to make an oral submission. Date	as and time for this to be	confirmed	Ye:		
Disclaimer: all submissions [including name and contact details] are publicised and used for the administration of the consultation process. All information will be held access and correct personal information.	made available to elected me by Wellington City Council, N	embers and the Wakefield Stree	public. Perso t and submit	nal information ters have the rig	will be ht to
Section two - questions					
The Council has identified five options to resolve the damage to the I	sland Bay Seawall Pleas	e indicate b		Labout oach	
option below:			you iee		
	Strongly agree				Strongly disagree
Option 1	1	2	G	4	5
Option 2	1	2	3	4	5
Option 3	1	2	3	4	5
Option 4	1	2	3	(4)	5
Option 5	1	2	3	4	5

Do you have any feedback or comments on the five options that have been identified?

(\*please indicate which option you are referring to)

Do you have a preferred option and can you tell us more about why you chose your preferred option?

What are the things that are important to you in making your decision?

Do you have any alternative ideas about how to manage long-term coastal hazards in the area of the Island Bay Esplanade between Brighton Street and the southern end of Shorland Park?

Do you have any other comments you would like to make?

1st fold here - fasten here once folded

# Thank you for your comments. Please return this submission form by 10 November 2014.

2nd fold here FreePost Authority Number 2199 Free 🖻 Absolutely Positively Wellington City Council Me Heke Ki Pôneke Wellington City Council RECEIVED 1 0 NOV 2014 FreePost Island Bay Seawall (COPO01) Wellington City Council PO Box 2199 Wellington 6140 1489

Section one - your details			-		
We are keen to get your views on the options for the Island Bay sea	wall.			-	
<ul> <li>You can have your say by:</li> <li>submitting online at Wellington.govt.nz</li> <li>emailing a submission to islandbayseawall@wcc.govt.nz</li> <li>completing this form and posting it using the FreePost form at the back of this booklet</li> </ul>	• phoning us on 499 • <b>Submissions close at 5</b>		ay 10 Noveml	oer 2014.	
Enter your name and contact details					
Mr Mrs Ms Ms Dr First name* $JOAN$ Street address* $I57 SEVERN ST;$ Phone/mobile Email $D22 - 414 - 3542$ * Mandatory fields I am making a submission As an individual On beha Name of organisation Number of people whose views are represented by this submission: How have you gathered these people's views?	Last name CLARK If of an organisation	)	Bay		
Please let us know if you would like to make an oral submission. Data Disclaimer: all submissions [including name and contact details] are publicised and used for the administration of the consultation process. All information will be held access and correct personal information. Section two – questions The Council has identified five options to resolve the damage to the option below: Option 1	made available to elected mer I by Wellington City Council, W	nbers and th akefield Str	ne public. Person eet and submitte	rs have the r	n will be ight to
Option 2	(1)	2	3	4	5
Option 3	1	2	(3)	4	5
Option 4	1	2	3	4	(5)
Option 5	1	2	3	4	5

Do you have any feedback or comments on the five options that have been identified?

(\*please indicate which option you are referring to)

Option 102 - It would be great to maintain the existing shape of the wall.

option 425 - I would hate to have the beautiful drive round the bays interrupted. Also it is great to park at the beach and unload Ikids, picnics etc.

Do you have a preferred option and can you tell us more about why you chose your preferred option?

What are the things that are important to you in making your decision?

my preferred option is (2) maintaining re existing wall strengthened ppropolately and adding extra send. love the wall ()love driving round the bacys Because ) great to park a unload Do you have any alternative ideas about how to manage long-term coastal hazards in the area of the Island Bay Esplanade between Brighton Street and the southern end of Shorland Park? Maybe consult a Sea erosión expert eg a Dutchman and take 9 currents, shape of rea floor, dynamics etc ware maybe accept heed to and mountain wall in same way as foland Bay roads are maintained every year

Do you have any other comments you would like to make?

1st fold here - fasten here once folded

## Thank you for your comments. Please return this submission form by 10 November 2014.

2nd fold here

Carried

ealand Posi

FreePost Authority Number 2199

Absolutely Positively Wellington City Council Me Heke Ki Põneke

> FreePost Island Bay Seawall (COP001) Wellington City Council PO Box 2199 Wellington 6140

1. 20

Section one - your details		ch-	all all all and		
We are keen to get your views on the options for the Island Bay sea	wall.			HS. T.	
You can have your say by:					
<ul> <li>submitting online at Wellington.govt.nz</li> </ul>	• phoning us on 499 4	444.			
<ul> <li>emailing a submission to islandbayseawall@wcc.govt.nz</li> </ul>	Submissions close at 5p	n, Monda	y 10 Novemb	er 2014.	
<ul> <li>completing this form and posting it using the FreePost form at the back of this booklet</li> </ul>					
Enter your name and contact details			· 1914-	1.	
Mr Mrs Ms Miss Dr					
First name*	Last name				
Bruce	Packer				
Street address*			di Sugara		
36 Happy Valley Rd Or	Shiro Bay		Wata	2	
Phone/mobile Email	J		0	-	
04 - 9387147					
* Mandatory fields					
I am making a submission 🗌 As an individual 🗌 On beha	lf of an organisation				
Name of experiestion					
Name of organisation	,				
Number of people whose views are represented by this submission:	/				
How have you gathered these people's views?					
Please let us know if you would like to make an oral submission. Date	es and time for this to be co	onfirmed	Yes	🗌 No	
<b>Disclaimer:</b> all submissions [including name and contact details] are publicised and used for the administration of the consultation process. All information will be held	made available to elected memb by Wellington City Council, Wal	pers and the kefield Stree	e public. Persona et and submitter	l information s have the rig	n will be ght to
access and correct personal information.					
Section two - questions		in it			53.82
The Council has identified five options to resolve the damage to the I option below:	sland Bay Seawall. Please	indicate h	ow you feel a	bout each	
	Strongly				Strongly
	agree				disagree
Option 1	1.	2	3	4	5
Option 2	(i./	2	3	4	5
Option 3	1	2	3	4	5
Option 4	1	2	3	4	5
Option 5	1	2	3	4	-5.

42 Section two - questions (continued) 1+21 Do you have any feedback or comments on the five options that have been identified? Ontoon (\*please indicate which option you are referring to) prefer option 1+2 in order to pep the existing road as is. I would like to see the wall rebuilt to match the existing profile. as it has a unique shape and historic background to the older people of Island Bay. the Italian people who used to lean on the wall and tell fishing stories as they looked out to sea. The coast road must stay as is and any break in this would be crazy and cause traffic congestion. Out of after 1+2 I think I would be the best propided the sand will stay in place or be mantained Blacker.

1. 1. Mark

Do you have a preferred option and can you tell us more about why you chose your preferred option?

What are the things that are important to you in making your decision?

Do you have any alternative ideas about how to manage long-term coastal hazards in the area of the Island Bay Esplanade between Brighton Street and the southern end of Shorland Park?

Do you have any other comments you would like to make?

1st fold here – fasten here once folded

## Thank you for your comments. Please return this submission form by 10 November 2014.

2nd fold here 10 NOV 14 CARRIED BY NEW ZEALAND POST 610-13 FreePost Authority Number 2199 >>> GOT A QUESTION? Absolutely Positively Wellington City Council Me Heke Ki Põneke FreePost Island Bay Seawall (COP001) Wellington City Council PO Box 2199 Wellington 6140

430

### Section one - your details

We are keen to get your views on the options for the Island Bay seawall.
<ul> <li>You can have your say by:</li> <li>submitting online at Wellington.govt.nz</li> <li>emailing a submission to islandbayseawall@wcc.govt.nz</li> <li>completing this form and posting it using the FreePost form at the back of this booklet</li> <li>Phoning us on 499 4444.</li> <li>Submissions close at 5pm, Monday 10 November 2014.</li> </ul>
Enter your name and contact details
Mr Mrs Ms Miss Dr First name* Moray Street address H3 The Parale, Island Bay Phone/mobile Email 021 727954 Moray. bevan e clear. net.ne * Mandatory fields I am making a submission As an individual On behalf of an organisation
Number of people whose views are represented by this submission: 5
How have you gathered these people's views? Spoken to all members of my family ages 18, 22, 25, 51 and 53 and discurred the Seawall options supplied.
Please let us know if you would like to make an oral submission. Dates and the standard time to the standard tin standard time to the s
Disclaimer: all submissions [including name and contact details] are publicised and made available to elected members and the public. Personal information will be used for the administration of the consultation process. All information will be held by Wellington City Council, Wakefield Street and submitters have the right to
Section two - questions
The Council has identified five options to resolve the damage to the Island Bay Seawall. Please indicate how you feel about each option below:

Option 1	Strongly agree				Strongly disagree
Option 2	1	3	3	4	5
Option 3	1	2	3	4	3
Option 4	0	2	3	4	5
Option 5	1	2	3	4	5
	1	2	3	4	6



### Section two - questions (continued)

Do you have any feedback or comments on the five options that have been identified?

(\*please indicate which option you are referring to)

# Section two - questions (continued) Do you have a preferred option and can you tell us more about why you chose your preferred option? - Keeping heavy traffic on the explande and away from the park and residential area. - not adding said to a beach which will - not adding said to a beach which will loose it in the next big storm. Do you have any alternative ideas about how to manage long-term coastal hazards in the area of the Island Bay Esplanade between Brighton Street and the southern end of Shorland Park? 201 A QUES

Do you have any othe	r comments you	would like to make?
----------------------	----------------	---------------------

Thank you for your comments. Please return this submission form by 10 November 2014.

1st fold here - fasten here once folded

.

2nd fold here \_\_\_\_\_ FreePost Authority Number 2199 CARRIED BY NEW ZEALAND POST 610 Absolutely Positively Wellington City Council ~~ Me Heke Ki Pôneke FreePost Island Bay Seawall (COP001) Wellington City Council PO Box 2199 Wellington 6140

Section one - your details	and the second		10 10 E	205 300	
We are keen to get your views on the options for the Island Bay sea	wall.			-	
<ul><li>You can have your say by:</li><li>submitting online at Wellington.govt.nz</li></ul>	- phoning up on 400	1111			
	phoning us on 499		av 10 Nevremb	2014	
emailing a submission to islandbayseawall@wcc.govt.nz	Submissions close at 5p	om, wonda	ay IO Novemb	ber 2014.	
<ul> <li>completing this form and posting it using the FreePost form at the back of this booklet</li> </ul>					
Enter your name and contact details					
		110			
Mr Mrs Ms Miss Dr					
First name*	Last name				
Bruce Edith	DIEGLE				
Street address*					
155 The Lidgewey					
Phone/mobile Email					
bruce	editho	xt	-q. 6	nz	
* Mandatory fields				/	
I am making a submission 🖉 As an individual 🗌 On beha	lf of an organisation				
Name of organisation Family 9730p	.)				
Number of people whose views are represented by this submission:	Ś				
How have you gathered these people's views?					
8 Dime main in					
By DISEU 5510 M.					
					/
Please let us know if you would like to make an oral submission. Dat	es and time for this to be	confirmed	l. 🗌 Yes	No	)
<b>Disclaimer:</b> all submissions [including name and contact details] are publicised and used for the administration of the consultation process. All information will be hele access and correct personal information.					
Section two - questions			-11-		
The Council has identified five options to resolve the damage to the	Island Bay Seawall. Please	e indicate	how you feel	about each	ı
option below:					
	Strongly agree				Strongly disagree
Option 1	1	2	3	4	5
Option 2	1	2	3	4	(5)
Option 3	1	2	3	4	5
Option 4		2	3	4	5
Option 5	1	2	3	4	(5)

#### Section two - questions (continued)

Do you have any feedback or comments on the five options that have been identified?

(\*please indicate which option you are referring to)

Option 2. The sand will revert to the surf alub area.

Do you have a preferred option and can you tell us more about why you chose your preferred option?

What are the things that are important to you in making your decision? Linking play area and beach without through trattic but good parking area in Reet St. Do you have any alternative ideas about how to manage long-term coastal hazards in the area of the Island Bay Esplanade between Brighton Street and the southern end of Shorland Park?

Do you have any other comments you would like to make?

1st fold here - fasten here once folded

# Thank you for your comments. Please return this submission form by 10 November 2014.

	2nd fold here
FreePost Authority Number 2199 Absolutely Positively Wellington City Council Me Heke Ki Pöneke	CARRIED BY NEW ZEALAND POST 610-13 10 NOV 14 >>> GOT A QUESTION? FILE ( ((
FreePost Island Bay Seawall (COP001) Wellington City Council PO Box 2199 Wellington 6140	

### **Sharon Bennett**

From:	Halmshaw, Jeff <jeff.halmshaw@justice.govt.nz></jeff.halmshaw@justice.govt.nz>
Sent:	Wednesday, 8 October 2014 3:19 p.m.
То:	BUS: Policy Submission
Subject:	Island bay Sea Wall - Submission

Hi I am unable to attend the meetings so I would like to put in my thoughts and wishes as a submission.

I would like to see the wall reinstated and the road remains the same as prior to the storm. I think the wall has significant heritage value to the community and if we start to remove these or part of them then we lose the original significance and you might as well just take down the lot.

The wall is/was erected to cover the full length of the beachfront not just half of it so the Mayor can create an enlarged beach, history shows the different walls erect have covered the full beach.

Please stop wasting ratepayers money and put the wall back.

Thanks Jeff



Jeff Halmshaw Property Project Manager | Commercial & Property DDI: +64 4 918 8818 | Ext 58818 | Mob +64 27 207 3409 www.justice.govt.nz

### **Confidentiality notice:**

This email may contain information that is confidential or legally privileged. If you have received it by mistake, please:

(1) reply promptly to that effect, and remove this email and the reply from your system;

(2) do not act on this email in any other way.

Thank you.

Section one - your details	
We are keen to get your views on the options for the Island Bay sea	awall.
You can have your say by:	
<ul> <li>submitting online at Wellington.govt.nz</li> </ul>	• phoning us on 499 4444.
<ul> <li>emailing a submission to islandbayseawall@wcc.govt.nz</li> </ul>	Submissions close at 5pm, Monday 10 November 2014.
<ul> <li>completing this form and posting it using the FreePost form at the back of this booklet</li> </ul>	
Enter your name and contact details	
Mr Mrs Ms Miss Dr	
First name*	Last name
MALCOLM	WATSON
Street address*	
10 ZETLAND ST	MIGHBURY WELLRUGTON
Phone/mobile Email	1
021578383 Mar	Icalm watson & nota april in 2
* Mandatory fields	
I am making a submission 🛛 As an individual 🗌 On beha	lf of an organisation
Name of organisation	
Number of people whose views are represented by this submission:	
How have you gathered these people's views?	
Please let us know if you would like to make an oral submission. Date	es and time for this to be confirmed. 🗌 Yes 🛛 No
rease let us know if you would like to make an oral submission. Date	es and time for this to be confirmed.   Yes  No
<b>Disclaimer:</b> all submissions [including name and contact details] are publicised and used for the administration of the consultation process. All information will be held access and correct personal information.	made available to elected members and the public. Personal information will be by Wellington City Council, Wakefield Street and submitters have the right to
Section two - questions	
The Council has identified five options to resolve the damage to the I option below:	sland Bay Seawall. Please indicate how you feel about each
	Strongly Strongly agree disagree
Option 1	1 2 3 4 5
Option 2	1 2 3 4 5
Option 3	1 2 3 4 5
Option 4	2 3 4 5
Option 5	1 2 3 4 5

43 Section two - questions (continued) Do you have any feedback or comments on the five options that have been identified? (\*please indicate which option you are referring to) There is a good 00 ge fa cets explaining Nariaus of tions of the bay a good idea to It is of the the elign re etter 9 we to X this a bea A natural Stape mon der 3425) (option -5 720 4 park the at takes aptre L +0 the alea evitarie

Section two - questions (continued)

Do you have a preferred option and can you tell us more about why you chose your preferred option?

43

What are the things that are important to you in making your decision?

preferred option is No.4 as it opens up and carrents the park 45066 sea front noting it man qre people. more Her it is important to keep believe traffic flaw of Inn Reef St 40 Esplande as it is a favanute lots of people drive Ver 3 a good No . ds er acces a Do you have any alternative ideas about how to manage long-term coastal hazards in the area of the Island Bay Esplanade between Brighton Street and the southern end of Shorland Park? a wall need of the frank of a type which breaks 60 Swells. in part of big sea up it be possible to would 2 prote dure bann a Aself bay

Do you have any other comments you would like to make?

Wellington 6140

1st fold here - fasten here once folded

433

# Thank you for your comments. Please return this submission form by 10 November 2014.

2nd fold here FreePost Authority Number 2199 Free 🔁 Absolutely Positively Wellington City Council Me Heke Ki Põneke Wellington City Council RECENTED FreePost Island Bay Seawall (COP001) Wellington City Council 1 1 NOV 2014 PO Box 2199

Section one - your details		1 2 2 2 1	15-20		
We are keen to get your views on the options for the Island Bay sea	wall.				
<ul> <li>You can have your say by:</li> <li>submitting online at Wellington.govt.nz</li> <li>emailing a submission to islandbayseawall@wcc.govt.nz</li> <li>completing this form and posting it using the FreePost form at the back of this booklet</li> </ul>	• phoning us on 49 Submissions close at		10 Noven	nber 2014.	
Enter your name and contact details					
GERARD Street address* 866 VOLGA ST, JSLAND Phone/mobile 9348317 * Mandatory fields	Last name BELLAM BAY, WE MDMETS f of an organisation	ZC IN 6 CERVICE	2- T 01 7. Con	V 1	
Please let us know if you would like to make an oral submission. Date <b>Disclaimer:</b> all submissions [including name and contact details] are publicised and i used for the administration of the consultation process. All information will be held access and correct personal information.	made available to elected n	nembers and the p		onal information	
Section two - questions	GIE RECUMAL		100		
The Council has identified five options to resolve the damage to the Is option below:	sland Bay Seawall. Plea Strongly agree	ase indicate ho	w you fee	l about each	Strongly disagree
Option 1	1	2	3	4	5
Option 2	1	2	3	4	5
Option 3	1	2	3	4	5
Option 4		2	3	4	5
Option 5	$- \bigcup_{1}$	$\left(2\right)$	3	4	5

434 Section two – questions (continued) Do you have any feedback or comments on the five options that have been identified? Option 4: a) Allows connection from S. Park to beach providing an expanded rest and recreation asset to South Coast residents, and the rest of the city, plus tourists 6) Global warming and sea level rise, combined with forecast bigger more violant storms and this "storm surge" mean retreat of seawall and roadway is satest bet. of How about a predab cade to bring "life" to beach in all seasons (on roadside grass triange used for dag walking). keep dog area surroundingit. d) Please maintain wide walkway (cydanau) est. 3 metre to encarge samei) Run ribbon of Instre wide walkway (cyclewar) around South Cast from Owhire Bay to Lyde Bay (note: sections of repaired wall have done this) - Huge succes of New Ply nouth / Napier coastal walkway/cydenay from recett visitos e) Tradic calming measures needed over remaining roadways. As a regular walker (cyclift on these raites I sadly still encanter speeding cars/trucks. ~ I believe decision on which optim should be weighted on future generator needs and leisurie, and not on current Ider generation harking to nostaphing and a reactionally pull to the status a. her. 512, ture proofing for a changed cli

Do you have a preferred option and can you tell us more about why you chose your preferred option?

What are the things that are important to you in making your decision? Option Hia) Adding a tradelic free recreation asset on the South Coast for all residents, especially children, to roam freely from Shoredond Park to beach. 6) J.P.C.C. most recent climate change report spells out the high risk to coastal intrastrutto, and is written in a sober & conservation Pranework. 2) Feedback mechanon's may result in much higher sea level Harise of Inetre by the end of the century, with 6 metre rite possible if major icestests mett at the poles. The last time CO2 leals were at current concentrate salevels were 6 metres higher than today!

Do you have any alternative ideas about how to manage long-term coastal hazards in the area of the Island Bay Esplanade between Brighton Street and the southern end of Shorland Park?

to, and coastal environant is the 1853t, most prudent

onther 5

	434
Do you have any other comments you would like to make?	
1st fold here - fasten here once folded	:

# Thank you for your comments. Please return this submission form by 10 November 2014.

222. 1948 - 1949 - 1		2nd fold here	
	FreePost Authority Number 2199	CARRIED BY NEW ZEALAND POST 610-13	74 jb
	Absolutely Positively <b>Wellington</b> City Council <sup>Me Heke Ki Põneke</sup>	>>> GOT A QUESTION? VFFEE NOT NZ-YELA	<<**<
	FreePost Island Bay Seawall (COPO01) Wellington City Council PO Box 2199 Wellington 6140		

Section one - your details					150 00
We are keen to get your views on the options for the Island Bay se	awall.				
<ul> <li>You can have your say by:</li> <li>submitting online at Wellington.govt.nz</li> <li>emailing a submission to islandbayseawall@wcc.govt.nz</li> <li>completing this form and posting it using the FreePost form at the back of this booklet</li> </ul>	• phoning us on 499 Submissions close at 5		0 Novemb	er 2014.	
Enter your name and contact details					
Mr Mrs Ms Miss 🚧 Dr	Last name				
CLARE	O'BRIEN.	. ).		in transferji contragona a anga	
Street address*	0 BILLON				
	No D PAr		in the second	1	
9 DOVER ST Z Phone/mobile Email	SAND BAY		nh TM	1	
	no @ a conti				
Sbrick	ore a gman	· com			
* Mandatory fields I am making a submission As an individual On beha					
I am making a submission 🗹 As an individual 🗌 On beha	alf of an organisation				
Name of organisation					
Number of people whose views are represented by this submission: How have you gathered these people's views?					
Please let us know if you would like to make an oral submission. Dat Disclaimer: all submissions [including name and contact details] are publicised and used for the administration of the consultation process. All information will be hel access and correct personal information.	d made available to elected me	mbers and the pu	Yes Iblic. Person Ind submitte	N al informations rs have the f	O on will be right to
Section two - questions	HALL THE LASS	S. S. Same			
The Council has identified five options to resolve the damage to the option below:	Island Bay Seawall. Pleas	se indicate hov	v you feel a	about eac	h
	Strongly agree				Strongly disagree
Option 1	1	2	3	4	5
Option 2	1	2	3	4	5
Option 3	(1)	2	3	4	5
Option 4	1	2	3	4	5

Option 5

### Section two - questions (continued)

Do you have any feedback or comments on the five options that have been identified?

(\*please indicate which option you are referring to)

#### Section two - questions (continued)

Do you have a preferred option and can you tell us more about why you chose your preferred option?

What are the things that are important to you in making your decision?

I think it is important for the character of Island Bay that the marine drive remains continuous.

43

Do you have any alternative ideas about how to manage long-term coastal hazards in the area of the Island Bay Esplanade between Brighton Street and the southern end of Shorland Park?

Do you have any other comments you would like to make?

1st fold here - fasten here once folded

# Thank you for your comments. Please return this submission form by 10 November 2014.

2nd fold here

FreePost Authority Number 2199

Absolutely Positively Wellington City Council Me Heke Ki Põneke Free 🔯

¢

-----

FreePost Island Bay Seawall (COP001) Wellington City Council PO Box 2199 Wellington 6140

------



#### Introduction

Thank you for making a submission on the Wellington City Council's Island Bay Seawall.

Consultation runs until 5.00pm Monday, 10 November 2014.

#### **Privacy Statement**

All submissions (including name and contact details) are published and made available to elected members of the Council and the public. Personal information supplied will be used for the administration and reporting back to elected members of the Council and the public as part of the consultation process. All information collected will be held by Wellington City Council, 101 Wakefield Street, Wellington. Submitters have the right to access and correct personal information.

Submitter Details First Name: Sonya Last Name: Camer Street:8 Dee Stree Suburb:Island Bay City:Wellington Country:New Zeala PostCode: 6023 eMail: sonyacame Resident or Ratepa	ron and ron@gmail.com		
<ul> <li>Ratepayer</li> </ul>	Resident Non-resi	dent ratenaver	Other
	Board Area is your property in?	aontratopayor	Othor
	I do not own a property	Lambton	Northern
	Conslow-Western	Outside Wellington	Southern
Wishes to be heard	1:		
Yes			
	speak in support of my submission	on and ask that the following	submission be
fully considered. Correspondence to			
Submitter			
Agent			
Both			

Submission

The Council has identified five options to resolve the damage to the Island Bay Seawall. Please indicate how you feel about each option below:

Option 1: Status quo (click 'Option 1' to view aerial photo.)

Retain the seawall in its present alignment and rebuild the damaged section of the wall to meet the current building code specifications.

- Strongly agree
- Agree
- Neutral
- Disagree
- Strongly disagree

Option 2: Fix the wall and add sand to the beach (click 'Option 2' to view aerial photo.)

436

Fix the wall and provide a buffer by adding sand to the narrowest part of the beach where the wall is the most vulnerable to large waves and storm surge.

- Strongly agree
- Agree
- Neutral
- Disagree
- Strongly disagree

Option 3: Increase the size of the beach (click 'Option 3' to view aerial photo.)

Relocate the wall and road further inland to match the natural contour of the beach.

- Strongly agree
- Agree
- Neutral
- Disagree
- Strongly disagree

Option 4: Close part of The Esplanade and connect Shorland Park to the beach (*click 'Option 4' to view aerial photo.*)

Remove a section of seawall, close a part of the road and restore some coastal dunes - this option closes part of The Esplanade in front of Shorland Park.

- Strongly agree
- Agree
- Neutral
- Disagree
- Strongly disagree

Option 5: Close part of The Esplanade and the intersection between Reef Street and The Esplanade and connect the beach to Shorland Park (*click 'Option 5' to view aerial photo.*)

Remove a section of seawell, close some local roads and establish some coastal dune systems linking the beach with Shorland Park - this option closes part of The Esplanade and the Reef Street and The Esplanade intersection.

- Strongly agree
- Agree
- Neutral
- Disagree
- Strongly disagree

Do you have any feedback or comments on the five options that have been identified?

(\*please indicate which option you are referring to)

#### Isla

Bay Seawall from Cameron, Sonya Comments
Do you have a preferred option and can you tell us more about why you chose your preferred
option?
What are the things that are important to you in making your decision?
<b>Comments</b> t would be lovely to extend the beach at Island Bay I would like to see an option that is more climate change proofed.
Heavy vehicle traffic increase
Comments
Traffic Safety
Comments
Amenity Loss (Seawall/Esplanade)
Comments
Amenity Gain (Beach/Dune/Park)
Comments
Do you have any alternative ideas about how to manage long-term costal hazards in the area of sland Bay Esplanade between Brighton Street and the southern end of Shorland Park?
Comments

Do you have any other comments you would like to make?

### Comments

### Attached Documents

File No records to display.